

# ACTS AND RESOLVES

### OF THE

# SEVENTY-THIRD LEGISLATURE

### OF THE

# STATE OF MAINE

# 1907.

Published by the Secretary of State, agreeably to Resolves of June 28, 1820, February 18, 1840, and March 16, 1842.

AUGUSTA KENNEBEC JOURNAL PRINT 1907

# PRIVATE AND SPECIAL LAWS

OF THE

# STATE OF MAINE.

# 1907.

14

# [DUE TO ITS SIZE, THIS LAW HAS BEEN DIVIDED INTO TWO ELECTRONIC FILES. THIS IS THE SECOND FILE.]

- T. NO. 7, R. 6, W. E. L. S., in common and undivided, according to a survey and plan of said township made and returned to the Land Office of the State of Maine by Joseph L. Kelsey, et al, in 1832. Said township is reputed to be owned by F. A. Powers, et als, and contains, exclusive of Public Lot, twenty-two thousand one hundred fifteen acres, more or less.
- T. NO. S. R. 6, W. E. L. S., part of, being the north half of said township, according to a survey and plan made and returned to the Land Office of the State of Maine by Joseph C. Norris, in 1826. Said north half is said to be owned by the E. G. Dunn estate. et als, in common and undivided, and contains, exclusive of Public Lot, eleven thousand forty acres, more or less......
- T. NO. 8, R. 6, W. E. L. S., part of, being the south half of said township, according to a survey and plan of said township made and returned to the Land Office of the State of Maine by Joseph C. Norris, in 1826. Said south half is reputed to be owned by Dr. T. U. Coe, et als, in common and undivided, and contains, exclusive of Public Lot, eleven thousand forty acres, more or less \_\_\_\_\_\_

Two hundred thirty-two dollars and twenty-one cents	232 21
One hundred forty dollars and seventy-six cents	140 76
One hundred forty dollars and seventy-six cents	140 76

STATE TAX.

# STATE TAX.

## PENOBSCOT COUNTY WILD LANDS-Continued.

Townships.	Tax.	
T. A. R. 7, W. E. L. S., part of, being a tract of land in the east half of said township bounded and described as follows: Commencing at the northeast corner of said township at a cedar post, thence running north 71 degrees west on the north line of said township two miles, 195 rods, to a cedar post; thence south 18 degrees west seven miles, 115 rods, to a cedar post on the south line of said township; thence on said south line 84 degrees east to the southeast corner of said township north 19 degrees, 30 minutes east, six miles, 256 rods, more or less, to the northeast corner of said township north 19 degrees, 30 minutes east, six miles, 256 rods, more or less, to the northeast corner of said township, at a birch post; thence on the fiske lot, so called, in the northeast quarter of said township; also excepting all the land (containing 50 acres, more or less), lying east of the east branch of the Penobscot river; also excepting all of lot 9, excepting that part of said lot deeded by James F. Kimball to Garrett Schenck, et als, recorded in Penobscot Registry of Deeds, volume 758, page 208; also excepting a Public Lot in the northeast part of said township, and by John C. Hutchinson and Joseph Lobley, in 1900. Said described tract, with the exceptions noted, is reputed to be owned by the Great Northern Paper Co., and contains nine thousand six hundred sixty-four acres, more or less	Six hundred dollars	600 00
T. A. R. 7, W. E. L. S., part of, being part of lot 9 in the east part of said township as described in the deed of James F. Kimball to Freeman W. Powers, et als, and recorded in the Penobscot County Registry of Deeds, volume 756, page 237, said lot being delineated on a plan of said township made from a survey by John C. Hutchinson and Joseph Lobley, in 1900. Said part of lot 9 here described is reputed to be owned by Freeman W. Powers, et als, and contains five hundred ninety acres, more or less	Ten dollars and thirty-two cents	10 32

T. A, R. 7. W. E. L. S., part of, being the Fiske lot, so called, bounded and described as follows: Beginning at the northeast corner of the Public Lot in the northeast quarter of said township and on the east line of same; thence north 71 degrees west, along the north line of the Public Lot, 160 rods; thence north 19 degrees east 104 rods; thence south 71 degrees west 160 rods to the east line of said township; thence south along the town line to the point of beginning, said lot being shown on a plan of said township made from a survey by John C. Hutchinson and Joseph Lobley, in 1900. Said lot is reputed to be owned by Melvin A. Fiske and contains one hundred four acres, more or less

One dollar and eighty-seven cents	1 87
Ninety cents	90

STATE TAX.

PENOBSCOT COU	UNTY WILD LANDS-Continued.	
Townships.	Tax.	
T. A. R. 7. W. E. L. S., part of, being a tract of land in the west part of said township bounded and described as follows: Beginning at a cedar stake on the north line of said township two miles 195 rods from the northeast corner of said township; thence along the north line of said township north 71 degrees west 1.094 rods to the northwest corner of said township; thence south 4 degrees west, 1.313 rods along the line between said township A. R. 7, and T. No. 3. Indian Purchase; thence south 86 degrees east, 531 rods along the line between said township A. R. 7, and Hopkins Academy Grant; thence south 18 degrees, 30 minutes west, three miles, 153 rods along the line between said township A. R. 7, and Hopkins Academy Grant; thence north 86 degrees west, three miles, 59 rods on the line between said township A. R. 7, and Hopkins Academy Grant; thence south 19 degrees west, 159 rods to the southwest corner of said town- ship; thence south 84 degrees east along the south line of said township A. R. 7, to the division line as run between the east and west part of said township by John C. Hutchinson and Joseph Lobley, in 1900; thence along said division line north 18 degrees east, 7 miles, 115 rods to the point of beginning, excepting from said description the Rice farm, so called, of 70 acres, on the west branch of the Penobscot river, and the Eugenia Powers lot, so called, of 100 acres. Said described tract is according to a division of said township made by John C. Hutchinson and Joseph Lobley, in 1900, end, with the exceptions noted, is reputed to be owned by Charles P. Webber, et als, in common and undivided, and contains ten thousand ninety-nine acres, more or less	One hundred fifty-one dollars and forty-nine cents	151 49

. .

- T. A. R. 7, W. E. L. S., part of, being a lot of land in the west part of said township, bounded and described as follows: Commencing on the north shore of the west branch of the Penobscouriver; thence north 19 degrees east 150 rods; thence north 71 degrees west 70 rods; thence south 19 degrees west 186 rods to the west branch of the Penobscot river; thence down the north shore of the west branch of the Penobscot river to the point begun at, according to a survey of said township made by John C. Hutchinson and Joseph Lobley, in 1900. Said described land, known as the Rice farm, is reputed to be owned by the Great Northern Paper Co., and contains seventy acres, more or less.-

11

## PENOBSCOT COUNTY WILD LANDS-Continued.

.

.

1		
Townships.	Tax.	
C. NO. 2, R. 7, W. E. L. S., (Soldiertown), part of, being lots 1, 3, 6, 3, 9, 10, 18, 14, 15, 17, 20, 21, 32, 33, 24, 26, 27, 28, 29, 30, 31, 33, 34, 38, 40, 41, 42, 43, 44, 45, 46, 47, 50, 52, 53, 54, 55, 56, 57, 58, 59, 60, 62, 63, 64, 65, 66, 67, 63, 69, 70, 71, 72, 74, 75, 76, 77, 78, 79, 80, 83, 84, 87, 88, 39, 91, 92, 93, 94, 96, 98, 99, 100, 101, 102, 103, 104, 106, 109, 112, 113, 114, 117 and 118, according to a survey and plan of said township made and returned to the Land Office of the State of Maine by Joseph L. Kelsey, in 1829. Said lots are reputed to be owned by Herbert J. Banton, et als, in common and undivided, and contain sixteen thousand eight hundred twenty-five acres, more or less	Two hundred fifty-two dollars and thirty-eight cents	252 33
C. NO. 2, R. 7, W. E. L. S., (Soldiertown), part of, being lots 36, 43, and gore in the north part of lot 60. Said land is reputed to be owned by J. W. Cassidy and contains five hundred eighty- three acres, more or less	Eight dollars and seventy-five cents	3 75
I. NO. 2, R. 7, W. E. L. S., (Soldiertown), part of, being lot 105, in said township, according to a survey and plan of said town- ship made and returned to the Land Office of the State of Maine by Joseph L. Kelsey, in 1829. Said lot is reputed to be owned by P. T. Dugan, et al, in common and undivided, and contains two hundred acres, more or less	Fhree dollars	3 00
I. NO. 2, R. 7, W. E. L. S. (Soldiertown), part of, being lot 2 in said township, according to a survey and plan of said town- ship made and returned to the Land Office of the State of Maine by Joseph L. Kelsey, in 1839. Said lot is reputed to be owned by Chas. P. Hazelton, et als, in common and undivided, and contains two hundred acres, more or less	Three dollars	3 00

.

.

T. NO. 2, R. 7, W. E. L. S., (Soldiertown), part of, being lots 106, 116 and 120, in said township, according to a survey and plan of said township made and returned to the Land Office of the State of Maine by Joseph L. Kelsey, in 1829. Said lots are reputed to be owned by S. C. Leslie, Jr., and contain five hundred ninety- three acres, more or less	Eight dollars and ninety cents	8 90
T. NO. 2, R. 7, W. E. L. S., (Soldiertown), part of, being lots 73, 95, 107 and 115, according to a survey and plan of said township made and returned to the Land Office of the State of Maine by Joseph L. Kelsey, in 1829. Said lots are reputed to be owned by Leslie & Fisher and contain seven hundred eighty-nine acres, more or less	· Eleven dollars and eighty-three cents	11 83
T. NO. 2, R. 7, W. E. L. S., (Soldiertown), part of, being lot 33, in said township, according to a survey and plan of said township made and returned to the Land Office of the State of Maine by Joseph L. Kelsey, in 1829. Said lot is reputed to be owned by the estate of Job Lord and contains two hundred acres, more or less	Three dollars	3 00
T. NO. 2. R. 7, W. E. L. S., (Soldiertown), part of, being lot 32 in said township, according to a survey and plan of said township made and returned to the Land Office of the State of Maine by Joseph L. Kelsey, in 1829. Said lot is reputed to be owned by M. C. Pierce and contains two hundred acres, more or less	Three dollars	3 00
T. NO. 2, R. 7, W. E. L. S., (Soldiertown), part of, being lot 35, in said township, according to a survey and plan of said township made and returned to the Land Office of the State of Maine by Joseph L. Kelsey, in 1829. Said lot is reputed to be owned by Alvin J. Saunders, et al, in common and undivided, and con- tains two hundred acres, more or less.	Three dollars	3 00
T. NO. 2, R. 7, W. E. L. S., (Soldiertown), part of, being lots 11, 12, 85, 90 and 97, in said township, according to a survey and plan of said township made and returned to the Land Office of the State of Maine by Joseph L. Kelsey, in 1829. Said lots are reputed to be owned by Charles P. Webber and contain one thousand eighty-two acres, more or less	Sixteen dollars and twenty-three cents	16 23

•

.

h

.

Townships.	Tax.	
F. NO. 2, R. 7, W. E. L. S., (Soldiertown), part of, being lots 4, 5, 16, 18, 19, 37, 39, 49, 51, 61, 81 and 86, in said township, according to a survey and plan of said township made and returned to the Land Office of the State of Maine by Joseph L. Kelser, in 1829. Said lots are reputed to be owned by the estates of Wilson Crosby and T. N. Egery, in common and undivided, and contain two thousand four hundred forty-five acres, more or less	Thirty-six dollars and sixty-seven cents	36 67
P. NO. 3, R. 7, W. E. L. S., part of, being the north part of said township bounded and described as follows: On the north by the south line of township No. 4, R. 7, W. E. L. S.; on the east by the west line of Stacyville Plantation; on the south by the Ware Strip, so called, said to be owned by Simon B. Gates; on the west by the east line of T. No. 3, R. 8, W. E. L. S., accord- ing to a survey and plan of said township made by Noah Barker, in 1863. Said tract is reputed to be owned by James Adams, et als. in common and undivided, and contains ten thousand one hundred forty-seven acres, more or less	One hundred six dollars and fifty-four cents	106 54
C. NO. 3, R. 7, W. E. L. S., part of, being a tract of land near the center part of said township, bounded and described as follows: Beginning on the east line of T. No. 3, R. 8, W. E. L. S.; thence south along said line three-quarters of a mile, more or less, to the north line of land said to be owned by W. G. Crosby heirs; thence east along said north line 1,040 rods, more or less; thence east along said north line 1,040 rods, more or less; thence east along said north line 1,040 rods, the north line of land said to be owned by W. G. Crosby heirs; thence east along said north line 1,040 rods, the north line of land said to be owned by the Crosby heirs; thence east along said north line 800 rods, more or less, to the west line of Stacyville one mile, more or less, to the south line of land said to be owned by James Adams, et als; thence west along said south line to the point begun at. Said land is reputed to be owned by Simon B. Gates, and contains three thousand nine hundred one acres. more or less.	Forty dollars and ninety-six cents	40 96

- T. NO. 3, R. 7, W. E. L. S., part of, being a tract of land in the south part of said township, bounded and described as follows: Beginning at the southwest corner of Stacyville Plantation; thence north along the west line of said plantation, to the south line of land said to be owned by S. B. Gates; thence west along said south line 800 rods, more or less; thence south 296 rods, more or less; thence west 220 rods, more or less; thence north 368 rods, more or less, to the south line 1,040 rods, more or less, to the east line of T. No. 3, R. 8, W. E. L. S.; thence south along said east line to the north line of T. No. 2, R. 7, W. E. L. S.; thence east along said north line to the point begun at. Said described land is reputed to be owned by the W. G. Crosby heirs and contains, exclusive of Public Lot, seven thousand eight hundred ninety-two acres, more or less.
- T. NO. 4, R. 7, W. E. L. S., part of, being the northeast quarter of said township, according to a survey and plan of said township made and returned to the Land Office of the State of Maine by Isaac S. Small, in 1836. Said quarter is reputed to be owned by the American Realty Co., and contains, exclusive of Public lot, five thousand seven hundred ninety-eight acres, more or less
- T. NO. 4, R. 7, W. E. L. S., part of, being the northwest quarter of said township, according to a survey and plan of said township made and returned to the Land Office of the State of Maine by Isaac S. Small, in 1836. Said northwest quarter is reputed to be owned by J. P. & C. P. Webber and contains, exclusive of Public Lot, five thousand seven hundred ninety-nine acres, more or less

T. NO. 4, R. 7, W. E. L. S., part of, being the south half of said township, according to a survey and plan of said south half made and returned to the Land Office of the State of Maine by Isaac S. Small, in 1836. Said south half is reputed to be owned by D. Pingree, et als, and contains, exclusive of Public Lot, eleven thousand five hundred ninety-seven acres, more or less...

Eighty-two dollars and eighty-seven cents	82 87
Sixty dollars and eighty-eight cents	60 88
Seventy-three dollars and ninety-four cents	73 94
Eighty-six dollars and ninety-eight cents	86 98

STATE TAX

1265 Снар. 446

# 80

1

1

## PENOBSCOT COUNTY WILD LANDS-Continued.

Townships.	Tax.	
T. NO. 5, R. 7, W. E. L. S., part of, being the northeast quarter of said township, according to a survey and plan of said township made by J. & J. C. Norris, in 1826. Said quarter is reputed to be owned by J. P. & C. P. Webber and contains, exclusive of Public Lot, five thousand five hundred ten acres, more or less	Forty-nine dollars and fifty-nine cents	<b>49</b> 59
T. NO. 5, R. 7, W. E. L. S., part of, being the northwest quarter of said township, according to a survey and plan of said quarter township made and returned to the Land Office of the State of Maine by William Dwelley, Jr., in 1348. Said quarter is reputed to be owned by the Maine Timberland Co., et als, and con- tains, exclusive of Public Lot, five thousand five hundred twen- ty-eight acres, more or less.	Forty-nine dollars and seventy-five cents	49 75
T. NO. 5, R. 7, W. E. L. S., part of, being the south half of said township, according to a survey and plan of said township made and returned to the Land Office of the State of Maine by J. & J. C. Norris, in 1326. Said south half is reputed to be owned by J. P. & C. P. Webber and contains, exclusive of Public Lot, eleven thousand fifty-two acres, more or less	Ninety-nine dollars and eighteen cents	99 18
T. NO. 6, R. 7, W. E. L. S., part of, being the entire township, in common and undivided, with the following exceptions: A lot of land lying in the northeast part of said township containing 720 acres and said to be owned by N. M. Jones, et als; also a lot of land lying in the northwest part of said township, known as "Seboeis Farm," containing 320 acres, and said to be owned by the Palmer Co.; also a lot of land in the southeast corner of said township of 160 acres and said to be owned by Ted Crom- mett; according to a survey and plan of said township made by Fred. Fisk. Said township, with the exceptions noted, is reputed to be owned by the Caleb Holyake estate, et als, and contains, exclusive of Public Lot, twenty thousand eight hun- dred forty acres, more or less.	One hundred eighty-seven dollars and fifty-six cents	187 56

T. NO. 6, R. 7, W. E. L. S., part of, being a lot of land in the north- east part of said township, in common and undivided, according to a survey and plan of said township made by Fred. Fisk, Said lot is reputed to be owned by N. M. Jones, et als, and con- tains seven hundred twenty acres, more or less	Six dollars and forty-eight cents	6 48
T. NO. 6, R. 7, W. E. L. S., part of, being a lot of land in the north- west part of said township, known as "Seboeis Farm," accord- ing to a survey and plan of said township made by Fred. Fisk. Said lot is reputed to be owned by the Palmer Co., and con- tains three hundred twenty acres, more or less	Two dollars and eighty-eight cents	2 88
T. NO. 6, R. 7, W. E. L. S., part of, being a lot of land in the south- east corner of said township, bounded and described as follows: Beginning at the southwest corner of T. No. 6, R. 6, W. E. L. S.; thence north along the west line of T. No. 6, R. 6, W. E. L. S., 160 rods, more or less; thence west 160 rods; thence south 160 rods to the north line of T. No. 5, R. 7, W. E. L. S.; thence east along the said north line 160 rods to the point begun at. Said lot is reputed to be owned by Ted Crommett and contains one hundred sixty acres, more or less	One dollar and forty-four cents	1 44
I. NO. 7, R. 7, W. E. L. S., part of, being sections 3, 4, 5, 6, 7, 8, 9, 10, 11, 16, 17, 18, 19 and 20, and the west half of section 2, also sections 29, 30 and 31; also the east part of section 2, being that part that was set off to Richard Davis, as shown by plan recorded in the Penobscot County Registry of Deeds, volume 334, page 32. The foregoing description is according to a survey and plan of said township made and returned to the Land Office of the State of Maine by David Haynes, et als, in 1846. Said land is reputed to be owned by F. H. & K. Holyoke, et als, in common and undivided, and contains eleven thousand one hundred twenty acres, more or less.	One hundred eight dollars and forty-two cents	108 42
I. NO. 7, R. 7, W. E. L. S., part of, being sections 1, 12, 32, 33, and the west part of section 2, in said township, according to a survey and plan of said township made and returned to the Land Office of the State of Maine by David Haynes, et als, in 1846. Said land is reputed to be owned, in common and un- divided, by the J. H. & St. John Smith heirs and contains three thousand six hundred acres, more or less	Thirty-five dollars and ten cents	<b>85</b> 10

PENOBSCOT COU	NTY WILD LANDS-Continued.		
Townships.	Tax.		
T. NO. 7, R. 7, W. E. L. S., part of, being sections 13, 14, 15, 23, 26, 28, 34, and the east half of section 21, in said township, according to a survey and plan of said township made and returned to the Land Office of the State of Maine by David Haynes, et als, in 1846. Said land is reputed to be owned by the Harriet S. Griswold estate and contains four thousand four hundred eighty acres, more or Pess.	Forty-three dollars and sixty-eight cents	43 68	
T. NO. 7, R. 7, W. E. L. S., part of, being that part of section 22 that lies west of the outlet of Grand Lake and north of Snow- shoe Lake, according to a survey and plan of said township made and returned to the Land Office of the State of Maine by David Haynes, et als, in 1846. Said part of said section con- tains four hundred twenty acres, more or less	Four dollars and ten cents	4 10	STATE TAX
T. NO. 7, R. 7, W. E. L. S., part of, being sections 27, 35 and 36, and that part of section 22 that lies east of the outlet of Grand Lake and east of Snowshoe Lake, according to a survey and plan of said township made and returned to the Land Office of the State of Maine by David Haynes, et als, in 1846. Said land is reputed to be owned by L. A. Buzzell, et als, in common and undivided, and contains two thousand four hundred sixty acres, more or less	Twenty-three dollars and ninety-nine cents	23-99	
T. NO. 8, R. 7, W. E. L. S., part of, being the north half of said township, with the exception of the north half of section 9, according to a survey and plan of said township made and returned to the Land Office of the State of Maine by Joseph L. Kelsey, in 1832. Said north half, with the exception noted, is reputed to be owned by D. Pingree, et als, in common and un- divided, and contains ten thousand seven hundred twenty-two acres, more or less	One hundred four dollars and fifty-four cents	104 54	

# PENOBSCOT COUNTY WILD LANDS-Continued

T. NO. 8, R. 7, W. E. L. S., part of, being the north half of section 9, in said township, according to a survey and plan of said township made and returned to the Land Office of the State of Maine by Joseph L. Kelsey, in 1832. Said half section is reputed to be owned by the estate of Harriet S. Griswold and contains three hundred acres, more or less	Two dollars and ninety-two cents	2 92
T. NO. S. R. 7, W. E. L. S., part of, being the southeast quarter of said township, according to a survey and plan of said township made and returned to the Land Office of the State of Maine by Joseph L. Kelsey, in 1832. Said southeast quarter is reputed to be owned by James Adams, et als, in common and undivided. and contains five thousand eight hundred eighty acres, more or less	Fifty-seven dollars and thirty-three cents	57 33
T. NO. S. R. 7. W. E. L. S., part of, being the southwest quarter of said township, according to a survey and plan of said township made and returned to the Land Office of the State of Maine by Joseph L. Kelsey, in 1332. Said southwest quarter is reputed to be owned by Lester Dwinel estate, et als, in common and un- divided, and contains, exclusive of Public Lot, four thousand eight hundred eighty acres, more or less	Thirty-six dollars and sixty cents	36 60
EAST PART HOPKINS ACADEMY GRANT, in common and un- divided, according to a survey and plan of said grant made and returned to the Land Office of the State of Maine by David Haynes, in 1846. Said east part is reputed to be owned by the Eastern Land Co., and contains, exclusive of Public Lot, six thousand five hundred acres, more or less	Fifty-eight dollars and fifty cents	58 50
WEST PART HOPKINS ACADEMY GRANT, in common and un- divided, according to a survey and plan of said grant made and returned to the Land Office of the State of Maine by David Haynes. in 1846. Said west part is reputed to be owned by T. U. Coe, et al. and contains, exclusive of Public Lot, five thou- sand nine hundred twenty acres, more or less	Sixty-two dollars and sixteen cents	<b>62</b> 16

STATE TAX.

STATE TAX.

### PENOBSCOT COUNTY WILD LANDS-Continued.

Townships.	· Tax.	
T. NO. S. R. S. W. E. L. S., in common and undivided, according to a survey and plan of said township made and returned to the Land Office of the State of Maine by David Haynes, in 1846. Said township is reputed to be owned by the S. F. Hersey estate, et als, and contains twenty-one thousand eighty acres, more or less	Two hundred fifty-two dollars and ninety-six cents	253 96
I. A. RANGES 8 AND 9, W. E. L. S., ("Long A"), according to a survey and plan made and returned to the Land Office of the State of Maine by Joseph Norris, in 1827. Said township is reputed to be owned by Coffin & Pierce, in common and un- divided, and contains seventeen thousand fifty-five acres, more or less	One hundred fifty-three dollars and fifty cents	153 50
VEAZIE GORE, so called, according to a survey and plan of said gore made and returned to the Land Office of the State of Maine by Joseph Norris, in 1827. Said gore is reputed to be owned by Coffin & Pierce and contains one thousand acres, more or less	Nine dollars	9 00
<b>I.</b> NO. 3, INDIAN PURCHASE, part of, being lots 4, 5, 6, 8, 11, 14, 15, 16, 18, 21, 25, 29, 31, 32, 33, 34, 35, 37, 38, 39, 40, 41, 47, 54, 55, 57, 66 and 74, according to a survey and plan of said township made and returned to the Land Office of the State of Maine by Isaac S. Small. in 1836. Said lots are reputed to be owned by the Indian Township Syndicate, in common and undivided, and contain five thousand six hundred acres, more or less	Fifty dollars and forty cents	50 40
T. NO. 3, INDIAN PURCHASE, part of, being lots 12, 27, 28, 36 and 46, in said township, according to a survey and plan of said township made and returned to the Land Office of the State of Maine by Isaac S. Small, in 1836. Said lots are reputed to be owned, in common and undivided, by the Indian Township Syndicate, et als, and contain one thousand acres, more or less	Nine dollars	9 00

- T. NO. 3, INDIAN PURCHASE, part of, being lots 1, 2, 13, 43, 58 and 65, according to a survey and plan of said township made and returned to the Land Office of the State of Maine by Isaac S. Small, in 1836. Said lots are reputed to be owned by the Indian Township Syndicate, et als, in common and undivided. and contain one thousand two hundred acres, nore or less
- T. NO. 3, INDIAN PURCHASE, part of, being lots 3, 9, 19, 20, 22, 23, 24, 26, 30, 44, 56, 64 and 68, according to a survey and plan of said township made and returned to the Land Office of the State of Maine by Isaac S. Small, in 1836. Said lots are reputed to be owned by H. E. Prentiss, et als, in common and undivided, and contain two thousand six hundred acres, more or less-----
- T. NO. 3. INDIAN PURCHASE, part of, being lots 93, 94, 95, 96, 97, 98, 99, 100, 101, 102, 103, 104, 105, 106, 107, 103, 109, 110, 111, 112, 113, 114, 115, 116, 117, 118, 119, 120, 121, 122, 123, 124, 125, 126, 127 and 128, according to a survey and plan of said township made and returned to the Land Office of the State of Maine by Isaac S. Small, in 1836. Said lots are reputed to be owned by the Appleton estate, et als and contain seven thousand two hundred acres more or less \_\_\_\_\_
- T. NO. 3, INDIAN PURCHASE, part of, being lots 7, 17, 45 and 67, according to a survey and plan of said township made and returned to the Land Office of the State of Maine by Isaac S. Small, in 1836. Said lots are reputed to be owned by H. E. Prentiss and contain eight hundred acres, more or less
- T. NO. 3, INDIAN PURCHASE, part of, being lot 10, according to a survey and plan of said township made and returned to the Land Office of the State of Maine by Isaac S. Small, in 1836. Said lot is reputed to be owned by F. A. Gilbert and contains two hundred acres, more or less\_\_\_\_\_
- T. NO. 3. INDIAN PURCHASE, part of, being lot 42, according to a survey and plan of said township made and returned to the Land Office of the State of Maine by Isaac S. Small, in 1836. Said lot contains two hundred acres, more or less\_\_\_\_\_
- Ten dollars and eighty cents 10.80 Twenty-three dollars and forty cents------23 40 Sixty-four dollars and eighty cents\_\_\_\_\_ 64 80 Seven dollars and twenty cents------7 20 One dollar and eighty cents..... 1 80 1 80 One dollar and eighty cents

JHAP. 446

# PENOBSCOT COUNTY WILD LANDS-Continued.

Townships.	Tax.	
C. NO. 4, INDIAN PURCHASE, part of, being lots 5, 27, 28, 29, 37, 43, 44, 46, 51, 52, 53, 55, 56, 57, 59, 60, 64, 66, 73, 74, 82, 99, 100 and 101, according to a survey and plan of said township made and returned to the Land Office of the State of Maine by Isaac S. Small, Jr., in 1836. Said lots are reputed to be owned by the Indian Township Syndicate, in common and undivided, and contain four thousand eight hundred acres, more or less	Fifty dollars and forty cents	50 40
C. NO. 4, INDIAN PURCHASE, part of, being lots 1, 2, 3, 4, 6, 7, 8, 9, 10, 11, 12, 13, 14, 15, 16, 17, 18, 19, 20, 21, 22, 23, 24, 25, 26, 35, 38, 49, 50, 54, 58, 61, 62, 63, 65, 67, 68, 69, 75, 76, 77, 78, 79, 80, 83, 84, 86, 87, 88, 89, 90, 91, 92, 93, 94, 95, 96, 97, 98, 102, 104, 105, 107, 108, 110, 111, 112 and 113. Said lots are according to a survey and plan of said township made and returned to the Land Office of the State of Maine by Isaac S. Small, Jr., in 1836. Said lots are reputed to be owned by the H. E. Prentiss heirs and contain thirteen thousand six hundred acres, more or less	One hundred forty-two dollars and eighty cents	142 80
C. NO. 4. INDIAN PURCHASE, part of, being lot 32, according to a survey and plan of said township made and returned to the Land Office of the State of Maine by Isaac S. Small, Jr., in 1836. Said lot contains two hundred acres, more or less	Two dollars and ten cents	2 10
C. NO. 4, INDIAN PURCHASE, part of, being lot 33, according to a survey and plan of said township made and returned to the Land Office of the State of Maine by Isaac S. Small, Jr., in 1836. Said lot contains two hundred acres, more or less	Two dollars and ten cents	2 10
C. NO. 4, INDIAN PURCHASE, part of, being lot 45. according to a survey and plan of said township made and returned to the Land Office of the State of Maine by Isaac S. Small, Jr., in 1836. Said lot contains two hundred acres, more or less	Two dollars and ten cents	2 16

STATE TAX.

	-	
T. NO. 4, INDIAN PURCHASE, part of, being lot 70, according to a survey and plan of said township made and returned to the Land Office of the State of Maine by Isaac S. Small, Jr., in 1836. Said lot contains two hundred acres, more or less	Two dollars and ten cents	2 10
T. NO. 4, INDIAN PURCHASE, part of, being lot 106, according to a survey and plan of said township made and returned to the Land Office of the State of Maine by Isaac S. Small, Jr., in 1836. Said lot contains two hundred acres, more or less	Two dollars and ten cents	.2 10
P. NO. 4, INDIAN PURCHASE, part of, being lot 109, according to a survey and plan of said township made and returned to the Land Office of the State of Maine by Isaac S. Small, Jr., in 1836. Said lot contains two hundred acres, more or less	Two dollars and ten cents	2 10
I. NO. 4, INDIAN PURCHASE, part of, being lot 36, according to a survey and plan of said township made and returned to the Land Office of the State of Maine by Isaac S. Small, Jr., in 1836. Said lot is reputed to be owned by the heirs of H. Niles and contains two hundred acres, more or less	Two dollars and ten cents	. 2 10
I. NO. 4, INDIAN PURCHASE, part of, being lot 31, according to a survey and plan of said township made and returned to the Land Office of the State of Maine by Isaac S. Small, Jr., in 1836. Said lot is reputed to be owned by Hathaway & Whittler and contains two hundred acres, more or less	Two dollars and ten cents	2 10
I. NO. 4, INDIAN PURCHASE, part of, being lot 85, according to a survey and plan of said township made and returned to the Land Office of the State of Maine by Isaac S. Small, Jr., in 1836. Said lot is reputed to be owned by the George Dillingham estate and contains two hundred acres, more or less	Two dollars and ten cents	2 10
F. NO. 4, INDIAN PURCHASE, part of, being lot 39, according to a survey and plan of said township made and returned to the Land Office of the State of Maine by Isaac S. Small, Jr., in 1836. Said lot contains two hundred acres, more or less	Two dollars and ten cents	2 10
F. NO. 4, INDIAN PURCHASE, part of, being lot 42, according to a survey and plan of said township made and returned to the Land Office of the State of Maine by Isaac S. Small, Jr., in 1836. Said lot contains two hundred acres, more or less	Two dollars and ten cents	2 10

Снар. 446

STATE TAX.

## PENOBSCOT COUNTY WILD LANDS-Continued.

Townships.	Tax.	
T. NO. 4, INDIAN PURCHASE, part of, being lot 30, according to a survey and plan of said township made and returned to the Land Office of the State of Maine by Isaac S. Small, Jr., in 1836. Said lot contains two hundred acres, more or less	Two dollars and ten cents	2 10
T. NO. 1, R. 8, W. E. L. S., part of, being that part of said township that lies easterly of Millinocket Lake and Millinocket stream and southerly of Big Smith brook, not including the Public Lots, numbered 1, 2 and 3. Said tract is reputed to be owned by E. J. Murch and contains seven thousand six hundred acres, more or less	* Forty-five dollars and sixty cents	45 60
T. NO. 1, R. 8, W. E. L. S., part of, being a tract of land, in common and undivided, in the west and south part of said township, bounded and described as follows: On the north by Millinocket lake; on the east by Millinocket stream; on the south by Big Smith brook and by the north line of T. No. 3, Indian Purchase; on the west by the east line of T. No. 1, R. 9, W. E. L. S., excepting a lot on the shore of Millinocket Lake, containing 75 acres, and formerly known as the Stevens Farm. Said described tract is reputed to be owned by J. P. Bass, et als, and contains three thousand three hundred forty-five acres, more or less	Thirty-five dollars and twelve cents	· 35 12
T. NO. 1, R. 8, W. E. L. S., part of, being a lot of land on the shore of Millinocket Lake, about 21-2 miles from the carry, formerly known as the Stevens Farm. Said lot is reputed to be owned by Louis P. Church and contains seventy-five acres. more or less	Two dollars and twenty-five cents	2 25

0

T. NO. 2, R. 8, W. E. L. S., part of, being the north half of said township, in common and undivided, according to a survey and plan of said township made and returned to the Land Office of the State of Maine by David Haynes, et als, in 1846. Said north half is reputed to be owned by the Harriet S. Griswold estate, et al, and contains, exclusive of Public Lot, eleven thousand twenty acres, more or less	One hundred fifteen dollars and seventy-one cents	115 71
T. NO. 2, R. 8, W. E. L. S., part of, being the south half of said township, in common and undivided, according to a survey and plan of said township made and returned to the Land Office of the State of Maine by David Haynes, et als, in 1846. Said south half is reputed to be owned by John Cassidy, et als, and contains, exclusive of Public Lot, eleven thousand twenty acres, more or less	Eighty-two dollars and sixty-five cents	82 65
T. NO. 3. R. 8, W. E. L. S., part of, being the east half of said township, in common and undivided, according to a survey and plan of said east half made and returned to the Land Office of the State of Maine by Charles K. Eddy, et als, in 1846. Said east half is reputed to be owned by the estate of Caleb Holyoke, et al, and contains eleven thousand twenty acres, more or less	One hundred seven dollars and forty-five cents	107 45
T. NO. 3. R. 8, W. E. L. S., part of, being the west half of said township, in common and undivided, according to a survey and plan of said township made and returned to the Land Office of the State of Maine by Joseph L. Kelsey, in 1835. Said west half is reputed to be owned by the estate of Geo. and heirs of I. Stetson and contains eleven thousand twenty acres, more or less	One hundred seven dollars and forty-four cents	107 44
T. NO. 4, R. 8, W. E. L. S., part of, being sections 4, 5, 6, 7, 8, 9, 16, 17, 18, 25, 26, 27, 28, 29, 30, 31, 32, 33, 34, 35 and 36, in common and undivided, according to a survey and plan of said township made and returned to the Land Office of the State of Maine by Peter Moulton, in 1838. Said sections are reputed to be owned by the American Realty Co., et als, and contain thirteen thousand seven hundred thirty-three acres, more or less	Fifty-one dollars and fifty cents	51 50

.

### PENOBSCOT COUNTY WILD LANDS-Continued.

Townships.	Tax.	
T. NO. 4, R. S. W. E. L. S., part of, being sections 1, 2, 3, 10, 11, 12, 13, 14, 15, 19, 20, 21, 24, and the east part of section 23, in common and undivided, according to a survey and plan of said town- ship made and returned to the Land Office of the State of Maine by Peter Moulton, in 1836. Said sections are reputed to be owned by the American Realty Co., et als, and contain eight thousand seven hundred eighty-eight acres, more or less-	Thirty-nine dollars and fifty-five cents	39 55
T. NO. 5, R. 8, W. E. L. S., in common and undivided, according to a survey and plan of said township made and returned to the Land Office of the State of Maine by John Webber, et als, in 1832. Said township is reputed to be owned by the Caleb Holyoke estate, et als, and contains, exclusive of Public Lot, twenty-two thousand five hundred twenty acres, more or less	Eighty-four dollars and forty-five cents	<b>84 4</b> 5
T. NO. 6, R. 8, W. E. L. S., part of, being the northeast quarter of said township, according to a survey and plan of said town- ship made and returned to the Land Office of the State of Maine by Ira D. Eastman, in 1899. Said quarter is reputed to be owned by the Moses Giddings estate and contains, exclusive of Public Lot, five thousand five hundred ten acres, more or less	Fifty-seven dollars and eighty-five cents	<b>57</b> 85.
T. NO. 6. R. S. W. E. L. S., part of, being the southeast quarter of said township, according to a survey and plan of said township made and returned to the Land Office of the State of Maine by Ira D. Eastman, in 1899. Said quarter is reputed to be owned by Tabor D. Bailey and contains, exclusive of Public Lot, five thousand five hundred ten acres, more or less	Thirty-seven dollars and nineteen cents	37 19


- T. NO. 6, R. 8,  $\mathbf{W}$ . E. L. S., part of, being the west half of said township, in common and undivided, according to a survey and plan of said township made and returned to the Land Office of the State of Maine by Ira D. Eastman, in 1899. Said west half is reputed to be owned by D. Pingree, et al, and contains, exclusive of Public Lot, eleven thousand twenty acres, more or less
- T. NO. 7, R. 8, W. E. L. S., part of, being the north half of said township, in common and undivided, according to a survey and plan of said township made and returned to the Land Office of the State of Maine by Noah Barker, in 1849. Said north half is reputed to be owned by the Lester Dwinel estate, et als, and contains, exclusive of Public Lot, ten thousand seven hundred twenty acres, more or less\_\_\_\_\_\_\_
- T. NO. 7, R. 8, W. E. L. S., part of, being the south half of said township, in common and undivided, according to a survey and plan of said township made and returned to the Land Office of the State of Maine by Noah Barker, in 1849. Said south half is reputed to be owned by the H. F. Eaton heirs, et als, and contains, exclusive of a Public Lot of 250 acres, in the southwest quarter, ten thousand nine hundred seventy acres, more or less
- STATE TAX.

STATE TAX.

#### PENOBSCOT COUNTY WILD LANDS-Continued.

Townships. Tax. T. NO. 1, NORTH DIVISION, (formerly Summit Plantation), part of, being a tract of land in the north and southwest part of said township, bounded and described as follows: Beginning at the southeast corner of the town of Lowell; thence west along the south line of Lowell six miles, more or less, to the east line of the town of Greenbush; thence south along the east line of the town of Greenbush; thence south along the east line of the town of Greenbush six miles, more or less, to the north line of the town of Greenfield; thence east along the north line of the town of Greenfield three miles and 80 rods, more or less; thence north 160 rods; thence west 80 rods; thence north 481 rods, more or less; thence east 320 rods, more or less; thence north 320 rods, more or less; thence east two miles, more or less, to the west line of T. No. 2, North Division, (Grand Falls Plantation); thence north along said west line three miles, more or less, to the point of beginning, excepting from said description 128 acres, said to be owned by Mrs. L. Myrick; 50 acres, said to be owned by E. C. Lord; 100 acres, said to be owned by W. H. Lord; 50 acres, said to be owned by Alfred Lord; 50 acres, said to be owned by H. C. Arthur; also excepting the Public Lots in said township. Said described land is reputed to be owned by the B. B. Thatcher estate, et als, in common and undivided, and contains sixteen thousand six hundred sixty-two acres, more or less One hundred thirty-seven dollars and forty-six cents-----137 46 T. NO. 1, NORTH DIVISION, (formerly Summit Plantation), part of, being a lot of land in the northeast part of said township, bounded and described as follows: Beginning on the north line of said township one mile west from the northeast corner of said township; thence south 100 rods, more or less; thence west 80 rods; thence north 100 rods; thence east along the north line of said township to the point of beginning. Said lot is reputed to be owned by E. C. Lord and contains fifty acres, more or less Forty-one cents 41

- T. NO. 1, NORTH DIVISION, (formerly Summit Plantation), part of, being a lot of land in the northeast part of said township bounded and described as follows: Beginning on the north line of said township one mile and 80 rods from the northeast corner; thence south along the west line of land said to be owned by E. C. Lord, 100 rods, more or less; thence west 80 rods, more or less; thence north 100 rods, more or less, to the north line of said township; thence east along the said north line of the point of beginning. Said described lot is reputed to be owned by Afred Lord and contains fifty acres, more or less.
- T. NO. 1, NORTH DIVISION, (formerly Summit Plantation), part of, being a lot of land in the northeast part of said township, bounded and described as follows: On the east by land said to be owned by H. C. Arthur; on the south, north and west by land said to be owned by B. B. Thatcher, et als. Said lot is reputed to be owned by Mrs. L. Myrick and contains twentyeight acres, more or less......
- T. NO. 1, NORTH DIVISION, (formerly Summit Plantation), part of, being a lot of land in the northeast part of said township, bounded and described as follows: Beginning on the east line of said township 300 rods from the northeast corner of the township; thence west 160 rods, more or less; thence south 100 rods, more or less; thence east 160 rods, more or less, to the east line of said township; thence north along said east line to the point of beginning. Said lot is reputed to be owned by Mrs. L. Myrick and contains one hundred acres, more or less
- T. NO. 1, NORTH DIVISION, (formerly Summit Plantation), part of, being a lot of land in the northwest corner of the southeast guarter of said township. Said lot is reputed to be owned by W. H. Lord and contains one hundred acres, more or less.....



STATE TAX

1279 Снар. 446

#### PENOBSCOT COUNTY WILD LANDS-Continued.

- T. NO. 1, NORTH DIVISION, (formerly Summit Plantation), part of, being a tract of land in the southeast part of said township, bounded and described as follows: Beginning at a point on the east line of said township three miles from the northeast corner of said township; thence west two miles, more or less; thence south one mile, more or less; thence west one mile, more or less; thence south 481 rods, more or less; thence east 160 rods, more or less: thence north 160 rods, more or less; thence east .277 rods, more or less; thence north 159 rods, more or less; thence east 43 rods, more or less: thence north 162 rods, more or less; thence east 386 rods, more or less, to the east line of said township; thence north along said east line 322 rods, to the point of beginning. Said described land is reputed to be owned by the Lester Dwinel estate, et als, in common and undivided, and contains two thousand three hundred fifty-seven acres, more or less T. NO. 1, NORTH DIVISION, (formerly Summit Plantation), part of, being a tract of land in the southeast part of said township. bounded and described as follows: Beginning at the southeast corner of said township; thence north along the west line of Grand Falls Plantation, 480 rods, more or less; thence east 320 rods, more or less; thence south 320 rods, more or less; thence west 320 rods, more or less; thence south 108 rods, more or less: thence west 67 rods, more or less: thence north 108 rods, more or less; thence west 74 rods, more or less; thence south 108 rods, more or less: thence west 77 rods, more or less:
  - south 108 rods, more or less; thence west 17 rods, more or less; thence south 52 rods, more or less; to the north line of the town of Greenfield; thence east along the north line of the town of Greenfield 880 rods, more or less, to the point of beginning. Said described land is reputed to be owned by the Lester Dwinel estate, et als, and contains one thousand four hundred twenty-three acres, more or less.

Townships.

Nineteen dollars and forty-five cents...... 19 45 Eleven dollars and seventy-four cents...... 11 74

Tax.

	Tax.	
T. NO. 1, NORTH DIVISION, (formerly Summit Plantation), part of, being a tract of land in the southeast part of said township, bounded and described as follows: Beginning on the east line of said township 480 rods from the southeast corner of said township: thence west 320 rods, more or less; thence west 133 rods; thence northwest 150 rods, more or less; thence west 133 rods, more or less; thence north 100 rods, more or less; thence east 43 rods, more or less; thence north 162 rods, more or less; thence east 326 rods, more or less, to the point of beginning. Said described land is reputed to be owned by Stanley P. Dennett, et als, and contains six hundred twenty-eight acres, more or less	Five dollars and eighteen cents	5 13
T. NO. 1. NORTH DIVISION, (formerly Summit Plantation), part of, beginning at a point on the east line of land said to be owned by B. B. Thatcher, et als, and 52 rods north of the south line of said township; thence north along said east line 103 rods, more or less; thence east 77 rods, more or less; thence north 160 rods, more or less; thence east 277 rods, more or less; thence south 84 rods, more or less; thence southeast 119 rods, more or less; thence west 215 rods, more or less; thence north 108 rods, more or less; thence west 74 rods, more or less; thence south 84 rods, more or less; thence west 74 rods, more or less; thence south 105 rods, more or less; thence west 74 rods, more or less; thence south 105 rods; thence west 77 rods, more or less, to the point begun at. Said described land is reputed to be owned by Stanley P. Dennett, et als, and contains three hundred ninety-five acres, more or less		

.

-

#### PENOBSCOT COUNTY WILD LANDS-Continued

STATE TAX.

# 1281 Снар. 446

11

### PENOBSCOT COUNTY WILD LANDS-Concluded.

Townships.	Tax.	
T. NO. 1, NORTH DIVISION, (formerly Summit Plantation), part of, being a lot of land in the southeast part of said township, bounded and described as follows: Beginning at a point one mile west of the east line and one-half mile north of the south line of said township; thence north 94 rods, more or less; thence northwesterly 150 rods, more or less; thence west 136 rods, more or less; thence south 143 rods. more or less; thence southeast 119 rods, more or less; thence east 107 rods, more or less, to the point of beginning. Said described land is reputed to be owned by C. A. Gray and contains two hundred thirty- seven acres, more or less.	One dollar and ninety-six cents	1 96
GRAND FALLS PLANTATION, (formerly township No. 2, North Division), containing twenty-two thousand eighty acres, more or less	One hundred ninety-eight dollars and seventy-two cents	198 72
Total	Nine thousand two hundred sixty-three dollars and twenty-seven cents	\$9,263 27

STATE TAX.

.0

Townships.	Tax.	
No. 1, R. 6, W. E. L. S	Six dollars and seventy-five cents	\$6 75
No. 2, R. 6, W. E. L. S	Sixteen dollars and fifty cents	16 50
No. 6, R. 6, W. E. L. S	Five dollars and forty-eight cents	548
No. 7, R. 6, W. E. L. S	Nine dollars	9 00
No. 8, R. 6, W. E. L. S	Ten dollars and eighty cents	10 80
A, R. 7, W. E. L. S., in northeast part	Four dollars and ninety-seven cents	4 97
A, R. 7, W. E. L. S., in south part	Nine dollars and sixty cents	960
No. 1, R. 7, W. E. L. S	Thirteen dollars and fifty cents	13 50
No. 2, R. 7, W. E. L. S	Twelve dollars and ninety-six cents	12 96
No. 3, R. 7, W. E. L. S	Nine dollars	9 00
No. 4, R. 7, W. E. L. S	Seven dollars and fifty cents	7 50
No. 5, R. 7, W. E. L. S	Seven dollars and twelve cents	7 12
No. 6, R. 7, W. E. L. S	Seven dollars and fifty cents	7 50
No. 7, R. 7, W. E. L. S	Seven dollars and ninety-two cents	7 92
No. 8, R. 7, W. E. L. S	Seven dollars and fifty cents	7 50
A, R. 8 and 9, W. E. L. S.	Five dollars and forty cents	5 40
No. 1, R. 8, W. E. L. S	Three dollars and twenty-four cents	3 24
No. 2, R. 8, W. E. L. S	Seven dollars and twenty cents	7 20

## PENOBSCOT COUNTY PUBLIC LANDS.

.

•

# STATE TAX.

1283 Снар. 446

STATE TAX.

Tax.		
Eight dollars and nine cents	8	09
Three dollars	3	00
Three dollars	3	00
Six dollars	6	00
Seven dollars and eighty-seven cents	7	87
Ten dollars and fifty cents	10	50
Nine dollars	9	00
Seven dollars and fifty cents	7	50
Two dollars and seventy cents	2	70
Twelve dollars and ninety-six cents	12	<b>9</b> 6
Seven dollars and twenty cents	7	20
Seven dollars and twenty cents	7	7 20
Three dollars and thirty cents	3	30
Two hundred forty dollars and twenty-six cents	\$240	) 26

## PENOBSCOT COUNTY PUBLIC

Townships.
No. 3, R. 8, W. E. L. S
No. 4, R. 8, W. E. L. S
No. 5, R. 8, W. E. L. S
No. 6, R. 8, W. E. L. S
No. 7, R. 8, W. E. L. S
No. 8, R. 8, W. E. L. S.
No. 4, Indian Purchase, W. E. L. S
No. 3, R. 1, N. B. P. P.
No. 5, R. 1, N. B. P. P
No. 2, R. 8, N. W. P
No. 2, R. 9, N. W. P
No. 3, R. 9, N. W. P
Hopkins Academy Grant
Total

Towns.	Tax.	
Abbot	Five hundred nineteen dollars and fifty-four cents	\$519 54
Atkinson	Four hundred sixty-five dollars and thirty-two cents	465 32
Blanchard	Two hundred forty-one dollars and twenty-three cents	241 23
Brownville	One thousand five hundred ninety-eight dollars and twelve cents	1,598 12 3,012 75
Foxeroft Greenville Guilford	Two thousand four hundred thirty-six dollars and eighty- three cents	2,436 83 1,471 07 2,042 60
Nedford	Two hundred seventy-eight dollars and fifteen cents	278 15
Milo Monsor Orneville	Two thousand nine hundred seventy-seven dollars and forty-three cents Seven hundred seventy-three dollars and eighty-seven cents Three hundred twenty-six dollars and thirteen cents	2,977 43 773 87 326 13
Parkman	Seven hundred dollars and fifty-five cents	700 55
Sangerville SebecShirlev	One thousand six hundred and twenty dollars and nine- ty-five cents Five hundred twenty-six dollars and fifteen cents Two fundred sixty-two dollars and fifteen cents	1,620 95 526 15 262 15

.

## PISCATAQUIS COUNTY.

STATE TAX.

4

1

# PISCATAQUIS COUNTY-Concluded.

Towns.	Tax.	
Wellington	Three hundred seventy-seven dollars and eleven cents	377 11
Williamsburg	One hundred fifty-five dollars and thirty-seven cents	155 37
Willimantie	Two hundred forty-six dollars and six cents	246 06
Total	Twenty thousand thirty-one dollars and thirty-eight cents	\$20,031 38

# STATE TAX.

Townships.	Tax.	
JAKEVIEW PLANTATION, (formerly T. No. 4, R. 8, N. W. P.), containing twenty-six thousand two hundred seventy acres, more or less	Four hundred seventy-two dollars and eighty-six cents	\$472 86
containing fourteen thousand five hundred eighty-four acres, more or less	One hundred thirty-one dollars and twenty-five cents	131 25
30WERBANK PLANTATION, (formerly T. No. 7, R. 8, N. W. P.), containing twenty-two thousand forty acres, more or less	Four hundred twenty-nine dollars and seventy-eight cents	429 78
2. NO. 4, R. 9, N. W. P., in common and undivided, according to a survey and plan of said township made and returned to the Land Office of the State of Maine by Silas Holman, et al, in 1822. Said township is reputed to be owned by the Charles Stetson estate, et als, and contains twenty-two thousand eighty acres, more or less	Two hundred ninety-eight dollars and eight cents	298 05
NO. 5, R. 9, N. W. P., part of, being the east part of said town- ship, bounded and described as follows: Beginning at the northeast corner of the town of Brownville, thence west along the north line of the town of Brownville 962 rods; thence north 480 rods, more or less, to the south line of the Public Lots; thence enst along the south line of said Public Lots 160 rods; thence north along the east line of said Public Lots 160 rods; thence west along the north line of the Public Lots 160 rods; thence north 972 rods, more or less, to the south line 962 rods to the west line of T. No. 4, R. 9, N. W. P.; thence south along said west line 1,932 rods to the point of beginning. Said described land contains eleven thousand one hundred thirty-six acres, more or less.	One hundred fifty dollars and thirty-three cents	150 33

.

STATE TAX.

1287 Снар. 446

í I

# PISCATAQUIS COUNTY WILD LANDS-Continued.

Townships.	Tax.	•
T. NO. 5, R. 9, N. W. P., part of, being the west part of said town- ship, bounded and described as follows: Beginning at the north- west corner of the town of Brownville; thence east along the north line of Brownville 300 rods, more or less; thence north 480 rods, more or less, to the south line of the Public Lot; thence west along said south line 160 rods; thence north along the west line of said Public Lots 480 rods; thence north 972 rods, more or less, to the south line 50 rods; thence north 972 rods, more or less, to the south line 50 r. B, R. 10, W. E. L. S.; thence west along the south lines of B, R. 10, and B, R. 11, W. E. L. S., 800 rods, more or less, to the east line of T. No. 6, R. 9, N. W. P.; thence south along the said east line 1,932 rods, more or less, to the point of beginning; excepting from said description the Snow Lot, so called, now said to be owned by A. F. Arbo. Said described land is reputed to be owned by the Piscataquis Iron Works and contains, with the exception noted, nine thousand eighty acres, more or less.	. One hundred twenty-two dollars and fifty-eight cents	122 58
T. NO. 5, R. 9, N. W. P., part of, being the Snow lot, so called. in the southwest part of said township, bounded and described as follows: Beginning on the south line of said township at the road leading to Katahdin Iron Works; thence east- erly on the town line 150 rods; thence northerly at right angles with the south line of said town 60 rods; thence west- erly and parallel to the south line 150 rods to the aforesaid road; thence north 24 degrees west 70.5 rods by said road; thence south 86 degrees west 9 rods by said road; thence north 41 degrees west 23 rods by said road; thence south 86 degrees east 94 rods on said townsbip; thence south 85 degrees east 94 rods on said town line to the point of beginning. Said lot is reputed to be owned by A. F. Arbo and contains one hundred ten acres, more or less	One dollar and forty-eight cents	1 48

T. NO. 6. R. 9. N. W. P., part of, being the entire township with the exception of the Mixer Tract, so called, in the southeast part of said township. Said described part of said township is reputed to be owned by the Piscataquis Iron Works and contains, exclusive of Public Lots, twenty-one thousand six hundred ninety-seven acres, more or less	Two hundred ninety-two dollars and ninety-one cents	292 91
T. N. 6, R. 9, N. W. P., part of, being the Mixer Tract, so called, in the southeast part of said township, bounded and described as follows: Beginning at the southwest corner of T. No. 5, R. 9, N. W. P.; thence north along the west line of said T. No. 5, R. 9, N. W. P., 480 rods, more or less; thence west 1,080 rods, more or less; thence south 480 rods, more or less, to the south line of said township; thence east along said south line 1,080 rods, more or less; to the point begun at. Said tract contains, exclusive of Public Lot, three thousand forty acres, more or less	Forty-one dollars and four cents	41 04
T. NO. 7, R. 9, N. W. P., in common and undivided, according to a survey and plan of said township made and returned to the Land Office of the State of Maine by Silas Holman, in 1822. Said township is reputed to be owned by the H. F. Eaton estate and contains twenty thousand six hundred fifty acres, more or less	Two hundred seventy-eight dollars and seventy-seven	
ELLIOTTSVILLE PLANTATION, (formerly T. No. 8, R. 9, N. W. P.), containing thirty-one thousand six hundred fifty acres,	cents	278 77
more or less	Three hundred fifty-six dollars and six cents	356 06

STATE TAX.

1289 Chap. 446

STATE TAX.

## PISCATAQUIS COUNTY WILD LANDS-Continued.

PISCATAQUIS COUNTY	WILD LANDS-Continued.	
Townships.	Tax.	
NO. 3, R. 5, B. K. P., E. K. R., (Little Squaw), part of, being a tract of land in the northeast part of said township bounded and described as follows: Beginning at the northeast corner of said township; thence south along the west line of the town of Greenville four miles, more or less; thence west two miles and a half, more or less, to the east line of said Appleton, et als; thence north one and a half miles, more or less, it hence north one and a half miles, more or less, to the east line of said Appleton, et als; thence west one-half mile to the east line of said Appleton, et als; thence west one-half mile to the east line of bard said to be owned by J. S. & F. T. Bradstreet; thence north along said east line two and a half miles, more or less, to the south line of T. No. 2, R. 6, B. K. P., E. K. R.; thence east along said south line three miles, more or less, to the point of beginning, according to a survey and plan of said township made by Calvin S. Doughty, et als, in 1849, and recorded in the Piscataquis County Registry of Deeds plan book, page 53. Said tract is reputed to be owned by the Great Northern Paper Co., and contains seven thoasand eight hundred thirty-five acres, more or less	One hundred seventeen dollars and fifty-two cents	117 52
reputed to be owned by Dr. C. C. Hall, et als, and contains two thousand five hundred acres, more or less	Eighteen dollars and seventy-five cents	18 75

- T. NO. 3, R. 5, B. K. P. E. K. R., (Little Squaw), part of, being a tract of land in the northwest part of said township, bounded and described as follows: On the north by the south line of township No. 2, R. 6, B. K. P., E. K. R.; on the east by land said to be owned by the Great Northern Paper Co.; on the south by land said to be owned by F. H. Appleton, et als; on the west by the east line of township No. 2, R. 5, B. K. P., E. K. R.; according to a survey and plan of said township made by Calvin S. Doughty in 1849 and recorded in Piscataquis County Registry of Deeds, plan book, page 53. Said tract is reputed to be owned by J. S. & F. T. Bradstreet and contains four thousand acres, more or less.
- T. NO. 3, R. 5, B. K. P., E. K. R., (Little Squaw), part of, being a tract of land in the southwest part of said township, bounded and described as follows: On the north by land said to be owned by J. S. & F. T. Bradstreet and by land said to be owned by the Great Northern Paper Co.; on the east by land said to be owned by the Great Northern Paper Co., by land said to be owned by Dr. C. C. Hall, et als, and by the west line of the Public Lot; on the south by the north line of the town of Shirley; on the west by the east line of T. No. 2, R. 5, B. K. P., E. K. R., according to a survey and plan of said township made by Calvin S. Doughty in 1849 and recorded in Piscataquis County Registry of Deeds, plan book, page 53. Said tract is reputed to be owned by F. H. Appleton, et als, in common and undivided, and contains seven thousand seven hundred
- T. NO. 2, R. 6, B. K. P., E. K. R., (Big Squaw). Said township is reputed to be owned by the M. G. Shaw Lumber Co., and contains, exclusive of Public Lot, nineteen thousand four hundred twenty-five acres, more or less\_\_\_\_\_\_
- T. NO. 1, R. 9, W. E. L. S., in common and undivided, according to a survey and plan of said township made and returned to the Land Office of the State of Maine by Joseph Norris, in 1827. Said township is reputed to be owned by the S. F. Hersey estate, et al, and contains, exclusive of Public Lot, twenty-two thousand forty acres, more or less.
- Sixty dollars
   60 00

   One hundred fifteen dollars and fifty-seven cents.....
   115 57

   Three hundred forty-nine dollars and sixty-five cents.....
   349 65

   One hundred eighty-one dollars and eighty-three cents....
   181 83
- STATE TAX

11

# PISCATAQUIS COUNTY WILD LANDS-Continued.

-

Townships.	Tax.	
T. NO. 2, R. 9, W. E. L. S., in common and undivided, according to a survey and plan of said township made and returned to the Land Office of the State of Maine by Joseph L. Kelsey, et al, in 1832. Said township is reputed to be owned by the S. F. Hersey estate, et als, and contains, exclusive of Public Lot, twenty-two thousand forty acres, more or less	Two hundred fourteen dollars and eighty-nine cents	214 89
T. NO. 3, R. 9, W. E. L. S., (Mt. Katahdin), in common and un- divided, according to a survey and plan of said township made and returned to the Land Office of the State of Maine by Joseph Norris, in 1827. Said township is reputed to be owned by the S. H. Blake estate, et als, and contains, exclusive of Public Lot, twenty-two thousand forty acres, more or less	One hundred sixty-five dollars and thirty cents	165 30
T. NO. 4, R. 9, W. E. L. S., according to a survey and plan of said township made and returned to the Land Office of the State of Maine by Zebulon Bradley, in 1833. Said township is reputed to be owned by the Katahdin Pulp & Paper Co., and contains, exclusive of Public Lot, twenty-two thousand forty acres, more or less	One hundred eighty-one dollars and eighty-three cents	181 83
T. NO. 5, R. 9, W. E. L. S., in common and undivided, according to a survey and plan of said township made and returned to the Land Office of the State of Maine by John Webber, et al, in 1832. Said township is reputed to be owned by P. A. Strick- land, et als, and contains, exclusive of Public Lot, twenty-two thousand seventeen acres, more or less	One hundred thirty-two dollars and ten cents	132 10

- T. NO. 6, R. 9, W. E. L. S., (Trout Brook Town), part of, being sections 1 to 12, inclusive; also the north part of sections 13 and 14, and sections 15, 16, 17, 18, 21, 22, 23, 24, 27, 28, 29, 30, 33, 34, 35 and 36, or five-sixths part of said township, according to a survey and plan of said township made and returned to the Land Office of the State of Maine by Isaac S. Small, et als, in 1834. Said five-sixths part described is reputed to be owned by the Katahdin Pulp & Paper Co., and contains nineteen thousand six hundred ninety-one acres, more or less\_\_\_\_\_
- T. NO. 6, R. 9, W. E. L. S., (Trout Brook Town), part of, being the south part of sections 13 and 14, and that part of section 19 not included in the Public Lot, 20, 26, 31 and 32, in said township, or one-sixth of said township, according to a survey and plan of said township made and returned to the Land Office of the State of Maine by Isaac S. Small, et als, in 1834. Said one-sixth part described is reputed to be owned by the Umbagog Paper Co., and contains three thousand nine hundred thirty-eight acres, more or less\_\_\_\_\_
- T. NO. 7, R. 9, W. E. L. S., part of, being the east half of said township, in common and undivided, according to a survey and plan of said township made and returned to the Land Office of the State of Maine by David Haynes, in 1849. Said east half is reputed to be owned by the Thomas W. Baldwin estate, et als, and contains, exclusive of Public Lot, ten thousand nine hundred ninety-eight acres, more or less\_\_\_\_\_
- T. NO. 7. R. 9. W. E. L. S., part of, being the southwest quarter of said township, in common and undivided, according to a survey and plan of said township made and returned to the Land Office of the State of Maine by David Haynes, in 1849. Said southwest quarter is reputed to be owned by the estate of Arad Thompson, et als, and contains five thousand seven hundred forty-nine acres, more or less\_\_\_\_\_

Two hundred fifty-one dollars and six cents	251 06
٩	
Thirty-five dollars and forty-four cents	35 44
One hundred sixty-four dollars and ninety-seven cents	164 97
Sixty-eight dollars and ninety-nine cents	68 99

STATE TAX.

# PISCATAQUIS COUNTY WILD LANDS-Continued.

Townships.	Tax.	
T. NO. 7, R. 9, W E. L. S., part of, being the northwest quarter of said township, according to a survey and plan of said township made and returned to the Land Office of the State of Maine by David Haynes, in 1849. Said northwest quarter is reputed to be owned by Tabor D. Bailey and contains, exclusive of Public Lot, five thousand two hundred forty-nine acres, more or less	Sixty-two dollars and ninety-nine cents	<b>62</b> 99
T. NO. S. R. 9, W. E. L. S., in common and undivided, according to a survey and plan of said township made and returned to the Land Office of the State of Maine by John Webber, et al, in 1832. Said township is reputed to be owned by the Boynton Land Co., et als, and contains, exclusive of Public Lot, twenty- one thousand nine hundred ninety-eight acres, more or less	Two hundred sixty-three dollars and ninety-seven cents	263 97
T. NO. 9, R. 9, W. E. L. S., in common and undivided, according to a survey and plan of said township made and returned to the Land Office of the State of Maine by Isaac S. Small, et al, in 1848. Said township is reputed to be owned by D. l'ingree, et als, and contains, exclusive of Public Lot, twenty-one thou- sand nine hundred sixty-nine acres, more or less	Two hundred forty-seven dollars and fifteen cents	247 15
T. NO. 10, R. 9, W. E. L. S., in common and undivided, according to a survey and plan of said township made and returned to the Land Office of the State of Maine by Isaac S. Small, in 1848. Said township is reputed to be owned by D. Pingree, et als, and contains, exclusive of Public Lot, twenty-three thousand forty-eight acres, more or less	° Two hundred forty-two dollars	242 00
T. A, R. 10, W. E. L. S., in common and undivided, according to a survey and plan of said township made and returned to the Land Office of the State of Maine by Caleb Leavitt, in 1834. Said township is reputed to be owned by John Cassidy, et al, and contains, exclusive of Public Lot, twenty-two thousand forty acres, more or less	One hundred eighty-one dollars and eighty-three cents,	181 83

STATE TAX.

T. B. R. 10, W. E. L. S., in common and undivided, according to a survey and plan of said township made and returned to the Land Office of the State of Maine by Joseph Norris, in 1827, not including in said description the Philbrook farm, so called, in said township, containing 283 acres. Said township, with the exception noted, contains, exclusive of Public Lot, sixteen thousand one hundred thirty-six acres, more or less.....

T. B. R. 10, W. E. L. S., part of, being the Philbrook Farm, so called, in said township. Said farm is reputed to be owned by F. H. Drummond and contains two hundred eighty-eight acres, more or less\_\_\_\_\_\_

- T. NO. 1, R. 10, W. E. L. S., in common and undivided, according to a survey and plan of said township made and returned to the Land Office of the State of Maine by Joseph Norris, in 1827. Said township is reputed to be owned by James Adams, et als, and contans, exclusive of Public Lot, twenty-two thousand forty acres, more or less
- T. NO. 3, R. 10, W. E. L. S., in common and undivided, according to a survey and plan of said township made and returned to the Land Office of the State of Maine by Joseph Norris, in 1827. Said township is reputed to be owned by D. L'ingree, et als, and contains, exclusive of Public Lot, twenty-two thousand forty acres, more or less.
- T. NO. 4, R. 10, W. E. L. S., part of, being the north half of said township, in common and undivided, according to a survey and plan of said township made and returned to the Land Office of the State of Maine by John Webber, et al, in 1832. Said north half is reputed to be owned by the Charles V. Lord estate and contains, exclusive of Public Lot, ten thousand five hundred eighty-five acres, more or less.
- One hundred thirty-three dollars and twelve cents-----133 12 Two dollars and fifty-nine cents------2 59 Two hundred thirty-one dollars and forty-two cents-231 42 Two hundred forty-seven dollars and ninety-five cents.... 247 95 Two hundred forty-seven dollars and ninety-five cents\_... 247 95 One hundred nineteen dollars and eight cents 119 08

П

Townships.	Tax.	
T. NO. 4, R. 10, W. E. L. S., part of, being the south half of said township, according to a survey and plan of said township made and returned to the Land Office of the State of Maine by John Webber, et al, in 1332. Said half township is reputed to be owned by J. P. Bass, et als, and contains, exclusive of Public Lot, eleven thousand six hundred fifty-five acres, more or less	One hundred thirty-one dollars and twelve cents	131 12
T. NO. 5, R. 10, W. E. L. S., part of, being the east half of said township, according to a survey and plan of said township made and returned to the Land Office of the State of Maine by E. Stewart, in 1339. Said east half is reputed to be owned by the estate of S. P. Strickland and contains, exclusive of Public Lot, eleven thousand forty-three acres, more or less	One hundred forty dollars and eighty cents	140 80
T. NO. 5, R. 10, W. E. L. S., part of, being the southwest quarter of said township, according to a survey and plan of said town- ship made and returned to the Land Office of the State of Maine by E. Stewart, in 1839. Said southwest quarter is re- puted to be owned by the Katahdin Pulp & Paper Co., and contains, exclusive of Public Lot, five thousand five hundred ten acres, more or less	Forty-nine dollars and fifty-nine cents	49 58
T. NO. 5. R. 10, W. E. L. S., part of, being the northwest quarter of said township, in common and undivided, according to a survey and plan of said township made and returned to the Land Office of the State of Maine by E. Stewart, in 1330. Said northwest quarter is reputed to be owned by J. P. & C. P. Webber, et als, and contains, exclusive of Public Lot, five thousand seven hundred thirty-two acres, more or less	Seventy-three dollars and eight cents	73 08

# L'ISCATAQUIS COUNTY WILD LANDS-Continued.

8	T. NO. 6, R. 10, W. E. L. S., in common and undivided, according to a survey and plan of said township made and returned to the Land Office of the State of Maine by Zebulon Bradley, in 1833. Said township is reputed to be owned by the Moses Gid- dings estate, et als, and contains, exclusive of Public Lot, twenty-two thousand seven hundred twenty-nine acres, more	
N	or less	Two hundred seventy-two dollars and seventy-five cents o One hundred ninety-three dollars and seventy-eight cents
	T. NO. 8, R. 10, W. E. L. S., in common and undivided, according to a survey and plan of said township made and returned to the Land Office of the State of Maine by Zebulon Bradley, et al, in 1833. Said township is reputed to be owned by D. Pin- gree, et als, and contans, exclusive of Public Lot, twenty-two thousand seven hundred sixty acres, more or less	Two hundred seventy-three dollars and twelve cents
	T. NO. 9, R. 10, W. E. L. S., in common and undivided, according to a survey and plan of said township made and returned to the Land Office of the State of Maine by Isaac S. Small, in 1848. Said township is reputed to be owned by D. Pingree, et als, and contains, exclusive of Public Lot, twenty-two thousand nine hundred eighty-seven acres, more or less	Two hundred forty-one dollars and thirty-seven cents
	T. NO. 10, R. 10, W. E. L. S., in common and undivided, according to a survey and plan of said township made and returned to the Land Office of the State or Maine by Isaac S. Small, et al, in 1848. Said township is reputed to be owned by D. Pingree, et als, and contains, exclusive of Public Lot, twenty-four thou- sand three hundred ninety-three acres, more or less	Two hundred ninety-two dollars and seventy-two cents-
	T. A. R. 11, W. E. L. S., in common and undivided, according to a survey and plan of said township made and returned to the Land Office of the State of Maine by Joseph Norris, in 1827. Said township is reputed to be owned by John Cassidy, et als, and contains, exclusive of Public Lot, twenty-three thousand one hundred six acres, more or less	Two hundred seventy-seven dollars and twenty-seven cents

STATE TAX.

272 75

193 78

273 12

241 37

292 72

277 27

**12**97 Снар. 446

-----

11

# PISCATAQUIS COUNTY WILD LANDS-Continued.

Townships.	Tax.	
T. B, R. 11, W. E. L. S., part of, being sections 1, 2, 3, 4, 5, 9, 10, 11, 14, 16, 17, 18, 19 and lot 21, and that part of 20 not included in the Public Lot, according to a survey and plan of said town- ship made and returned to the Land Office of the State of Maine by D. Parker. Said sections are reputed to be owned by the Harriet S. Griswold estate, et als, and contain eight thousand five hundred seventy-seven acres, more or less	One hundred twenty-eight dollars and sixty-six cents	128 66
B, R. 11, W. E. L. S., part of, being section 7 in said township, in common and undivided, according to a survey and plan of said township made and returned to the Land Office of the State of Maine by D. Parker. Said section is reputed to be owned by F. H. Drummond, et als, and contains six hundred forty acres, more or less.	Nine dollars and sixty cents	9 60
2. B, R. 11, W. E. L. S., part of, being sections 13, 15, 24, 25, 31, and the north half of section 8, in common and undivided, according to a survey and plan of said township made and returned to the Land Office of the State of Maine by D. Parker. Said sec- tions are reputed to be owned by J. H. Smith, et als. and con- tain three thousand three hundred thirty acres, more or less	Forty-nine dollars and ninety-five cents	49 95
B. R. 11, W. E. L. S., part of, being sections 22, west half of 23, 26, 27, 28, 20, 30, 32, 33, 34, 35 and 36, A. B. C. D. E and F, in common and undivided, according to a survey and plan of said township made and returned to the Land Office of the State of Maine, by D. Parker. Said sections are reputed to be owned by the estate of Harriet S. Griswold, et als, and contain thirteen thousand one hundred eighty-three acres, more or less	• One hundred ninety-seven dollars and seventy-five cents	197 75
NO. 1, R. 11, W. E. L. S., in common and undivided, according to a survey and plan of said township made and returned to the Land Office of the State of Maine by Joseph Norris, in 1827. Said township is reputed to be owned by J. P. Bass, et als, and contains, exclusive of Public Lot, twenty-two thousand forty acres, more or less	Two hundred forty-seven dollars and ninety-five cents	247 95

STATE TAX.

- T. NO. 2. E. 11, W. E. L. S., (Rainbow Town), part of, being sections 1, 9, 3, 7, 9, 10, 11, 13, 14, 15, 16, 19, 20, 21, 22, 25, 26, 27, 28, 29, 30, 31, 32, 33, 34, 35 and 36, in common and undivided, according to a survey and plan of said township made and returned to the Land Office of the State of Maine by Zebulon Bradley, in 1842. Said sections are reputed to be owned by A. W. Benson, et als, and contain seventeen thousand four hundred thirty-three acres, more or less
- T. NO. 2, R. 11, W. E. L. S., (Rainbow Town), part of, being sections 4, 5, 6, 12, 17, 23 and 24, in common and undivided, according to a survey and plan of said township made and returned to the Land Office of the State of Maine by Zebulon Bradley, in 1842. Said sections are reputed to be owned by the heirs of C. G. Sterns and contain four thousand six hundred seven acres, more or less\_\_\_\_\_\_
- T. NO. 3, R. 11, W. E. L. S., in common and undivided, according to a survey and plan of said township made and returned to the Land Office of the State of Maine by Joseph Norris, in 1827. Said township is reputed to be owned by Frances P. Hallett, et als, and contains, exclusive of Public Lot, twenty-three thousand acres, more or less------

T. NO. 4, R. 11, W. E. L. S., part of, being the west and northeast parts of said township, bounded and described as follows: Beginning at the northwest corner of T. No. 3, R. 11, W. E. L. S.; thence east along the north line of said township three miles, 48 rods; thence north three miles; thence east three miles to the west line of T. No. 4, R. 10, W. E. L. S.; thence north along said west line three miles, 264 rods to the south line of T. No. 5, R. 11, W. E. L. S.; thence west along said south line of T. No. 5, R. 11, W. E. L. S.; thence west along said south line of T. No. 5, R. 11, W. E. L. S.; thence west along said south line six miles and 48 rods, to the east line of T. No. 4, R. 12, W. E. L. S.; thence south along said tract is reputed to be owned by J. Hopkins Smith, et als, and contains, exclusive of Public Lot, twenty thousand one hundred three acres, more or less

- .

STATE TAX.

1299 Снар. 446

PISCATAQUIS COUNTY WILD LANDS-Continued.

Townships.	Tax.	
T. NO. 4, R. 11, W. E. L. S., part of, being a tract of land in the southeast part of said township, bounded and described as follows: Beginning at the southeast corner of said township; thence west along the south line of said township three miles; thence north 336 rods; thence east one mile; thence south 80 rods; thence east two miles, to the east line of said township; thence south along the east line of said township to the point of beginning. Said tract is reputed to be owned by Rosalie Waterman and contains one thousand six hundred ninety-six acres, more or less	Twenty-two dollars and ninety cents	22 90
T. NO. 4, R. 11, W. E. L. S., part of, being a tract of land in the southeast part of said township, bounded and described as follows: Beginning on the east line of said township 256 rods from the southeast corner thereof and on the north line of land said to be owned by Rosalie Waterman; thence west along said north line two miles; thence north 80 rods; thence west one mile to the east line of land said to be owned by J. Hop- kins Smith. et als; thence north along the east line of said Smith, et als, 447 rods; thence east three miles to the east line of said township; thence south along said east line 527 rods to the point of beginning. Said tract is reputed to be owned by Engel & McNulty, in common and undivided, and contains three thousand two acres, more or less	Forty dollars and fifty-three cents	40 53
T. NO. 4, R. 11, W. E. L. S., part of, being a tract of land in the southeast part of said township, bounded and described as follows: Beginning at a pont on the east line of said township 733 rods from the southeast corner of said township and on the north line of land said to be owned by Engel & McNulty: thence west along said north line three miles; thence north 177 rods; thence east three miles to the east line of said township; thence south along said east line 177 rods, to the point of beginning. Said tract is reputed to be owned by Laura A. McNulty and contains one thousand sixty-two acres, more or less	Fourteen dollars and thirty-four cents	14 34

STATE TAX.

T. NO. 5, R. 11, W. E. L. S., in common and undivided, according to a survey and plan of said township made and returned to the Land Office of the State of Maine by William P. Parrott, et als, in 1840. Said township is reputed to be owned by the Boynton Land Co., et als, and contains, exclusive of Public Lot, twenty-two thousand three hundred eighty-three acres, more or less	• Three hundred two dollars and seventeen cents	302 17	
T. NO. 6, R. 11, W. E. L. S., in common and undivided, according to a survey and plan of said township made and returned to the Land Office of the State of Maine by William P. Parrott, et al. in 1840. Said township is reputed to be owned by the Prentiss estate and contains, exclusive of Public Lot, twenty- two thousand forty acres, more or less	Two hundred sixty-four dollars and forty-eight cents	264 48	
T. NO 7. R. 11, W. E. L. S., in common and undivided, according to a survey and plan of said township made and returned to the Land Office of the State of Maine by William P. Parrott, et al, in 1840. Said township is reputed to be owned by the S. H. Blake estate, et als, and contains, exclusive of Public Lot, twenty-two thousand eight hundred three acres, more or less	Two hundred seventy-three dollars and sixty-four cents	273 64	U FILL
NO. 8, R. 11, W. E. L. S., part of, being a tract of land in the north part of said township, bounded and described as follows: Beginning at the northwest corner of T. No. 8, R. 10, W. E. L. S.; thence south along the west line of said T. No. 8, R. 10, to the north line of land said to be owned by D. Pingree, et als; thence west along said north line to the east line of section number 7 in said township No. 8, R. 11, W. E. L. S.; thence north along the east line of said section 7 and thence in the same direction 252 rods, more or less; thence west 480 rods, more or less, to the west line of said township; thence north along said north line of said township; thence east along said north line to the point of beginning. Said tract is reputed to be owned by Engel & Lumbert, in common and undivided, and contains five thousand seven hundred ninety-nine acres, more or less.	Sixty dollars and eighty-nine cents	60 89	

.

۰

STATE TAX.

Снар. 446 .1301

۰

.

# STATE TAX.

# PISCATAQUIS COUNTY WILD LANDS-Continued.

Townships.	Tax.
T. NO. 8. R. 11, W. E. L. S., part of, being the south three-quarters of said township, bounded and described as follows: Beginning at the southwest corner of T. No. 8, R. 10, W. E. L. S.; thence north along the west line of said township No. 8, R. 10, W. E. L. S.; thence north along the south line of land said to be owned by Engel & Lumbert: thence west along the said south line to the east line of section 7; thence north along the east line of section 7 to the north line of said township; thence south along said west line of said township; thence south along said west line to the north line of T. No. 7, R. 11, W. E. L. S.; thence east along said north line of T. No. 7, R. 11, W. E. L. S.; thence east along said north line to the point of beginning. Said tract is reputed to be owned by D. Pingree, et als, and contains, exclusive of Public Lot, sixteen thousand three hundred ninety-five acres, more or less.	One hundred ninety-six dollars and seventy-four cents 196 74
T. NO. 9, R. 11, W. E. L. S. part of, being the north half of said township, in common and undivided, according to a survey and plan of said township made and returned to the Land Office of the State of Maine by Noah Barker, in 1848. Said half town- ship is reputed to be owned by the Fish River Lumber Co., and contains, exclusive of Public Lot, eleven thousand one hundred acres, more or less	One hundred thirty-three dollars and twenty cents 133 20
T. NO. 9. R. 11, W. E. L. S., part of, being the south half of said township, in common and undivided, according to a survey and plan of said township made and returned to the Land Office of the State of Maine by Noah Barker, in 1848. Said half town- ship is reputed to be owned by D. Pingree, et als, and contains, exclusive of Public Lot, eleven thousand one hundred acres, more or less	One hundred thirty-three dollars and twenty cents 133 20

- T. NO. 10, R. 11, W. E. L. S., according to a survey and plan of said township made and returned to the Land Office of the State of Maine by Noah Barker, in 1848. Said township is reputed to be owned by the American Realty Co., et al, and contains twenty-two thousand seven hundred sixty acres, more or less

- ". NO. 8, R. 10, N. W. P., (Bowdoin College West), part of, being the east three-eighths part of said township, in common and undivided, according to a survey and plan of said township made by Louis Oakes, et als, a committee appointed by the Supreme Judicial Court for Piscataquis County for the partition of said township. Said east part is reputed to be owned by the Hinckley heirs, et als, and contains eight thousand six

hundred forty acres, more or less\_\_\_\_\_

Two hundred thirty-eight dollars and ninety-eight cents	- 238 98
One hundred ninety-four dollars and forty cents	<b>↓</b> 194 40
One hundred three dollars and sixty-eight cents	. 103 68
One hundred twenty-nine dollars and sixty cents	129 60

STATE TAX.

1303 Chap. 446

×

STATE TAX.

# PISCATAQUIS COUNTY WILD LANDS-Continued.

Townships.	Tax.	
T. NO. 8, R. 10, N. W. P., (Bowdoin College West), part of, being the west five-eighths part of said township, according to a sur- vey and plan of said township made by Louis Oakes, et als, a committee appointed by the Supreme Judicial Court for Pis- cataquis County for the partition of said township. Said west part is reputed to be owned by the Moosehead Investment Co., and contains, exclusive of Public Lot, thirteen thousand four hundred forty acres, more or less-	Two hundred one dollars and sixty cents	201 60
T. A. R. 12. W. E. L. S., part of, being the north part of said town- ship, being that part set off to Wesleyan Academy, according to a survey and plan of said tract made and returned to the Land Office of the State of Maine by Hiram Rockwood, in 1831. Said tract is reputed to be owned by J. S. & F. T. Bradstreet and contains, exclusive of Public Lot, eleven thousand forty acres, more or less		140.04
T. A. R. 12, W. E. L. S., part of, being the south part of said town- ship, in common and undivided, according to a survey and plan of said south part made and returned to the Land Office of the State of Maine by Joseph Norris, in 1827. Said south part is reputed to be owned by the estate of Harriet S. Griswold, et als, and contains, exclusive of Public Lot, thirteen thousand seven hundred seventy-five acres, more or less	One hundred forty-nine dollars and four cents	149 04 185 96
T. NO. 1, R. 12, W. E. L. S., part of, being the north two-thirds part of said township, in common and undivided, according to a survey and plan of said township made and returned to the Land Office of the State of Maine by Joseph Norris, in 1827. Said two-thirds is reputed to be owned by the Great Northern Paper Co., et als, and contains, exclusive of Public Lot, four- teen thousand seven hundred twenty acres, more or less	One hundred seventy-six dollars and sixty-four cents	176 6 <del>4</del>

\*

T. NO. 1, R. 12, W. E. L. S., part of, being the south one-third part of said township, according to a survey and plan of said township made and returned to the Land Office of the State of Maine by Zebulon Bradley, et als, in 1843. Said one-third is reputed to be owned by J. S. & F. T. Bradstreet and contains, exclusive of Public Lot, seven thousand three hundred sixty acres, more or less Ninety-three dollars and eighty-four cents\_\_\_\_\_ 93 84 T. NO. 2, R. 12, W. E. L. S., part of, being sections 1, 2, that part of section 7 lying west of Black brook, sections 28, 29, 30, 31, 36 and the west half of section 34, known as the "Neally Lots." according to a survey and plan of said township made by Edwin and Thomas Rose. Said sections are reputed to be owned by John Cassidy and contain five thousand one hundred fifty-six acres, more or less\_\_\_\_\_ 69 61 Sixty-nine dollars and sixty-one cents T. NO. 2, R. 12, W. E. L. S., part of, being sections 4, 5, 6, 10, 11 and 12, in common and undivided, known as the "Pickering Lots," according to a survey and plan of said township made by Edwin and Thomas Rose. Said sections are reputed to be owned by the heirs of H. E. Prentiss, et als, and contain three thousand eight hundred sixteen acres, more or less 51 62 Fifty-one dollars and fifty-two cents\_\_\_\_\_ T. NO. 2, R. 12, W. E. L. S., part of, being sections 3, that part of section 7 lying east of Black brook, sections 8, 9, 13, 14, 15, 16, 17, 18, 19, 20, 21, 22, 23, 24, 25, 26, 27, 32 and 33, in common and un-divided, known as the "Clark Lots," according to a survey and plan of said township made by Edwin and Thomas Hose. Said sections are reputed to be owned by John Cassidy, et als, and contain thirteen thousand sixty-eight acres, more or less\_\_\_\_\_ One hundred seventy-six dollars and forty-iwo cents----176 42 T. NO. 3, R. 12, W. E. L. S., part of, being the east half of said township, according to a survey and plan of said township made and returned to the Land Office of the State of Maine by Edwin Rose, in 1834. Said half is reputed to be owned by J. P. & C. P. Webber and contains, exclusive of Public Lot, eleven One hundred twenty-three dollars and ninety-seven cents 123 97 thousand twenty acres, more or less\_\_\_\_\_

11

# PISCATAQUIS COUNTY WILD LANDS-Continued.

Townships.	Tax.	
T. NO. 3, R. 12, W. E. L. S., part of, being the west half of said township, according to a survey and plan of said township made and returned to the Land Office of the State of Maine by Edwin Rose, in 1834. Said half is reputed to be owned by F. H. Appleton, et al, and contains, exclusive of Public Lot, eleven thousand twenty acres, more or less	One hundred fifteen dollars and seventy-one cents	J15 71
T. NO. 4, R. 12, W. E. L. S., part of, being sections 4, 5, 6, 10, 11, 12, 16, 17, 18, 21, 22, 23, 26, 27, 28, 31, 32 and 33, according to a survey and plan of said township made and returned to the Land Office of the State of Maine by Caleb Leavitt, et als, in 1835. Said sections are reputed to be owned by Abbie P. Godfrey, et als, and contain, in common and undivided, exclusive of Public Lot, eleven thousand seventy-two acres, more or less.	One hundred sixteen dollars and twenty-six cents	116 26
T. NO. 4, R. 12, W. E. L. S., part of, being sections 2, 3, 7, 8, 9, 13, 14, 15, 19, 20, 24, 25, 29, 30, 34, 35, 36, 37 and 38, and that part of section I not included in the Public Lot. Said sections are reputed to be owned by the Great Northern Paper Co., and contain ten thousand eight hundred fifty-two acres, more or less	One hundred sixty-two dollars and seventy-eight cents	162 78
T. NO. 5, R. 12, W. E. L. S., in common and undivided, according to a survey and plan of said township made and returned to the Land Office of the State of Maine by William P. Parrott, et al, in 1840. Said township is reputed to be owned by the Hinckley heirs, et als, and contains, exclusive of Public Lot, twenty-three thousand three hundred thirty-seven acres, more or less	Three hundred fifteen dollars and five cents	315 05

- T. NO. 6, R. 12. W. E. L. S., in common and undivided, according to a survey and plan of said township made and returned to the Land Office of the State of Maine by William P. Parrott, et al. in 1840. Said township is reputed to be owned by John Cassidy, et als. and contains, exclusive of Public Lot, twentytwo thousand five hundred fifty-four acres, more or less......
- T. NO. 7, R. 12, W. E. L. S., part of, being the entire township with the exception of two lots of 500 acres and 200 acres respectively. in common and undivided, according to a survey and plan of said township made by Daniel Barker, in 1850. Said township, with the exceptions noted, is reputed to be owned by the Boynton Land Co., et als, and contains, exclusive of Public Lot, twenty-two thousand five hundred four acres, more or less.....
- T. NO. 7, R. 12, W. E. L. S., part of, being a lot in the southwest quarter of said township, according to a survey and plan of said township made by Daniel Barker, in 1850. Said lot, known as Chamberlain Farm, contains five hundred acres, more or less
- T. NO. 7. R. 12. W. E. L. S., part of, being a lot in the northwest quarter of said township, according to a survey and plan of said township made by Daniel Barker, in 1850. Said lot contains two hundred acres, more or less------
- T. NO. S. R. 12, W. E. L. S., (Soper Mountain), in common and undivided, according to a survey and plan of said township made and returned to the Land Office of the State of Maine by William P. Parrott, et al, in 1340. Said township is reputed to be owned by D. Pingree, et als, and contains, exclusive of Public Lot, twenty-two thousand one hundred twenty-four acres, more or less ------
- T. NO. 9. R. 12. W. E. L. S., part of, being the north half of said township. according to a survey and plan of said township made and returned to the Land Office of the State of Maine by R. B. Tarbox, et als, in 1849. Said north half is reputed to be owned by the Fish River Lumber Co., and contains ten thousand six hundred ninety-two acres, more or less\_\_\_\_\_\_
- Two hundred seventy dollars and sixty-five cents 270 65 Two hundred seventy dollars and five cents 270 05 Six dollars 6 00 Two dollars and forty cents\_\_\_\_\_ 2 40 Three hundred ninety-eight dollars and twenty-three cents 398 23 One hundred four dollars and twenty-five cents\_\_\_\_\_ 104 25

1307

STATE TAX.

PISCATAQUIS COUNTY WILD LANDS—Continued.		
Townships.	Tax.	
T. NO. 9, R. 12, W. E. L. S., part of, being the south half of said township, in common and undivided, according to a survey and plan of said township made and returned to the Land Office of the State of Maine by R. B. Tarbox, et als, in 1849. Said south half is reputed to be owned by D. Pingree, et als, and contains ten thousand six hundred ninety-two acres, more or less	One hundred twenty-eight dollars and thirty cents	128 30
T. NO. 10, R. 12, W. E. L. S., in common and undivided, according to a survey and plan of said township made and returned to the Land Office of the State of Maine by Noah Barker, in 1847, not including the Heron Lake Dam Lot, so called. Said town- ship is reputed to be owned by the S. F. Hersey estate, et als, and contains, exclusive of Public Lot, twenty-one thousand two hundred seventy-six acres, more or less	Two hundred twenty-three dollars and forty cents	<b>2</b> 23 <b>4</b> 0
T. NO. 10, R. 12, W. E. L. S., part of, being a tract of land situated in the southeast corner of the west one-half of said township and on the Allegash river. Said lot, known as the Heron Lake Dam Lot, contains seven hundred fourteen acres, more or less	Seven dollars and fifty cents	7 50
T. A. R. 13. W. E. L. S., with the exception of the Sawyer Farm, so called, according to a survey and plan of said township made by William P. Oakes, in 1399. Said township is reputed to be owned by the Hollingsworth & Whitney Co., and contains, exclusive of Public Lot, twenty-one thousand seven hundred twenty acres, more or less	Four hundred seven dollars and twenty-five cents	407 25

# PISCATAOUIS COUNTY WILD LANDS-Continued.

- T. A 2. RANGES 13 AND 14, W. E. L. S., part of, in common and undivided, being a tract of land lying in the east part of said township, known as the Baker Mountain Tract, and bounded and described as follows: On the north by the south line of township A, R. 13, W. E. L. S.; on the east by the west line of the Public Lots; on the south by the north line of townships 7, R. 10, and 8, R. 10, N. W. P.; on the west by land said to be owned by S. R. Prentiss, et als. Said tract is reputed to be owned by J. P. & C. P. Webber, et als, and contains two thousand six hundred ninety-five acres, more or less......
- T. A 2, RANGES 13 AND 14, W. E. L. S., part of, in common and undivided, bounded and described as follows: On the north by the south line of townships A, R. 13, and A, R. 14, W. E. L. S.; on the east by land said to be owned by J. P. & C. P. Webber, et als: on the south by the north line of township 8, R. 10, N. W. P., and the town of Greenville; on the west by Moosehead Lake, not including in said description two shore lots on Moosehead Lake of 100 acres and 82 acres, respectively. Said tract is reputed to be owned by S. R. Prentiss, et als, and contains fourteen thousand two hundred seventy acres, more or less.
- T. A 2, RANGES 13 AND 14, W. E. L. S., part of, being a shore lot on Moosehead Lake, in the southwest part of said township. Said lot is reputed to be owned by the Burnt Jacket Camp Club and contains one hundred acres, more or less.....

Н

# PISCATAQUIS COUNTY WILD LANDS-Continued.

Townships.	Tax.	
T. A 2, RANGES 13 AND 14, W. E. L. S., part of, being a shore lot on Moosehead Lake at the end of the point north of Beaver Cove. Said lot is reputed to be owned by Charles B. Dunn and contains eighty-two acres, more or less	One dollar and twenty-three cents	1 23
T. NO. 1, R. 13, W. E. L. S., part of, being sections 1, 2, 3, 7, 8, 9, 13, 14, 19, 20, 21, 22, 23, 24, 25, 26, 37, 29, 30, 31, 32, 33, 34, 35 and 36, in common and undivided, according to a survey and plan of said township made and returned to the Land Office of the State of Maine by Isaac S. Small in 1842. Said sections are reputed to be owned by the H. W. & Eliza A. Bradbury estate and contain fourteen thousand nine hundred acres, more or less	Two hundred forty-five dollars and elghty-five cents	245 85
T. NO. 1, R. 13, W. E. L. S., part of, being sections 4, 5, 10, 11, 16 and 17, in said township, according to a survey and plan of said township made and returned to the Land Office of the State of Maine by Isaac S. Small, in 1842. Said sections are reputed to be owned by C. F. Woodard and contain three thousand eight hundred twenty-eight acres, more or less	Fifty-one dollars and sixty-eight cents	51 68
T. NO. 1, R. 13, W. E. L. S., part of, being sections 6, 12 and 18, in common and undivided, according to a survey and plan of said township made and returned to the Land Office of the State of Maine by Isaac S. Small, in 1842. Said sections are reputed to be owned by the Bradley Land & Lumber Co., et al, and con- tain one thousand eight hundred fifty-two acres, more or less	Thirty dollars and fifty-six cents	30 56

- T. NO. 2, R. 13, W. E. L. S., part of, being that part of said township that lies westerly and southerly of Ragged Lake and Ragged stream, according to a survey and plan of said township made and returned to the Land Office of the State of Maine by Joseph L. Kelsey, in 1831. Said described land is reputed to be owned by the Great Northern Paper Co., and contains thirteen thousand eight hundred forty acres, more or less------
- T. NO. 2, R. 13, W. E. L. S., part of, being that part of said township that lies easterly and northerly of Ragged Lake and stream, according to a survey and plan of said township made and returned to the Land Office of the State of Maine by Joseph L. Kelsey, in 1831. Said described land is reputed to be owned by T. U. Coe and contains five thousand one hundred eighty-one acres, more or less

- One hundred eighty-six dollars and eighty-four cents..... 186 84 69 94 Sixty-nine dollars and ninety-four cents 142 One dollar and forty-two cents 281 01 Two hundred eighty-one dollars and one cent\_\_\_\_\_ 291 56 Two hundred ninety-one dollars and fifty-six cents\_\_\_\_\_

Ш

# PISCATAQUIS COUNTY WILD LANDS-Continued.

Townships.	Tax.	
T. NO. 5, R. 13, W. E. L. S., (Chesuncook), part of, being the tract of land conveyed by the State of Maine to the Maine Female Seminary, in common and undivided, according to a survey and plan of said township made and returned to the Land Office of the State of Maine by Mark Barker. Said tract is reputed to be owned by D. Pingree, et al, and contains three thousand nine hundred ninety-three acres, more or less	Fifty-three dollars and ninety-one cents	53 91
T. NO. 5, R. 13, W. E. L. S., (Chesuncook), part of, being the entire township, in common and undivided, not including the Maine Female Seminary Grant and the settlers' lots at the head of Chesuncook Lake, according to a survey and plan of said town- ship made and returned to the Land Office of the State of Maine by D. Barker, in 1859. Said township, with the exceptions noted, is reputed to be owned by John Cassidy, et als, and contains fourteen thousand four hundred nineteen acres, more or less	One hundred seventy-three dollars and three cents	173 03
T. NO. 5, R. 13, W. E. L. S., (Chesuncook), part of, being lot A of the settlers' lots, so called, according to a survey and plan of said township made and returned to the Land Office of the State of Maine by D. Barker, in 1859. Said lot contains one hundred fifty-four acres, more or less		-
T. NO. 5, R. 13, W. E. L. S., (Chesuncook), part of, being lot B of the settlers' lots, so called, according to a survey and plan of said township made and returned to the Land Office of the State of Maine by D. Barker, in 1859. Said lot contains one hundred fifty-one acres, more or less	Two dollars and thirty-one cents	2 31 2 26
T. NO. 5, R. 13, W. E. L. S., (Chesuncook), part of, being lot C of the settlers' lots, so called, according to a survey and plan of said township made and returned to the Land Office of the State of Maine by D. Barker, in 1359. Said lot contains one hundred ninety-two acres, more or less	Two dollars and eighty-eight cents	2 26
		× 60

STATE TAX.

	T. NO. 5, R. 13, W. E. L. S., (Chesuncook), part of, being lot D of the settlers' lots, so called, according to a survey and plan of said township made and returned to the Land Office of the State of Maine by D. Barker, in 1859. Said lot contains one hundred seventy-four acres, more or less	•	
83	T. NO. 5, R. 13, W. E. L. S., (Chesuncook), part of, being lot F of the settlers' lots, so called, according to a survey and plan of said township made and returned to the Land Office of the State of Maine by D. Barker, in 1859. Said lot contains one hundred forty-seven acres, more or less	Two dollars and sixty-one cents	2 61 2 21
1	T. NO. 5, R. 13, W. E. L. S., (Chesuncook), part of, being lot G of the settlers' lots, so called, according to a survey and plan of said township made and returned to the Land Office of the State of Maine by D. Barker, in 1859. Said lot contains one hundred fifty-one acres, more or less	Two dollars and twenty-seven cents	<b>2</b> 27
	T. NO. 5, R. 13, W. E. L. S., (Chesuncook), part of, being lot H of the settlers' lots, so called, according to a survey and plan of said township made and returned to the Land Office of the State of Maine by D. Barker, in 1859. Said lot contains one hundred sixty-four acres, more or less	Two dollars and forty-six cents	2 46
£	T. NO. 5, R. 13, W. E. L. S., part of, being lot E of the settlers' lots, so called, according to a survey and plan of said lot made and returned to the Land Office of the State of Maine by D. Barker, in 1859. Said lot contains one hundred acres, more or less	One dollar and fifty cents	1 50
	T. NO. 5, R. 13, W. E. L. S., part of, being lot I of the settlers' lots, so called, according to a survey and plan of said lot made by D. Barker, in 1859. Said lot contains one hundred fifty-five acres, more or less	Two dollars and thirty-three cents	2 33
	T. NO. 6, R. 13, W. E. L. S., in common and undivided, according to a survey and plan of said township made and returned to the Land Office of the State of Maine by William P. Parrott, et al, in 1840. Said township is reputed to be owned by John Cassidy, and contains, exclusive of Public Lot, twenty-one thousand nine hundred eighty-three acres, more or less	Two hundred ninety-six dollars and seventy-eight cents	<b>2</b> 96 73

1313 Снар. 446

# PISCATAQUIS COUNTY WILD LANDS-Continued.


Townships.	Tax.	
NO. 7, R. 13, W. E. L. S., in common and undivided, according to a survey and plan of said township made and returned to the Land Office of the State of Maine by William P. Parrott, et al, in 1840. Said township is reputed to be owned by D. Pingree, et als, and contains, exclusive of Public Lot, twenty- three thousand two hundred seventy-two acres, more or less	Two hundred ninety-six dollars and seventy-three cents	296 73
. NO. 3, R. 13, W. E. L. S., (Eagle Lake), in common and un- divided, according to a survey and plan of said township made and returned to the Land Office of the State of Maine by Wil- liam P. Parrott, et al, in 1840. Said township is reputed to be owned by D. Pingree, et als, and contains, exclusive of Public Lot, twenty-two thousand eight hundred thirty-five acres, more or less	Two hundred ninety-one dollars and fifteen cents	291 15
. NO. 9, R. 13, W. E. L. S., in common and undivided, according to a survey and plan of said township made and returned to the Land Office of the State of Maine by Noah Barker, in 1847. Said township is reputed to be owned by D. Pingree, et als, and contains, exclusive of Public Lot, twenty-two thousand three hundred eighty-three acres, more or less	Two hundred sixty-eight dollars and sixty cents	263 60
. NO. 10, R. 13, W. E. L. S., part of, being the south half and the northeast quarter, in common and undivided, according to a survey and plan of said township made and returned to the Land Office of the State of Maine by Noah Barker, in 1347. Said described land is reputed to be owned by the American Realty Co., et als, and contains, exclusive of Public Lot, sixteen thou- sand six hundred eighty-nine acres, more or less	One hundred seventy-five dollars and twenty-four cents	175 24
NO. 10, R. 13, W. E. L. S., part of, being the northwest quarter of said township, in common and undivided, according to a survey and plan of said township made by Noah Barker, in 1847. Said described land is reputed to be owned by the estate of George and heirs of I. Stetson, et al, and contains, exclusive of Public Lot, five thousand five hundred sixty-three acres, more or less	• Fifty-eight dollars and forty-one cents	58 ±1

STATE TA

TAX.

- T. A, R. 14, W. E. L. S., (Lily Bay), with the exception of lot 1, according to a survey and plan of said township made by Robert Scammon, in 1837. Said township is reputed to be owned by the Hollingsworth & Whitney Co., and contains, exclusive of Public Lot, eighteen thousand four acres, more or less\_\_\_\_\_\_
- T. A. R. 14, W. E. L. S., part of, being lot 1, in the northeast corner of said township, according to a survey and plan of said township made by Robert Scammon, in 1837. Said lot is reputed to be owned by C. L. Sawyer and contains one hundred sixty acres, more or less
- T. NO. 1, R. 14, W. E. L. S., (Spencer Bay), part of, being the north part of said township, in common and undivided, bounded and described as follows: Beginning on the east shore of Spencer Bay in Moosehead Lake at the north line of A, R. 14, W. E. L. S.; thence east along the north line of A, R. 14, W. E. L. S.; thence east along the north line of alad said to be owned by the Bradbury estate; thence west along the south line of said Bradbury to the shore of Spencer Bay to the point of beginning. Said described land is reputed to be owned by William Stanford Stevens, et als, and contains eleven thousand three hundred live acres, more or less

T. NO. 1, R. 14, W. E. L. S., (Blake Town), part of, being the south part of said township, in common and undivided, bounded and described as follows: Beginning on Moosehead Lake at the south line of Day's Academy Grant; thence easterly along the south line of Day's Academy Grant; thence north along said east line of said Day's Academy Grant; thence north along said east line two miles, 296 rods, to the south line of Middlesex Canal, W. E. L. S.; thence east along said south line seven miles, 64 rods, to the south line of X, R. 14, W. E. L. S.; thence east along said south line of T. No. 1, R. 13, W. E. L. S.; thence week line of T. No. 1, R. 13, W. E. L. S.; thence south along said west line to the north line of land said to be owned by William S. Stevens, et als; thence westerly along said north line to the shore of Spencer Bay; thence along the shore of Spencer Bay; thence along the shore of Spencer Bay; thence along the Bradbury estate, et als, and contains, exclusive of Public Lot, eleven thousand three hundred five acres, more or less.......



1315 Снар. 446

.

# PISCATAQUIS COUNTY WILD LANDS-Continued.

•

•

-

.

Townships.	Tax.	
X, R. 14, W. E. L. S., according to a survey and plan of said town- ship made and returned to the Land Office of the State of Maine by Joseph L. Kelsey, in 1831. Said tract is reputed to be owned by John Cassidy and contains, exclusive of Public Lot, five thousand seven hundred fifty-four acres, more or less	Eighty-six dollars and thirty-one cents	86 31
T. NO. 3, RANGES 14 AND 15, W. E. L. S., part of, being the east part of said township, in common and undivided, according to a survey and plan of said township made and returned to the Land Office of the State of Maine by Josiah Spaulding, et als, in 1845. Said east part is reputed to be owned by Abbie P. God- frey, et als, and contains, exclusive of Public Lot, seventeen thousand nine hundred twenty-eight acres, more or less	Two hundred forty-two dollars and three cents	<b>24</b> 2 U3
T. NO. 3. RANGES 14 AND 15, W. E. L. S., part of, being a tract of land lying in the northeast part of the west part of said town- ship, in common and undivided, bounded and described as fol- lows: On the north by the south line of township 4, R. 14, W. E. L. S.; on the east, south and west by land said to be owned by F. H. and M. S. Appleton. Said tract is reputed to be owned by John Ross, et als, and contains one thousand eight hundred fifty-six acres, more or less	Twenty-seven dollars and eighty-four cents	27 84
T. NO. 3, RANGES 14 AND 15, W. E. L. S., part of, being a tract of land lying in the southeast part of the west part of said town- ship, in common and undivided, bounded and described as fol- lows: On the north by the Public Lot; on the east by the west line of the east part of said township; on the south and west by land said to be owned by F. H. and M. S. Appleton. Said tract is reputed to be owned by John Ross, et als, and contains two thousand seven hundred twenty-five acres, more or less	Forty dollars and eighty-eight cents	40 88

- T. NO. 3, RANGES 14 AND 15, W. E. L. S., part of, being a tract of land lying in the northwest part of the west part of said township, in common and undivided, bounded and described as follows: On the north, east and south by land said to be owned by F. H. and M. S. Appleton; on the west by the east line of township known as Seboomook. Said tract is reputed to be owned by John Ross, et als, and contains one thousand three hundred ninety-two acres, more or less\_\_\_\_\_\_
- T. NO. 3, RANGES 14 AND 15, W. E. L. S., part of, being the entire west part of the township, in common and undivided, with the exception of three tracts described as follows: A tract lying in the northeast part of the said west part and containing 1,854 acres; a tract lying in the southeast part of said west part and containing 2,725 acres; and a tract lying in the northwest part of said west part and containing 1,392 acres. Said west part of said township, with the exceptions noted, is reputed to be owned by John Ross, et als, and contains, exclusive of Public Lot, seventeen thousand two hundred sixteen acres, more or less....
- T. NO. 4, R. 14, W. E. L. S., part of, being the southeast quarter of said township, in common and undivided, according to a survey and plan of said township made and returned to the Land Office of the State of Maine by Zebulon Bradley, et al, in 1833. Said southeast quarter is reputed to be owned by John Cassidy, et als, and contains, exclusive of Public Lot, six thousand two hundred fourteen acres, more or less\_\_\_\_\_\_

Twenty dollars and eighty-eight cents	20 88	
Two hundred fifty-eight dollars and twenty-four cents	258 24	
Eighty-three dollars and eighty-nine cents	83 89	
Two hundred fifty-one dollars and sixty-six cents	251 66	

# STATE TAX.

STATE

TAX.

# FISCATAQUIS COUNTY WILD LANDS-Continued.

Townships.	Tax.	
T. NO. 5. R. 14, W. E. L. S., in common and undivided, according to a survey and plan of said township made by Josiah Spauld- ing, et als, in 1845. Said township is reputed to be owned by P. A. Strickland and contains, exclusive of Public Lot, twenty- one thousand seven hundred seventy-three acres, more or less	Two hundred ninety-three dollars and ninety-four cents	293 94
T. NO. 6. R. 14, W. E. L. S., part of, being the north half of said township, in common and undivided, according to a survey and plan of said township made and returned to the Land Office of the State of Maine by R. B. Tarbox, et als, in 1849. Said north half is reputed to be owned by John Cassidy, and contains, exclusive of Public Lot, eleven thousand three hundred eighty- nine acres, more or less	One hundred forty-five dollars and twenty-one cents	145 <b>21</b>
F. NO. 6, R. 14, W. E. L. S., part of, being the south half of said township, in common and undivided, according to a survey and plan of said township made and returned to the Land Office of the State of Maine by R. B. Tarbox, et als, in 1849. Said south half is reputed to be owned by Chas. P. Stetson, et als, and con- tains, exclusive of Public Lot, eleven thousand three hundred eighty-nine acres, more or less.	One hundred forty-five dollars and twenty-one cents	145 21
I. NO. 7, R. 14, W. E. L. S., part of, being the west half and the northeast quarter of said township, in common and undivided, according to a survey and plan of said township made and returned to the Land Office of the State of Maine by William P. Parrott, in 1841. Said three-quarters is reputed to be owned by D. Pingree, et als, and contains, exclusive of Public Lot, seventeen thousand nine hundred eighty-four acres, more or less	Two hundred forty-two dollars and seventy-eight cents	242 78

T. NO. 7. R. 14, W. E. L. S., part of, being the southeast quarter of said township, in common and undivided, according to a survey and plan of said township made and returned to the Land Office of the State of Maine by William P. Parrott, in 1841. Said quarter is reputed to he owned by D. Pingree, et als, and contains, exclusive of Public Lot, five thousand nine hun- dred ninety-five acres, more or less	Seventy-six dollars and forty-four cents	76 <del>41</del>
T. NO. 8, R. 14, W. E. L. S., in common and undivided, according to a survey and plan of said township made and returned to the Land Office of the State of Maine by William P. Parrott, in 1841. Said township is reputed to be owned by D. Pingree, et als, and contains, exclusive of Public Lot, twenty-two thou- sand eight hundred twenty acres, more or less	Two hundred seventy-three dollars and eighty-four cents	273 84
T. NO. 9, R. 14, W. E. L. S., in common and undivided, according to a survey and plan of said township made and returned to the Land Office of the State of Maine by Isaac S. Small, et als, in 1848. Said township is reputed to be owned by the Bradley Land Co., et als, and contains, exclusive of Public Lot, twenty- two thousand five hundred fifty-eight acres, more or less	Two hundred seventy dollars and seventy cents	270 70
T. NO. 10, R. 14, W. E. L. S., in common and undivided, according to a survey and plan of said township made and returned to the Land Office of the State of Maine by Isaac S. Small, et als, in 1848. Said township is reputed to be owned by the estate of George and heirs of I. Stetson, et als, and contains, exclusive of Public Lot, twenty-three thousand one hundred twenty-three acres. more or less	Two hundred forty-two dollars and seventy-nine cents	242 79
SUGAR ISLAND, situated in Moosehead Lake, according to a survey and plan of said island made and returned to the Land Office of the State of Maine by Joseph Norris, in 1827, Said island contains five thousand four hundred thirty-two acres, more or less	One hundred ninety-five dollars and fifty-five cents	195 55
DEER ISLAND, situated in Moosehead Lake. according to a survey and plan of said island made and returned to the Land Office of the State of Maine by Joseph Norris, in 1827. Said island contains two thousand two hundred forty-two acres, more or less	Eighty dollars and seventy-one cents	80 71

.\*

-

Снар. 446 1319

## Townships. Tax. MIDDLESEX CANAL, so called, being one of the two townships of land conveyed by deed of the Land Agent of the Commonwealth of Massachusetts to the proprietors of the Middlesex Canal and lying east of Moosehead Lake, according to the surrey and plan of said township made by Andrew Strong and Eben Greenleaf, in September, 1816, said deed being recorded in the Land Office of the State of Maine, volume 5, page 99. Said township is reputed to be owned by the estate of George and heirs of I. Statson, and contains, exclusive of Public Lot, twenty-two thousand eighty acres, more or less Three hundred sixty-four dollars and thirty-two cents .... 364 32 DAY'S ACADEMY, so called, part of, being the tract of land conveyed by the deed of the Land Agent of the Commonwealth of Massachusetts to Day's Academy, December 14, 1816, and re-corded in the Land Office of the State of Maine, volume 4, page 139, excepting a lot of 50 acres near the south line of said township said to be owned by the Hajoalmean Club: also a lot of 89 acres situated on Moosehead Lake in the northwest part of said township: also a lot of land of 380 acres situated on Kineo Bay and Moosehead Lake in the western part of said township, said to be owned by the Kineo Co. Said tract, with the exceptions noted, is reputed to be owned by the Hollingsworth & Whitney Co., and contains, exclusive of Public Lot, fourteen thousand seven hundred fifty-two acres, more or less------Three hundred nine dollars and seventy-nine cents-----309 79 DAY'S ACADEMY, so called, part of, being a lot in the south part of said township, bounded and described as follows: On the north and east by land of the Hollingsworth & Whitney Co.; on the south by the south line of said Day's Academy Grant; on the west by land of Hollingsworth & Whitney Co. Said lot is reputed to be owned by the Hajoalmean Club and contains fifty acres, more or less 1 05 One dollar and five cents DAY'S ACADEMY, so called, part of, being a lot in the northwest part of said township, on the shore of Moosehead Lake. Said lot is reputed to be owned by Frank Smith and Levi Folsom and contains eighty-nine acres, more or less One dollar and eighty-seven cents 1 87

# PISCATAQUIS COUNTY WILD LANDS-Continued.

1320 Снар.

446

- DAY'S ACADEMY, so called, part of, being a lot in the west part of said township on the shore of Moosehead Lake, bounded and described as follows: Beginning on the east shore of Kineo Bay; thence north 44 degrees east 385 rods; thence north 46 degrees west 201 rods to the shore of Moosehead Lake; thence south along said shore of Moosehead Lake to the point of beginning, according to a survey and plan of said lot made by William P. Oakes, in 1893. Said described lot is reputed to be owned by the Kineo Co. and contains 380 acres. more or less.-
- T. NO. 4, R. 15, W. E. L. S., in common and undivided, according to a survey and plan of said township made and returned to the Land Office of the State of Maine by Zebulon Bradley, et al, in 1833. Said township is reputed to be owned by John Cassidy, et als, and contains, exclusive of Public Lot, twenty thousand four hundred sixty-five acres, more or less\_\_\_\_\_\_
- T. NO. 5, R. 15, W. E. L. S., part of, being the south half and the northeast quarter of said township, in common and undivided, according to a survey and plan of said township made and returned to the Land Office of the State of Maine by Zebulon Bradley, in 1843. Said south half and northeast quarter is reputed to be owned by the Harriet S. Griswold estate, et als, and contains, exclusive of Public Lot, sixteen thousand three hundred eighty-nine acres, more or less\_\_\_\_\_\_
- T. NO. 5, R. 15, W. E. L. S., part of, being the northwest quarter of said township, in common and undivided, according to a survey and plan of said township made and returned to the Land Office of the State of Maine by Zebulon Bradley, in 1843. Said northwest quarter is reputed to be owned by D. Pingree, et als, and contains, exclusive of Public Lot, five thousand four hundred sixty-three acres, more or less......
- T. NO. 6, R. 15, W. E. L. S., in common and undivided, according to a survey and plan of said township made and returned to the Land Office of the State of Maine by William P. Parrott, in 1841. Said township is reputed to be owned by D. Pingree, et als, and contains, exclusive of Public Lot, twenty-two thousand six hundred fifty acres, more or less.

STATE TAX

1321 Снар. 44(

STATE

TAX.

# PISCATAQUIS COUNTY WILD LANDS-Concluded.

Townships.	Tax.	
T. NO. 7, R. 15, W. E. L. S., part of, being the east part of said township, in common and undivided, according to a survey and plan of said township made and returned to the Land Office of the State of Maine by William Dwelley, Jr., in 1851. Said east part is reputed to be owned by James H. Smith, et als, and contains, exclusive of Public Lot, eleven thousand seven hundred eighty-eight acres, more or less	One hundred fifty-nine dollars and fourteen cents	<b>1</b> 59 14
T. NO. 7, R. 15, W. E. L. S., part of, being the west part of said township, in common and undivided, according to a survey and plan of said township made and returned to the Land Office of the State of Maine by William Dwelley, Jr., in 1851. Said west part is reputed to be owned by the estate of George and heirs of I. Stetson, et als, and contains, exclusive of Public Lot, eleven thousand three hundred sixty-eight acres, more or less	One hundred thirty-six dollars and forty-two cents	136 42
C. NO. 8, R. 15, W. E. L. S., in common and undivided, according to a survey and plan of said township made and returned to the Land Office of the State of Maine by William P. Parrott, in 1851. Said township is reputed to be owned by the estate of George and heirs of I. Stetson, et als, and contains, exclusive of Public Lot, twenty-two thousand seven hundred twenty-two acres, more or less	Two hundred fifty-five dollars and sixty-two cents	<b>2</b> 55 62
F. NO. 9, R. 15, W. E. L. S., in common and undivided, according to a survey and plan of said township made and returned to the Land Office of the State of Maine by Isaac S. Small, et al. in 1848. Said township is reputed to be owned by the estate of George and heirs of I. Stetson, et als, and contains, exclusive of Public Lot, twenty-two thousand nine hundred fifty acres, more or less	Two hundred fifty-eight dollars and eighteen cents	258 18

T. NO. 10, R. 15, W. E. L. S., in common and undivided, according to a survey and plan of said township made and returned to the Land Office of the State of Maine by Isaac S. Small, in 1848. Said township is reputed to be owned by D. Pingree, et als, and contains, exclusive of Public Lot, twenty-two thousand two hundred ninety acres, more or less	Two hundred thirty-four dollars and four cents	234 04
MOOSE ISLAND, situated in Moosehead Lake, according to a sur- vey and plan of said island made and returned to the Land Office of the State of Maine by Joseph Norris, in 1827. Said island contains three hundred acres, more or less	Nine dollars	9 00
KINEO, so called, being the peninsula extending into Moosehead Lake from the east side of said lake and lying immediately westerly and contiguous to Day's Academy Grant, according to a survey and plan of said Kineo made and returned to the Land Office of the State of Maine by Joseph Norris, in 1827. Said Kineo contains one thousand one hundred tifty acres, more or less	Four hundred fifty dollars	<b>4</b> 50 00
FARM ISLAND, situated in Moosehead Lake, according to a sur- vey and plan of said island made and returned to the Land Office of the State of Maine by Joseph Norris, in 1827. Said island contains five hundred acres, more or less	Fifteen dlolars	15 00
KINGSBURY PLANTATION, (formerly township No. 3, R. 2, B. K. P., E. K. R.), containing twenty-four thousand acres, more or less	Two hundred eighty-eight dollars	288 00
Total	Twenty-five thousand nine hundred sixty dollars and ninety cents	\$25,960 90

.

STATE TAX.

# PISCATAQUIS COUNTY PUBLIC LANDS.

Townships.	
No. 3, R. 5, B. P. E. K. R.	
No. 2, R. 6, B. P. E. K. R	
No. 1, R. 9, W. E. L. S	
No. 2, R. 9, W. E. L. S	
No. 3, R. 9, W. E. L. S	
No. 4, R. 9, W. E. L. S	
No. 5, R. 9, W. E. L. S	
No. 6, R. 9, W. E. L. S	
No. 7, R. 9, W. E. L. S	
No. 8, R. 9, W. E. L. S	
No. 9, R. 9, W. E. L. S	
No. 10, R. 9, W. E. L. S.	
A, R. 10, W. E. L. S	
B, R. 10, W. E. L. S	
No. 1, R. 10, W. E. L. S	
No. 2, R. 10, W. E. L. S.	
No. 3, R. 10, W. E. L. S.	
No. 4, R. 10, W. E. L. S	
No. 5, R. 10, W. E. L. S.	
No. 6, R. 10, W. E. L. S.	

Tax.		
Five dollars and seventy-six cents	\$5	76
Fifteen dollars and eighty-four cents	15	84
Six dollars and forty-eight cents	6	48
Eight dollars and twenty-five cents	8	25
Six dollars	6	00.
Six dollars and seventy-five cents	6	75
Four dollars and fifty cents	4	50
Six dollars	6	00
Twelve dollars	12	00
Ten dollars and fifty cents	10	50
Nine dollars and seventy-five cents	9	75
Nine dollars	9	00
Six dollars and forty-eight cents	6	48
Five dollars and ten cents	5	10
Eight dollars and sixty-four cents	8	64
Nine dollars and thirty-six cents	9	36
Nine dollars and thirty-six cents	9	36
Nine dollars and seventy-five cents	9	75
Ten dollars and fifty cents	10	50
Ten dollars and fifty cents	10	50

No. 7, R. 10, W. E. L. S.	Six dollars and seventy-five cents	6 75
No. 8, R. 10, W. E. L. S.	Ten dollars and fifty cents	10 50
No. 9, R. 10, W. E. L. S.	Nine dollars	9 <b>0</b> 0
No. 10, R. 10, W. E. L. S	Ten dollars and fifty cents	10 50
A, R. 11, W. E. L. S	Ten dollars and fifty cents	10 50
B, R. 11, W. E. L. S	Thirteen dollars and fifty cents	13 50
No. 1, R. 11, W. E. L. S	Nine dollars and seventy-five cents	9 75
No. 2, R. 11, W. E. L. S	Twelve dollars and ninety-six cents	12 9 <b>6</b>
No. 3, R. 11, W. E. L. S	Nine dollars and seventy-five cents	975
No. 4, R. 11, W. E. L. S	Twelve dollars	12 00
No. 5, R. 11, W. E. L. S	Twelve dollars	12 00
No. 6, R. 11, W. E. L. S	Ten dollars and fifty cents	10 50
No. 7, R. 11, W. E. L. S	Ten dollars and fifty cents	10 50
No. 8, R. 11, W. E. L. S	Ten dollars and fifty cents	10 50
No. 9, R. 11, W. E. L. S.	Ten dollars and fifty cents	10 50
No. 10, R. 11, W. E. L. S	Nine dollars	9 00
A, R. 12, W. E. L. S	Eleven dollars and fifty-two cents	11 52
No. 1, R. 12, W. E. L. S	Ten dollars and eight cents	10 08
No. 2, R. 12, W. E. L. S.	Eleven dollars and fifty-two cents	11 52
No. 3, R. 12, W. E. L. S	Eight dollars and sixty-four cents	8 64
No. 4, R. 12, W. E. L. S	Eleven dollars and twenty-five cents	11 25
No. 5, R. 12, W. E. L. S	Twelve dollars	12 00
No. 6. R. 12, W. E. L. S	Ten dollars and fifty cents	10 50

•

.

STATE TAX.

Townships.	Tax.	
No. 7, R. 12, W. E. L. S	Ten dollars and fifty cents	10 50
No. 8, R. 12, W. E. L. S.	Sixteen dollars and fifty cents	16 50
No. 9, R. 12, W. E. L. S.	Nine dollars	9 00
No. 10, R. 12, W. E. L. S	Nine dollars	9 00
A, R. 13, W. E. L. S.	Eighteen dollars	18 00
A 2, R. 13 and 14, W. E. L. S	Eight dollars and seventy-five cents	8 75
No. 1, R. 13, W. E. L. S	Thirteen dollars and fifty cents	13 50
No. 2, R. 13, W. E. L. S	Twelve dollars	12 00
No. 3, R. 13, W. E. L. S	Eleven dollars and twenty-five cents	11 25
No. 4, R. 13, W. E. L. S	Twelve dollars	12 00
No. 5, R. 13, W. E. L. S	Ten dollars and fifty cents	10 50
No. 6, R. 13, W. E. L. S	Twelve dollars	12 00
No. 7, R. 13, W. E. L. S	Eleven dollars and twenty-five cents	11 25
No. 8, R. 13, W. E. L. S	Eleven dollars and twenty-five cents	11 25
No. 9, R. 13, W. E. L. S	Ten dollars and fifty cents	10 50
No. 10, R. 13, W. E. L. S	Nine dollars	9 00
A, R. 14, W. E. L. S	Twenty-two dollars and fifty cents	22 50
No. 1, R. 14, W. E. L. S	Ten dollars and eighty cents	10 80
Middlesex Canal, W. E. L. S.	Fourteen dollars and forty cents	14 +0
No. 3, R. 14 and 15, W. E. L. S., east half	Ten dollars and thirty-one cents	10 31

#### PISCATAQUIS COUNTY PUBLIC LANDS-Continued

STATE TAX.

No. 3, R. 14 and 15, W. E. L. S., west half	Twelve dollars and ninety-six cents	12 96
No. 4, R. 14, W. E. L. S	Twelve dollars	12 00
No. 5, R. 14, W. E. L. S	Twelve dollars	12 00
No. 6, R. 14, W. E. L. S	Twelve dollars	12 00
No. 7, R. 14, W. E. L. S	Twelve dollars	12 00
No. 8, R. 14, W. E. L. S	Ten dollars and fifty cents	10 50
No. 9, R. 14, W. E. L. S	Ten dollars and fifty cents	10 50
No. 10, R. 14, W. E. L. S	Nine dollars	9 00
X, R. 14, W. E. L. S	Three dollars and thirty-eight cents	3 38
Day's Academy, R. 15, W. E. L. S	Nine dollars and thirty-six cents	9 36
No. 4, R. 15, W. E. L. S	Twelve dollars	12 00
No. 5, R. 15, W. E. L. S	Nine dollars	9 00
No. 6, R. 15, W. E. L. S	Eleven dollars and twenty-five cents	11 25
No. 7, R. 15, W. E. L. S	Ten dollars and fifty cents	10 50
No. 8, R. 15, W. E. L. S	Nine dollars and seventy-five cents	<b>9 7</b> 5
No. 9, R. 15, W. E. L. S	Nine dollars and seventy-five cents	9 75
No. 10, R. 15, W. E. L. S	Nine dollars	9 00
No. 4, R. 9, N. W. P	Eleven dollars and seventy-six cents	11 76
No. 5, R. 9, N. W. P	Seven dollars and sixty-eight cents	7 68
No. 6, R. 9, N. W. P	Eleven dollars and fifty-two cents	<b>11</b> 52

.

#### PISCATAQUIS COUNTY PUBLIC LANDS-Concluded.

Townships.	Tax.	
No. 7, R. 9, N. W. P	Twelve dollars	12 00
No. 7, R. 10, Bowdoin College East, N. W. P.	Eleven dollars and fifty-two cents	11 52
No. 8, R. 10, Bowdoin College West, N. W. P	Twelve dollars and ninety-six cents	12 96
Total	Eight hundred ninety-nine dollars and sixty-four cents	\$899 64

•

Towns.	Tax.	
Arrowsic	One hundred ninety-four dollars and sixty-three cents	\$194 63
Bath	Twenty-two thousand fifty-one dollars and three cents	22,051 03
Bowdoin	Nine hundred twenty-two dollars and thirteen cents	922 13
Bowdoinham Georgetown	One thousand six hundred forty-eight dollars and two cents	1.648 0: 801 58
Perkins	One hundred twenty-four dollars and forty-eight cents	124 48
Phippsburg Richmond Topsham	One thousand two hundred sixty dollars and eighty-three cents Two thousand nine hundred ninety-five dollars and eighty-one cents Three thousand six hundred one dollars and thirty cents	1,260 83 2,995 81 3,601 30
West Bath	Four hundred ninety-one dollars and fifty-nine cents	491 59
Woolwich	One thousand twenty-eight dollars and thirty cents	1,028 8
Total	Thirty-five thousand one hundred nineteen dollars and seventy cents	\$35,119 70

SAGADAHOC COUNTY.

Towns.	Tax.	
Anson	Two thousand two hundred forty-three dollars and sixty- seven cents Nine hundred twenty-seven dollars and forty cents	\$2,243 67 927 40
Bingham	Eight hundred fifty-nine dollars and ninety-eight cents	859 98
Cambridge	Three hundred eighty-six dollars and ninety-two cents	386 92
Canaan	Nine hundred four dollars and sixty-five cents	904 65
Concord	Two hundred forty-seven dolla: and seventy-one cents	247 71
Cornville	Nine hundred sixty dollars and ninety-nine cents	960 99
Detroit	Four hundred seventy-two dollars and sixty-five cents	472 65
Embden	Seven hundred ninety-seven dollars and eighty-five cents	797 85
Fai.field	Four thousand nine hundred ninety dollars and two cents Six hundred ninety-nine dollars and ninety-six cents	4,990 03 699 96
Hartland Madison	One thousand four hundred forty-six dollars and seven- ty-six cents Five thousand four hundred ninety-five dollars and eighteen cents	1,446 76 5,495 18 509 76
Mercer	Five hundred nine dollars and seventy-six cents	309 78 381 77
Moscow	Three hundred eighty-one dollars and seventy-seven cents	
New Portland	Eight hundred seventeen dollars and fifty-six cents	817 56
Norridgewock	One thousand seven hundred fifty-six dollars and nine teen cents	1,756 19


#### SOMERSET COUNTY.

Palmyra	One thousand forty-one dollars and ninety-five cents	1,041 95
Pittsfield	Four thousand five hundred forty-nine dollars and fifty-	4,549 56
Ripley	six cents Four hundred twenty-nine dollars and sixty-two cents.	4,549 56 429 62
St. Albans	One thousand two hundred twenty-two dollars and	1,222 80
Skowhegan	eighty cents Eleven thousand one hundred ninety-eight dollars and	,
Smithfield	thirty-three cents Four hundred sixty dollars and eighty-two cents	11,198 33 460 82
Solon	One thousand one hundred forty-five dollars and seventy-	1,145 78
Starks	eight cents Seven hundred two dollars and three cents	702 03
Brighton Pl.	Two hundred fifteen dollars and eighty-one cents	215 81
Carratunk Pl.	Two hundred ninety-two dollars and sixty-eight cents	292 68
Total	Forty-five thousand one hundred fifty-eight dollars and forty cents	\$45,158 40

#### SOMERSET COUNTY WILD LANDS.

Townships.	Tax.	
LEXINGTON PLANTATION, (formerly T. No. 2, R. 1, B. K. P., W. K. R.), containing twenty-two thousand forty acres, more or less	Two hundred forty-seven dollars and ninety-five cents	\$247 95
PLEASANT RIDGE PLANTATION, (formerly T. No. 1, R. 2, B. K. P., W. K. R.), containing thirteen thousand four hundred thirty-six acres, more or less	One hundred eighty-one dollars and forty cents	181 40
HIGHLAND PLANTATION, (formerly T. No. 2, R. 2, B. K. P., W. K. R.), containing twenty-two thousand forty acres, more or less	Two hundred fourteen dollars and ninety cents	214 90
CARRYING PLACE PLANTATION, (formerly T. No. 1, R. 3, B. K. P., W. K. R.), containing eight thousand eight hundred eighty-three acres, more or less	One hundred six dollars and fifty-seven cents	106 5
C. NO. 2, R. 3, B. K. P., W. K. R., (Carrying Place Town), part of, being sections 1, 2, 3, 4, 6, 7, 8, 9, 10 and 15, according to a survey and plan of said township made by A. D. Murray, in 1830. Said sections are reputed to be owned by Boston, Lanigan & Haines and contain six thousand four hundred acres, more or less	Sixty-seven dollars and twenty-one cents	67 2
C. NO. 2, R. 3, B. K. P., W. K. R., (Carrying Place Town), part of, being sections 11, 12, 13, 14, 16, 17, 19, 21, and sections 3 and 4, Range 5, according to a survey and plan of said township made by A. D. Murray, in 1880. Said sections are reputed to be owned by the Berlin Mills Co., and contain six thousand four hundred acres. more or less.	Ninety-six dollars	<b>96</b> 0
actes, more of less	Milety-six dollars	50 0
acres, more or less	Forty-four dollars and eighty-six cents	44 8

- T. NO. 2, R. 3, B. K. P., W. K. R., (Carrying Place Town), part of, being section 18 in said township, according to a survey and plan of said township made by A. D. Murray, in 1880. Said section is reputed to be owned by G. B. Fairgrieve and contains six hundred forty acres, more or less.
- T. NO. 2, R. 3, B. K. P., W. K. R., (Carrying Place Town), part of, being lots 23 and 24, in said township, according to a survey and plan of said township made by A. D. Murray, in 1880. Said lots are reputed to be owned by Boston, Lanigan & Haines and contain seven hundred sixty-eight acres, more or less.....
- T. NO. 2, R. 3, B. K. P., W. K. R., (Carrying Place Town), part of, being a tract of land in the southeast corner of said township, bounded and described as follows: On the north by lots 23 and 24; on the east by the east line of said township; on the south by the south line of said township; on the west by the stream that is the outlet of Middle Carry pond, according to a survey and plan of said township made by A. D. Murray, in 1880. Said tract is reputed to be owned by the heirs of Oliver Moulton and contains four hundred acres, more or less.....
- T. NO. 2, R. 3, B. K. P., W. K. R., (Carrying Place Town), part of, being a tract of land called the Sandy Stream Tract, bounded and described as follows: On the north by lots 22 and 23; on the east by the stream that is the outlet of Middle Carry pond; on the south by the south line of said township; on the west by section 21. Said tract is reputed to be owned by Bartlett & Plummer and contains nine hundred forty-two acres, more or less ------
- T. NO. 2, R. 3, B. K. P., W. K. R., (Carrying Place Town), part of, being the mile and a half strip, so called, in the west part of said township, bounded and described as follows: On the north by the Public Lot; on the east by the west lines of sections 2, 3, 4, 5 and 6, range 5; on the south by the north line of T. No. 2, R. 2, B. K. P., W. K. R.; on the west by the east line of T. No. 3, R. 3, B. K. P., W. K. R., according to a survey and plan of said township made by A. D. Murray, in 1880. Said described land is reputed to be owned by the Franklin & Somerset Land & Lumber Co., and contains five thousand sixteen acres, more or less.



STATE TAX.

2

#### SOMERSET COUNTY WILD LANDS-Continued.

Townships.	Tax.	
DEAD RIVER PLANTATION, (formerly T. No. 3, R. 3, B. K. P., W. K. R.), containing twenty-two thousand forty acres, more or less	Two hundred forty-seven dollars and ninety-five cents	247 95
BIGELOW PLANTATION, (formerly T. No. 4, R. 3, B. K. P., W. K. R., north part), containing eleven thousand one hundred forty-four acres, more or less	Two hundred seventeen dollars and thirty-one cents	217 31
C. NO. I, R. 4, B. K. P., W. K. R., (Bowtown), in common and undivided, according to a survey and plan of said township made and returned to the Land Office of the State of Maine by Harris Garcelon, et als, in 1849. Said township is reputed to be owned by J. Gray & Sons, et al, and contains, exclusive of Public Lot, seventeen thousand twenty acres, more or less	Two hundred fifty-five dollars and thirty cents	255 30
C. NO. 2, R. 4, B. K. P., W. K. R., (Pierce Ponds), part of, being the east half of said township, according to a survey and plan of said township made by Lewis Oakes, in 1901. Said east half is reputed to be owned by the Great Northern Paper Co., and contains, exclusive of Public Lot, twelve thousand two hun- dred fifty-eight acres, more or less	One hundred ten dollars and thirty-two cents	110 32
P. NO. 2, R. 4, B. K. P., W. K. R., (Pierce Ponds), part of, being the southwest part of said township, in common and undivided, according to a survey and plan of said township made and returned to the Land Office of the State of Maine by Harris Garcelon, et als, in 1849. Said southwest part, known as the Black Brook Tract, is reputed to be owned by the Franklin		
& Somerset Land & Lumber Co., et al, and contains five thou- sand seven hundred sixty acres, more or less	Eighty-six dollars and forty cents	86 40

- T. NO. 3, R. 4, B. K. P., W. K. R., part of, being the north part of said township, in common and undivided, according to a survey and plan of said township made and returned to the Land Office of the State of Maine by John Pierce, et als, in 1847. Said north part is reputed to be owned by E. P. Page, et als, and contains, exclusive of Public Lot, eleven thousand six humdred sixty acres, more or less.....
- T. NO. 3, R. 4, B. K. P., W. K. R., part of, being the south part of said township, with the exception of a section of one square mile in the southwest corner of said township, according to a survey and plan of said township made and returned to the Land Office of the State of Maine by John Pierce, et als, in 1847. Said south part, with the exception noted, and with the exception of the Public Lot, is reputed to be owned by the Franklin & Somerset Land & Lumber Co., and contains, exclusive of Public Lot, eleven thousand seven hundred forty acres, more or less \_\_\_\_\_\_
- FLAGSTAFF PLANTATION, (formerly township No. 4, R. 4, B. K. P., W. K. R.), containing twenty thousand acres, more or less \_\_\_\_\_\_

.

#### SOMERSET COUNTY WILD LANDS-Continued.

.....

	Tax.	Townships.
292 01	'Two hundred ninety-two dollars and one cent	WEST FORKS PLANTATION, (formerly T. No. 1, R. 5, B. K. P., W. K. R.), containing twenty-nine thousand nine hundred fifty acres, more or less
48 06	Forty-eight dollars and six cents	T. NO. 2, R. 5, B. K. P., W. K. R., (Lower Enchanted Tract), part of, being the east two-thirds part of the east half of said town- ship. Said part of said tract is reputed to be owned by the estate of William B. Snow and contains seven thousand one hundred twenty acres, more or less
213 60	Two hundred thirteen dollars and sixty cents	T. NO. 2, R. 5, B. K. P., W. K. R., part of, being the west half of said township, known as the Stony Brook Tract; also the west one-third part of the east half of said township. Said parts of said township are reputed to be owned by the J. Manchester Haynes estate and contain, exclusive of l'ublic Lot, fourteen thousand two hundred forty acres, more or less
		T. NO. 3, R. 5, B. K. P., W. K. R., part of, being that part of said township that lies east of Big Spencer pond. Little Spencer stream, and easterly and northerly of Big Spencer stream and Dead river, and known as the 8,000-acre tract, according to a survey and plan of said township made and returned to the Land Office of the State of Maine by S. F. Webster, et als, in 1850. Said tract is reputed to be owned by the J. Manchester Haynes estate and contains eight thousand thirty acres, more
66 25	Sixty-six dollars and twenty-five cents	or less

- T. NO. 3, R. 5, B. K. P., W. K. R., part of, being lots 4, 8, 9, 13, 14, 16, 17, 18, 19, 21, 22, 23, 24, 26, 27, 28, 29, 31, 32, 33, 34, 36, 37, 38 and 41; also all the land lying between the east line of lots 37 and 38 and Little Spencer stream; also the south half of lots 5, 10, 15 and 20, situated in that part of said township known as the Pratt Tract. according to a survey and plan of said Pratt Tract made by J. R. Viles, et als. Commissioners appointed by the Supreme Judicial Court for Somerset County. In 1897. Said lots are reputed to be owned by the Coburn heirs and contain eight thousand four hundred sixty acres, more or less.
- T. NO. 3, R. 5, B. K. P., W. K. R., part of, being lots 25 and 30, situated in that part of said township known as the Pratt Tract, according to a survey and plan of said Pratt Tract made by J. R. Viles, et als, Commissioners appointed by the Supreme Judicial Court for Somerset County, in 1897. Said lots are reputed to be owned by Hammond V. Hayes and contain six hundred seventeen acres, more or less.
- T. NO. 3, R. 5, B. K. P., W. K. R., part of, being that part of said township lying south of Big Spencer stream and known as the Pray Tract, in common and undivided, according to a survey and plan of said township made and returned to the Land Office of the State of Maine by S. F. Webster, et als, in 1850. Said Pray Tract is reputed to be owned by Lawrence Brothers, et als, and contains, exclusive of Public Lot, three thousand six hundred forty acres, more or less.

Forty-three dollars and ninety-four cents	43 91
Two hundred fifty-three dollars and eighty cents	253 80
Eighteen dollars and fifty-one cents	18 51
Fifty-four dollars and sixty cents	54 60

#### SOMERSET COUNTY WILD LANDS-Continued.

Townships.	Tax.	
NO. 4, R. 5, B. K. P., W. K. R., part of, (King & Bartlett), being a tract of hand in the northeast part of said township, bounded and described as follows: Beginning at the northeast corner of said township, thence south along the east line of said township to the north line of the Public Lot in the north part of said township; thence west along the north line of said Public Lot 320 rods, more or less, to the west line of the Pub- lic Lot; thence south along said west line 160 rods, more or less, to the southwest corner of said Public Lot; thence west 140 rods, more or less, to the west line of land said to be owned by Boston, Lanigan & Haines; thence south along Big Spencer stream to the south line of T. No. 5, R. 6, B. K. P., W. K. R.; thence east along said south line to the point of beginning. Said described land is reputed to be owned by the Coburn heirs and contains four thousand five hundred sixty-eight acres, more or less	Forty-seven dollars and ninety-nine cents	47 99
NO. 4, R. 5, B. K. P., W. K. R., part of, being a tract of land in the east part of said township, bounded and described as follows: Beginning on the east line of said township at the southeast corner of the Public Lot; thence west along the south line of the Public Lot 320 rods; thence in the same direction 140 rods to the east line of land said to be owned by the Coburn heirs; thence south along said Big Spencer stream; thence southeasterly along said Big Spencer stream to the east line of said township; thence north along the east line of said township 454 rods, more or less, to the south line of land said to be owned by the Coburn heirs; thence westerly along said south line 320 rods, to the west line of said Coburn land; thence north along said west line 340 rods; thence easterly 330 rods to the east line of said township; thence northerly along said east line 30 rods, more or less, to the point begun at. Said described land is reputed to be owned by Boston, Lanigan & Haines, in common and undivided, and contains one thousand one hundred seventy acres, more or less.	Twelve dollars and twenty-eight cents	12 28

- T. NO. 4, R. 5, B. K. P., W. K. R., part of, being a tract of land in the east part of said township, bounded and described as follows: Beginning on the east line of said township 30 rods, more or less, south of the southeast corner of the Fublic Lot that lies in the north part of said township; thence west 320 rods; thence south 340 rods; thence east 320 rods, to the east line of said township; thence north along said east line to the point begun at. Said described tract is reputed to be owned by the Coburn heirs and contains six hundred eighty-eight acres, more or less \_\_\_\_\_\_
- T. NO. 4. R. 5. B. K. P., W. K. E., part of, (Number 10), being a tract of land in the southeast part of said township, bounded and described as follows: Beginning on the east line of said township at the northeast corner of the Public Lot that lies in the southeast corner of said township; thence west along the north line of said Public Lot 160 rods; thence south along the west line of said Public Lot 320 rods to the south along the west line of said public Lot 320 rods to the south line of said running said south line two and a half miles, more or less, to the center line of said township; thence north along said Big Spencer stream; thence southeasterly along said Big Spencer stream to the east line of said township; thence south along the east line of said township; thence south along the east line of said township; thence south along the east line of said township; thence south along the east line of said township; thence south along the east line of said township; thence south along the east line of said township; thence south along the east line of said township; the coburn heirs, et als, in common and undivided, and contains four thousand five hundred fifty-two acres, more or less
- T. NO. 4, R. 5, B. K. P., W. K. R., part of, being the west part of said township, in common and undivided, bounded and described as follows: On the east by Big Spencer stream and the center line of said township; on the south by the north line of township No. 4, R. 4, B. K. P., W. K. R.; on the west by the east line of townships No. 1, R. 5, W. B. K. P., and T. 1, R. 6, W. B. K. P.; on the north by the south line of township No. 5, R. 6, B. K. P., W. K. R. Said west part is reputed to be owned by Forrest Goodwin, et als, and contains, exclusive of Public Lot, twelve thousand five hundred ten acres, more or less

#### SOMERSET COUNTY WILD LANDS-Continued.

Townships.	Tax.	
T. NO. 1, R. 6, B. K. P., W. K. R., part of, being the east part of said township, known as the Chase Stream Tract, in common and undivided, according to a survey and plan of said tract made and returned to the Land Office of the State of Maine by John Pierce, in 1838. Said east part is reputed to be owned by S. W. Philbrick, et als, and contains, exclusive of Public Lot, twelve thousand seven hundred twenty-two acres, more or less	One hundred fourteen dollars and fifty cents	114 50
T. NO. 1, R. 6, B. K. P., W. K. R., part of, being the west part of said township, known as the 10,000-acre tract, in common and undivided, according to a survey and plan of said township made and returned to the Land Office of the State of Maine by Abner Bradbury, et als, in 1845. Said tract is reputed to be owned by the Coburn heirs, et al, and contains, exclusive of Public Lot, ten thousand seven hundred fifty-eight acres, more or less	Ninety-six dollars and eighty-two cents	96 82
T. NO. 2, R. 6, B. K. P., W. K. R., part of, known as the Cold Stream Tract, in common and undivided, and being that part of said township that lies east of the Canada Road, according to a survey and plan of said township made and returned to the Land Office of the State of Maine by David White, et als, in 1844. Said east part is reputed to be owned by the Augusta Lumber Co., et als, and contains, exclusive of Public Lot, thir- teen thousand forty acres, more or less	One hundred seventeen dollars and thirty-six cents	117 36
T. NO. 2, R. 6, B. K. P., W. K. R., part of, known as the Johnson Mountain Tract, and being the part of said township lying west of the Canada Road, according to a survey and plan of said township made and returned to the Land Office of the State of Maine by David White, et als, in 1844. Said west part is re- puted to be owned by the J. Manchester Haynes estate and contains, exclusive of Public Lot, ten thousand acres, more or less	One hundred ninety-five dollars	195 00

STATE TAX.

T. NO. 3, R. 6, B. K. P., W. K. R., (Upper Enchanted Township), part of, being the south half of said township, according to a survey and plan of said township made and returned to the Land Office of the State of Maine by S. F. Weston, et als, in 1850. Said south half is reputed to be owned by Lawrence Bros. & Co., and contains, exclusive of Public Lot, eleven thousand twenty acres, more or less.	Two hundred fourteen dollars and eighty-nine cents	214 89
T. NO. 3, R. 6, B. K. P., W. K. R., (Upper Enchanted Township), part of, being the north half of said township, according to a survey and plan of said township made and returned to the Land Office of the State of Maine by S. F. Weston, et als, in 1850. Said north half is reputed to be owned by the Coburn heirs and contains, exclusive of Public Lot, eleven thousand twenty acres, more or less	One hundred seven dollars and forty-four cents	107 41
T. NO. 4, R. 6, B. K. P., W. K. R., (Hobbstown), in common and undivided, according to a survey and plan of said township made and returned to the Land Office of the State of Maine by William R. Flint, et als, in 1840. Said township is reputed to be owned by the United Box Board & Paper Co., et als, and contains, exclusive of Public Lot, twenty-two thousand forty acres, more or less	One hundred ninety-eight dollars and thirty-six cents	193 36
T. NO. 5, R. 6, B. K. P., W. K. R., according to a survey and plan of said township made and returned to the Land Office of the State of Maine by S. F. Weston, et als, in 1850. Said township is reputed to be owned by the J. Manchester Haynes estate and contains, exclusive of Public Lot, twenty-two thousand forty acres, more or less	Two hundred sixty-four dollars and forty-eight cents	. 264 45
T. NO. 1, R. 7, B. K. P., W. K. R., (Sapling Township), part of, being lots 1, 2, 4, 5, 7, 12, 15, 16, 18, 23, 24, 26, 28, 30, 37, 40, 45, 46, 48, 50, 52, 53, 54, 55, 56, 57, 58, 59, 60, 61, 62, 64, 66, 67, 69, 75 and 77, and that part of lot 27 lying west of Bog stream, according to a survey and plan of said township made and returned to the Land Office of the State of Maine by William R. Flint, et als, in 1845. Said lots are reputed to be owned by the G. H. New- hall estate and contain eight thousand two hundred fourteen acres, more or less	Ninety-eight dollars and fifty-seven cents	98 57

.

ł

Townships.	Tax.	
NO. 1, R. 7, B. K. P., W. K. R., (Sapling Township), part of, being lots 3, 6, 8, 9, 10, 11, 13, 14, 17, 19, 20, 21, 22, 25, 29, 31, 32, 33, 34, that part of lot 35 not included in the Public Lot, 36, 38, 41, 42, 43, 44, 47, 49, 51, 63, 65, 63, 74, 76, and that part of lot 27 lying east of Bog stream, according to a survey and plan of said township made and returned to the Land Office of the State of Maine by William R. Flint, et als, in 1845. Said lots are reputed to be owned by V. R. Connor and contain six thousand nine hundred fifty-nine acres, more or less.	Eighty-three dollars and fifty-one cents	83 51
. NO. 1, R. 7, B. K. P., W. K. R., (Sapling Township), part of, being lot 70, in said township, according to a survey and plan of said township made aud returned to the Land Office of the State of Maine by William R. Flint, et als, in 1845. Said lot is reputed to be owned by Michael Marr and contains five hundred forty acres, more or less	Six dollars and forty-eight cents	6 43
. NO. 2, R. 7, B. K. P., W. K. R., (Misery Town), according to a survey and plan of said township made and returned to the Land Office of the State of Maine by John Pierce, et als, in 1847. Said township is reputed to be owned by the Hollings- worth & Whitney Co., and contains, exclusive of Public Lot, twenty-one thousand nine hundred sixty-three acres, more or less	Two hundred ninety-six dollars and fifty cents	<b>29</b> 6 50
. NO. 3, R. 7, B. K. P., W. K. R., (Parlin Pond), according to a survey and plan of said township made and returned to the Land Office of the State of Maine by John Pierce, et als, in 1847. Said township is reputed to be owned by the J. Man- chester Haynes estate and contains, exclusive of Public Lot, fourteen thousand six hundred acres, more or less	Two hundred eighty-four dollars and seventy cents	284 70

•

.

STATE TAX.

-	
T. NO. 4, R. 7, B. K. P., W. K. R., according to a survey and plan of said township made and returned to the Land Office of the State of Maine by John Pierce, et als, in 1847. Said township is reputed to be owned by J. S. & F. T. Bradstreet and con- tains, exclusive of Public Lot, fifteen thousand one hundred forty-four acres, more or less	One hundred eighty-one dollars and
T. NO. 5, R. 7, B. K. P., W. K. R., according to a survey and plan of said township made and returned to the Land Office of the State of Maine by John Pierce, et als, in 1847. Said township is reputed to be owned by Lawrence Bros., and contains, ex- clusive of Public Lot, fifteen thousand seven hundred forty- four acres, more or less.	One hundred forty-one dollars and s
T. NO. 6, R. 7. B. K. P., W. K. R., (Appleton), in common and un- divided, according to a survey and plan of said township made and returned to the Land Office of the State of Maine by S. F. Weston, et al, in 1850. Said township is reputed to be owned by F. H. Appleton, et al, and contains, exclusive of Public Lot, fourteen thousand eight hundred sixty-six acres, more or less	Two hundred dollars and sixty-nine
GORE NORTH OF T. NOS. 1, 2 AND 3, RANGE 7, B. K. P., W. K. R., according to a survey and plan of said gore made and returned to the Land Office of the State of Maine by Eleazar Coburn, in 1834. Said gore is reputed to be owned by the J. Mancnester Haynes estate and contains two thousand eight hundred eighty acres, more or less	Thirty-four dollars and fifty-six cer
MAYFIELD PLANTATION, (formerly T. No. 2, R. 2, B. K. P., E. K. R.), containing twenty-one thousand acres, more or less	Two hundred ninety-nine dollars an
T. NO. 2, R. 3, B. K. P., E. K. R., (Bald Mountain), part of, in common and undivided, being sections 1, 2, 3, 5, 6, 7, 11, 12, 13, 17, 18, 19, 23, 24, 25 and 29, and that part of the Saco Tract, so called, that lies in the southwest corner of said township, according to a survey and plan of said township made by F. H. Colby, in 1902. Said sections are reputed to be owned by Apple- tom & Bradstreet and contain eleven thousand five hundred twenty acres, more or less.	Two hundred forty-one dollars and
T. NO. 2, R. 3, B. K. P., E. K. R., (Bald Mountain), part of, being sections 4, 8, 9, 10, 14, 15, 16 and 22, according to a survey and plan of said township made by F. H. Colby, in 1902. Said sec- tions are reputed to be owned by F. H. Appleton and contain five thousand two hundred eighty acres, more or less	Fifty-five dollars and forty-four cen

.

-

### nd seventy-three cents 181 73 141 70 seventy cents\_\_\_\_\_ 200 69 e cents\_\_\_\_\_ 34 56 ents\_\_\_\_\_ and twenty-five cents\_\_ 299 25 d ninety-two cents\_\_\_\_ **2**41 92 ٠

55 44 Fifty-five dollars and forty-four cents\_\_\_\_\_

-

#### SOMERSET COUNTY WILD LANDS-Continued.

Townships.	Tax.	
T. NO. 2, R. 3, B. K. P., E. K. R., (Bald Mountain), part of, being sections 20, 21, 26, 27, 28, 30, 31 and 32, according to a sur- vey and plan of said township made by F. H. Colby, in 1902. Said sections are reputed to be owned by F. T. Bradstreet and contain five thousand two hundred eighty acres, more or less	One hundred fifty-eight dollars and forty cents	158 40
THE FORKS PLANTATION, (formerly T. No. 1, R. 4, B. K. P., E. K. R.), containing twenty-two thousand forty acres, more or less		
T. NO. 2, R. 4, B. K. P., E. K. R., (East Moxie), part of, being sec- tions 35, 36, 37, 38, 39, 40, 41, 42, 43 and 44; also the eighty-rod strip south of sections 35, 36, 37, 38 and 39, according to a survey and plan of said township made by F. H. Colby, in 1902. Said sec- tions are reputed to be owned by the American Realty Co., and contain seven thousand nine hundred acres. more or less-	Two hundred sixty-four dollars and forty-eight cents	264 43 94 80
T. NO. 2, R. 4, B. K. P., E. K. R., (East Moxie), part of being sections 2, 3, 4, 7, 8, 9, 11, 12, 13, 14, 15, 16, 17, 18, 19, and that part of sections 1, 5, 6 and 10 not included in the Public Lots, according to a survey and plan of said township made by F. H. Colby, in 1902. Said sections are reputed to be owned by the Great Northern Paper Co., and contain nine thousand seven hundred eighty-four acres, more or less	One hundred seventeen dollars and forty-one cents	34 80 117 41
T. NO. 2, R. 4, B. K. P., E. K. R., (East Moxie), part of, being the John Fisk Strip, of the Mile Strip, so called, with the exception of 960 acres out of the north part of said strip, in common and undivided, according to a plan of said strip recorded in the Somerset County Registry of Deeds plan book. Said strip is reputed to be owned by Thomas W. Baldwin, et als, and con- tains three thousand two hundred thirty-four acres, more or less	Thirty-three dollars and ninety-five cents	33 <b>9</b> 5

T. NO. 2, R. 4, B. K. P., E. K. R., (East Moxie), part of, being a tract of land in the northeast corner of said township, in common and undivided, bounded and described as follows: On the north by the south line of T. No. 2, R. 5, B. K. P., E. K. R.; on the east by the west line of the town of Shirley; on the south by the north line of the "Mile Strip," so called, and by

land said to be owned by the American Realty Co.; on the west by land said to be owned by the American Realty Co. Said land is reputed to be owned by C. C. Hall, et al, and contains nue hundred sixty acres, more or less.....

- T. NO. 2, R. 4, B. K. P., E. K. R., (East Moxie), part of, in common and undivided, being a tract of land in the southeast part of said township, bounded and described as follows: On the north and west by land said to be owned by the Great Northern Paper Co.; on the east by land said to be owned by Thomas W. Baldwin, et als; on the south by the north line of township 2, R. 3, B. K. P., E. K. R. Said tract is reputed to be owned by C. C. Hall, et al, and contains one thousand acres, more or less
- T. NO. 1, R. 5, B. K. P., E. K. R., (Moxie Gore), in common and undivided, according to a survey and plan of said gore made and returned to the Land Office of the State of Maine by Abner Bradbury, et al, in 1845. Said gore is reputed to be owned by the Coburn heirs, et als, and contains, exclusive of Public Lot, twelve thousand two hundred forty acres, more or less\_\_\_\_\_\_
- T. NO. 2, R. 5, B. K. P., E. K. R., (Squaretown), part of, being lots 73 to 101, inclusive; lots 103 to 113, inclusive; lots 116 to 144, inclusive; also lots 37, 49, 50, 61 and 62, according to a survey and plan of said township made and returned to the Land Office of the State of Maine by John Pierce, in 1838. Said lots are reputed to be owned by Joshua Gray & Sons and contain eleven thousand eight hundred forty acres, more or less\_\_\_\_\_\_\_

Eleven dollars and fifty-two cents	11 52
Seven dollars and fifty cents	7 50
Four hundred forty dollars and sixty-four cents	440 64
One hundred seventy-seven dollars and sixty cents	177 60

STATE TAX.


tr

#### SOMERSET COUNTY WILD LANDS-Continued.

Townships.	Tax.	
T. NO. 2, R. 5, B. K. P., E. K. R., (Squaretown), part of, in com- mon and undivided, being the south half of said township, with the exception of lots 37, 49, 50, 61 and 62, according to a survey and plan of said township made and returned to the Land Office of the State of Maine by John Pierce, in 1833. Said lots are reputed to be owned by F. H. Appleton, et als, and contain, exclusive of Public Lots, ten thousand two hundred forty acres, more or less	One hundred fifty-three dollars and sixty cents	153 60
C. NO. 1, R. 6, B. K. P., E. K. R., (Indian Stream Town), part of, being the north part of said township, bounded and described as follows: On the north and west by Indian pond; on the east by the west line of township No. 2, R. 6, B. K. P., E. K. R.; on the south by a line run from Jonah S. Longley's upper high landing to the east line of said township by J. Smith Spaulding in 1862. Said tract is reputed to be owned by the heirs of Oliver Moulton and contains one thousand one hundred fifty acres, more or less	Seventeen dollars and twenty-five cents	17 25
C. NO. 1, R. 6, B. K. P., E. K. R., (Indian Stream Town), part of, being the south part of said township, bounded and described as follows: On the north by a line run from Jonah S. Long- ley's upper high landing to the east line of said township by J. Smith Spaulding in 1862; on the east by the west line of township 2, R. 6, B. K. P., E. K. R.; on the south by the north line of township 2, R. 5, B. K. P., E. K. R.; on the west by the Kennebec river. Said land is reputed to be owned by J. Gray & Son and contains, exclusive of Public Lot, nine thousand one hundred acres, more or less	One hundred twenty-two dollars and eighty-five cents	122 85

.

- T. NO. 1, R. 1, N. B. K. P., (Taunton & Raynham), part of, being lots 1, 2, 3, 4 and 12, in the first range of lots in said township; lot 14, and that part of lot 13 lying east of the western outlet of Moosehead Lake, on the second range of lots in said township; lot 14 and that part of lot 13 not included in the Public lot in the third range of lots in said township; lot 14 and that part of lots in said township; lot 14 and that part of lots in said township; lot 14 and that part of lots in said township; lot 14 and that part of lots in said township; lot 14 and that part of lots in said township; lot 14 and that part of lots in said township; lots 12, 13 and 14 in the fourth range of lots in said township; lots 12, 13 and 14 in the sixth range of lots in said township; also a strip of land lying east of the lots heretofore described and bordering on Moosehead Lake, containing about 360 acres, according to a survey and plan of said township made and returned to the Land Office of the State of Maine by William R. Flint, et als, not including in said description the Lamb farm, the Masterman farm, so called, and the Shaw farm, so called, said farms lying in what is known as the Sand Bar Strip, near Moosehead Lake. Said described land is reputed to be owned by the Coburn heirs and contains in the aggregate two thousand eight hundred thirty acres, more or less...
- T. NO. 1, R. 1, N. B. K. P., (Taunton & Raynham), part of, being lots 1, 2, 3, 4 and the southwest part of lot 5 in the second range of lots in said township; lots 2, 3, 4, 5 and 6 in the third range of lots in said township; lots 4, 5, 6, 7, 8, 9, 10 and that part of lot 11 not included in the Public Lot in the fourth range of lots in said township; lots 6, 9 and 11, in the fifth range of lots in said township; lots 6, 9, 10 and 11 in the sixth range of lots in said township; lots 6, 9, 10 and 11 in the sixth range of lots in said township; lots 6, 9, 10 and 11 in the sixth range of lots in said township; lots 6, 9, 10 and 11 in the Sixth range of lots in said township; also one hundred acres on the extreme point of the peninsula in Moosehead Lake, being a part of the Sand Bar Tract, so called, according to a survey and plan of said township made and returned to the Land Office of the State of Maine by William R. Flint, et als. Said lots are reputed to be owned by the M. G. Shaw Lumber Co., and contain four thousand five hundred forty-four acres, more or less.....



#### SOMERSET COUNTY WILD LANDS-Continued.

Townships.	Tax.
T. NO. 1, R. 1, N. B. K. P., (Taunton & Raynham), part of, being lots 6, 7, 9, 10 and 11 in the first range of lots in said township; lots 9, 10 and 11 in the second range of lots in said township; lots 1, 7, 8, 9 and 10 and that part of lot 11 lying west and north of the western outlet of Moosehead Lake, in the third range of lots in said township; lots 1, 2 and 3 in the fourth range of lots in said township; lots 1, 2, 3, 4 and 5 in the fifth range of lots in said township; lots 1, 2, 3, 4 and 5 in the fifth range of lots in said township, with the exception of 112 acres in lots 1 and 2 in said range deeded to Martin Munster; lots 1, 2, 3, 4 and 5 in the sixth range of lots in said township, according to a sur- vey and plan of said township made and returned to the Land Office of the State of Maine by William K. Flint, et als. Said lots are reputed to be owned by the estate of J. Manchester Haynes and contain four thousand eight hundred thirty-eight acres, more or less	Seventy-two dollars and fifty-seven cents 72 57
T. NO. 1, R. 1, N. B. K. P., (Taunton & Haynham), part of, being lot 8 in the first range; lots 6, 7 and 8 in the second range of lots in said township; lot 7 in the fifth range of lots in said town- ship; lots 7 and 8 in the sixth range of lots in said township, according to a survey and plan of said township made and returned to the Land Office of the State of Maine by William R. Flint, et als. Said lots are reputed to be owned by Boston, Lanigan & Haines and contain one thousand two hundred sixty acres, more or less	Nineteen dollars and fifty cents
T. NO. 1, R. 1, N. B. K. P., (Taunton & Raynham), part of, being lot 12 and that part of lot 13 lying west of the western outlet of Moosehead Lake in the second range of lots in said township, according to a survey and plan of said township made and returned to the Land Office of the State of Maine by William R. Flint, et als. Said lots are reputed to be owned by D. T. Sanders and contain two hundred thirteen acres, more or less	Three dollars and nineteen cents 3 19

- T. NO. 1, R. 1, N. B. K. P., (Taunton & Raynham), part of, being a lot of land in lots 1 and 2 in the fifth range of lots in said township. Said lot is reputed to be owned by Martin Munster and contains one hundred twelve acres, more or less\_\_\_\_\_\_
- T. NO. I. R. 1, N. B. K. P., part of the Sand Bar Tract, so called, bounded and described as follows: Beginning on the shore of Moosehead Lake on the south line of said Sand Bar Tract; thence west 157 rods to the southeast corner of Taunton & Raynham Tract, so called; thence north along the east line of Taunton & Raynham Tract 101 rods; thence east 157 rods to the shore of Moosehead Lake; thence south along the shore of said lake to the point begun at. Said land is reputed to be owned by E. G. Masterman and contains one hundred acres, more or less
- T. NO. 1, R. 1, N. B. K. P., (Rockwood Strip), part of, being lot 1 in said strip, and lying north of Moose river, according to a survey and plan of said strip made by Lewis Oakes, in 1899, and recorded in Somerset County Registry of Deeds. Said lot is reputed to be owned by E. P. Page and contains one hundred eighty-eight acres, more or less......

Снг. 446

1349

# STATE TAX.

#### SOMERSET COUNTY WILD LANDS-Continued.

-40

Townships.	Tax.	
T. NO. 1, R. 1, N. B. K. P., (Rockwood Strip), part of, being a lot of land in said strip lying south of lot 1, north of Moose river and bounded on the north by land said to be owned by E. P. Page; on the east and south by Moose river; on the west by land said to be owned by Octave Claire. Said lot is reputed to be owned by John Raspberry and contains eleven acres, more or less	Seventeen cents	17
T. NO. 1, R. 1, N. B. K. P., (Rockwood Strip), part of, being lot 2, north of Moose river, according to a survey and plan of said strip made by Lewis Oakes, in 1899, and recorded in the Somer- set County Registry of Deeds. Said lot is reputed to be owned by Octave Claire and contains ninety-five acres, more or less	One dollar and forty-two cents	1 42
T. NO. 1, R. 1, N. B. K. P., (Rockwood Strip), part of, being lot 3, north of Moose river, according to a survey and plan of said strip made by Lewis Oakes, in 1899, and recorded in the Somer- set County Registry of Deeds. Said lot is reputed to be owned by Vedal Gilblair and contains two hundred thirty-slx acres, more or less	Three dollars and fifty-four cents	3 54
T. NO. 1, R. 1, N. B. K. P., (Bockwood Strip), part of, being lot 4, north of Moose river, according to a survey and plan of said strip made by Lewis Oakes, in 1899, and recorded in the Somer- set County Registry of Deeds. Said lot is reputed to be owned by Felix Butler and contains one hundred five acres, more or less	One dollar and fifty-seven cents	1 57
T. NO. 1, R. 1, N. B. K. P., (Rockwood Strip), part of, being lot 5, north of Moose river, according to a survey and plan of said strip made by Lewis Oakes, in 1899, and recorded in the Somer- set County Registry of Deeds. Said lot is reputed to be owned by John Baker and contains ninety-seven acres, more or less	One dollar and forty-five cents	1 45

. NO. 1, R. 1, N. B. K. P., (Rockwood Strip), part of, being lot 6, north of Moose river, according to a survey and plan of said strip made by Lewis Oakes, in 1899, and recorded in the Somer- set County Registry of Deeds. Said lot is reputed to be owned by George Richards and contains eighty-three acres, more or less	One dollar and twenty-five cents	1 25
. NO. 1, R. 1, N. B. K. P., (Rockwood Strip), part of, being lot 1, south of Moose river, according to a survey and plan of said strip made by Lewis Oakes, in 1399, and recorded in the Somer- set County Registry of Deeds. Said lot is reputed to be owned by John Calder and contains seventy-three acres, more or less	One dollar and ten cents	1 10
. NO. 1. R. 1, N. B. K. P., (Rockwood Strip), part of, being lot 2, south of Moose river, according to a survey and plan of said strip made by Lewis Oakes, in 1899, and recorded in the Somer- set County Registry of Deeds Said lot is reputed to be owned by S. Gaudet and contains seventy-seven acres, more or less	One dollar and fifteen cents	1 15
NO. 1, R. 1, N. B. K. P., (Rockwood Strip), part of, being lots 3, south of Moose river, according to a survey and plan of said strip made by Lewis Oakes, in 1899, and recorded in the Somer- set County Registry of Deeds. Said lot is reputed to be owned by L. Murray and contains thirty-six acres, more or less	Fifty-four cents	54
NO. 1, R. 1, N. B. K. P., (Rockwood Strip), part of, being lot 4. 5 and 6, south of Moose river, according to a survey and plan of said strip made by Lewis Oakes. in 1899, and recorded in the Somerset County Registry of Deeds. Said lots are reputed to be owned by Alfred Parent and contain one hundred thirty- three acres, more or less	Two dollars	2 00
NO. 1, R. 1, N. B. K. P., (Rockwood Strip), part of, being lot 7. south of Moose river, according to a survey and plan of said strip made by Lewis Oakes, in 1899, and recorded in the Somer- set County Registry of Deeds. Said lot is reputed to be owned by Silas Willer and contains eighty-two acres, more or less	One dollar and twenty-three cents	1 23
NO. 1, R. 1, N. B. K. P., (Rockwood Strip), part of, being lot s, south of Moose river, according to a survey and plan of said strip made by Lewis Oakes, in 1899, and recorded in the Somer- set County Registry of Deeds. Said lot is reputed to be owned by Henry Willer and contains eighty-two acres, more or less	One dollar and twenty-three cents	1 23

Снар. 446

1351

STATE

TAX.

#### SOMERSET COUNTY WILD LANDS-Continued.

Townships.	Tax.	
2. NO. 1, R. 1, N. B. K. P., (Rockwood Strip), part of, being lot 9, south of Moose river, according to a survey and plan of said strip made by Lewis Oakes, in 1899, and recorded in the Somer- set County Registry of Deeds. Said lot is reputed to be owned by Vedal King and contains eighty acres, more or less	One dollar and twenty cents	1 20
C. NO. 1, R. 1, N. B. K. P., (Rockwood Strip), part of, being lot 10, south and east of Moose river, according to a survey and plan of said strip made by Lewis Oakes, in 1839, and recorded in the Somerset County Registry of Deeds. Said lot is reputed to be owned by E. P. Fage and contains eighty-five acres, more or less	One dollar and twenty-eight cents	1 28
P. NO. 1, R. I, N. B. K. P., (Rockwood Strip), part of, being lot A, south of Moose river and bordering on Moosehead Lake, according to a survey and plan of said strip made by Lewis Oakes, in 1899, and recorded in the Somerset County Registry of Deeds. Said lot is reputed to be owned by Fred Calder and contains fifty acres, more or less	Seventy-fivé cents	75
T. NO. 1, R. 1, N. B. K. P., (Rockwood Strip), part of, being a tract of land in the southeast part of said strip, bounded and de- scribed as follows: Beginning on the shore of Moosehead Lake at the southeast corner of said strip; thence west along the south line of said strip to the south line of the settlers' lots, as surveyed by Lewis Oakes, in 1899; thence easterly and east- erly along the southerly and easterly lines of said settlers' lots numbered 9, 8, 7, 6, 5, 4, 3, and 2 to the west line of lot 1; thence south along the west line of lot to the westerly line of lot A; thence southwesterly, southeasterly and northeasterly along the bounds of lot A to Moosehead Lake; thence along the shore of said lake to the point of beginning. Said described land is re- puted to be owned by the Coburn heirs and contains four hun-		
dred acres, more or less	Six dollars	6 00

Ť. NO. 1, Ř. 1, N. B. K. P., (Řockwood Štrip), part of, being lots 26, 27, 29 and that part of lot 25 lying south of Brassua Lake and east of Moose river, according to a survey and plan of said lots made and returned to the Land Office of the State of Maine by Hiram Rockwood, in 1329. Said lots are reputed to be owned by the Coburn heirs and contain nine hundred fifty acres, more or less	Fourteen dollars and eighty-five cents	14 85	. ·
T. NO. 1, R. 1, N. B. K. P., (Rockwood Strip), part of, being lot 33, in common and undivided, according to a survey and plan of said strip made and returned to the Land Office of the State of Maine by Hiram Rockwood, in 1829. Said lot is reputed to be owned by S. W. Philbrick, et als, and contains two hundred seventy-six acres, more or less	Four dollars and fourteen cents	4 14	
T. NO. 1, R. 1, N. B. K. P., (Rockwood Strip), part of, being lot 34, according to a survey and plan of said strip made and re- turned to the Land Office of the State of Maine by Hiram Rock- wood, in 1529. Said lot is reputed to be owned by E. P. Page and contains one hundred acres, more or less	One dollar and fifty cents	1 50	
T. NO. 1, R. 1, N. B. K. P., (Rockwood Strip), part of, being that part of lot 25 lying southerly of Brassua Lake and westerly of Moose river, according to a survey and plan of said strip made by Hiram Rockwood, in 1829. Said described land is reputed to be owned by N. Totman & Sons and contains twenty acres, more or less	Thirty cents	30	
T. NO. 1, R. 1, N. B. K. P., (Rockwood Strip), part of, being lot 41, according to a survey and plan of said strip made by Hiram Rockwood, in 1829. Said lot is reputed to be owned by the Coburn heirs and contains two hundred five acres, more or less	Three dollars and seven cents	3 07	

TAX.

#### SOMERSET COUNTY WILD LANDS--Continued.

Townships.	Tax.	
T. NO. 2, R. 1, N. B. K. P., (Sandwich Academy) Grant), being the entire township, with the exception of one hundred acres in the northeast part of said township, said to be owned by Wil- liam Totman, according to a survey and plan of said township made and returned to the Land Office of the State of Maine by Wm. R. Flint, et als, in 1846. Said township, with the ex- ception noted, is reputed to be owned by the Coburn heirs and contains, exclusive of Public Lot, eleven thousand four hun- dred twenty acres, more or less	Two hundred thirty-nine dollars and eighty-two cents	239 82
I. NO. 2, R. 1, N. B. K. P., (Sandwich Academy Grant), part of, being that part of lots 2 and 3 lying west of Moose river; also that part of lot 4 lying east of Tom Fletcher brook, all in the first rarge of lots in said township, according to a survey and plan of said township made and returned to the Land Office of the State of Maine by William R. Flint, et als, in 1846. Said described land is reputed to be owned by William H. Totman and contains one hundred acres, more or less	Two dollars and ten cents	2 10
I. NO. 2, R. 1, N. B. K. P., (Rockwood Strip), part of, being all that part of said strip lying west and south of Tom Fletcher brook: also that part of said strip lying east of Moose river, according to a survey and plan of said strip made and returned to the Land Office of the State of Maine by Hiram Rockwood, in 1829. Said described land is reputed to be owned by the Coburn heirs and contains three thousand acres, more or less	One hundred eight dollars	105 00

- T. NO. 3. R. 1, W. B. K. P., (Long Pond Township), part of, being sections 1, 7, 8, 9, 10, 11, 12, 13, 14, 15, 16, 17, 18, 19, 20, 21, 22, 23, 24, 25, 26, and that part of sections 27, 28 and 39, not included in the farm lots, so called; also sections 32, 36, 38, 141, 142, 143, 144, 29, 30 and 34, according to a survey and plan of said township made and returned to the Land Office of the State of Maine by Joseph L. Kelsey, in 1831; the farm lots, so called, in sections 27, 28 and 39 being shown by a survey and plan of said farm lots made by Lewis Oakes, in September, 1992, and recorded in the Somerset County Registry of Deeds plan book. Said sections, with the exceptions noted, are reputed to be owned by Boston, Lanigan & Haines and contain sixteen thousand seven hundred twenty-nine acres, more or less.
- T. NO. 3, R. 1, N. B. K. P., (Long Pond Township), part of, being sections 31, 33, 35, 133, 139 and 140, according to a survey and plan of said township made and returned to the Land Office of the State of Maine by Joseph L. Kelsey, in 1831. Said sections are reputed to be owned by E. P. Page and contain three thousand three hundred fifteen acres, more or less\_\_\_\_\_\_
- T. NO. 3, R. 1, N. B. K. P., (Long Pond Township), part of, being the farm lot, so called, lying in section 39 in said township, according to a survey and plan of said farm lot made by Lewis Oakes, in September, 1902, and recorded in the Somerset County Registry of Deeds plan book. Said lot contains one hundred acres, more or less --------

Fifty-two dollars and eighty-eight cents	52 88
Two hundred sixty-three dollars and forty-eight cents	263 48
Fifty-five dollars	55 00
One dollar and sixty-five cents	165

SOMERSET COUNTY WILD LANDS—Continued.		
Townships.	Tax.	
T. NO. 3, R. 1, N. B. K. P., (Long Pond Township), part of, being lot 1 of the farm lots, so called, lying in section 27 in said town- ship, according to a survey and plan of said farm lots made by Lewis Oakes, in September, 1902, and recorded in the Somer- set County Registry of Deeds plan book. Said lot contains fifty-five acres, more or less	Ninety-one cents	. 91
T. NO. 3, R. 1, N. B. K. P., (Long Pond Township), part of, being lot 2 of the farm lots, so called, lying in section 27 in said town- ship, according to a survey and plan of said farm lots made by Lewis Oakes, in September, 1902, and recorded in the Somer- set County Registry of Deeds plan book. Said lot contains seventy-eight acres, more or less	One dollar and twenty-nine cents	1 29
T. NO. 3, R. 1, N. B. K. P., (Long Pond Township), part of, being lot 3 of the farm lots, so called, lying in section 27 in said town- ship, according to a survey and plan of said lots made by Lewis Oakes, in September, 1902, and recorded in the Somerset County Registry of Deeds plan book. Said lot contains sev- enty-five acres, more or less	One dollar and twenty-four cents	1 24
T. NO. 3, R. I. N. B. K. P., (Long Pond Township), part of, being lot 4 of the farm lots, so called, lying in section 27 in said town- ship, according to a survey and plan of said farm lots made by Lewis Oakes, in September, 1902, and recorded in the Somer- set County Registry of Deeds plan book. Said lot contains one hundred seven acres, more or less	One dollar and seventy-six cents	1 76
T. NO. 3, R. 1, N. B. K. P., (Long Pond Township), part of, being fot 5 of the farm lots, so called, lying in section 28 in said town- ship, according to a survey and plan of said farm lot made by Lewis Oakes, in September, 1902, and recorded in the Somer- set County Registry of Deeds plan book. Said lot contains one hundred six acres, more or less	One dollar and seventy-five cents	1 75

.

#### SOMERSET COUNTY WILD LANDS-Continued.

1356 Снар. 446

11

Н

STATE TAX.

T. NO. 3, R. 1, N. B. K. P., (Long Pond Township), part of, being lot 6 of the farm lots, so called, lying in section 28 in said town- ship, according to a survey and plan of said farm lots made by Lewis Oakes, in September, 1902, and recorded in the Somer- set County Registry of Deeds plan book. Said lot contains one hundred sixteen acres, more or less	One dollar and ninety-one cents	1 91
F. NO. 3, R. 1, N. B. K. P., (Long Pond Township), part of, being lot 7 of the farm lots, so called, lying in section 23 in said town- ship, according to a survey and plan of said farm lots made by Lewis Oakes, in September, 1902, and recorded in the Somer- set County Registry of Deeds plan book. Said lot contains one hundred three acres, more or less	One dollar and seventy cents	1 70
JACKMAN PLANTATION, (formerly T. No. 4, R. 1, N. B. K. P.), containing twenty-two thousand forty acres, more or less	Four hundred sixty-two dollars and eighty-four cents	462 84
T. NO. 5, R. 1, N. B. K. P., (Attean Pond), according to a survey and plan of said township made and returned to the Land Office of the State of Maine by William R. Flint, et als, in 1846. Said township is reputed to be owned by the Coburn heirs, et als, in common and undivided, and contains, exclusive of Pub- lic Lot, twenty-four thousand seven hundred thirty-one acres, more or less	Five hundred nineteen dollars and thirty-five cents	519 35
T. NO. 6, R. 1, N. B. K. P., (Holeb), part of, being the entire town- ship with the exception of 117 acres said to be owned by the Canadian Pacific Railroad, and Birch Island, said to be owned by C. S. Cook, according to a survey and plan of said township made and returned to the Land Office of the State of Maine by Benjamin Waterhouse, in 1835. Said township is reputed to be owned by the Great Northern Paper Co., and contains, exclu- sive of Public Lot, twenty-three thousand two hundred sev- enty-three acres, more or less	Two hundred forty-four dollars and thirty-seven cents	244 37
T. NO. 6, R. 1, N. B. K. P., part of, being a lot of land said to be owned by the Canadian Pacific Railroad. Said lot contains one hundred seventeen acres, more or less	One dollar and seventy-six cents	1 76
T. NO. 6, R. 1, N. B. K. P., part of, being Birch Island, so called, in Holeb pond. Said island is reputed to be owned by C. S. Cook and contains ten acres, more or less	Fifteen cents	15


\$

#### SOMERSET COUNTY WILD LANDS-Continued.

SOMERSET COUNTY WILD LANDS-Continued.		
Townships.	Tax.	
<ul> <li>NO. 1, R. 2, N. B. K. P., (Tomhegan), part of, being a tract of land in the north part of said township, bounded and described as follows: Beginning at the northeast corner of the Public Lot in said township; thence east along the south line of townships No. 2, R. 3, N. B. K. P., No. 1, K. 3, N. B. K. P., and T. "Big W," so called, 9 miles, 103 rods, to the west shore of Moosehead Lake; thence southerly and westerly by the shore of said lake to the northeast corner of land said to be owned by Sarah J. Wiggin; thence west along the east line of a survey and plan of said township made by Isaac H. Green, Forrest H. Colby and Lowis Out of beginning, according to a survey and plan of said township, said plan being recorded in the office of the Clerk of Courts for said county. Said described land is reputed to be owned by the Coburn heirs and contains five thousand two hundred six acres, more or less.</li> <li>NO. 1, R. 2, N. B. K. P., (Tomhegan), part of, being a tract of land in the north part of said township, bounded and described as follows: Beginning on the east line of said Public Lot in said township 300 rods south of the north line of said Public Lot in said township also the north line of said Public Lot in said township 300 rods south of the north line of said Public Lot in said township also the out line of said township; thence east long the south line of said tow by the Coburn heirs 4 miles, 243 rods, to the west shore of Moosehead Lake; thence southerly along the shore of said Bradley 4 miles, 197 rods, to the east line of the Public Lot in said township also rods south of the north line of said Public Lot in said township also rods south of the north line of said Bradley 4 miles, 197 rods, to the east line of the Public Lot; thence east along the south line of said Bradley 4 miles, 197 rods, to the east line of the Public Lot; thence north said to be owned by 5-rods to the point of beginning, according to a survey and plan of said township made by Isaac H. Green. Forrest H. Colby and Lowis OB</li></ul>	Seventy-eight dollars and nine cents	73 09
hundred seventy-two acres, more or less	Eleven dollars and fifty-eight cents	11 58

STATE TAX.

.





1359

#### SOMERSET COUNTY WILD LANDS-Continued.

Townships.	Tax.	
T. NO. 1, R. 2, N. B. K. P., (Tomhegan), part of, being a tract of land in the center and south part of said township, bounded and described as follows: Beginning on the east line of T. No. 2, R. 2, N. B. K. P., 157.35 rods south of the southwest corner of the Public Lot in said township; thence east on the north line of land said to be owned by William B. Bradley 4 miles, 6 rods, to the west shore of Moosehead Lake; thence southerly along the shore of said lake to the north line of the Rockwood Strip, so called; thence west along the north line of said Rockwood Strip 4 miles, 82 rods, to the east shore of Brassua pond; thence northwesterly along the shore of said pond to the east line of T. No. 2, R. 2, N. B. K. P.; thence north along the east line of said T. No. 2, R. 2, N. B. K. P.; thence north along the east line of Said T. No. 2, R. 2, N. B. K. P.; thence north along the shore of somerset County in 1905, for the survey and plan of said township made by Isaac H. Green, Forrest H. Colby and Louis Oakes, Commissioners appointed by the Supreme Judicial Court for Somerset County in 1905, for the partition of said township, said plan being recorded in the office of the Clerk of Courts for said county. Said described land is reputed to be owned by Minnie A. Bradley and con- tains eleven thousand one hundred sixty acres, more or less	One hundred sixty-seven dollars and forty cents	167 40
T. NO. 2, R. 2, N. B. K. P., (Brassua), part of, being lots 1 to 31, inclusive, also lots 35, 37, 38, 39, 40, 41, 42, 43, 44, 45, 46, 47, 48, 49, 50, 51, 52, 53, 54, 55, 58, 59, 60, 61, 62, 63 and 64, according to a sur- vey and plan of said township made and returned to the Land Office of the State of Maine by William R. Flint, et als, in 1840. Said lots are reputed to be owned by the estate of J. Manches- ter Haynes and contain twenty thousand eight hundred forty- three acres, more or less	Two hundred fifty dollars and twelve cents	250 12

and 34, a and retu liam R. 1 by E. P	2. 2, N. B. K. P., (Brassua), part of, being lots 32, 33 ccording to a survey and plan of said township made rned to the Land Office of the State of Maine by Wil- Flint, et als, in 1840. Said lots are reputed to be owned . Page and contain one thousand ninety-seven acres, less	Nine dollars and eig
and play Office of Said tow als, in co lic Lot, t	t. 2, N. B. K. P., (Thorndike), according to a survey a of said township made and returned to the Land the State of Maine by John Pierce, et als, in 1845. nship is reputed to be owned by the Coburn heirs, et ommon and undivided, and contains, exclusive of Fub- wenty-two thousand seven hundred sixteen acres, more	Five hundred eleven
K. P.), (	VER PLANTATION, (formerly T. No. 4, R. 2, N. B. containing twenty-four thousand four hundred twenty ore or less	Four hundred thirty
K. P.),	WN PLANTATION, (formerly T. No. 5, R. 2, N. B. containing twenty-two thousand forty acres, more or	Three hundred thirt
plan of of the St ship is r and cont	. 2, N. B. K. P., (Forsyth), according to a survey and said township made and returned to the Land Office ate of Maine by John Neal, et al, in 1311-12. Said town- eputed to be owned by the Great Northern Paper Co., tains, exclusive of Public Lot, twenty thousand four six acres, more or less	Two hundred forty-f
that par of sectio to a sur in 1896. the M.	. K. P., part of, being section 9 with the exception of t lying north and east of Carry brook, also that part ns 15 and 21 not included in the Public Lot, according vey and plan of said township made by Lewis Oakes, Said lot and parts of lots are reputed to be owned by G. Shaw Lumber Co., and contain one thousand five forty-six acres, more or less	Twenty-three dollars

rs and eighty-seven cents	9 87
ed eleven dollars and eleven cents	511 11
red thirty-nine dollars and fifty-six cents	439 56
dred thirty dollars and sixty cents	<b>3</b> 30 <b>6</b> 0
red forty-four dollars and eighty-seven cents	<b>244 87</b>
ree dollars and nineteen cents	23 19

98

-----

÷.

1362 Силр. 446

#### SOMERSET COUNTY WILD LANDS-Continued.

Townships.	Tax.	
"IG W, N. B. K. P., part of, being sections 7, 8, 13, 14, 19, 20, the north half of section 18, north half of section 18, north half of section 12, not including the cottage lots in said section 12; also that part of section 6 not included in the college lots. Said sections are reputed to be owned by the Coburn heirs and contain five thousand two hundred ninety-five acres, more or less	Seventy-nine dollars and forty-five cents	, <b>79</b> 45
IG W. N. B. K. P., part of, being sections 10, 11, 16, 17, the south half of sections 12 and 18, and that part of section 5 not in- cluded in the cottage lots. Said sections are reputed to be owned by Boston, Lanigan & Haines and contain four thou- sand two hundred forty acres, more or less	Sixty-three dollars and sixty-three cents	<b>63</b> 63
IG W, N. B. K. P., part of, being lot 1 of the cottage lots in said township, according to a survey and plan of said township made by Lewis Oakes, in 1896. Said lot contains seven acres, more or less	Twenty-one cents	21
IG W, N. B. K. P., part of, being lot 2 of the cottage lots, in said township, according to a survey and plan of said township made by Lewis Oakes, in 1896. Said lot contains seven acres, more or less	Twenty-one cents	21
IG W, N. B. K. P., part of, being lot 3 of the cottage lots in said township, according to a survey and plan of said township made by Lewis Oakes, in 1896. Said lot contains seven acres, more or less	Twenty-one cents	21
IG W, N. B. K. P., part of, being lot 4 of the cottage lots in said township, according to a survey and plan of said township made by Lewis Oakes, in 1396. Said lot contains six acres, more or less	Eighteen cents	18
G W, N. B. K. P., part of, being lot 5 of the cottage lots in said township, according to a survey and plan of said township made by Lewis Oakes, in 1396. Said lot contains seven acres, more or less	Twenty-one cents	21

HG W, N. B. K. P., part of, being lot 6 of the cottage lots in said township, according to a survey and plan of said township made by Lewis Oakes, in 1896. Said lot contains six acres, more or less	Eighteen cents	18
IG W, N. B. K. P., part of, being lot 8 of the cottage lots in said township, according to a survey and plan of said township made by Lewis Oakes, in 1896. Said lot contains six acres, more or less	Eighteen cents	18
IG W, N. B. K. P., part of, being lot 23 of the cottage lots in said township, according to a survey and plan of said township made by Lewis Oakes, in 1396. Said lot contains eight acres, more or less	Twenty-four cents	
IG W, N. B. K. P., part of, being lots 7, 9, 11, 13, 15 and 17 of the cottage lots in said township, according to a survey and plan of said township made by Lewis Oakes, in 1896. Said lots are reputed to be owned by E. Milliken and contain forty- two acres, more or less	One dollar and twenty-six cents	1 <sup>2</sup> 6
GIG W, N. B. K. P., part of, being lots 19, 21, 25 and 27 of the cottage lots in said township, according to a survey and plan of said township made by Lewis Oakes, in 1896. Said lots are reputed to be owned by the M. G. Shaw Lumber Co., and contain twenty-seven acres, more or less	Eighty-one cents	
GIG W. N. B. K. P., part of, being lots 29, 31, 33, 35, 37, 39, 41 and 43 of the cottage lots in said township, according to a survey and plan of said township m.de by Lewis Oakes, in 1896. Said lots are reputed to be owned by the Coburn heirs, et als, in common and undivided, and contain forty-one acres, more or less		
IG W, N. B. K. P., part of, being a lot of land with buildings thereon in the north part of section 9 in said township, bounded and described as follows: On the west by Carry brook; on the north by the south line of Seboomook, N. B. K. P.; on the east by a cottage lot said to be owned by William Dudley; on the south by Moosehead Lake and Carry brook. Said lot is reputed to be owned by Martin P. Colbath and contains one	One dollar and twenty-six cents	
hundred acres, more or less	Twelve dollars	12 00

Снар, 446

#### SOMERSET COUNTY WILD LANDS-Continued.

Townships.	Tax.	
BIG W, N. B. K. P., part of, being a cottage lot lying in the extreme northeast part of said Big W, east of and bounded on the west by land said to be owned by Martin P. Colbath and on the east and south by Moosehead Lake. Said lot contains one acre, more or less	Thirty cents	30
LITTLE W, N. B. K. P., in common and undivided, according to a survey and plan of said township made and returned to the Land Office of the State of Maine by Caleb Leavitt, in 1832. Said township is reputed to be owned by E. P. Page, et als, and contains, exclusive of Public Lot, two thousand nine hun- dred twenty acres, more or less	Seventy dollars and eight cents	70 08
T. NO. 1, R. 3, N. B. K. P., (Middlesex Canal Grant), part or, being sections 5, 6, 11, 12, 13, and the north part of section 24 in said township, according to a survey and plan of said township made and returned to the Land Office of the State of Maine by Caleb Leavitt, in 1859. Said sections, known as the Evans Tract, are reputed to be owned, in common and undivided, by Coe & Pingree and contain four thousand one hundred twenty- seven acres, more or less.	Thirty dollars and ninety-five cents	ہ <b>30 9</b> 5
T. NO. 1, R. 3, N. B. K. P., (Middlesex Canal Grant), part of, being sections 1, 2, 3, 4, 7, 8, that part of section 10 not included in the Public Lot, 13, 14, 15, 16, 17, 19, 20, 21, 22, 23, the south part of section 24, 25, 26, 27, 28, 29, 30, 31, 32, 33, 34, 35 and 36, in said township, according to a survey and plan of said grant made made and returned to the Land Office of the State of Maine by Caleb Leavitt, in 1859. Said sections are reputed to be owned, in common and undivided, by the Sarah J. Bradley estate, et als, and contain seventeen thousand two hundred thirty-six acres. more or less.	One hundred eighty dollars and ninety-eight cents	180 98

T. NO. 2, R. 3, N. B. K. P., (Soldier Town), part of, being lots 1 to 58, inclusive, with the exception of lot 32, a Public Lot, also lots 65, 67, 69, 70, 71, 81 and 93, according to a survey and plan of said township made and returned to the Land Office of the State of Maine by John Webber, in 1833. Said lots are reputed to be owned by Haines & Soper and contain thirteen thousand one hundred fifty-nine acres. more or less	One hundred thirty-eight dollars and seventeen cents	138 17	-
T. NO. 2, R. 3, N. B. K. P., (Soldier Town), part of, being lots 61, 62, 63, 64, 73, 74, 75, 76, 77, 78, 79, 80, 85, 86, 87, 88, 89, 90, 91, 92, 97, 99, 100, 101, 102, 103, 104, 109, 110, 111, 112, 113, 114, 121, 122, 123, 125, 126 and 127, according to a survey and plan of said township made and returned to the Land Office of the State of Maine by John Webber, in 1833. Said lots are reputed to be owned by Haines, Soper & Co., and contain eight thousand four hun- dred three acres, more or less	Eighty-eight dollars and twenty-three cents	<b>8</b> 3 23	
T. NO. 2, R. 3, N. B. K. P., (Soldier Town), part of, being lots 59, 60, 72, 83, 84, 94, 95, 96, 105, 107, 108, 115, 116, 117, 118, 119, 120, 128, 129, 130, 131 and 132, according to a survey and plan of said township made and returned to the Land Office of the State of Maine by John Webber, in 1333, Said lots are reputed to be owned by F. W. Goodwin, et als, and contain four thousand three hundred ninety-three acres, more or less	Forty-six dollars and thirteen cents	46 13	STATE, TAX
T. NO. 2, R. 3, N. B. K. P., (Soldier Town), part of, being lot 82, in common and undivided, according to a survey and plan of said township made and returned to the Land Office of the State of Maine by John Webber, in 1833. Said lot contains two hundred acres, more or less	Two dollars and ten cents	2 10	×
T. NO. 2. R. 3, N. B. K. P., (Soldier Town), part of, being lot 98 in said township, according to a survey and plan of said town- ship made and returned to the Land Office of the State of Maine by John Webber, in 1833. Said lot contains one hundred ninety-three acres, more or less	Two dollars and three cents	2 03	
T. NO. 2. R. 3. N. B. K. P., (Soldier Town), part of, being lot 106, according to a survey and plan of said township made and returned to the Land Office of the State of Maine by John Webber, in 1833. Said lot contains two hundred acres, more or less	Two dollars and ten cents	2 10	

31

H



-34

1366 Снар. 446

### SOMERSET COUNTY WILD LANDS-Continued.

Townships.	Tax.	
T. NO. 3. R. 5. N. B. K. P., (Alder Brook), part of, being the east half of said township, in common and undivided, according to a survey and plan of said township made and returned to the Land Office of the State of Maine by D. Barker, in 1844. Said east half is reputed to be owned by John Cassidy, et al, and contains, exclusive of Public Lot, ten thousand nine hundred sixty acres, more or less	One hundred thirty-nine dollars and seventy-four cents	139 74
T. NO. 3, R. 3, N. B. K. P., (Alder Brook), part of, being the west half of said township, in common and undivided, according to a survey and plan of said township made and returned to the Land Office of the State of Maine by D. Barker, in 1844. Said west half is reputed to be owned by John Cassidy, et al, and contains, exclusive of Public Lot, eleven thousand six hundred eighty acres, more or less	One hundred forty-eight dollars and ninety-two cents	148 92
T. NO. 4, R. 3, N. B. K. P., (Bald Mountain), in common and un- divided, according to a survey and plan of said township made and returned to the Land Office of the State of Maine by John Neal, et al, in 1811-12. Said township is reputed to be owned by the H. F. Eaton heirs, et als, and contains, exclusive of Public Lot, twenty-two thousand forty acres, more or less	Two hundred thirty-one dollars and forty-two cents	231 42
T. NO. 5, R. 3. N. B. K. P., (Sandy Bay), being the entire town- ship with the exception of lots 1, range 4; 4, 5 and 6, range 9; 4, 5, 6 and 7, range 10; 4, 5 and 6, range 11; 5 and 6, range 12; also a lot in the extreme northwest corner of said township on the Canada road. Said township, with the exceptions noted, is reputed to be owned by the estate of J. Manchester Haynes and contains, exclusive of Public Lot, fifteen thousand seven hundred twenty-three acres, more or less	Two hundred thirty-five dollars and eighty-four cents	235 84
T. NO. 5, R. 3, N. B. K. P., (Sandy Bay), part of, being lot 1, range 4, in said township. Said lot contains one hundred acres, more or less	One dollar and fifty cents	1 50

T. NO. 5, R. 3, N. B. K. P., (Sandy Bay), part of, being lot 4, range 9, in said township. Said lot contains one hundred acres, more or less	One dollar and fifty cents
T. NO. 5, R. 3, N. B. K. P., (Sandy Bay), part of, being lot 5, range 9, in said township. Said lot contains one hundred acres, more or less	One dollar and fifty cents
T. NO. 5, R. 3, N. B. K. P., (Sandy Bay), part of, being lot 6, range 9, in said township. Said lot contains one hundred acres, more or less	One dollar and fifty cents
T. NO. 5, R. 3, N. B. K. P., (Sandy Bay), part of, being lot 4, range 10, in said township. Said lot contains one hundred acres, more or less	One dollar and fifty cents
T. NO. 5, R. 3, N. B. K. P., (Sandy Bay), part of, being lot 5, range 10, in said township. Said lot contains one hundred acres, more or less	One dollar and fifty cents
T. NO. 5, R. 3, N. B. K. P., (Sandy Bay), part of, being lot 6, range 10, in said township. Said lot contains one hundred acres, more or less	One dollar and fifty cents
T. NO. 5, R. 3, N. B. K. P., (Sandy Bay), part of, being lot 7, range 10, in said township. Said lot contains one hundred acres, more or less	One dollar and fifty cents
T. NO. 5, R. 3, N. B. K. P., (Sandy Bay), part of, being lot 4, range 11, in said township. Said lot contains one hundred acres, more or less	One dollar and fifty cents
T. NO. 5, R. 3, N. B. K. P., (Sandy Bay), part of, being lot 5, range 11, in said township. Said lot contains one hundred acres, more or less	One dollar and fifty cents
T. NO. 5, B. 3, N. B. K. P., (Sandy Bay), part of, being lot 6, range 11, in said township. Said lot contains one hundred acres, more or less	One dollar and fifty cents
T. NO. 5, R. 3, N. B. K. P., (Sandy Bay), part of, being lot 5, range 12, in said township. Said lot contains one hundred acres, more or less	One dollar and fifty cents

.

-

1 50

1 50

1 50

1 50

1 50

1 50

1 50

1 50

1 50

1 50

1 50

### 1367 Chap. 446

#### SOMERSET COUNTY WILD LANDS-Continued.

Tax.	
One dollar and fifty cents	1 50
One dollar and thirty-two cents	1 32
One hundred ninety-eight dollars and thirty-five cents	19 <b>8 3</b> 5
Two hundred sixty-four dollars and forty-seven cents	264 47
	330 00
	One dollar and fifty cents One dollar and thirty-two cents One hundred ninety-eight dollars and thirty-five cents

- T. NO. 3, R. 4, N. B. K. P., (Hammond). in common and undivided, according to a survey and plan of said township made and returned to the Land Office of the State of Maine by John Neal, et al. in 1811-12. Said township is reputed to be owned by John Cassidy, et als. and contains, exclusive of Public Lot, twentytwo thousand forty acres, more or less.....
- T. NO. 4, R. 4, N. B. K. P., (Prentiss), according to a survey and plan of said township made and returned to the Land Office of the State of Maine by John Neal, et al. in 1811-12. Said township is reputed to be owned by the Great Northern Paper Co., and contains, exclusive of Public Lot, seventeen thousand six hundred sixty-one acres, more or less......
- T. NO. 5, R. 4, N. B. K. P. Said township is reputed to be owned by Charles W. Mullen and contains three thousand six hundred acres, more or less
- T. NO. 3, R. 5, N. B. K. P., (Dole Brook), in common and undivided, according to a survey and plan of said township made and returned to the Land Office of the State of Maine by John Neal, et al. in 1811-12. Said township is reputed to be owned by the Great Northern Paper Co., et al, and contains, exclusive of Public Lot, twenty-two thousand forty acres, more or less....
- T. NO. 4. R. 5. N. B. K. P., in common and undivided, according to a survey and plan of said township made and returned to the Land Office of the State of Maine by John Neal, et al, in 1811-12. Said township is reputed to be owned by Charles K. Holden, et als, and contains, exclusive of Public Lot, fifteen thousand four hundred ninety-two acres, more or less......

Two hundred ninety-seven dollars and fifty-four cents	297	54
Two hundred eleven dollars and ninety-two cents	211 9	92
Seventy dollars and twenty cents	70 :	20
Two hundred sixty-four dollars and forty-eight cents	264 -	48
Three hundred two dollars and eight cents	302 (	8
•		
 One hundred forty-two dollars and four cents	142	04

1370Снар. 446

.

#### SOMERSET COUNTY WILD LANDS-Continued.

SOMERSET COUNTY WILD LANDS-Continued.		
Townships.	Tax.	
T. NO. 5, R. 16, W. E. L. S., part of, being the east half of said township, in common and undivided, according to a survey and plan of said township made and returned to the Land Office of the State of Maine by Daniel Barker, in 1862. Said east half is reputed to be owned by the Great Northern Paper Co., et als, and contains, exclusive of Public Lot, ten thousand eight hundred thirty-three acres, more or less	One hundred five dollars and sixty-two cents	105 62
T. NO. 5. R. 16, W. E. L. S., part of, being the west half of said township, in common and undivided, according to a survey and plan of said township made and returned to the Land Office of the State of Maine by Daniel Barker, in 1862. Said west half is reputed to be owned by the estate of George and the heirs of I. Stetson and contains, exclusive of Public Lot, ten thousand eight hundred thirty-two acres, more or less	One hundred five dollars and sixty-one cents	105 <b>6</b> 1
T. NO. 6, R. 16, W. E. L. S., part of, being the southeast quarter of said township, in common and undivided, according to a survey and plan of said township made and returned to the Land Office of the State of Maine by Daniel Barker, in 1862. Said quarter is reputed to be owned by Charles W. Mullen, et als, and contains, exclusive of Public Lot, five thousand seven hundred twenty-three acres, more or less	Fifty-one dollars and fifty-one cents	51 51
T. NO. 6, R. 16, W. E. L. S., part of, being the west half and the northeast quarter, in common and undivided, according to a survey and plan of said township made and returned to the Land Office of the State of Maine by Daniel Barker, in 1862. Said west half and northeast quarter are reputed to be owned by the estate of George and heirs of I. Stetson, et als, and contain, exclusive of Public Lot, seventeen thousand one hun- dred seventy acres, more or less	One hundred sixty-seven dollars and forty-one cents	167 41

- T. NO. 7, R. 16, W. E. L. S., in common and undivided, according to a survey and plan of said township made and returned to the Land Office of the State of Maine by William P. Parrott, in 1841. Said township is reputed to be owned by the S. H. Blake estate, et als, and contains, exclusive of Public Lot, twenty-three thousand seven hundred forty-five acres, more or less\_\_\_\_\_\_\_
- T. NO. 9, R. 16, W. E. L. S., according to a survey and plan of said township made and returned to the Land Office of the State of Maine by Isaac S. Small, et al, in 1850. Said township is reputed to be owned by the estate of George and heirs of I. Stetson and contains, exclusive of Public Lot, twenty-three thousand five hundred forty-two acres, more or less\_\_\_\_\_\_
- T. NO. 10, R. 16, W. E. L. S., in common and undivided, according to a survey and plan of said township made and returned to the Land Office of the State of Maine by Isaac S. Small, et al, in 1850. Said township is reputed to be owned by D. Pingree, et als, and contains exclusive of Public Lot, twenty-two thousand three hundred sixty-six acres, more or less--------
- T. NO. 4, R. 17, W. E. L. S., according to a survey and plan of said township made and returned to the Land Office of the State of Maine by Zebulon Bradley, et al, in 1833. Said township is reputed to be owned by the Great Northern Paper Co., and contains, exclusive of Public Lot, twenty-two thousand four hundred sixty-five acres, more or less\_\_\_\_\_\_
- T. NO. 5, R. 17, W. E. L. S., in common and undivided, according to a survey and plan of said township made and returned to the Land Office of the State of Maine by Daniel Barker, in 1862. Said township is reputed to be owned by the Great Northern Paper Co., et als, and contains, exclusive of Public Lot, twenty-one thousand fifty-six acres, more or less--------

Two hundred thirteen dollars and seventy-one cents	213 71
Two hundred eight dollars and six cents	208 06
Two hundred eleven dollars and eighty-eight cents	211 88
Two hundred one dollars and twenty-nine cents	201 29
Two hundred sixty-nine dollars and fifty-eight cents	269 58
Two hundred twenty-one dollars and eight cents	221 08

STATE TAX.

1371 Спар. 446

H.

# STATE TAX.

#### SOMERSET COUNTY WILD LANDS-Continued.

Townships.	Tax.	
T. NO. 6, R. 17, W. E. L. S., part of, being the north half of said township, according to a survey and plan of said township made and returned to the Land Office of the State of Maine by Daniel Barker, in 1862. Said north half is reputed to be owned by the Great Northern Paper Co., and contains, exclusive of Public Lot, eleven thousand two hundred forty-one acres, more or less	One hundred one dollars and seventeen cents	101 17
T. NO. 6. R. 17, W. E. L. S., part of, being the south half of said township, in common and undivided, with the exception of a 1,545-acre tract of land lying in the northeast part of said south half, according to a survey and plan of said township made and returned to the Land Office of the State of Maine by Daniel Barker, in 1862. Said south half is reputed to be owned by A. A. & E. C. Burleigh, et als, and contains, exclusive of Public Lot, nine thousand six hundred ninety-six acres, more or less	One hundred one dollars and eighty-one cents	101 51
T. NO. 6. R. 17, W. E. L. S., part of, being a tract of land lying in the northeast part of the south half of said township, accord- ing to a survey and plan of said township made and returned to the Land Office of the State of Maine by Daniel Barker, in 1862. Said tract is reputed to be owned by the Great Northern Paper Co., and contains one thousand five hundred forty-five acres, more or less	Sixteen dollars and twenty-two cents	16 22
T. NO. 7, R. 17, W. E. L. S., in common and undivided, according to a survey and plan of said township made and returned to the Land Office of the State of Maine by Isaac S. Small, et al, in 1850. Said township is reputed to be owned by the H. E. Prentiss estate, et als, and contains, exclusive of Public Lot, twenty-two thousand eight hundred sixty-six acres. more or less	Two hundred seventy-four dollars and forty cents	<b>2</b> 74 <b>4</b> 0

		6
T. NO. 8, R. 17, W. E. L. S., according to a survey and plan of said township made and returned to the Land Office of the State of Maine by Isaac S. Small, et al., in 1850. Said township is re- puted to be owned by the estate of George and beirs of 1. Stet- son and contains, exclusive of Public Lot, twenty-one thousand one hundred sixty-five acres, more or less	One hundred ninety dollars and forty-eight cents	190 48
T. NO. 9, R. 17, W. E. L. S., in common and undivided, according to a survey and plan of said township made and returned to the Land Office of the State of Maine by Isaac S. Small, et al, in 1850. Said township is reputed to be owned by the H. F. Eaton estate, et als, and contains, exclusive of Public Lot, twenty-three thousand two hundred ninety-six acres, more or less	One hundred ninety-two dollars and twenty cents	192 20
T. NO. 10. R. 17, W. E. L. S., (Big 10), part of, being the entire town- ship, with the exception of a tract of land three miles square in the southeast corner of said township, as surveyed and set off from said township by W. D. Dana, in 1863, and recorded in the State of Maine Land Office. Said township, with the exception noted, was surveyed and a plan of same returned to the Land Office of the State of Maine by Isaac S. Small, et al. in 1850, and contains, with the exception noted, and exclusive of Public Lot, twenty-six thousand five hundred ninety-six acres, more or less	Two hundred nineteen dollars and forty-five cents	219 45
T. NO. 10, R. 17, W. E. L. S. (Big 10), part of, being a tract of land known as the Waterville College Grant, three miles square in the southeast corner of said township, according to a survey and plan of said tract made and returned to the Land Office of the State of Maine by W. D. Dana, in 1863. Said tract is reputed to be owned by Rosalie Waterman and contains five thousand seven hundred sixty acres, more or less	Fifty-one dollars and eighty-five cents	51 85
T. NO. 4, R. 18, W. E. L. S., (Comstock), according to a survey and plan of said township made and returned to the Land Office of the State of Maine by Zebulon Bradley, et al, in 1833. Said township is reputed to be owned by the Great Northern Paper Co., and contains, exclusive of Public Lot, twenty-six thousand three hundred seventy-nine acres, more or less	Three hundred sixteen dollars and fifty-five cents	316 5-

STATE TAX.

# 1373 Снар. 446

1374 Снар. 446

#### SOMERSET COUNTY WILD LANDS-Concluded.

		1
Townships.	Tax.	
T. NO. 5, R. 13, W. E. L. S., according to a survey and plan of said township made and returned to the Land Office of the State of Maine by Isaac S. Small, et al, in 1850. Said township is re- puted to be owned by the Great Northern Paper Co., and con- tains, exclusive of Public Lot, twenty-one thousand three hun- dred fifty-five acres, more or less	Two hundred eight dollars and twenty-four cents	208 24
T. NO. 6, R. 13, W. E. L. S., in common and undivided, according to a survey and plan of said township made and returned to the Land Office of the State of Maine by Isaac S. Small, et al, in 1850. Said township is reputed to be owned by Charles W. Mullen, et als, and contains, exclusive of Public Lot, twenty- two thousand six hundred ninety-one acres, more or less	Two hundred thirty-eight dollars and thirty cents	238 30
T. NO. 7, R. 18, W. E. L. S., in common and undivided, according to a survey and plan of said township made and returned to the Land Office of the State of Maine by Isaac S. Small, in 1850. Said township is reputed to be owned by James Adams, et als, and contains, exclusive of Public Lot, twenty-three thousand three hundred forty-three acres, more or less	Two hundred twenty-seven dollars and sixty cents	227 60
T. NO. 8, R. 18, W. E. L. S., in common and undivided, according to a survey and plan of said township made and returned to the Land Office of the State of Maine by Isaac S. Small, et al, in 1854. Said township is reputed to be owned by the American Realty Co., et al, and contains, exclusive of Public Lot, twenty- two thousand eight hundred eighty-three acres, more or less	One hundred eighty-eight dollars and seventy-eight cents	188 73
T. NO. 9, R. 18, W. E. L. S., in common and undivided, according to a survey and plan of said township made and returned to the Land Office of the State of Maine by Isaac S. Small, in 1850. Said township is reputed to be owned by the American Realty Co., et als, and contains, exclusive of Public Lot, fourteen thou- said nine hundred fifty-three acres, more or less	One hundred twelve dollars and fifteen cents	112 15

T. NO. 5, R. 19, W. E. L. S., in common and undivided, according to a survey and plan of said township made and returned to the Land Office of the State of Maine by Isaac S. Small, in 1850. Said township is reputed to be owned by the Great Northern Paper Co., et als, and contains, exclusive of Public Lot, fifteen thousand nine hundred seventy-four acres, more or less	One hundred fifty-five dollars and seventy-five cents	155 75
T. NO. 6, R. 19, W. E. L. S., (Big 6), according to a survey and plan of said township made and returned to the Land Office of the State of Maine by Isaac S. Small, et al, in 1850. Said township is reputed to be owned by G. F. Underwood and contains, ex- clusive of Public Lot, twenty-five thousand eight hundred sev- enty-nine acres, more or less	Two hundred thirty-two dollars and ninety-one cents	232 91
T. NO. 7, R. 19, W. E. L. S., according to a survey and plan of said township made and returned to the Land Office of the State of Maine by Isaac S. Small, in 1850. Said township is reputed to be owned by the S. H. Blake estate and contains, exclusive of Public Lot, twenty-three thousand one hundred ninety-five acres, more or less	Two hundred eight dollars and seventy-five cents	<b>208 7</b> 5
T. NO. 3, R. 19, W. E. L. S., in common and undivided, according to a survey and plan of said township made and returned to the Land Office of the State of Maine by Isaac S. Small, et al, in 1850. Said township is reputed to be owned by S. R. Prentiss, et als, and contains, exclusive of Public Lot, ten thousand two hundred ninety-three acres, more or less	Ninety-two dollars and sixty-four cents	92 64
T. NO. 5, R. 20, W. E. L. S., according to a survey and plan of said township made and returned to the Land Office of the State of Maine by Isaac S. Small, in 1850. Said township is reputed to be owned by the Great Northern Paper Co., and contains, ex- clusive of Public Lot, twenty thousand nine hundred sixty acres, more or less	One hundred eighty-eight dollars and sixty-four cents	188 64
Total	Twenty-one thousand five hundred seventy-one dollars and six cents	\$21,571 06

.

I.

#### Tax. Townships. No. 2, R. 3, B. K. P., E. K. R. Six dollars and ninety cents\_\_\_\_\_ \$6.90 10 15 No. 2. R. 4. B. K. P., E. K. R. Ten dollars and fifteen cents-----No. 1, R. 5, B. K. P., E. K. R. Sixteen dollars and sixty cents\_\_\_\_\_ 16 60 Thirteen dollars 13 00 No. 2, R. 5, B. K. P., E. K. R. Six dollars and forty cents\_\_\_\_\_ 6 40 No. 1, R. 6, B, K. P., E, K. R. No. 2, R. 3, B. K. P., W. K. R. Eight dollars and sixty-seven cents------8 67 No. 1, R. 4, B. K. P., W. K. R. Ten dollars and sixty cents\_\_\_\_\_ 10 60 No. 2, R. 4, B. K. P., W. K. R. Eight dollars and sixty-six cents\_\_\_\_\_ 8 66 No. 3, R. 4, B. K. P., W. K. R. Nine dollars and forty-two cents\_\_\_\_\_ 9 42 No. 2, R. 5, B. K. P., W. K. R. Nine dollars and thirty-six cents\_\_\_\_\_ 9 36 No. 3, R. 5, B. K. P., W. K. R. Seventeen dollars and twenty-eight cents\_\_\_\_\_ 17 28No. 4, R. 5, B. K. P., W. K. R. Six dollars and fifty cents\_\_\_\_\_ 6 50 No. 1, R. 6, B. K. P., W. K. R. Seven dollars and sixty-five cents\_\_\_\_\_ 7 65 Eleven dollars and fifty-five cents\_\_\_\_\_ No. 2, R. 6, B. K. P., W. K. R. 11 55 No. 3, R. 6, B. K. P., W. K. R. Twelve dollars and twenty-five cents-----12 25 No. 4, R. 6, B. K. P., W. K. R. Seven dollars and twenty-two cents\_\_\_\_\_ 7 22 No. 5, R. 6, B. K. P., W. K. R. Ten dollars and twelve cents\_\_\_\_\_ 10 12 No. 1, R. 7, B. K P., W. K. R. Seven dollars and twenty-two cents\_\_\_\_\_ 7 22

#### SOMERSET COUNTY PUBLIC LANDS.

	· · · · · · · · · · · · · · · · · · ·		1
	No. 2, R. 7, B. K. P., W. K. R	Eleven dollars and fifty-seven cents	11 57
	No. 3, R. 7, B. K. P., W. K. R	Thirteen dollars	13 00
	No. 4, R. 7, B. K. P., W. K. R.	Six dollars and sixty-five cents	6 65
8	No. 5, R. 7, B. K. P., W. K. R.	Four dollars and ninety-five cents	4 95
V	No. 6, R. 7, B. K. P., W. K. R.	Eight dollars and sixty-seven cents	8 67
	No. 1, R. 1, N. B. K. P	Seven dollars and eighteen cents	7 18
	No. 1, R. 1, N. B. K. P., Rockwood Strip	Two dollars and seventy-two cents	2 72
	No. 2, R. 1, N. B. K. P., Rockwood Strip	Three dollars and ninety-five cents	395
	No. 2, R. 1, N. B. K. P	Twenty-one dollars and thirty-eight cents	21 38
	No. 3, R. 1, N. B. K. P	Fourteen dollars and twenty-seven cents	14 27
	No. 5, R. 1, N. B. K. P	Eighteen dollars and seventy-five cents	18 75
	No. 6, R. 1, N. B. K. P	Nine dollars	9 00
	No. 1, R. 2, N. B. K. P	Thirteen dollars and fifty-two cents	13 52
	No. 2, R. 2, N. B. K. P	Ten dollars and fifty cents	10 50
	No. 3, R. 2, N. B. K. P	Twenty dollars and eighteen cents	20 18
	No. 6, R. 2, N. B. K. P	Ten dollars and fifty cents	10 50
	Little W, R. 3, N. B. K. P	Three dollars and forty cents	3 40
	Big W, R. 3, N. B. K. P	Six dollars and fifty cents	6 50
	No. 1, R. 3, N. B. K. P	Seven dollars and twenty-one cents	7 21
	No. 2, R. 3, N. B. K. P	Eight dollars and sixty-five cents	865
	No. 3, R. 3, N. B. K. P	Ten dollars and eighty cents	10 80
	No. 4, R. 3, N. B. K. P	Nine dollars	<b>9 0</b> 0

\_\_\_\_\_

### SOMERSET COUNTY PUBLIC LANDS-Concluded.

Townships.	Tax.
No. 5, R. 3, N. B. K. P	Thirteen dollars
Seboomook, R. 4, N. B. K. P	Seven dollars and twenty cents
No. 1, R. 4, N. B. K. P	Ten dollars and ten cents
No. 2, R. 4, N. B. K. P	Ten dollars and ten cents
No. 3, R. 4, N. B. K. P	Eleven dollars and fifty-five cents
No. 4, R. 4, N. B. K. P	Seven dollars and five cents
No. 5, R. 4, N. B. K. P	Two dollars and eighty-two cents
No. 3, R. 5, N. B. K. P	Ten dollars and fifty-two cents
No. 4, R. 5, N. B. K. P	Twelve dollars and sixty-five cents
No. 4, R. 16, W. E. L. S	Six dollars and sixty-seven cents
No. 5, R. 16, W. E. L. S	Eight dollars and twenty-eight cents
No. 6, R. 16, W. E. L. S.	Eight dollars and twenty-eight cents
No. 7, R. 16, W. E. L. S	Seven dollars and fifty-two cents
No. 8, R. 16, W. E. L. S	Seven dollars and fifty-two cents
No. 9, R. 16, W. E. L. S	Seven dollars and fifty-two cents
No. 10, R. 16, W. E. L. S	Seven dollars and fifty-two cents
No. 4, R. 17, W. E. L. S.	Ten dollars and fifty-five cents
No. 5, R. 17, W. E. L. S.	Nine dollars

No. 6, R. 17, W. E. L. S	Eight dollars and twenty-eight cents	8 28
No. 7, R. 17, W. E. L. S	Ten dollars and fifty-two cents	10 52
No. 8, R. 17, W. E. L. S	Seven dollars and fifty-two cents	7 52
No. 9, R. 17, W. E. L. S.	Six dollars and seventy-seven cents	6 77
No. 10, R. 17, W. E. L. S	Six dollars and seventy-seven cents	6 77
No. 4, R. 18, W. E. L. S	Ten dollars and fifty-two cents	10 52
No. 5, R. 18, W. E. L. S	Eight dollars and twenty-five cents	8 25
No. 6, R. 18, W. E. L. S	Nine dollars and two cents	9 02
No. 7, R. 18, W. E. L. S	Eight dollars and twenty-eight cents	8 28
No. 8, R. 18, W. E. L. S.	Six dollars and seventy-eight cents	6 78
No. 9, R. 18, W. E. L. S	Four dollars and eighteen cents	4 18
No. 5, R. 19, W. E. L. S.	Six dollars and ten cents	6 10
No. 6, R. 19, W. E. L. S	Seven dollars and fifty-two cents	7 52
No. 7, R. 19, W. E. L. S	Seven dollars and fifty-two cents	7 52
No. 8, R. 19, W. E. L. S	Three dollars and seventy-seven cents	3 77
No. 5, R. 20, W. E. L. S	Seven dollars and twenty-two cents	7 22
Total	Six hundred seventy-eight dollars and eighty-seven cents	\$678 87
·		

Towns.	Tax.	
BelfastBelmont	Eight thousand three hundred seventy-four dollars and twenty cents	\$8,374 20 307 87
Brooks	Eight hundred fourteen dollars and seventy-seven cnts	814 77
Bornham	Six hundred ninety-six dollars and seventy-one cents	696 71
Frankfort	Eight hundred ninety-five dollars and twenty-four cents	895 24
Freedom	Four hundred ninety-seven dollars and forty-seven cents	497 47
Islesborough	Two thousand seven hundred forty-one dollars and forty-	0.711.10
Jackson	nine cents Four hundred thirty-one dollars and twenty-seven cents	2,741 49 431 27
Knox	Five hundred seventy-three dollars and fifteen cents	573 15
Liberty	Six hundred fifteen dollars and ninety cents	615 90
Lincolnville	Nine hundred twenty-six dollars and seventy-two cents	926 72
Молгое	Eight hundred fifty-seven dollars and eighty cents	857 80
Montville	Nine hundred twenty dollars	920 00
Morrill	Three hundred sixty-nine dollars and ninety-one cents	369 91
Northport	Nine hundred ninety-five dollars and ninety-two cents	995 92
Palermo	Six hundred thirty-three dollars and six cents	633 06
Prospect	Five hundred twenty dollars and forty-eight cents	520 48
Searsport	Two thousand ninety-two dollars and fifty-three cents	2,092 53

#### WALDO COUNTY.

.

٠

Searsmont
Stockton Springs
Swanville
Thorndike
Troy
Unity
Waldo
Winterport

Nine hundred ninety dollars and eighty-seven cents	990 87
One thousand four hundred thirty-four dollars and sev- enty-one cents	1,434 71 457 02
Six hundred forty-three dollars and forty-two cents	643 <b>4</b> 2
Eight hundred fifteen dollars and thirty-three cents	815 33
One thousand nine dollars and seventy-six cents	1,009 78
Four hundred thirty-four dollars and fifty cents	434 50
One thousand six hundred ninety-six dollars and ninety- nine cents	1,696 99
Thirty thousand seven hundred forty-seven dollars and nine cents	\$30,747 09

.

#### WASHINGTON COUNTY.

Towns.	Tax.	
Addison	Five hundred eighty-one dollars and thirteen cents	\$581 13
lexander	One hundred seventy-seven dollars and fifty-seven cents	177 57
Baileyville	Seven hundred one dollars and twenty-four cents	701 24
Baring	Three hundred fifteen dollars and thirty-nine cents	315 39
Beddington	Ninety-three dollars and fourteen cents	93 14
Brookton	One hundred ninety-two dollars and thirty-three cents	192 33
Calais	Seven thousand nine hundred eight dollars and forty-nine	7,908 49
enterville	Cents One hundred sixty dollars and eighty cents	160 8
Charlotte	Two hundred forty-two dollars and ninety-nine cents	242 9.
Cherryfleld	One thousand three hundred eighty-six dollars and thirty	1 000 0
Columbia	nine cents Three hundred nineteen dollars and twenty-four cents	1,386 39 319 24
Columbia Falls	Four hundred fifteen dollars and five cents	415 08
Cooper	One hundred sixty-two dollars and five cents	162 0
Crawford	One hundred two dollars and thirty-two cents	102 32
Cutler	Two hundred sixty-six dollars and thirty cents	266 30
Danforth	Seven hundred twenty-five_dollars and sixty-one cents	725 6
Deblois	Sixty-five dollars and thirty-nine cents	65 3
Dennysville	Four hundred forty-nine dollars and forty-six cents	449 4

EastportFour thousand nine hundred eighty-seven dollars and seven cents4,957 07 280 31EdmundsTwo bundred eighty dollars and thirty-one cents37 20Forest CityThirty-seven dollars and twenty cents37 20HarringtonSeven hundred five dollars and twenty-one cents37 20JonesboroughThree hundred five dollars and twenty-one cents32 31LubecOne thousand four hundred seventy-one dollars and nine cents1471 09MachiasTwo thousand fire hundred forty-eight dollars and twenty three cents1,471 09MachiasportOne hundred fifty-one dollars and thirty-five cents2,676 83MarionOne hundred eleven dollars and thirty-five cents2,548 29Fire hundred fifty-one dollars and thirty-five cents110 68MarshfieldOne hundred eleven dollars and six cents111 06MarshfieldOne hundred eleven dollars and fifty-five cents12,548 29MilbridgeOne hundred eleven dollars and thirty-five cents110 68MorthfieldOne hundred eleven dollars and fifty-five cents12,676 83MilbridgeOne hundred eleven dollars and fifty-five cents110 68MarshfieldOne hundred eleven dollars and fifty-five cents111 68MilbridgeOne hundred eleven dollars and fifty-four cents12,676 83PerbokeOne hundred eleven dollars and fifty-four cents112 68MilbridgeOne hundred eleven dollars and fifty-four cents12,676 83PerbokeOne hundred eleven dollars and fifty-four cents12,676 83Perbo	East Machias	One thousand two hundred forty-nine dollars and one	1.249 01
Edmunds       Two bundred eighty dollars and thirty-one cents.       280 31         Forest City       Thirty-seren dollars and twenty cents.       37 30         Harrington       Seven hundred five dollars and twenty cents.       37 30         Jonesborough       Seven hundred five dollars and twenty-one cents       32 31         Jonesport       One thousand four hundred seventy-one dollars and ninety-one cents       32 32         Lubec       Two thousand five hundred seventy-six dollars and eighty       1.471 09         Machias       Two thousand five hundred forty-reight dollars and twenty       2.666 83         Marion       One hundred eighty-four dollars and thirty-five cents.       551 35         Marion       One hundred eighty-four dollars and firty-five cents.       561 35         Marishfiel       One hundred eighty-four dollars and six cents.       111 06         Meddy bemps       Eighty-inie dollars and sixty-eight cents.       89 63         Milbridge       One hundred forty-nine dollars and fifty-four cents.       1.927 83         Pembroke       One hundred forty-nine dollars and fifty-four cents.       1.925 58         Perry       Five hundred forty-seven dollars and fifty-three cents.       549 30         Northfield       Seven hundred seventy-seven dollars and fifty-three cents.       549 35         Penbroke <td< td=""><td>Eastport</td><td></td><td></td></td<>	Eastport		
Harrington       Seven hundred five dollars and fifteen cents	Edmunds	Two hundred eighty dollars and thirty-one cents	
Jonesborough       Three hundred twenty-three dollars and twenty-one cents       323 21         Jonesport       One thousand four hundred seventy-one dollars and nine       1.471 09         Lubec       Two thousand five hundred forty-eight dollars and twenty-five cents       2.676 83         Machiasport       Two thousand five hundred forty-eight dollars and twenty-five cents       2.676 83         Marion       One hundred fifty-one dollars and thirty-five cents       2.676 83         Marion       One hundred fifty-one dollars and thirty-five cents       2.676 83         Marion       One hundred leighty-four dollars and thirty-five cents       2.668 29         Marion       One hundred eighty-four dollars and forty-nine cents       111 06         Marshfield       One hundred twenty-five dollars and forty-nine cents       111 06         Marbide       One hundred twenty-five dollars and forty-four cents       1128 54         Milbridge       One thousand three hundred twenty-seven dollars and fifty-four cents       1129 54         Northfield       One thousand twenty-five dollars and ninety cents       1129 54         Pembroke       One thousand twenty-five dollars and fifty-eight cents       129 54         Perry       Five hundred forty-seven dollars and ninety cents       549 90         Princeton       Seven hundred seventy-seven dollars and ninety-one cents	Forest City	Thirty-seven dollars and twenty cents	37 20
Jonesport       One thousand four hundred seventy-one dollars and ninety contains and eighty       1,471 09         Lubec       Two thousand fire hundred forty-eight dollars and eighty       2,676 83         Machias       Two thousand fire hundred forty-eight dollars and twenty       2,676 83         Machiasport       Two thousand fire hundred forty-eight dollars and twenty       2,645 29         Marion       One hundred eleven dollars and six cents       111 06         Marshfield       One hundred eleven dollars and six cents       111 06         Marshfield       One hundred eleven dollars and six cents       184 49         Meddybemps       Eighty-nine dollars and six treight cents       184 49         Northfield       One thousand three hundred twenty-seven dollars and fifty-four cents       19 63         Northfield       One thousand twenty-five dollars and fifty-four cents       13 95 4         Pembroke       One thousand twenty-five dollars and fifty-three cents       10 25 58         Perry       Five hundred forty-seven dollars and fifty-three cents       14 99         Princeton       Seven hundred forty-seven dollars and fifty-three cents       14 99         Princeton       Seven hundred forty-seven dollars and fifty-three cents       14 99         Steuben       Five hundred forty-seven dollars and fifty-three cents       54 99	Harrington	Seven hundred five dollars and fifteen cents	<b>70</b> 5 15
Lubec1.471 00MachiasTwo thousand six hundred seventy-six dollars and eighty- three cents2,676 83MachiasportTwo thousand five hundred forty-eight dollars and twen- ty-nine cents2,676 83MarionTwo thousand five hundred forty-eight dollars and twen- ty-nine cents2,548 29MarshfieldOne hundred eleven dollars and thirty-five cents111 06MarshfieldOne hundred eleven dollars and six cents111 06MarshfieldOne hundred eleven dollars and forty-nine cents184 49MeddybempsEighty-nine dollars and fity-four cents89 63MilbridgeOne thousand three hundred twenty-seven dollars and eighty-eight cents1,327 83NorthfieldOne thousand twenty-five dollars and fifty-four cents1,025 58PerryFive hundred forty-seven dollars and ninety cents549 90PrincetonSeven hundred forty-seven dollars and ninety cents549 90PrincetonSeven hundred forty-seven dollars and fifty-three cents777 53RobbinstonFour hundred forty-seven dollars and ninety cents549 90SteubenFour hundred forty-seven dollars and fifty-three cents777 53SteubenFour hundred forty-seven dollars and fifty-four cents542 44	Jonesborough	Three hundred twenty-three dollars and twenty-one cents	<b>32</b> 3 <b>2</b> 1
LubecTwo thousand six hundred seventy-six dollars and eighty- three cents2,676 83MachiasTwo thousand five hundred forty-eight dollars and twen- ty-nine cents2,548 29MachiasportFive hundred fifty-one dollars and thirty-five cents2,548 29MarionOne hundred eleven dollars and six cents111 06MarshfieldOne hundred eleven dollars and sixty-eight cents184 49Meddy bempsEighty-nine dollars and sixty-eight cents59 63MilbridgeOne thousand three hundred twenty-seven dollars and eighty-eight cents1,327 83One thousand three hundred twenty-five dollars and fifty-four cents1,327 83One thousand twenty-five dollars and fifty-four cents1,025 58PerryFive hundred forty-nine dollars and fifty-eight cents1,025 58PerryFive hundred forty-seven dollars and ninety cents549 90PrincetonSeven hundred seventy-seven dollars and ninety cents549 90SteubenFour hundred forty-seven dollars and ninety-one cents447 91Ninety-three dollars and twenty cents93 20SteubenFive hundred forty-two dollars and forty-four cents542 44	Jonesport		1 477 00
Machias       Two thousand five hundred forty-eight dollars and twen- ty-nine cents       2.548 29         Machiasport       Five hundred fifty-one dollars and thirty-five cents       551 35         Marion       One hundred eleven dollars and six cents       111 06         Marshfield       One hundred eleven dollars and six cents       184 49         Meddy bemps       Eighty-nine dollars and sixty-eight cents       39 63         Milbridge       One thousand three hundred twenty-seven dollars and eighty-eight cents       1327 83         Northfield       One hundred forty-nine dollars and fifty-four cents       139 54         Pembroke       One thousand twenty-five dollars and fifty-four cents       149 54         Perry       Five hundred forty-nine dollars and fifty-four cents       149 54         Perry       One thousand twenty-five dollars and fifty-four cents       129 54         Perry       Seven hundred forty-nine dollars and ninety cents       549 90         Princeton       Seven hundred forty-seven dollars and ninety cents       549 90         Seven hundred forty-seven dollars and ninety cents       549 90         Seven hundred forty-seven dollars and ninety-one cents       747 53         Robbinston       Four hundred forty-seven dollars and ninety-one cents       447 91         Ninety-three dollars and twenty cents       93 20	Lubec	Two thousand six hundred seventy-six dollars and eighty-	_,
Machiasport       Five hundred fifty-one dollars and thirty-five cents	Machias	Two thousand five hundred forty-eight dollars and twen-	· · ·
MarshfieldOne hundred eighty-four dollars and forty-nine cents184 49MeddybempsEighty-nine dollars and sixty-eight cents89 63MilbridgeOne thousand three hundred twenty-seven dollars and eighty-eight cents1,327 83NorthfieldOne thousand twenty-nine dollars and fifty-four cents1,327 83PembrokeOne thousand twenty-nine dollars and fifty-four cents1,025 58PerryFive hundred forty-nine dollars and ninety cents549 90PrincetonSeven hundred forty-seven dollars and ninety cents549 90RobbinstonFour hundred forty-seven dollars and ninety-one cents447 91Nonethundred forty-twe dollars and twenty cents93 20SteubenFive hundred forty-two dollars and forty-four cents542 44	Machiasport	ty-nine cents Five hundred fifty-one dollars and thirty-five cents	
Meddybemps       Eighty-nine dollars and sixty-eight cents	Marion	One hundred eleven dollars and six cents	111 06
Milbridge       One thousand three hundred twenty-seven dollars and fifty-four cents       1,327 83         Northfield       One hundred twenty-nine dollars and fifty-four cents       129 54         Pembroke       One thousand twenty-five dollars and fifty-eight cents       1,025 58         Perry       Five hundred forty-nine dollars and ninety cents	Marshfield	One hundred eighty-four dollars and forty-nine cents	184 49
Northfield       isghty-eight cents       1,327 83         One hundred twenty-nine dollars and fifty-four cents       129 54         Pembroke       One hundred twenty-five dollars and fifty-eight cents       1,025 58         Perry       Five hundred forty-nine dollars and ninety cents	Meddy bemps	Eighty-nine dollars and sixty-eight cents	89 63
Northfield       One hundred twenty-nine dollars and fifty-four cents	Milbridge	One thousand three hundred twenty-seven dollars and	1 000 00
Perry       Five hundred forty-nine dollars and ninety cents       549 90         Princeton       Seven hundred seventy-seven dollars and fifty-three cents       777 53         Robbinston       Four hundred forty-seven dollars and ninety-one cents       447 91         Roque Bluffs       Ninety-three dollars and twenty cents       93 20         Steuben       Five hundred forty-two dollars and forty-four cents       542 44	Northfield	One hundred twenty-nine dollars and fifty-four cents	
Princeton       Seven hundred seventy-seven dollars and fifty-three cents       777 53         Robbinston       Four hundred forty-seven dollars and ninety-one cents       447 91         Ninety-three dollars and twenty cents	Pembroke	One thousand twenty-five dollars and fifty-eight cents	1,025 58
Robbinston       Four hundred forty-seven dollars and ninety-one cents       447 91         Roque Bluffs       Ninety-three dollars and twenty cents	Perry	Five hundred forty-nine dollars and ninety cents	<b>549</b> 90
Roque Bluffs       Ninety-three dollars and twenty cents	Princeton	Seven hundred seventy-seven dollars and fifty-three cents	<b>77</b> 7 53
Steuben Five hundred forty-two dollars and forty-four cents 542 44	Robbinston	Four hundred forty-seven dollars and ninety-one cents	447 91
	Roque Bluffs	Ninety-three dollars and twenty cents	93 20
Talmadge	Steuben	Five hundred forty-two dollars and forty-four cents	542 44
One hundred seventy-seven donars and forty-one cents-	Talmadge	One hundred seventy-seven dollars and forty-one cents	177 41

#### WASHINGTON COUNTY-Concluded.

Towns.	Tax.	
Topsfield	Two hundred eighty-eight dollars and thirty cents	288 30
Trescott	One hundred seventy-nine dollars and thirty-one cents	179 31
Vanceboro	Four hundred eighty-four dollars and sixty-five cents	<b>48</b> 4 65
Waite	Seventy-four dollars and sixty-two cents	<b>74</b> 62
Wesley	One hundred thirty-nine dollars and forty-six cents	139 46
Whiting	Three hundred three dollars and forty-six cents	303 46
Whitneyville	One hundred sixty-six dollars and four cents	<b>1</b> 66 <b>0</b> 4
Total	Thirty-six thousand one hundred eighty-six dollars and eighty-six cents	<b>\$36,</b> 186 <b>8</b> 6

WASHINGTON COUNTY WILD LANDS.		
Townships.	Tax.	
T. NO. 13, EAST DIVISION, part of, being the entire township with the exception of lots 120 and 122, according to a survey and plan of said township made by James Peters, in 1799, and recorded in the Washington County Registry of Deeds. Said township, with the exceptions noted, is reputed to be owned by J. T. Giles and contains, exclusive of Public Lot, twenty- one thousand seven hundred sixty acres, more or less	One hundred fourteen dollars and twenty-four cents	\$114 24
C. NO. 15, EAST DIVISION, part of, being lot 120, according to a survey and plan of said township made by H. R. Taylor. Said lot is reputed to be owned by the Fred Ellsmore estate and contains one hundred sixty acres, more or less	Eighty-four cents	84
C. NO. 18, EAST DIVISION, part of, being lot 122, according to a survey and plan of said township made by H. R. Taylor. Said lot is reputed to be owned by F. O. Ellsmore and contains one hundred sixty acres, more or less	Eighty-four cents	84
NO. 19, EAST DIVISION, in common and undivided, according to a survey and plan of said township made and returned to the Land Office of the Commonwealth of Massachusetts by Rufus Putnam, in 1786. Said township is reputed to be owned by George E. Burrall, et als, and contains, exclusive of Public Lot, twenty-two thousand eighty acres, more or less	One hundred forty-nine dollars and four cents	149 04
C. NO. 26, EAST DIVISION, in common and undivided, according to a survey and plan of said township made by H. K. Taylor. Said township is reputed to be owned by E. J. Murch, et als, and contains, exclusive of Public Lot, twenty-one thousand seven hundred sixty acres, more or less	One hundred ninety-five dollars and eighty-four cents	195 <b>8</b> 4

STATE TAX.

1385 Снар. 446

#### WASHINGTON COUNTY WILD LANDS-Continued.

Townships.	Tax.	
T. NO. 27, EAST DIVISION, part of, in common and undivided, being lots 1, 2, 3, 4, 5, 6, 7, 8, 9, 10, 11, 12, 13, 14, 15, 16, 17, 18, 19, 20, 21, 22, 23, 24, 25, 26, 27, 28, 29, 30, 31, 32, 33, 34, 35, 36, 42, 43, 44 and 45, in the south part of said township, according to a sur- vey and plan of said township made by John Gardner and Addison Dodge, in 1835. Said lots are reputed to be owned by Mrs. E. B. Talbot, et al, and contain six thousand four hun- dred acres, more or less	Sixty-seven dollars and twenty cents	<b>67 2</b> 0
T. NO. 27, EAST DIVISION, part of, being lots 37, 38, 39, 40, 41, 46, 47, 48, 49, 50, 51, 52, 53, 54, 55, 56, 57, 58, 61, 62, 63, 64, 65, 66, 67, 68, 69, 70, 71, 72, 73, 74, 75, 76, 77, 78, 79, 80, 81, 82, 83, 89, 90, and all the land lying between the north line of lots 89 and 90 and the shore of Big Lake; also lot 1 in the tier of lots lying west of Big Lake, in the northwest part of said township, according to a survey and plan of said township made by John Gardner and Addison Dodge, in 1835. Said lots are reputed to be owned by H. F. Eaton & Sons and contain eight thousand four hundred forty acres, more or less	Eighty-eight dollars and sixty-two cents	88 62
T. NO. 27, EAST DIVISION, part of, being lots 2, 3, 4, 5 and 6, in the north part of said township and lying west of Big Lake, according to a survey and plan of said township made by John Gardner and Addison Dodge, in 1835. Said lots are reputed to be owned by Edward L. Pickard and contain three thousand eight hundred acres, more or less	Thirty-nine dollars and ninety cents	<b>3</b> 9 90
T. NO. 18, MIDDLE DIVISION, according to a survey and plan of said township made and returned to the Land Office of the Commonwealth of Massachusetts by Rufus Putnam, in 1786. Said township is reputed to be owned by Joseph A. Coffin and contains, exclusive of Public Lot, twenty-two thousand eighty acres, more or less	Ninety-nine dollars and thirty-six cents	

. .

T. NO. 19, MIDDLE DIVISION, part of, being a strip of land in the southeast quarter of said township, bounded and described as follows: On the east by the west line of the town of Center- ville; on the north, west and south by land said to be owned by E. P. Grimes. Said strip is reputed to be owned by W. P. Magee and contains two hundred thirty-three acres, more or less	One dollar and fifty-seven cents	1 67
T. NO. 19, MIDDLE DIVISION, part of, being a tract of land in the southeast quarter of said township, bounded and described as follows: On the north by land said to be owned by A, & R. Loggie: on the east by the west line of the towns of Northfield and Centerville and by land said to be owned by W. P. Magee: on the south by the north line of Columbia Falls; on the west by land said to be owned by E. W. Bailey; by land said to be owned by Frank L. Robinson; and by land said to be owned by Bailey & Curtis. Said tract is reputed to be owned by E. P. Grimes and contains nine hundred twenty-seven acres, more or less	Six dollars and twenty-six cents	<b>6</b> 26
T. NO. 19, MIDDLE DIVISION, part of, being a tract of land in the southeast quarter of said township, bounded and described as follows: On the north, east and south by land said to be owned by E. P. Grimes; on the west by land said to be owned by Frank L. Robinson. Said tract is reputed to be owned by Bailey & Curtis and contains one hundred ninety acres, more or less	One dollar and twenty-eight cents	1 23

STATE TAX.

11

٢

1387 Снар. 446

### STATE TAX.

#### WASHINGTON COUNTY WILD LANDS-Continued.

 Townships.
 Tax.

 7. NO. 19, MIDDLE DIVISION, part of, being a tract of land in the southeast part of said township, bounded and described as follows: Beginning on the north line of Columbia Falls on, the cast line of land said to be owned by A. L. Stewart & Son; thence north along said Stewart's line to the south line of land said to be owned by A. L. Stewart & Son; thence east along shid contribution to the east line of said Crandon; thence east along shid conth line to the west line, south line of crandon to the east line of said Crandon; thence east along shid point be worked by A. K. Stewart & Son; the west there east along shid couth line to the west line, so the north line of land said to be owned by A. K. Stewart & Son; the west shine of said E. P. Grimes, Balley, & Curtis and B. P. Grimes, to the north line of said balley and along the north line of land said to be owned by F. W. Balley; thence west along the solutian falls; thence west along said contains, exclusive of Public Lot, two thousand seven hundred thirty-two acres, more of less.
 Sixteen dollars and seventy-six cents.
 16 76

 T. NO. 19, MIDDLE DIVISION, part of, being a lot in the southest of the cast did to be owned by Fank L. Roblinson; on the cast by land said to be owned by Fank L. Roblinson; on the south by the north line of the town of Columbia falls; thence week by Fank L. Roblinson; on the south by the north line of the town of Columbia falls to be owned by F. P. Grimes; on the south by the north line of the town of Columbia falls; thence week by A. W. Tablet and contains one hundred to be owned by F. W. Balley and contains one hundred to be owned by F. W. Balley and contains one hundred to be owned by F. W. Balley and contains one hundred to be owned by F. W. Balley and contains one hundred to be owned by F. W. Balley and contains one hundred to be owned by F. W. Balley and contains one hundred s

- T. NO. 19, MIDDLE DIVISION, part of, being a lot near the center of said townsnip, bounded and described as follows: On nen north by land said to be owned by A. L. Stewart & Son and by land said to be owned by A. & R. Loggie: on the east by land said to be owned by A. & R. Loggie and by land said to be owned by Frank L. Robinson; on the south by land said to be owned by Frank L. Robinson and by land said to be owned by A. L. Stewart & Son; on the west by land said to be owned by A. L. Stewart & Son. Said lot is reputed to be owned by John H. Crandon and contains one hundred sixty acres, more or less ------
- T. NO. 19, MIDDLE DIVISION, part of, being a tract of land in the west part of said township, bounded and described as foilows: Beginning at the southeast corner of township No. 18, M. D.; thence north along the east line of said T. No. 18, M. D., to the south line of land said to be owned by John Magee, et als; thence east along said south line, one mile, more or less; thence north along the east line of said Magee one mile, more or less; thence west along the north line of said Magee one mile, more or less, to the east line of T. No. 18, M. D.; thence north along said east line of T. No. 18, M. D.; thence north along said east line of T. No. 18, M. D.; thence north along said east line of Ta No. 19, M. D.; thence north along said east line of Ta No. 19, M. D.; thence northeasterly to the north line of said to be conter line of said south line of Tabbutt one mile, more or less; thence northeasterly to the north line of said T. No. 19, M. D.; thence east along said north line of the township to the center line of the township; thence south along the center line of said township; to the north line of the Public Lot; thence south along the west line of said Public Lot; thence south along the west line of said Public Lot; thence south along the west line of said rownship; thence south along said center line to the north line of aland said to be owned by John Crandon; thence by way of the north, west and south lines of said Crandon land to the west line of land said to be owned by John Crandon; thence hy way of the north, west and south lines of columbia Falls and Columbia, to the point begun at. Said described tract is reputed to be owned by A. L. Stewart & Son and contains four thousand six hundred sixty-seven acres, more or less

 One dollar and eight cents
 1 08

 Twenty-one dollars
 21 00

TAX.

STATE

1389 Снар. 446

#### WASHINGTON COUNTY WILD LANDS-Continued.

Townships.	Tax.	
F. NO. 19, MIDDLE DIVISION, part of, being a section of land about one mile square in the southwest quarter of said town ship, bounded and described as follows: On the north, east and south by land said to be owned by A. L. Stewart & Son; on the west by the east line of T. No. 18, Middle Division. Said described land is reputed to be owned by John Magee and con tains six hundred forty acres, more or less	Two dollars and eighty-eight cents	2 88
T. NO. 19, MIDDLE DIVISION, part of, being a tract of land in the northwest quarter of said township, bounded and described as follows: On the north by the south line of T. No. 25, Middle Division; on the east and south by land said to be owned by A. L. Stewart & Son; on the west by the east line of T. No. 18 Middle Division. Said land is reputed to be owned by Frank P. Tabbutt and contains sixteen hundred acres, more or less	Seven dollars and twenty cents	7 20
T. NO. 19. MIDDLE DIVISION, part of, being a tract of land in the northeast part of said township, bounded and described as follows: Beginning at the southeast corner of T. No. 25, M. D.: thence south along the west line of the town of Northfield to the north line of land said to be owned by E. P. Grimes; thence west along the north line of land said to be owned by said Grimes, and along the north line of land said to be owned by Frank L. Robinson to the east line of land said to be owned by John H. Crandon; thence north along the east line of said Crandon to the north line of said Crandon; thence west along the north line of said Crandon to the center line of said town- ship; thence north along the south, east and north half of said township; thence by way of the south, east and north line of the Public Lot to the center line of said township; thence north along the center line of said township to the south line of by A. & R. Loggie and contains six thousand seven hundred sixty acres, more or less.	Thirty dollars and forty-two cents	30 <b>4</b> 2

K. NO. 24, MIDDLE DIVISION, with the exception of section 26, the northwest quarters of sections 23 and 29 and the northeast and southwest quarters of section 9, according to a survey and plan of said township made by H. K. Taylor. Said township, with the exceptions noted, is reputed to be owned by A. & R. Loggie and contains, exclusive of Public Lot, twenty thousand eight hundred acres, more or less	One hundred twenty-four dollars and eighty cents	124 80
C. NO. 24, MIDDLE DIVISION, part of, being section 26 in said township, the northwest quarters of sections 23 and 29 and the northeast quarter of section 9 in said township, according to a survey and plan of said township made by H. R. Taylor. Zaid described lots are reputed to be owned by E. I. White and contain one thousand one hundred twenty acres, more or less	Six dollars and seventy-two cents	6 <b>7</b> 2
F. NO. 24, MIDDLE DIVISION, part of, being the southwest quar- ter of section 9 in said township, according to a survey and plan of said township made by H. R. Taylor. Said lot is re- puted to be owned by the W. F. Jackson estate and contains one hundred sixty acres, more or less	Ninety-six cents	96
F. NO. 25, MIDDLE DIVISION, in common and undivided, according to a survey and plan of said township made by H. R. Taylor. Said township is reputed to be owned by Charles E. Oak, et als, and contains, exclusive of Public Lot, twenty thousand eight hundred acres, more or less	One hundred forty dollars and forty cents	140 40
F. NO. 29, MIDDLE DIVISION, (Devereaux), in common and un- divided, according to a survey and plan of said township made and returned to the Land Office of the Commonwealth of Mas- sachusetts by Rufus Putnam, in 1786. Said township is reputed to be owned by G. R. Campbell & Co., et als, and contains, exclusive of Public Lot, twenty-two thousand eighty acres, more or less	One hundred eighty-two dollars and sixteen cents	182 16
F. NO. 30, MIDDLE DIVISION, part of, being sections 1, 2, 3, 4, 7, 8, 9, 10, 11, 12, 13, 14, south half of 15, south half of 16, 17, 18, 20, 21, north half of 22, 23, 24, 27, 23, 29, 30, 33, 34, 35 and 36, accord- ing to a survey and plan of said township made by H. K. Tay- lor. Said sections are reputed to be owned by the Machias Lumber Co., and contain seventeen thousand six hundred acres, more or less	One hundred forty-five dollars and twenty cents	145 20

1392 Снар. 446

#### WASHINGTON COUNTY WILD LANDS-Continued.

Townships.	Tax.	
T. NO. 30, MIDDLE DIVISION, part of, being sections 5 and 6 in said township, according to a survey and plan of said town- ship made by H. R. Taylor. Said sections are reputed to be owned by W. C. Holway and contain one thousand two hun- dred eighty acres, more or less	Eight dollars and sixty-four cents	8 6 <del>1</del>
T. NO. 30, MIDDLE DIVISION, part of, in common and undivided, being sections 19 and 26, in said township, according to a sur- vey and plan of said township made by H. R. Taylor. Said sections are reputed to be owned by S. M. Holway, et al, and contain one thousand two hundred eighty acres, more or less	Ten dollars and fifty-six cents	10 56
T. NO. 30, MIDDLE DIVISION, part of, being sections 25, 31 and 32, according to a survey and plan of said township made by H. R. Taylor. Said sections are reputed to be owned by the lgnatius Sargent heirs and contain one thousand nine hundred twenty acres, more or less	Fifteen dollars and eighty-four cents	15 84
T. NO. 31, MIDDLE DIVISION, part of, being the west half and the northeast quarter of said township, with the exception of the Day Block, so called, and the Bacon Block, so called, accord- ing to a survey and plan of said township made by H. R. Tay- lor. Said described land is reputed to be owned by the Machias Lumber Co., and contains, exclusive of Public Lot, sixteen thousand one hundred seventy-five acres, more or less	One hundred sixty-nine dollars and eighty-four cents	169 84
T. NO. 31, MIDDLE DIVISION, part of, being the Day Block, so called, the same being a ticket lot in the Slocum Block, so called, bounded and described as follows: On the north, east and west sides by land said to be owned by the Machias Lum- ber Co.; on the south by the north line of the Read Block, so called, according to a survey and plan of said township made by H. R. Taylor. Said lot is reputed to be owned by Mrs. Elias Day and contains one hundred sixty acres, more or less	One dollar and sixty-eight cents	1 63

STATE TAX.

<ul> <li>T. NO. 31, MIDDLE DIVISION, part of, being the Bacon lot, so called, lying on both sides of Black's road, in the southwest quarter of said township, and bounded and described as follows: On the north, east and south by land said to be owned by the Machias Lumber Co.; on the west by the east line of T. No. 30, Middle Division, according to a survey and plan of said township made by H. R. Taylor. Said lot is reputed to be owned by W. C. Holway, et als, and contains three hundred five acres, more or less.</li> </ul>	Three dollars and twenty cents	3 20
<ul> <li>T. NO. 31, MIDDLE DIVISION, part of, being the southeast quarter of said township, with the exception of the Lyman Block, so called, according to a survey and plan of said township made by H. R. Taylor. Said described land is reputed to be owned, in common and undivided, by E. B. &amp; D. A. Curtis and contains five thousand one hundred twenty acres, more or less</li> </ul>	Thirty-eight dollars and forty cents	38 40 <sup>-</sup>
T. NO. 31. MIDDLE DIVISION, part of, being the Lyman Block, so called, according to a survey and plan of said township made by H. R. Taylor. Said described block is reputed to be owned by Bailey & Curtis, in common and undivided, and contains three hundred twenty acres, more or less	Two dollars and forty cents	2 40
T. NO. 36, MIDDLE DIVISION, in common and undivided, according to a survey and plan of said township made and returned to the Land Office of the Commonwealth of Massachusetts by Rufus Putnam, in 1786. Said township is reputed to be owned by the Machias Lumber Co., et al, and contains, exclusive of Public Lot, twenty-two thousand eighty acres, more or less	Two hundred ninety-eight dollars and eight cents	293 08
T. NO. 37, MIDDLE DIVISION, in common and undivided, accord- ing to a survey and plan of said township made and returned to the Land Office of the Commonwealth of Massachusetts in 1786. Said township is reputed to be owned by the Machias Lumber Co., and contains, exclusive of Public Lot, twenty-two thousand eighty acres, more or less	Two hundred thirty-one dollars and eighty-four cents	231 84

# STATE TAX.

1393 Снар. 446

٠

н

#### WASHINGTON COUNTY WILD LANDS-Continued.

Townships.	Tax.	
F. NO. 42, MIDDLE DIVISION, according to a survey and plan of said township made and returned to the Land Office of the Commonwealth of Massachusetts, in 1786. Said township is reputed to be owned by Cornelius Sullivan, et als, and con- tains, exclusive of Public Lot, twenty-two thousand eighty acres, more or less	Three hundred thirty-one dollars and twenty cents	331 20
C. NO. 43, MIDDLE DIVISION, part of, being the east half of said township, according to a survey and plan of said township made by H. R. Taylor. Said east half is reputed to be owned by H. F. Eaton & Sons and contains, exclusive of Public Lot, ten thousand eight hundred eighty acres, more or less	One hundred thirty dollars and fifty-six cents	130 56
C. NO. 43, MIDDLE DIVISION, part of, being the west half of said township, according to a survey and plan of said township made by H. R. Taylor. Said west half is reputed to be owned by the Machias Lumber Co., and contains, exclusive of Public Lot, eleven thousand two hundred acres, more or less	One hundred seventeen dollars and sixty cents	117 60
C. NO. 5, NORTH DIVISION, part of, being sections 13, 14, 15, 16, 17, 18, 19, 20, 21, 22, 23, 24, 25, 26, south half of 27, south half of 28, 29 and 30 in the north half of said township, according to a survey and plan of said township made by H. F. Eaton & Sons and contain seven thousand acres, more or less.	Sixty-eight dollars and twenty-five cents	68 25
2. NO. 5, NORTH DIVISION, part of, being sections 1, 2, 3, north half of section 4, 5, 6, 7, 8, 9, 10, 11, 12, 13, 14, 15, 16, 17 and 18, in the south halfof said township, according to a survey and plan of said township made by H. R. Taylor. Said sections are reputed to be owned by the St. Croix Paper Co., and contain eleven thousand twenty acres, more or less	One hundred seven dollars and forty-five cents	107 45

.

T. NO. 6, NORTH DIVISION, part of, being the entire township with the exception of lots 43, 44, 47, 57, 58, 59, 60, 65, 65, 67 and 63, according to a survey and plan of said township made by H. R. Taylor. Said township, with the exceptions noted, is reputed to be owned by H. F. Eaton & Sons and contains, ex- clusive of Public Lot, sixteen thousand four hundred twenty- nine acres, more or less.	One hundred seventy-two dollars and fifty-one cents	172 51
T. NO. 6, NORTH DIVISION, part of, being lots 43, 44, 47, 57, 58, 59, 60, 64, 65, 66, 67 and 68, according to a survey and plan of said township made by H. R. Taylor. Said lots are reputed to be owned by James Murchie Sons Co., and contain three thou- sand eight hundred forty acres, more or less	Forty dollars and thirty-two cents	40 32
STRIP NORTH OF T. NO. 6, NORTH DIVISION, part of, in common and undivided, being that part of said strip lying northerly and easterly of Grand Lake, according to a survey and plan of said strip made by H. B. Taylor. Said described land is reputed to be owned by J. P. & Charles P. Webber and contains two thousand five hundred forty acres, more or less	Twenty-six dollars and sixty-seven cents	26 67
STRIP NORTH OF T. NO. 6, NORTH DIVISION, part of, being that part of said strip lying west of Grand Lake, according to a survey and plan of said township made by H. R. Taylor. Said described land is reputed to be owned by James Murchie Sons Co., and contains two thousand five hundred acres, more or less	Twenty-six dollars and twenty-five cents	26 25
STRIP NORTH OF T. NO. 5, NORTH DIVISION, part of, being sections 5, 6, 11, 12 and the east half of sections 4 and 10 in said strip, according to a survey and plan of said strip made by H. R. Taylor. Said sections are reputed to be owned by James Murchie & Sons Co., and contain one thousand eight hundred nine acres, more or less	Seventeen dollars and sixty-four cents	17 64

-

CHAP. 1396 446

TAX.

#### Townships. Tax. STRIP NORTH OF T. NO. 5, NORTH DIVISION, part of, being sections 1, 2, 3, 7, 8, 9, and the west half of sections 4 and 10, according to a survey and plan of said township made by H. R. Taylor. Said sections are reputed to be owned by H. F. Eaton & Sons and contain two thousand six hundred twenty-six acres, more or less Twenty-five dollars and sixty-one cents\_\_\_\_\_ 25 61 T. NO. 1, R. 1, TITCOMB'S SURVEY. (Fowler), part of, being sections 2, 3, 4, 5, 6, 7, and that part of section 1 not included in the Public Lot, in the seventh range of lots in said township; sections 2, 3, 5, 6 and 7 in the sixth range of lots in said township; also section 4 in said sixth range of lots in said town ship, excepting therefrom 178 acres in the southwest part of said section, said to be owned by Benj. Young estate and W. said section, said to be owned by Benj. Young estate and W. H. McAllister: sections 1, 2, 5 and 6 in the fifth range of lots in said township; sections 1, 2, 3, 4 and 5 in the fourth range of lots in said township; sections 1, 2, 3 and 4 in the third range of lots in said township, according to a survey and plan of said township made by R. V. Hayden, in 1835, and recorded in the Washington County Registry of Deeds. Said lots are reputed to be owned by the St. Croix Paper Co., and contain thirteen thousand eight hundred twenty-six acres, more or less Eighty-two dollars and ninety-six cents\_\_\_\_\_ 82 96 T. NO. 1, R. 1, TITCOMB'S SURVEY, (Fowler), part of, in common and undivided, being sections 1 and 2 in the first range of lots in said township; lots 1, 2 and 3 in the second range of lots in said township; section 3 in the fifth range of lots in said township; section 3 in the fifth range of lots in said township; part of section 4 in the sixth range of lots in said township, being 173 acres in the southwest part of said section, according to a survey and plan of said township made by R. V. Hayden, in 1335, and recorded in the Washington County Registry of Deeds. Said lots are reputed to be owned by the Benjamin Young estate, et al, and contain two thousand three hundred six acres, more or less \_\_\_\_\_ Thirteen dollars and eighty-four cents\_\_\_\_\_ 13 34

#### WASHINGTON COUNTY WILD LANDS-Continued.

STATE

T. NO. 1, R. 1, TITCOMB'S SURVEY, (Fowler), part of, being sec- tion 4 in the fifth range of lots in said township, according to a survey and plan of said township made by R. V. Hayden, in 1835, and recorded in the Washington County Registry of Deeds. Said section contains six hundred forty acres, more or less	Three dollars and eighty-four cents	3 84
GRAND LAKE STREAM PLANTATION, (formerly T. No. 3, R. 1, Titcomb's Survey). Said plantation contains twenty-nine thou- sand seven hundred seventy acres, more or less	Three hundred twelve dollars and fifty-nine cents	312 59
T. NO. 1, R. 2, TITCOMB'S SURVEY, (Dyer), in common and un- divided, according to a survey and plan of said township made by R. V. Hayden and recorded in the Washington County Registry of Deeds. Said township is reputed to be owned by the James Murchie Sons' Co., et als, and contains, exclusive of Public Lot, twenty-two thousand forty acres, more or less	One hundred thirty-two dollars and twenty-four cents	132 24
LAMBERT LAKE PLANTATION, (formerly T. No. 1, R. 3, Tit- comb's Survey). Said plantation contains twenty-three thou- sand two hundred twenty-two acres, more or less	Two hundred forty-three dollars and eighty-three cents	243 83
T. NO. 6, R. 1, N. B. P. P., according to a survey and plan of said township made by R. V. Hayden in 1330 and recorded in the Washington County Registry of Deeds. Said township is re- puted to be owned by H. F. Eaton & Sons and contains, ex- clusive of Public Lot, twenty-two thousand sixty acres, more or less	Two hundred sixty-four dollars and seventy-two cents	264 72
T. NO. 7, R. 2, N. B. P. P., (Kossuth), according to a survey and plan of said township made and returned to the Land Office of the State of Maine by Hiram Rockwood, in 1830. Said town- ship contains, exclusive of Public Lot, twenty-eight thousand seven hundred sixty acres, more or less	Two hundred fifty-eight dollars and eighty-four cents	258 84
T. NO. 8. R. 3, N. B. P. P., in common and undivided, according to a survey and plan of said township made by Silas Holman, et al. in 1822. Said township is reputed to be owned by the Thomas W. Baldwin estate, et als, and contains, exclusive of Public Lot, twenty-one thousand four hundred four acres, more or less	Two hundred forty dollars and eighty cents	240 80

STATE TAX.

4

1397 Снар. 446

•


# WASHINGTON COUNTY WILD LANDS-Continued.

-

•

Townships.	lax.	
T. NO. 10, R. 3, N. B. P. P., (Forest), part of, being a tract of land lying in the southerly and easterly part of said township, bounded and described as follows: Beginning at a point on the north line of T. No. 9, R. 2, N. B. P., about 175 rods east of the northwest corner of said T. No. 9, R. 2; thence running northerly 320 rods, more or less; thence easterly 1,265 rods, more or less; thence northwesterly 644 rods; thence northerly 364 rods to the south line of the town of Danforth; thence easterly along the south line of the towns of Danforth and Forest City to the west line of T. No. 11, R. 3, N. B. P. P.; thence by the west line of T. No. 11, R. 3, N. B. P. P.; to the southwest corner of T. No. 11, R. 3, N. B. P. P.; thence of T. No. 9, R. 2, N. B. P. P.; thence along the northwesterly line of the town of beginning. Said described tract is reputed to be owned by H. F. Eaton & Sons and contains, exclusive of Public Lots, eleven thousand six hundred nine acres, more or less.	Seventy-eight dollars and thirty-six cents	78 36
F. NO. 10. R. 3. N. B. P. P., part of, being a tract of land lying northeasterly of the Maine Central Railroad, bounded and de- scribed as follows: Beginning at the northeast corner of the town of Brookton; thence south along the east line of Brook- ton to the Maine Central Railroad; thence southeasterly along the line of the said railroad about six miles to the west line of land sai dto be owned by H. F. Eaton & Sons, near Tomah Station, on said railroad; thence north 300 rols, more or less; thence northwesterly 644 rods; thence west along the south line of said town of Danforth; thence west along the south line of said town of Danforth; thence west along the south the Forest City road. Said described land is reputed to be owned by C. H. Eaton and contains, exclusive of the Public Lots, six thousand seven hundred forty acres, more or less	Forty-five dollars and fifty cents	45 50

- T. NO. 10, Ř. 3, N. B. P. P., part of, being a tract of land lying southwesterly of the Maine Central railroad, bounded and described as follows: Beginning at the northwest corner of T. No. 9, R. 2, N. B. P. P., thence east along the north line of said town 175 rods, more or less; thence north 320 rods; thence easterly 1.265 rods, more or less; thence north 10 rods, more or less, to the line of the Maine Central railroad; thence north westerly along the line of said railroad about six miles to the east line of the town of Brookton; thence south along the east line of said Brookton, to the point begun at. Said described land is reputed to be owned by L. O. Dudley and contains, exclusive of the Public Lot, six thousand five hundred thirtyseven acres, more or less.
- T. NO. 10. R. 3. N. B. P. P., part of, being a farm lying on the southeasterly side of the Forest City road, in said township, and southwest of and near the east branch of Tomah stream. Said farm is reputed to be owned by E. S. Henderson and contains fifty acres, more or less.....
- T. NO. 11, R. 3, N. B. P. P., part of, bounded and described as follows: Beginning at the northwest corner of T. No. 1, R. 3, T. S.; thence north along the east line of T. No. 10, R. 3, N. B. P. P., to the boundary line between the State of Maine and the Province of New Brunswick: thence southeasterly along the said boundary line to the northwest line of the town of Vanceboro: thence southwesterly along the northwest line of said vanceboro to the north line of T. 1, R. 3, T. S.; thence westerly along said north line of T. No. 1, R. 3, T. S.; thence westerly along said north line of T. No. 1, R. 3, T. S.; thence for begun at, excepting four lots of land in the southeast part of said township said to be owned by the St. Croix Paper Co. (two tracts); Andrew Grass and Charles F. Keefe. Said described land is reputed to be owned by Irwing K. Todd and contains, exclusive of Public Lot, seven thousand four hundred fifty acres, more or less.
- T. NO. 11, R. 3, N. B. P. P., part of, being a lot of land in the south part of said township, bounded and described as follows: On the south by the north line of T. No. 1, R. 3, T. S.; on the west and north by land of Irving R. Todd; on the east by Lambert Lake. Said lot is reputed to be owned by the St. Croix Paper Co., and contains two hundred acres, more or less\_\_\_\_\_\_



11

STATE TAX.

### WASHINGTON COUNTY WILD LANDS-Continued.

Townships.	Tax.	
T. NO. 11, R. 3, N. B. P. P., part of, being a lot of land in the southeast part of said township, bounded and described as fol- lows: On the north, east and south by land said to be owned by Irving R. Todd; on the west by the shore of Lambert Lake. Said lot is reputed to be owned by Andrew Grass and contains one hundred acres, more or less	Sixty-eight cents	65
T. NO. 11, R. 3, N. B. P. P., part of, being a lot of land in the southeast part of said township, lying northeast and adjacent to a lot said to be owned by Andrew Grass, bounded and de- scribed as follows: On the north, east, south and west by land said to be owned by Irving R. Todd. Said lot is reputed to be owned by the St. Croix Paper Co., and contains one hundred acres, more or less	Sixty-eight cents	68
NO. 11, R. 3, N. B. P. P., part of, being a lot of land in the southeast part of said township, lying east of a lot of land said to be owned by Andrew Grass and bounded and described as follows: On the north, east, south and west by land said to be owned by Irving R. Todd. Said lot is reputed to be owned by Charles F. Keefe and contains one hundred fifty acres, more or less	One dollar	1 00
C. NO. S. R. 4. N. B. P. P., in common and undivided, according to a survey and plan of said township made and returned to the Land Office of the State of Maine by Silas Holman, et al, in 1822. Said township is reputed to be owned by the estate of George and heirs of I. Stetson, et als, and contains. exclusive of Public Lot, fourteen thousand six hundred sixty-seven acres. more or less	One hundred ten dollars	110 00

Thirty-three dollars and sixty cents	33 60
One dollar and twenty-four cents	1 24
One dollar and sixty-eight cents	1 6S
One dollar and forty-six cents	1 46 .
One dollar and ninety-five cents	195
One dollar and forty-eight cents	1 48
	One dollar and twenty-four cents One dollar and sixty-eight cents One dollar and forty-six cents One dollar and ninety-five cents

1401

1

.

# STATE TAX.

## WASHINGTON COUNTY WILD LANDS-Concluded.

Townships.	Tax.	
INDIAN TOWNSHIP, part of, being lot 30 of the settlers' lots in said township, according to a survey and plan of said lots made and returned to the Land Office of the State of Maine by W. D. Dana, in 1836. Said lot contains one hundred forty- two acres, more or less	One dollar and forty-eight cents	1 48
INDIAN TOWNSHIP, part of, being lot 32 of the settlers' lots in said township, according to a survey and plan of said lots made and returned to the Land Office of the State of Maine by W. D. Dana, in 1836. Said lot contains one hundred thirty- nine acres, more or less	One dollar and forty-six cents	1 46
INDIAN TOWNSHIP, part of, being lot 34 of the settlers' lots in said township, according to a survey and plan of said lots made and returned to the Land Office of the State of Maine by W. D. Dana, in 1836. Said lot contains one hundred thirty- one acres, more or less.	One dollar and thirty-eight cents	1 38
INDIAN TOWNSHIP, part of, being lot 26 of the settlers' lots in said township, according to a survey and plan of said lots made and returned to the Land Office of the State of Maine by W. D. Dana, in 1836, Said lot contains one hundred thirty- five acres, more or less	One dollar and forty-two cents	1 42
INDIAN TOWNSHIP, part of. being lot 39 of the settlers' lots in said township, according to a survey and plan of said lots made and returned to the Land Office of the State of Maine by W. D. Dana, in 1836. Said lot contains one hundred eighty- five acres, more or less	One dollar and ninety-four cents	1 94
INDIAN TOWNSHIP, part of, being lot 41 of the settlers' lots in said township, according to a survey and plan of said lots made and returned to the Land Office of the State of Maine by W. D. Dana, in 1836. Said lot contains one hundred ninety- four acres, more or less	Two dollars and four cents	2 04

INDIAN TOWNSHIP, part of, being lot 53 of the settlers' lots in said township, according to a survey and plan of said lots	1	
made and returned to the Land Office of the State of Maine by W. D. Dana, in 1836. Said lot contains one hundred sixty acres, more or less	One dollar and sixty-eight cents	168
CODIVILLE PLANTATION, (formerly T. No. 9, R. 2, N. B. P. P.), containing twenty-eight thousand two hundred twenty acres, more or less	Two hundred eleven dollars and sixty-five cents	211 65
NO. 14 PLANTATION. (formerly T. No. 14. East Division), con- taining twenty-two thousand eighty acres, more or less	One hundred sixty-five dollars and sixty cents	165 <b>6</b> 0
NO. 21 PLANTATION. (formerly T. No. 21, East Division), con- taining twenty-two thousand eighty acres, more or less	One hundred sixty-five dollars and sixty cents	165 60
Total	Five thousand seven hundred seventy-one dollars and eighty-two cents	\$5,771 82

WASHINGTON COUNTY PUBLIC LANDS.         Townships.       Tax.         No. 19, East Division       Five dollars and four cents       \$5 04         No. 26, East Division       Seven dollars and four cents       \$2 0         No. 5, North Division       Seven dollars and twenty cents       7 20         No. 18, Middle Division       Seven dollars and eighty-eight cents       2 85         No. 19, Middle Division       Four dollars and thirty-two cents       4 32         No. 24, Middle Division       Four dollars and four cents       5 04         No. 25, Middle Division       Five dollars and four cents       5 04         No. 29, Middle Division		
Townships.	Tax.	
No. 19, East Division	Five dollars and four cents	\$5 04
No. 26, East Division	Seven dollars and twenty cents	7 20
No. 5, North Division	Seven dollars and ninety-two cents	792
No. 18, Middle Division	Two dollars and eighty-eight cents	2 8S
No. 19, Middle Division	Four dollars and thirty-two cents	4 32
No. 24, Middle Division	Four dollars and thirty-two cents	4 32
No. 25, Middle Division	Five dollars and four cents	5 04
No. 29, Middle Division	Six dollars and forty-eight cents	6 4S
No. 30, Middle Division	Six dollars and forty-eight centsi	6 43
No. 31, Middle Division	Seven dollars and ninety-two cents	7 92
No. 1, R. 1, Titcomb Survey	Four dollars and thirty-two cents	4 32
No. 1, R. 2, Titcomb Survey	Four dollars and fifty cents	4 50
No. 6, R. 1, N. B. P. P	Ten dollars and twenty-nine cents	10 29
No. 8, R. 3, N. B. P. P	Nine dollars and thirty-six cents	9 36
No. 8, R. 4, N. B. P. P	Five dollars and seventy-six cents	5 76
No. 10, R. 3, N. B. P. P.	Five dollars and four cents	5 04
No. 11, R. 3, N. B. P. P.	One dollar and sixty-nine cents	169
No. 19, East Division	Two dollars and fifty-five cents	<b>2</b> 55
No. 36, Middle Division	Eleven dollars and fifty-two cents	11 52
No. 37, Middle Division	Eight dollars and sixty-four cents	8 6 <b>4</b>
No. 42, Middle Division	Twelve dollars and ninety-six cents	12 96
Nc 43, Middle Division	Nine dollars and thirty-six cents	9 36
Totai	One hundred forty-three dollars and fifty-nine cents	\$143 59

Tax.	
Eight hundred eight dollars and forty cents	\$808 40
Nine hundred ninety-nine dollars and seventy cents	999 70
Two thousand nine hundred seventy-five dollars and for- ty-four cents	2,975 <del>14</del> 24,147 23
ninety-nine cents One thousand one hundred seven dollars and seven cents	2,328 99 1,107 07
Six hundred fifty-four dollars and seventy-three cents	654 73
One thousand six hundred sixty-seven dollars and five cents One thousand two hundred eighty-six dollars and fifty- three cents Two thousand five hundred eighty-nine dollars and eighty cents Six thousand eight hundred twenty-six dollars and fifty-	1,667 05 1,286 53 2,589 80
Four thousand four hundred eighty-six dollars and thir-	6,826 52
ty-eight cents	4,486 38 1,192 42 995 75
One thousand three hundred sixty-three dollars and forty cents One thousand fifty dollars and seventy cents Six hundred seventy dollars and sixty-six cents	1,363 40 1,050 70 670 66
	Eight hundred eight dollars and forty cents Nine hundred ninety-nine dollars and seventy cents Two thousand nine hundred seventy-five dollars and for- ty-four cents Twenty-tour thousand one hundred forty-seven dollars and twenty-three cents Two thousand three hundred twenty-eight dollars and ninety-nine cents One thousand one hundred seven dollars and seven cents Six hundred fifty-four dollars and seventy-three cents One thousand six hundred sixty-seven dollars and fifty- three cents Two thousand five hundred eighty-six dollars and fifty- three cents Two thousand five hundred eighty-nine dollars and fifty- three cents Two thousand five hundred twenty-six dollars and fifty- two cents Four thousand four hundred twenty-six dollars and fifty- two cents One thousand one hundred ninety-two dollars and forty- two cents One thousand one hundred ninety-two dollars and forty- two cents

YORK COUNTY.

STATE TAX.

# 1405 Снар. 446

Towns.	Tax.
North Berwick	Two thousand two hundred thirty-nine dollars and fif-
Old Orchard	teen cents 2,239 15 Three thousand two hundred fifty-seven dollars and sev-
Parsonsfield	enty-five cents 3,257 75 One thousand three hundred fifty-two dollars and twenty
Saco	cents
Sanford	Ten thousand one hundred seventy-three dollars and fifty-eight cents 10,173 58
Shapleigh	Seven hundred twenty-nine dollars and sixty-nine cents 729 69
South Berwick	Three thousand seven hundred seventy-six dollars and thirty-six cents 3.776 36
Waterboro	One thousand ninety-eight dollars and seventy-six cents 1,098 76
Wells	Two thousand eight hundred fifty-six dollars and forty- five cents 2.856 45
York	Seven thousand four hundred ninety-nine dollars and twenty-one cents7499 21
Total	One hundred thousand two hundred fifty-two dollars and sixty-five cents\$100,252 65

# YORK COUNTY-Concluded.

SUMMARY.

Counties.	Tax.	
Androscoggin	Ninety-two thousand three hundred seven dollars and	
Aroostook	seventeen cents Eighty-five thousand one hundred fifty-four dollars and	\$92,307 17
(roostook	ninety-four cents	85,154 94
Cumberland	Two hundred fifty thousand four hundred eighty-seven	
Franklin	dollars and nineteen cents Thirty-four thousand five hundred fifty-one dollars and	250,487 19
Tanklin	eighty-two cents	34.551 8:
Iancock	Fifty-nine thousand three hundred twenty-five dollars	,
Sennehec	and sixty cents Ninety-seven thousand four hundred twenty-one dollars	59,325 60
vennebec	and thirty-one cents	97.421 3
<u> </u>	and thirty-one cents	,
the set	ty-one cents Twenty-three thousand seven dollars and forty-nine	45,211 6
Lincoln	cents	23.007 49
Dxfor(]	Fifty-three thousand one hundred forty-six dollars and	20,001 12
	one cent	53,146 0
enobscot	One hundred twenty-three thousand forty-five dollars	123.045 93
Piscataquis	and ninety-three cents Forty-six thousand eight hundred ninety-one dollars and	123,049 9
-	ninety-two cents	46,891 9
agadahoc	Thirty-five thousand one hundred nineteen dollars and seventy cents	35.119 70
omerset	Sixty-seven thousand four hundred eight dollars and	35,119 10
	thirty-three cents	67,408 3
Valdo	Thirty thousand seven hundred forty-seven dollars and nine cents	00 7 17 0
Vashington	Forty-two thousand one hundred two dollars and twen-	30,747 0
	ty-seven cents	42,102 27
lork	One hundred thousand two hundred fifty-two dollars and	-
	sixty-five cents	100,252 6
Total	One million one hundred eighty-six thousand one hun-	
	dred eighty-one dollar sand three cents	\$1,186,181 0

STATE TAX.

1407 Снар. 446

٠

Sect. 2. The treasurer of this state shall, in the month of April, in the year of our Lord one thousand nine hundred and eight, send his warrant with a copy of this tax act, directed to the mayor and aldermen, selectmen or assessors of each city, town or plantation, taxed as aforesaid, requiring them respectively to assess, in dollars and cents, the sum so charged, according to the provisions of the law for the assessment of taxes and to add the amount of such tax to the amount of county and town taxes, to be by them assessed in each city, town and plantation or other place, respectively.

Sect. 3. The treasurer of state in his said warrant, shall require the said mayor and aldermen, selectmen or assessors, respectively, to pay or to issue their several warrant or warrants requiring the collectors of their several cities, towns and plantations, to collect and pay in to the treasurer of their respective cities, towns and plantations, the sum against said cities, towns and plantations, respectively, in this act contained, which said respective treasurer shall pay to the state treasurer on or before the first day of January, one thousand nine hundred and nine, and said mayor, selectmen and assessors, respectively, shall return a certificate of the names of such collectors, with the sums which each collector may be required to collect, to said state treasurer, sometime before the first day of December, in the year of our Lord one thousand nine hundred and eight.

Sect. 4. When the time for the payment of a state tax to the treasurer of state has expired, and it is unpaid, the treasurer of state shall give notice thereof to the municipal officers of any delinquent town, and unless such tax shall be paid within sixty days, the treasurer of state may issue his warrant to the sheriff of the county, requiring him to levy, by distress and sale, upon the real and personal property of any of the inhabitants of the town; and the sheriff or his deputy shall execute such warrants, observing the regulations provided for satisfying warrants against deficient collectors, as prescribed by chapter ten of the revised statutes.

Sect. 5. When any state tax assessed upon any city or town remains unpaid, such city or town is precluded from drawing from the state treasurer the school funds set apart for such city or town, so long as such tax remains unpaid.

Sect. 6. This act shall take effect when approved.

Approved March 28, 1907.

# 1408