

ACTS AND RESOLVES

OF THE

SEVENTY-THIRD LEGISLATURE

OF THE

STATE OF MAINE

1907.

Published by the Secretary of State, agreeably to Resolves of June 28, 1820, February 18, 1840, and March 16, 1842.

AUGUSTA KENNEBEC JOURNAL PRINT 1907

PRIVATE AND SPECIAL LAWS

OF THE

STATE OF MAINE.

1907.

14

Chapter 446.

AN ACT for the assessment of a State Tax for the year one thousand nine hundred and eight, amounting to the sum of one million one hundred eightysix thousand one hundred eighty-one dollars and three cents.

Be it enacted by the Senate and House of Representatives in Legislature assembled, as follows:

Section I. That each city, town, plantation, or any other place hereinafter named, within this state, shall be assessed and pay the several sums with which they respectively stand charged in the following lists; the same being in addition to the poll tax of one cent on each poll; a tax of three mills on the dollar of the present state valuation for the current disbursements of the treasury for the year one thousand nine hundred and eight; and for the school mill tax provided by section 124 of chapter 15 of the revised statutes, as amended by chapter 111 of the public laws of 1907.

State tax, 1908.

70

1106 Снар. 446

STATE TAX.

ANDROSCOGGIN COUNTY.

Towns.	Tax.	
Auburn	Twenty-one thousand eight hundred eighty-five dollars	
Durham	and fifty-six cents One thousand ninety-three dollars and thirty cents	\$21,885 56 1,093 30
East Livermore	Three thousand nine hundred fifty-three dollars and	0.050.00
Greene	thirty-three cents Nine hundred twenty-two dollars and seven cents	3,953 33 922 07
Leeds	One thousand two dollars and forty-one cents	1,002 41
Lewiston	Forty-three thousand eight hundred forty-three dollars	
Lisbon	and fifty cents	43,843 50
Livermore	nine cents One thousand three hundred sixty-seven dollars and four	6,948 99
Mechanic Falls	cents Two thousand five hundred eighty-seven dollars and	1,367 04
Minot	sixty cents One thousand forty-two dollars and ten cents	2,587 60 1,042 10
Poland	Two thousand six hundred ninety-eight dollars and	
Turner	twenty-nine cents Two thousand six hundred eighty-four dollars and forty-	2,698 29
Wales	four cents Six hundred thirty-seven dollars and thirty-six cents	2,684 44 637 36
Webster	One thousand six hundred forty-one dollars and eighteen cents	1,641 18
Total	Ninety-two thousand three hundred seven dollars and sev- enteen cents	\$92,307 17

AROOSTOOK COUNTY.

Towns.	Tax.	
Amity	Three hundred sixty-five dollars and fifty-four cents	365 54
Ashland	One thousand four hundred thirty-nine dollars and four- teen cents	1,439 14 169 80
Benedicta	One hundred ninety-eight dollars and seventy-four cents	198 74
3laine	Six hundred thirty dollars and sixty-nine cents	630 69
Bridgewater	One thousand one hundred twenty-three dollars and nine- ty-one cents	1,123 91
Castle Hill	cents	5,550 39 328 86
Crystal	Three hundred fifty-eight dollars and eight cents	358 08
Oyer Brook	Three hundred five dollars and eighty-one cents	305 81
Saston	One thousand two hundred twenty-one dollars and thir- teen cents	1,221 13 6,051 49
Fort Kent	One thousand four hundred fourteen dollars and twenty- four cents Three hundred eighty-six dollars and forty cents	1,414 24 386 40
Frand Isle	Three hundred seventy dollars and twenty-one cents	370 21
laynesville	Two hundred twelve dollars and ninety-nine cents	212 99
Iersey	One hundred ninety-six dollars and twenty-seven cents	196 27
lodgdon	Nine hundred twelve dollars and eighty-four cents	912 84
Ioulton	Nine thousand two hundred ten dollars and fifty cents	9,210 50

STATE TAX.

Towns. Tax. Island Falls One thousand twenty-five dollars and eighty-eight cents.... 1.025.88 One thousand two hundred seventy-five dollars and nine-Limestone _____ 1,275 93 Linneus 793 02 Littleton One thousand ninety-three dollars and ninety-seven cents 1,093 97 Ludlow _____ Three hundred thirty-three dollars and ninety-two cents__ 333 92 Madawaska Five hundred ninety dollars and sixteen cents 590 16 Eight hundred fourteen dollars and sixty-four cents_____ 814 64 Mapleton One thousand one hundred thirty-seven dollars and forty-Mars Hill nine cents_____ 1.137 49 Four hundred three dollars and sixty-four cents_____ Masardis 403 64 One thousand one hundred sixty-two dollars and fifty-Monticello five cents_____ 1,162 55 ____ Four hundred eighty-seven dollars and forty-three cents___ 487 43 New Limerick Five hundred forty-eight dollars and twenty-three cents... 548 23 New Sweden Three hundred fourteen dollars and fifty-five cents_____ 314 55 Oakfield _____ Two hundred fourteen dollars and eighty-four cents Orient _____ 214 84 Perham _____ Four hundred seventy-seven dollars and sixty-five cents___ 477 65 Five thousand nine hundred fifty-three dollars and fifty-Presque Isle four cents 5.953 54 Three hundred fifty-five dollars and twenty-nine cents____ Saint Agatha 355 29 Six hundred ninety-five dollars and five cents_____ Sherman 695 05 Three hundred sixty-nine dollars and sixty-two cents----Smyrna 369 62 Van Buren One thousand seven hundred fifty-six dollars and thirtyfive cents 1.756 35

AROOSTOOK COUNTY-Concluded.

STATE TAX.

	054.41
Eight hundred fifty-four dollars and forty-one cents	
Four hundred fifty-five dollars and seventy-two cents	455 72
One hundred ninety-six dollars and thirty-one cents	196 31
Seven hundred thirteen dollars and seventy-one cents	713 71
One hundred nine dollars and seventy-nine cents	109 79
One hundred sixty-four dollars and twenty-two cents	164 2 2
I wo hundred twenty-seven dollars and thirteen cents	227 13
One hundred ninety-five dollars and sixty-seven cents	195 67
One hundred seventy-four dollars and thirty-three cents	174 33
Four hundred twenty-eight dollars and forty-eight cents	428 48
Two hundred sixty-eight dollars and fifty-four cents	268 54
One hundred fifty-one dollars and eighty-one cents	1 51 81
fwo hundred fifty nine dollars and thirty-nine cents	259 39
One hundred sixty-eight dollars and thirty-one cents	168 31
One hundred forty-nine dollars and seventy cents	149 70
Three hundred ninety-nine dollars and sixty-one cents	399 61
Chree hundred ninety-six dollars and nineteen cents	396 19
fwo hundred eighty dollars and sixty-four cents	280 64
One hundred seventy-two dollars and seventy-two cents	172 72
One hundred nine dollars and fifty-two cents	109 52
Two hundred forty-four dollars and eighteen cents	244 18
fwo hundred one dollars and eighty-two cents	201 82
Fifty-six thousand five hundred seventy-two dollars and ninety-six cents	\$56, 572 96

STATE TAX.

AROOSTOOK COUNTY WILD LANDS.		
Townships.	Tax.	
A. R. 2, W. E. L. S., part of, being lots 48, 49, 50, 51, 52, 53, 54, 59, 63, 64, 65, 66, 67, 69, 70, 71, 72, 73, 74, 77, 78, 79, 80, 81, 82, 85, 87, 89, 90, 91, 92, 93, 94, 95, 101, 102, 103, 104, 105, 106, and 109, in common and undivided, according to a survey and plan of said township made and returned to the Land Office of the State of Maine by D. Parker, in 1832. Said lots are reputed to be owned by Llewellyn Powers, et al, and contain four thousand three hundred eighty-nine acres, more or less	Fifty-two dollars and sixty-seven cents	52 67
A. R. 2, W. E. L. S., part of, being lots 53, 60, 61, 62, 75, 76, 83, 84, 96, 97 and 98, according to a survey and plan of said town- ship made and returned to the Land Office of the State of Maine by D. Parker in 1332. Said lots are reputed to be owned by Llewellyn Powers, and contain one thousand one hundred seven- teen acres, more or less.	Thirteen dollars and forty cents	13 40
A. R. 2, W. E. L. S., part of, being lots 88, 99 and 100, according to a survey and plan of said township made and returned to the Land Office of the State of Maine by D. Parker in 1832. Said lots are reputed to be owned by F. H. Appleton and contain two hundred fifty-three acres, more or less	. Three dollars and four cents	3 04
A. R. 2. W. E. L. S., part of, being lots 1, 2, 3, 4, 5, 6, 7, 10, 11, 12, 13, 14, 15, 16, 17, 18, 19, 20, 21, 22, 23, 24, 25, 26, 27, 28, 29, 30, 31, 32, 33, 34, 36, 37, 38, 39, 40, 41, 42, 43, 44, 45, and 46, in common and undivided, according to a survey and plan of said township made and returned to the Land Office of the State of Maine by D. Parker, in 1832. Said lots are reputed to be owned by William C. Donnell, et als, and contain four thousand nine hundred forty-four acres, more or less.	Fifty-nine dollars and thirty-three cents	59 33
. A, R. 2, W. E. L. S., part of, being lot 35 according to a survey and plan of said township made and returned to the Land Office of the State of Maine by D. Parker, in 1832, containing one hundred forty-four acres, more or less	One dollar and seventy-three cents	1 73

AROOSTOOK COUNTY WILD LANDS

a

STATE TAX.

2

T. A, R. 2. W. E. L. S., part of, being lot 108, according to a survey and plan of said township made and returned to the Land Office of the State of Maine by D. Parker, in 1832, containing eighty-five acres, more or less	One dollar and two cents	1 02
T. A, R. 2. W. E. L. S., part of, being lot 110, according to a survey and plan of said township made and returned to the Land Office of the State of Maine by D. Parker, in 1332, containing one hundred seventy-seven acres, more or less	Two dollars and twelve cents	2 12
T. A. R. 2. W. E. L. S., part of, being lot 107 according to a survey and plan of said township made and returned to the Land Office of the State of Maine by D. Parker, in 1833, containing ninety-seven acres, more or less	One dollar and sixteen cents	1 16
T. A. R. 2. W. E. L. S., part of, being lot 55, according to a survey and plan of said township made and returned to the Land Office of the State of Maine by D. Parker, in 1532, said lot containing one hundred eighteen acres, more or less	One dollar and forty-two cents	1 42
T. A. R. 2. W. E. L. S., part of, being lot 56, according to a survey and plan of said township made and returned to the Land Office of the State of Maine by D. Parker, in 1332, containing ninety-two acres, more or less	One dollar and ten cents	1 10
T. A. R. 2. W. E. L. S., part of, being lot 57, according to a survey and plan of said township made and returned to the Land Office of the State of Maine by D. Parker, in 1332, containing one hundred acres, more or less	One dollar and twenty cents	1 20
HAMMOND PLANTATION (formerly T. B. R. 2, W. E. L. S.), containing twenty-two thousand forty acres, more or less	Three hundred forty-seven dollars and thirteen cents	347 13
T. C. R. 2, W. E. L. S., excepting section 3 and the west half of section 2, in said township; also excepting 81 acres deeded to Wallace Harvey and recorded in Aroostook County Registry of Deeds, volume 137, page 330, according to a survey and plan of said township made and returned to the Land Office of the State of Maine by John M. Wilson, in 1863. Said land is reputed to be		
owned by the Great Northern Paper Co., and contains twenty thousand nine hundred ninety-nine acres, more or less	Three hundred fourteen dollars and ninety-nine cents	314 99

STATE TAX.

1111 Снар, 446

AROOSTOOK COUNTY WILD LANDS-Continued.

.

.

Townships.	Tax.	
T. C. R. 2. W. E. L. S., part of, being section 3 and the west half of section 2, in said township, according to a survey and plan of said township made and returned to the Land Office of the State of Maine by John M. Wilson, in 1863. Said land is reputed to be owned by J. Wellington, et als, and contains nine hundred sixty acres, more or less.	Fourteen dollars and forty cents	14 40
T. C. R. 2. W. E. L. S., part of, being eighty-one acres deeded by Llewellyn Powers to Wallace Harvey, recorded in volume 137, page 330, Aroostook County Registry of Deeds	One dollar and forty-six cents	146
T. D. R. 2. W. E. L. S., part of, being lots 54, 55, 56, 57, 58, 59, 60, 61, 62, 63, 64, 65, 66, 67, 68, 69, 70, 71, 72, 73, 74, 75, 76, 77, 78, 79, 80, 81, 82, 83, 84, 85, 86, 87, 88, 89, 90, 91, 92, 93 and 94, according to a sur- vey and plan of said township made and returned to the Land Office of the State of Maine by Thomas Sawyer, Jr., in 1835, said lots reputed to be owned by the Meduxnikik Lumber Co., con- taining eight thousand three hundred thirty-nine acres, more or less	One hundred twenty-five dollars and nine cents	125 09
T. D. R. 2. W. E. L. S., part of, being lots 1, 2, 3, 4, 5, 8, 9, 10, 11, 12, 14, 15, 17, 18, 19, 20, 21, 22, 23, 24, 25, 38, 39, 41, 42, 95, 96, 97, 98, 99, 101, 102, 103, 104, 105, 107, 110, and 111, according to a survey and plan of said township made and returned to the Land Office of the State of Maine by Thomas Sawyer, Jr., in 1835. Said lots are reputed to be owned by A. A. & E. C. Burleigh, et al, and contain seven thousand seven hundred sixty-four acres, more or less	One hundred sixteen dollars and forty-six cents	116 46
T. D, R. 2, W. E. L. S., part of, being lot 16, in said township, according to a survey and plan of said township made and returned to the Land Office of the State of Maine by Thomas Sawyer, Jr., in 1835. Said lot contains one hundred ninety-five acres, more or less	Two dollars and ninety-three cents	2 93

according to a survey and plan of said township made and returned to the Land Office of the State of Maine by Thomas Sawyer, Jr., in 1835. Said lot contains two hundred one acres, more or less	Three dollars and two cents	3 02
T. D. R. 2. W. E. L. S., part of, being lot 13, in common and undivided, according to a survey and plan of said township made and returned to the Land Office of the State of Maine by Thomas Sawyer, Jr., in 1835. Said lot is reputed to be owned by F. A. Fowers, et al, and contains two hundred seventeen acres, more or less	Three dollars and twenty-five cents	8 25
T. D. R. 2. W. E. L. S., part of, being lot 29, according to a survey and plan of said township made and returned to the Land Office of the State of Maine by Thomas Sawyer, in 1835. Said lot contains one hundred ninety-nine acres, more or less	Two dollars and ninety-eight cents	2 98
T. D. R. 2, W. E. L. S., part of, in common and undivided, being lots 30, 31, 32, 33, 34 and 35 in said township, according to a sur- vey and plan of said township made and returned to the Land Office of the State of Maine by Thomas Sawyer, Jr., in 1835. Said lots are reputed to be owned by Jefferson Carry, et al. and con- tain one thousand two hundred thirty-four acres, more or less	Eighteen dollars and fifty-one cents	18 51
T. D. R. 2, W. E. L. S., part of, being lot 36, according to a survey and plan of said township made and returned to the Land Office of the State of Maine by Thomas Sawyer, Jr., in 1835. Said lot contains two hundred acres, more or less.	Three dollars	3 00
T. D. R. 2. W. E. L. S., part of, being lot 37, according to a sur- vey and plan of said township made and returned to the Land Office of the State of Maine by Thomas Sawyer, Jr., in 1835. Said lot contains two hundred twenty acres, more or less	Three dollars and thirty cents	3 3 0
T. D. R. 2, W. E. L. S., part of, being lot 43, according to a sur- vey and plan of said township made and returned to the Land Office of the State of Maine by Thomas Sawyer, Jr., in 1835. Said lot contains one hundred ninety-five acres, more or less	Two dollars and ninety-two cents	2 92
T. D. R. 2, W. E. L. S., part of, being lot 44, according to a survey and plan of said township made and returned to the Land Office of the State of Maine by Thomas Sawyer, Jr., in 1835. Said lot contains two hundred eighteen acres, more or less	Three dollars and twenty-seven cents	3 27

T. D, R. 2, W. E. L. S., part of, being lot 40 in said township,

Townships. Тах. T. D., R. 2, W. E. L. S., part of, being lot 45, according to a survey and plan of said township made and returned to the Land Office of the State of Maine by Thomas Sawyer, Jr., in 1835. Said lot contains one hundred ninety-four acres, more or less Two dollars and ninety-one cents 2 91 T. D. R. 2. W. E. L. S., part of, being lot 46, according to a survey and plan of said township made and returned to the Land Office of the State of Maine by Thomas Sawyer, Jr., in 1835. Said Two dollars and ninety-six cents..... lot contains one hundred ninety-seven acres, more or less 2 96 T. D. R. 2, W. E. L. S., part of, being lot 47, according to a survey and plan of said township made and returned to the Land Office of the State of Maine by Thomas Sawyer, Jr., in 1835. Said Two dollars and eighty-seven cents lot contains one hundred ninety-one acres, more or less 2 87 T. D. R. 2. W. E. L. S., part of, being lot 48, according to a survey and plan of said township made and returned to the Land Office of the State of Maine by Thomas Sawyer, Jr., in 1835. Said lot contains one hundred eighty-nine acres, more or less_____ Two dollars and eighty-three cents_____ 2 88 T. D. R. 2. W. E. L. S., part of, being lot 49, according to a survey and plan of said township made and returned to the Land Office of the State of Maine by Thomas Sawyer, Jr., in 1835. Said lot contains two hundred acres, more or less Three dollars_____ 3 00 T. D. R. 2, W. E. L. S., part of, being lot 50, according to a survey and plan of said township made and returned to the Land Office of the State of Maine by Thomas Sawyer, Jr., in 1835. Said lot contains two hundred acres, more or less Three dollars_____ 3 00 T. D. R. 2, W. E. L. S., part of, being lot 51, according to a survey and plan of said township made and returned to the Land Office of the State of Maine by Thomas Sawyer, Jr., in 1835. Said Three dollars and eleven cents..... lot contains two hundred seven acres, more or less 3 11 T. D. R. 2. W. E. L. S., part of, being lot 52, according to a survey and plan of said township made and returned to the Land Office of the State of Maine by Thomas Sawyer, Jr., in 1835. Said lot contains two hundred two acres, more or less Three dollars and three cents_____ 3 03

AROOSTOOK COUNTY WILD LANDS-Continuea.

×


	T. D, R. 2, W. E. L. S., part of, being lot 53, according to a survey and plan of said township made and returned to the Land Office of the State of Maine by Thomas Sawyer, Jr., in 1835. Said lot contains two hundred two acres, more or less	Three dollars and three cents	3 03	
vey and plan of said township made and returned to the Land Office of the State of Maine by Thomas Sawyer, Jr., in 1335. Said lot contains two hundred one acres, more or less	vey and plan of said township made and returned to the Land Office of the State of Maine by Thomas Sawyer, Jr., in 1835. Said	Three dolars and fifteen cents	3 15	
 vey and plan of said township made and returned to the Land Office of the State of Maine by Thomas Sawyer, Jr., in 1835. Said lot contains none hundred ninety-three acres, more or less. T. D. R. 2. W. E. L. S., part of, being lot 109, according to a survey and plan of said township made and returned to the Land Office of the State of Maine by Thomas Sawyer, Jr., in 1835. Said lot is reputed to be owned by Jefferson Carry and contains two hundred twenty acres, more or less. T. D. R. 2. W. E. L. S., part of, being lot 112, according to a survey and plan of said township made and returned to the Land Office of the State of Maine by Thomas Sawyer, Jr., in 1835. Said lot contains two hundred two acres, more or less. T. D. R. 2. W. E. L. S., part of, being lot 112, according to a survey and plan of said township made and returned to the Land Office of the State of Maine by Thomas Sawyer. Jr., in 1835. Said lot contains two hundred two acres, more or less. E PLANTATION (formerly township E. R. 2. W. E. L. S.), according to a survey and plan of said township made and returned to the Land Office of the State of Maine by Abner Coburn. In 1838. containing twelve thousand seven hundred twenty-two acres, more or less. T. NO. 3. W. E. L. S. (Forkstown), part of, being the "Bailty Strip." so called, bounded and described as follows: Beginning at the sonth line of T. A. R. 2. W. E. L. S., on the east side of the Military road: thence asteribe and follows: Beginning at the sonth line of the own of Amity 300 rods, more or less: thence westerly to the Military road; thence northerly along said Military road to the point begin at. Said thract is reputed to be owned, in common and undivided, by J. B. & A. W. Madigan and C. H. Pierce and contains two thousand six hun- 	vey and plan of said township made and returned to the Land Office of the State of Maine by Thomas Sawyer, Jr., in 1835. Said	Three dollars and two cents	3 02	
hundred twenty acres, more or less 3 30 T. D. R. 2. W. E. L. S. part of, being lot 112, according to a survey and plan of said township made and returned to the Land Office of the State of Maine by Abner Coburn. in 1858. containing twelve thousand seven hundred twenty-two acres, more or less	vey and plan of said township made and returned to the Land Office of the State of Maine by Thomas Sawyer, Jr., in 1835. Said	Two dollars and eighty-nine cents	2 89	
office of the State of Maine by Thomas Sawyer, Jr., in 1835. Said lot contains two hundred two acres, mroe or less	vey and plan of said township made and returned to the Land Office of the State of Maine by Thomas Sawyer, Jr., in 1835. Said lot is reputed to be owned by Jefferson Cary and contains two	Three dollars and thirty cents	3 30	SIAIR I
 ing to a survey and plan of said township made and returned to the Land Office of the State of Maine by Abner Coburn. in 1833. containing twelve thousand seven hundred twenty-two acres. more or less T. NO. 3, W. E. L. S. (Forkstown), part of, being the "Balley Strip." so called, bounded and described as follows: Beginning at the south line of T. A. R. 2, W. E. L. S., on the east side of the Military road: thence easterly along the south line of said A. R. 2. to the northwest corner of the town of Amity: thence south along the westerly to the Military road to the point begun at. Said tract is reputed to be owned, in common and undivided, by J. B. & A. W. Madigan and C. H. Pierce and contains two thousand six hun- 	vev and plan of said township made and returned to the Land Office of the State of Maine by Thomas Sawyer, Jr., in 1835. Said	Three dollars and three cents	3 03	147.
Strip." so called, bounded and described as follows: Beginning at the south line of T. A. R. 2, W. E. L. S., on the east side of the Military road: thence easterly along the south line of said A. R. 2. to the northwest corner of the town of Amity: thence south along the west line of the town of Amity 360 rods, more or less: thence westerly to the Military road; thence northerly along said Military road to the point begun at. Said tract is reputed to be owned, in common and undivided, by J. B. & A. W. Madigan and C. H. Pierce and contains two thousand six hun-	ing to a survey and plan of said township made and returned to the Land Office of the State of Maine by Abner Coburn. in 1838. containing twelve thousand seven hundred twenty-two acres.	One hundred ninety dollars and eighty-three cents	190 83	
dred eighty acres, more or less 40 20	Strip." so called, bounded and described as follows: Beginning at the south line of T. A. R. 2. W. E. L. S., on the east side of the Military road: thence easterly along the south line of said A. R. 2. to the northwest corner of the town of Amity: thence south along the west line of the town of Amity 360 rods. More or less: thence westerly to the Military road; thence northerly along said Military road to the point begun at. Said tract is reputed to be owned, in common and undivided, by J. B. & A. W.			
	dred eighty acres, more or less	Forty dollars and twenty cents	40 20	11

.

AROOSTOOK COUNTY WILD LANDS-Continued.

Townshins. тах. T. NO. 3, R. 2, W. E. L. S., (Forkstown), part of, being a tract of land in the south and east part of said township. bounded and described as follows: Beginning on the west line of the town of Amity 360 rods, more or less, from the northwest corner of said town; thence south along the west line of the town of Amity town; thence south along the west line of the town of Amity to the north line of the town of Haynesville; thence west along the north line of the town of Haynesville to the east line of T. No. 3, R. 3, W. E. L. S.; thence north along the east line of T. No. 3, R. 3, W. E. L. S., 470 rods, more or less, to the south line of the Public Lot; thence east along the south line of the Public Lot to the Military road; thence northerly along said Military road to the south line of land said to be owned by J. B. & A. W. Madigan, et al; there easterly along said south line of Madigan, et al, to the point of beginning. Said land is reputed to be owned by J. P. & C. P. Webber and contains fifteen thousand two hundred eighty acres, more or less______ 229 20 Two hundred twenty-nine dollars and twenty cents_____ T. NO. 3, R. 2, W. E. L. S., (Forkstown), part of, being a tract of land in the west part of said township, bounded and described as follows: Beginning at the northwest corner of the Public Lot situated in the southwest part of said township, on the east line of T. 3, R. 3, W. E. L. S.; thence north along the east line of T. No. 3, R. 3, W. E. L. S., 185 rods, more or less; thence east 335 rods, more or less: thence south 185 rods, more or less, to the north line of the Public Lot: thence west along the north line of the Public Lot to the point of beginning. Said described tract is reputed to be owned by J. P. & C. P. Webber and contains 5 79 three hundred eighty-six acres, more or less Five dollars and seventy-nine cents------T. NO. 3, R. 2, W. E. L. S., (Forkstown), part of, bounded and described as follows: Beginning on the west side of the Military road at the north line of the Public Lot in the southwest part of said township; thence west along the north line of said Public Lot 160 rods, more or less, to the east line of land said to be owned by J. P. & C. P. Webber; thence north along the east line of said Webber 50 rods, more or less; thence east 160 rods, more or less, to the Military road; thence southerly along the Military road to the point begun at. Said lot contains fifty 75 acres, more or less_____ Seventy-five cents_____

- T. NO. 3, R. 2, W. E. L. S., (Forkstown), part of, bounded and described as follows: Beginning on the east line of land said to be owned by J. P. & C. P. Webber and about 50 rods north of the north line of the Public Lot in the southwest part of said township; thence east 160 rods, more or less, to the Military road; thence northerly along the Military road 55 rods, more or less; thence westerly 190 rods, more or less, to the east line of land said to be owned by J. P. & C. P. Webber; thence southerly along said east line to the point of beginning. Said lot is reputed to be owned by the Walter Mansur estate and contains fifty acres, more or less.
- T. NO. 3, R. 2, W. E. L. S., (Forkstown), part of, being a tract of land lying in the west part of said township, bounded and described as follows: Beginning on the west side of the Military road at the southeast corner of the Public Lot in the northwest corner of said township; thence southerly along the Military road to the north line of land said to be owned by the Walter Mansur estate: thence west along the north line of said Mansur land to the east line of land said to be owned by J. P. & C. P. Webber; thence north along the east line of said Webber to the north line of said Webber: thence west along the line of said Webber to the east line of T. No. 3, R. 3, W. E. L. S.; thence north along the east line of T. No. 3, R. 3, W. E. L. S.; to the south line of the Public Lot in the northwest corner of said township 3, R. 2, W. E. L. S.; thence east along the south line of said description the Manuel lot, so called, in the northeast part of said tract. Said described land is reputed to be owned by William C. Donnell, et als, in common and undivided, and contains two thousand eight hundred seventy-five acres, more or less
- T. NO. 3, R. 2, W. E. L. S., (Forkstown), part of, being a tract of land with the hotel and other improvements thereon, bounded and described as follows: Beginning on the west side of the Military road 220 rods, more or less, from the southeast corner of the Public Lot in the northwest corner of said township; thence westerly 150 rods, more or less; thence southerly 50 rods; thence easterly 160 rods, more or less, to the Military road; thence northerly along the Military road to the point begun at. Said lot is known as the Manuel lot, and contains fifty acres, more or less.



STATE TAX

 $\|$

Townships.	Tax.	
COX PATENT, so called, in common and undivided, according to a survey and plan of said grant made and returned to the Land Office of the State of Maine by Thomas Sawyer, Jr., in 1835. Said tract is reputed to be owned by J. C. Madigan Heirs, et als, and contains one thousand acres, more or less	Fifteen dollars	15 00
GLENWOOD PLANTATION (formerly T. No. 2, R. 3, W. E. L. S.), containing twenty-two thousand acres, more or less	One hundred sixty-five dollars	165 00
T. NO. 3, R. 3, W. E. L. S., part of, in common and undivided, being that part of said township known as the "Bragg Tract," bounded and described as follows: On the north by the south line of T. No. 4, R. 3, W. E. L. S.; on the sast by the west line of T. No. 3, R. 2, W. E. L. S.; on the south by the north line of lots 1, 2, 3, 4, 5 and 6, in said T. No. 3, R. 3, W. E. L. S., accord- ing to a survey and plan made by David Haynes, in 1852, said south bound being the north line of said Haynes' survey of the south two-thirds of said township, reference being made to said Haynes' survey recorded in Aroostook County Registry of Deeds at Houlton, in plan book 5, page 3; on the west by the east line of T. No. 3, R. 4, W. E. L. S. Said north third is reputed to be owned by Frederick A. Powers, et als, and contains, exclusive of Public Lot, seven thousand three hundred ninety-seven acres, more or less	Eighty-eight dollars and seventy-six cents	88 76
T. NO. 3, R. 3, W. E. L. S., part of, being sections 1 to 24, inclu- sive, in the south two-thirds of said township, according to a survey and plan of said township made by David Haynes, in 1852, and recorded in the Aroostook County Registry of Deeds, at Houlton. Said sections are reputed to be owned by J. P. Webber and contain, exclusive of Public Lot, fourteen thou- sand six hundred ninety-three acres, more or less	One hundred seventy-six dollars and thirty-two cents	176 32

STATE TAX.

- T. NO. 4, R. 3, W. E. L. S., part of, bounded and described as follows: Beginning at the southwest corner of the town of Oakfield; thence east along the south line of said Oakfield to the west line of the town of Linneus; thence south along the west lines of Linneus and A, R. 2, W. E. L. S., 1,155 rods; thence west along the north line of land said to be owned by Hinch & Kelley 6 miles to the east line of the town of Island Falls; thence north on the east line of the town of Island Falls 195 rods to the south line of the Public Lots: thence east along the south line of the Public Lots 480 rods: thence north along the east line of the Public Lots 160 rods; thence west along the north line of the Public Lots 272 rods; thence north along the east line of the Public Lots 320 rods; thence west along the north line of the Public Lots 208 rods to the east line of the town of Island Falls; thence north along the east line of the town of Island Falls 480 rods to the point of beginning. Said described tract is reputed to be owned by Llewellyn Powers and contains thirteen thousand sixty-four acres, more or less
- T. NO. 4, R. 3, W. E. L. S., part of, being a tract of land in the south part of said township bounded and described as follows: Beginning at the southwest corner of T. A, R. 2, W. E. L. S.; thence north along the west line of T. A, R. 2, W. E. L. S.; ros to the south line of land said to be owned by Llewellyn Powers; thence west along said south line of Llewellyn Powers; thence west line of said town of Island Falls; thence south along the east line of said town of Island Falls; thence east along the northwest corner of T. No. 3, R. 3, W. E. L. S.; thence east along the north line of T. No. 3, R. 3, W. E. L. S.; thence east along the north line of T. No. 3, R. 3, W. E. L. S.; thence east along the north line of T. No. 3, R. 3, W. E. L. S.; thence east along the undrived each undivided, and contains nine thousand one hundred eighty acres. more or less.
- T. NO. 7, R. 3, W. E. L. S., known as Dudley, in common and undivided, according to a survey and plan of said township made and returned to the Land Office of the State of Maine by J. & J. C. Norris, in 1826. Said township is reputed to be owned by the Great Northern Paper Co., et als, and contains, exclusive of Public Lot, twenty-two thousand forty acres, more or less.....

One hundred seven dollars and seventy-eight cents	107 78
Seventy-five dollars and seventy-four cents	75 74
Two hundred ninety-seven dollars and fifty-four cents	297 54

STATE TAX.

STATE TAX.

AROOSTOOK COUNTY WILD LANDS-Continued.

Townships.	Tax.	
F. NO. 8, R. 3, W. E. L. S., part of, in common and undivided, being lot 19, according to a survey and plan of said township made and returned to the Land Office of the State of Maine, in the year 1840, by Thomas Sawyer, Jr., surveyor, containing two hundred acres, more or less, being the same premises described in deed of Isaac W. Bryant, dated April 12, 1883, and recorded in Aroostook County Registry of Deeds, volume 112, page 527. Said lot is reputed to be owned by Michael Howard, et als, and con- tains two hundred two acres, more or less.	Three dollars and three cents	3 03
F. NO. 8, R. 3, W. E. L. S., part of, in common and undivided, being lots 1, 2, 3, 4, 5, 6, 7, 8, 9, 13, 14, 15, 16, 17, 18, 20, 21, 22, 25, 26, 27, 28, 29, 30, 31, 32, 33, 34, 35, 36, 37, 38, 39, 40, 41, 42, 43, 44, 45, 46, 47, 45, 49, 50, 51, 52, 53, 54, 55, 56, 57, 58, 59, 61, 62, 63, 64, 65, 66, 67, 68, 69, 70, 11, 72, 73, 74, 75, 76, 77, 78, 79, 80, 81, 82, 83, 84, 85, 86, 87, 88, 89, 90, 91, 92, 98, 94, 95, 96, 97, 98, 99, 100, 101, 102, 103, 104, 105, 106, 107, and 108, according to a survey and plan of said township made and returned to the Land Office of the State of Maine by Thomas Sawyer, Jr., in 1840. Said lots are reputed to be owned by E. C. & A. A. Burleigh, et als, and contain twenty thousand six hundred forty-three acres, more or less	Three hundred nine dollars and sixty-five cents	309 6 5
C. NO. 8, R. 3, W. E. L. S., part of, being lot 60, in common and undivided, according to a survey and plan of said township made and returned to the Land Office of the State of Maine by Thomas Sawyer, Jr., in 1840. Said lot is reputed to be owned by E. C. & A. A. Burleigh, et als, and contains two hundred three acres, more or less	Three dollars and five cents	3 05
C. NO. 9, R. 3, W. E. L. S., part of, in common and undivided, being the east half of said township, according to a survey and plan of said township made and returned to the Land Office of the State of Maine by William Dwelley, Jr., in 1849. Said land is reputed to be owned by A. A. & E. C. Burleigh, and contains, exclusive of Public Lot, eleven thousand twenty acres, more or less	One hundred sixty-five dollars and thirty cents	165 30

7	T. NO. 9, R. 3, W. E. L. S., part of, in common and undivided, being the west half of said township, according to a survey and plan of said township made and returned to the Land Office of the State of Maine by William Dwelley, Jr., in 1849. Said land is reputed to be owned by the Great Northern Paper Co., et als, and contains, exclusive of Public Lot, eleven thousand twenty acres, more or less	One hundred and sixty-five dollars and thirty cents	1 6 5 30	
T	T. NO. 10, R. 3, W. E. L. S., in common and undivided, according to a survey and plan of said township made and returned to the Land Office of the State of Maine by J. & J. C. Norris, in 1826. Said township is reputed to be owned by the E. G. Dunn estate, et als. and contains, exclusive of Public Lot, twenty-two thon- sand forty acres, more or less	Four hundred twenty-nine dollars and seventy-eight cents	429 78	
	STOCKHOLM PLANTATION (formerly T. No. 16, R. 3, W. E. L. S.). containing twenty-two thousand thirty-six acres, more or less	Four hundred twenty-nine dollars and seventy cents	429 70	
	T. NO. 17, R. 3. W. E. L. S., part of, in common and undivided, being the north half of said township, according to a survey and plan of said township made and returned to the Land Office of the State of Maine in 1843 by William P. Parrott. Said land is reputed to be owned by D. Pingree, et als, and contains, exclu- sive of Public Lot, ten thousand two hundred eighty-two acres, more or less	Ninety-two dollars and fifty-four cents	92 54	STATE TAX
	T. NO. 17, R. 3, W. E. L. S., part of, in common and undivided, being the south half of said township, according to a survey and plan of said township made and returned to the Land Office of the State of Maine by William P. Parrott, in 1943. Said south half is reputed to be owned by Sarah E. Prescott, et als, and contains, exclusive of Public Lot, ten thousand two hundred eighty-two acres, more or less	One hundred seven dollars and ninety-six cents	. 107 96	1.X.
	T. NO. 1, R. 4. W. E. L. S., part of, being the north half of said township, known as Upper Molunkus tract, being lots 1, 2, 3, 4, 5, 6, 7, 8, 9, 10, 11, 13, 14, 15, 16, 17, and that part of lots 12 and 18 not included in the Public Lot, according to a survey and plan of said Upper Molunkus made by Parker P. Burleigh, in 1866, recorded in Aroostook County Registry of Deeds. Said lots are reputed to be owned by John A. Weatherbee, et al, in common and undivided, and contain ten thousand two hundred one acres, were or less			
	more or less	One hundred fifty-three dollars and two cents	153 02	

1121 Снар. 446

.

AROOSTOOK COUNTY WILD LANDS-Continued.

Townships. Tax. T. NO. 1, R. 4, W. E. L. S., part of, being a tract of land in the south balf of said township, or what is known as North Yarmouth Academy Grant, being lots 1, 2, 7, 8, 9, 10, 11, 13, 14, 15, 16, 17, 18, and that part of lot 12 not included in the Public Lot, according to a survey and plan of said North Yarmouth Acad-emy Grant made by Daniel Barker in 1859, recorded in Aroostook County Registry of Deeds. Said land is reputed to be owned in common and undivided, by the Prentiss estate, and contains One hundred twenty-two dollars and ninety-nine cents____ 122 99 nine thousand six hundred forty-six acres, more or less T. NO. 1, R. 4, W. E. L. S., part of, being a tract of land in the south half of said township, or what is known as North Yarmouth Academy Grant, being lots 3, 4 and 5 and that part of lot 6 not included in the Public Lot, and known as the "Weed Lots," according to a survey and plan made by Daniel Barker in 1859 and recorded in Aroostook County Registry of Deeds. Said lots are reputed to be owned by A. W. Benson, et als, in common and undivided, and contain two thousand seventy-three Twenty-six dollars and forty-three cents_____ acres, more or less_____ 26 43 T. NO. 2, R. 4, W. E. L. S., part of, being lots 1, 2, 3, 4, 7, 8, 9, 10. 13, 14, 15, 16, 19, 20, 21, 22, 25, 26, 27, 28, 29, 30, 31, 32, 33, 34, 35, and 36, and that part of lot 24, not included in the Public Lot, in common and undivided, and known as the "Weed Lots," according to a survey and plan of said township made and returned to the Land Office of the State of Maine by Daniel Barker in 1859. Said lots are reputed to be owned by the Prentiss estate and contain twenty thousand sixty-five acres, more or less Two hundred seventy dollars and eighty-eight cents_____ 270 88 T. NO. 2, R. 4, W. E. L. S., part of, being lots 5, 6, 11, 12, and that part of lots 17, 18 and 23 not included in the Public Lot, in common and undivided, according to a survey and plan of said township made and returned to the Land Office of the State of Maine by Daniel Barker in 1859. Said lots are reputed to be owned by A. W. Benson, et als, and contain four thousand one hundred seventy acres, more or less Fifty-six dollars and thirty cents 56 30

STATE TAX.

		11	
T. NO. 3, R. 4, W. E. L. S., according to a survey and plan of said township made and returned to the Land Office of the State of Maine by Thomas Sawyer, Jr., in 1833. Said township is reputed to be owned by Frank W. Hunt & Co., and contains, exclusive of Public Lot, twenty-two thousand four hundred thirty-one acres, more or less-	Three hundred two dollars and eighty-two cents	30 2 82	
T. NO. 7, R. 4, W. E. L. S., (Webbertown), according to a survey and plan of said township made and returned to the Land Office of the State of Maine by David Haynes in 1849. Said township is reputed to be owned by J. P. & C. P. Webber and contains, exclusive of Public Lot, twenty-two thousand forty acres, more or less	Three hundred sixty-three dollars and sixty-six cents	363 66	
T. NO. S. R. 4, W. E. L. S., (St. Croix), part of, being the north- east quarter of said township, in common and undivided, accord- ing to a survey and plan of said township made and returned to the Land Office of the State of Maine by Charles V. Barker in 1870. Said quarter is reputed to be owned by Geo. B. Dunn, et als, and contains, exclusive of Public Lot, five thousand nine hundred fifty-nine acres, more or less	Fifty-eight dollars and ten cents	58 10	STATE
T. NO. 3, R. 4, W. E. L. S., (St. Croix), part of, being the south- west quarter of said township, in common and undivided, accord- ing to a survey and plan of said township made and returned to the Land Office of the State of Maine by Charles V. Barker in 1870. Said quarter is reputed to be owned by Geo. B. Dunn, et als, and contains, exclusive of Public Lot, five thousand eight hundred twenty-eight acres, more or less	Fifty-six dollars and eighty-three conts	56 88	Ϋ́Ε, Ϋ́ΑΧ.
T. NO. 8, R. 4. W. E. L. S., (St. Croix), part of, being the south- east quarter of said township, in common and undivided, accord- ing to a survey and plan of said township made and returned to the Land Office of the State of Maine by Charles V. Barker in 1870. Said southeast quarter is reputed to be owned by the Har- riet S. Griswold estate and contains, exclusive of Public Lot, five thousand nine hundred fifty-five acres, more or less	Fifty-eight dollars and six cents	58 06	
T. NO. 8, R. 4, W. E. L. S., (St. Croix), part of, being the north- west quarter of said township, in common and undivided, accord- ing to a survey and plan of said township made and returned to the Land Office of the State of Maine by Charles V. Barker in 1870. Said northwest quarter is reputed to be owned by the Har- riet S. Griswold estate, et als, and contains, exclusive of Public Lot, five thousand nine hundred forty-two acres, more or less	Fifty-seven dollars and ninety-four cents	57 94	-

STATE TAX.

1

AROOSTOOK COUNTY WILD LANDS-Continued.

.

Townships.	Tax.	
T. NO. 9, R. 4, W. E. L. S., part of, being lots 1, 2, 3, 4, 5, 6, 7, 8, 9, 10, 11, 13, 14, 15, 16, 17, south half of lot 18, 19, 20, 21, 22, 23, 24, 25, 26, 27, 23, 39, 30, 32, 33, 34, 35 and 36, in common and undivided, according to a survey and plan of said township made and re- turned to the Land Office of the State of Maine by Noah Barker in 1839. Said lots are reputed to be owned by Geo. B. Dunn, et als, and contain twenty-one thousand nine hundred seventy-one acres, more or less.	Three hundred twenty-nine dollars and fifty-seven cents	329 57
T. NO. 9, R. 4, W. E. L. S., part of, being lot 31, in common and undivided, according to a survey and plan of said township made and returned to the Land Office of the State of Maine by Noah Barker in 1839. Said lot is reputed to be owned by Llewel- lyn Powers, et al, and contains six hundred forty-eight acres, more or less	Nine dollars and seventy-two cents	9 72
T. NO. 10, R. 4, W. E. L. S., (Squawpan), part of, being the north- east quarter of said township, in common and undivided, accord- ing to a survey and plan of said quarter made and returned to the Land Office of the State of Maine by William D. Dana. Said quarter township is reputed to be owned by D. Pingree, et als, and contains, exclusive of Public Lot, five thousand five hundred ten acres, more or less.	Eighty-two dollars and sixty-five cents	. 82 65
T. NO. 10, R. 4, W. E. L. S., (Squawpan), part of, being the south half and the northwest quarter of said township, in common and undivided, according to a survey and plan of said township made and returned to the Land Office of the State of Maine, by J. & J. C. Norris in 1826. Said three quarters are reputed to be owned by E. G. Dunn Heirs, et als, and contain, exclusive of Public Lot, sixteen thousand five hundred sixty acres, more or less	Two hundred eleven dollars and fourteen cents	211 14

.

- T. NO. 11, R. 4, W. E. L. S., part of, being the north half and southeast quarter of said township, in common and undivided, according to a survey and plan of said township made and retwrned to the Land Office of the State of Maine by J. & J. C. Norris, in 1826. Said north half and southeast quarter are reputed to be owned by Clara W. Gibson, Geo. B. Dunn, et als, and contain, exclusive of Public Lot, sixteen thousand five hundred thirty acres, more or less-------
- T. NO. 11, R. 4, W. E. L. S., part of, being the southwest quarter, in common and undivided, according to a survey and plan of said township made and returned to the Land Office of the State of Maine by J. & J. C. Norris, in 1826. Said quarter is reputed to be owned by D. Pingree, et als, and contains, exclusive of Public Lot, five thousand five hundred ten acres, more or less.......
- WESTMANLAND PLANTATION, (formerly T. No. 15, R. 4, W. E. L. S.), containing twenty-two thousand forty acres, more or less
- T. NO. 17, R. 4, W. E. L. S., part of, being lots 1, 2, 3, 4, 5, 20, 31 and 34, in the north half of said township, and lying westerly of Long Lake and Second Lake, according to a survey and plan of said township made by Joseph Sewall, in 1886. Said lots are reputed to be owned by Israel Ouellette and contain, exclusive of Public Lot, two thousand eight hundred eighty-six acres, more or less ------
- T. NO. 17 R. 4, W. E. L. S., part of, being lot 6, in the north half of said township, according to a survey and plan of said township made by Joseph Sewall, in 1886. Said lot is reputed to be owned by Joseph D. Dufour and contains one hundred acres, more or less
- T. NO. 17. R. 4, W. E. L. S., part of, being lot 7, in the north half of said township, according to a survey and plan of the north half of said township made by Joseph Sewall, in 1886. Said lot is reputed to be owned by Hubard Ouellette and contains fiftyseven acres, more or less.....

One hundred seventy-three dollars and fifty-seven cents	173 57
Forty-one dollars and thirty-two cents	41 32 297 54
	297 54
Two hundred ninety-seven dollars and fifty-four cents	291 54
Six dollars and forty-nine cents	6 49
Sixty cents	6 0
Thirty-four cents	34

STATE TAX

Chap.	07.17
446	

AROOSTOOK COUNTY WILD LANDS-Continued.

Townships.	Tax.	•
T. NO. 17, R. 4, W. E. L. S., part of, being lots 8 and 9, in the north half of said township, according to a survey and plan of the north half of said township made by Joseph Sewall, in 1886. Said lots are reputed to be owned by Dainase Ploude and con- tain one hundred seven acres, more or less	Sixty-four cents	64
T. NO. 17, R. 4, W. E. L. S., part of, being lot 10, in common and undivided, in the north half of said township, according to a survey and plan of north half of said township made by Joseph Sewall, in 1886. Said lot is reputed to be owned by Alexander and Pierre Floude and contains one hundred thirty-nine acres, more or less	Eighty-three cents	Ê3
T. NO. 17. R. 4, W. E. L. S., part of, being lot 11, in the north half of said township, according to a survey and plan of the north half of said township by Joseph Sewall in 1886. Said lot is re- puted to be owned by Octave Daigle and contains twenty-eight acres, more or less	Seventeen cents	17
T. NO. 17, R. 4, W. E. L. S., part of, being lot 12, in the north half of said township, according to a survey and plan of the north half of said township by Joseph Sewall in 1856. Said lot is re- puted to be owned by Simon Bushie and contains twenty-five acres, more or less.	Fifteen cents	15
T. NO. 17, R. 4, W. E. L. S., part of, being lot 13, in the north half of said township, according to a survey and plan of the north half of said township by Joseph Sewall in 1856. Said lot is re- puted to be owned by Paul Albert and contains one hundred six acres, more or less.	Sixty-four cents	64
T. NO. 17. R. 4, W. E. L. S. part of, being lot 14, in the north half of said township, according to a survey and plan of the north half of said township made by Joseph Sewall, in 1886. Said lot is reputed to be owned by Joseph Gagnon and contains seventy- four acres, more or less	Forty-four cents	\$4

STATE TAX.

T. NO. 17, R. 4, W. E. L. S., part of, being lots 15 and 16, in the north half of said township, according to a survey and plan of the north half of said township made by Joseph Sewall, in 1886. Said lots are reputed to be owned by Denis Marain and contain one hundred thirty-six acres, more or less	Eighty-two cents	82
T. NO. 17, R. 4, W. E. L. S., part of, being lot 17, in the north half of said township, according to a survey and plan of the north half of said township made by Joseph Sewall, in 1886. Said lot is reputed to be owned by Edwere Ouellette and contains forty acres, more or less.	Twenty-four cents	24
T. NO. 17, R. 4, W. E. L. S., part of, being lot 18, in the north half of said township, in common and undivided, according to a sur- vey and plan of the north half of said township made by Joseph Sewall, in 1886. Said lot is reputed to be owned by Joseph Ouel- lette, et al, and contains forty acres, more or less	Twenty-four cents	24
T. NO. 17, R. 4, W. E. L. S., part of, being lot 19, in the north half of said township, according to a survey and plan of the north half of said township made by Joseph Sewall, in 1886. Said lot is reputed to be owned by Edward Ouellette and contains sev- enty-eight acres, more or less	Forty-seven cents	47
T. NO. 17, R. 4, W. E. L. S., part of, being lot 21, in the north half of said township, according to a survey and plan of the north half of said township made by Joseph Sewall, in 1886. Said lot is reputed to be owned by Maxime Ouellette and contains thirty- seven acres, more or less	• Twenty-two cents	22
T. NO. 17, R. 4, W. E. L. S., part of, being lot 22, in the north half of said township, according to a survey and plan of the north half of said township made by Joseph Sewall, in 1886. Said lot is reputed to be owned by Alexander Boussieur and contains one hundred eighteen acres, more or less.	Seventy-one cents	71
T. NO. 17. R. 4, W. E. L. S., part of, being lot 23, in the north half of said township, according to a survey and plan of the north half of said township made by Joseph Sewall, in 1886. Said lot is reputed to be owned by Joseph Ed. Ouellette and contains fifty-nine acres, more or less	Thirty-six cents	36
T. NO. 17, R. 4, W. E. L. S., part of, being lot 24, in the north half of said township, in common and undivided, according to a sur- vey and plan of the north half of said township made by Joseph Sewall, in 1886. Said lot is reputed to be owned by Hubade Ouel- lette, et al, and contains seventy-four acres, more or less	Forty-four cents	44

.

STATE TAX.

Снар. 446

.

1127

AROOSTOOK COUNTY WILD LANDS-Continued Townships. Tax. T. NO. 17, R. 4, W. E. L. S., part of, being lot 25, in the north half of said township, according to a survey and plan of the north half of said township made by Joseph Sewall, in 1886. Said lot is reputed to be owned by Honore Albert and contains ninety-six Fifty-eight cents_____ acres, more or less______ 58 T. NO. 17, R. 4. W. E. L. S., part of, being lots 26 and 28, in the north half of said township, according to a survey and plan of the north half of said township made by Joseph Sewall, in 1886. Said lots are reputed to be owned by Johny Sinclair, Jr., and Sixty-four cents_____ contain one hundred six acres, more or less 64 T. NO. 17. R. 4. W. E. L. S., part of, being lot 27, in the north half . of said township, according to a survey and plan of the north half of said township made by Joseph Sewall, in 1886. Said lot is reputed to be owned by Thomerse Albert and contains twentythree acres, more or less______ Fourteen cents_____ 14 T. NO. 17. R. 4. W. E. L. S., part of, being lot 29, in the north half of said township, according to a survey and plan of the north half of said township made by Joseph Sewall, in 1886. Said lot is reputed to be owned by Bilona Hebert and contains fortyeight acres, more or less Twenty-nine cents_____ 29 T. NO. 17. R. 4. W. E. L. S., part of, being lot 30, in the north half of said township, according to a survey and plan of the north half of said township made by Joseph Sewall, in 1886. Said lot is reputed to be owned by Auguste Bard and contains eleven acres, more or less_____ 7 Seven cents T. NO. 17, R. 4, W. E. L. S., part of, being lot 32, in the north half of said township, according to a survey and plan of the north half of said township made by Joseph Sewall, in 1886. Said lot is reputed to be owned by Rab. Bouche and contains forty-seven Twenty-eight cents_____ acres, more or less 28

1128 Снар. 446

STATE TAX.

		0
T. NO. 17. R. 4, W. E. L. S., part of, being lot 33, in the north half of said township, according to a survey and plan of the north half of said township made by Joseph Sewall, in 1886. Said lot is reputed to be owned by Joseph Bouche and contains sixty acres, more or less	Thirty-seven cents	37
T. NO. 17, R. 4, W. E. L. S., part of, being the north half of said township, with the exception of the settlers' lots lying westerly and northerly of Long Lake and Second Lake, being the same lands that were conveyed to Ansel L. Lumbert, et al, by the European & North American Railway by deed dated Aug. 23, 1899, and recorded in the Aroostook Registry of Deeds, Northern District, volume 37, page 186. Said lands are reputed to be owned by Edith Ouellette and contain, exclusive of Public Lot, six thousand eight hundred ninety-two acres, more or less	Fifteen dollars and fifty-one cents	15 51
T. NO. 17, R. 4, W. E. L. S., part of, being the south half of said township, with the exception of certain settlers' lots in the southwest corner or said township on the Ft. Kent road, so called, in common and undivided, according to a survey and plan of said township made and returned to the Land Office of the State of Maine by William P. Parrott, in 1843. Said south half is reputed to be owned by Frank Hinckley, et als, and con- tains, exclusive of Public Lot, ten thousand seven hundred fifty acres, more or less	Ninety-six dollars and seventy-five cents	96 75
T. NO. 17, R. 4, W. E. L. S., part of, being lot 1, of the settlers' lots, in the southwest part of said township and lying west of the road leading from Caribou to Ft. Kent. Said lot contains nineteen acres, more or less	Seventeen cents	17
T. NO. 17, R. 4 W. E. L. S., part of, being lot 2, of the settlers' lots, in the southwest part of said township and lying west of the Ft. Kent road, so called. Said lot contains forty-two acres, more or less	Thirty-seven cents	37
T. NO. 17, R. 4, W. E. L. S., part of, being lot 3, of the settlers' lots, in the southwest part of said township and lying west of the Ft. Kent road, so called. Said lot contains twenty-seven acres, more or less	Twenty-four cents	24
T. NO. 17, R. 4, W. E. L. S., part of, being lot 4, of the settlers' lots, in the southwest part of said township and lying west of the Ft. Kent road, so called. Said lot contains fifteen acres, more or less	Thirteen cents	13

STATE TAX.



11 .

AROOSTOOK COUNTY WILD LANDS-Continued.

Townships.	Tax.
T. NO. 17, R. 4, W. E. L. S., part of, being lot 5, of the settlers' lots, in the southwest part of said township and lying west of the Ft. Kent road, so called. Said lot contains eighteen acres, more or less	Sixteen cents
T. NO. 17, R. 4. W. E. L. S., part of, being lot 6, of the settlers' lots, in the southwest part of said township and lying west of the Ft. Kent road, so called. Said lot contains twenty-eight acres, more or less	Twenty-five cents
T. NO. 17, R. 4, W. E. L. S., part of, being lot 7, of the settlers' lots, in the southwest part of said township and lying west of the Ft. Kent road, so called. Said lot contains twenty-six acres, more or less	Twenty-three cents
T. NO. 17, R. 4, W. E. L. S., part of, being lot 8, of the settlers' lots. in the southwest part of said township and lying west of the Ft. Kent road, so called. Said lot contains eighteen acres, more or less	Sixteen cents
T. NO. 17, R. 4, W. E. L. S., part of, being lot 9, of the settlers' lots, in the southwest part of said township and lying west of the Ft. Kent road, so called. Said lot contains twelve acres, more or less	Eleven cents
T. NO. 17, R. 4, W. E. L. S., part of, being lot 10, of the settlers' lots, in the southwest part of said township and lying west of the Ft. Kent road, so called. Said lot contains ten acres, more or less	Nine cents
T. NO. 17, R. 4, W. E. L. S., part of, being lot 11, of the settlers' lots in the southwest part of said township and lying east of the Ft. Kent road, so called. Said lot contains fifteen acres, more or less	Fourteen cents
T. NO. 17. R. 4, W. E. L. S., part of, being lot 12, of the settlers' lots in the southwest part of said township and lying east of the Ft. Kent road, so called. Said lot contains forty-nine acres, more or less	Forty-four cents

	i	
T. NO. 17, R. 4, W. E. L. S., part of, being lot 13, of the settlers' lots in the southwest part of said township and lying east of the Ft. Kent road, so called. Said lot contains twenty-nine acres, more or less	Twenty-six cents	26
T. NO. 17, R. 4, W. E. L. S., part of, being lot 14, of the settlers' lots in the southwest part of said township and lying east of the Ft. Kent road, so called. Said lot contains twenty-two acres, more or less	Twenty cents	20
T. NO. 17, R. 4. W. E. L. S., part of, being lot 15, of the settlers' lots in the southwest part of said township and lying east of the Ft. Kent road, so called. Said lot contains fifty-two acres, more or less	Forty-seven cents	47
T. NO. 17, R. 4, W. E. L. S., part of, being lot 16, of the settlers' lots in the southwest part of said township and lying east of the Ft. Kent road, so called. Said lot contains twenty-six acres, more or less	Twenty-three cents	23
T. NO. 17, R. 4, W. E. L. S., part of, being lot 17, of the settlers' lots in the southwest part of said township and lying east of the Ft. Kent road, so called. Said lot contains twenty-one acres, more or less	Nineteen cents	19
T. NO. 17, R. 4. W. E. L. S., part of, being lot 18, of the settlers' lots in the southwest part of said township and lying east of the Ft. Kent road, so called. Said lot contains eighty-one acres,		
more or less T. NO. 17, R. 4, W. E. L. S., part of, being lot 19, of the settlers' lots in the southwest part of said township and lying east of	Seventy-three cents	78
 the Ft. Kent road, so called. Said lot contains thirty-six acres, more or less T. NO. 17, R. 4. W. E. L. S., part of, being lot 20, of the settlers' lots in the southwast part of said township and lying east of lots. 	Thirty-three cents	33
lots in the southwest part of said township and lying east of the Ft. Kent road, so called. Said lot contains ninety acres, more or less	Eighty-one cents	81

,

ł

.

			OEE
AROOSTOOK COUNTY WILD	LANDS-Continued.		
Townships.	Tax.		
A, R. 5, W. E. L. S., known as Molunkus, part of, being the orth part of said township, in common and undivided, and ounded and described as follows: On the north by the south ne of T. 1, R. 5, W. E. L. S.; on the east by the west line of facwahoc Plantation; on the south by land said to be owned y M. Johnson and Charles P. Webber; on the west by the east ne of the town of Medway, according to a survey and plan of aid township made by Coe & Barker. Said described land is eputed to be owned by the H. E. Prentiss estate, et als, and ontains, exclusive of Public Lot, twelve thousand thirty-seven cres, more or less	One hundred forty-four dollars and forty-four cents	144 44	-
. R. 5, W. E. L. S., known as Molunkus, part of, being certain ots in the south part of said township, in common and un- livided, as follows: Lots 8, 9, 10, 11, 12, 13, 19, 20, 21, 22, 23, 24, 25, 5, 27, 28, 29 and 30, according to a survey and plan of said south alf by J. C. Norris; also that part of lots 5, 6, 7, 16, 17 and 18, not neluded within the limits of F. J. Fiske's survey of 1889 of cer- ain lots in the southwest corner of said township that were laid ut to sell to settlers; also lots 4, 5, 6, 7 and 8 in the south part f said township, according to a survey and plan of certain lots a the southwest corner of said township that were laid out to sell to settlers; also lots 4, 5, 6, 7 and 8 in the south part f said township, according to a survey and plan of certain lots a the southwest corner of said township that were laid out to ell to settlers by F. J. Fiske, in 189; all of the lots heretofore escribed lying west of Mattaceunk Lake in said township; also ots 31, 32, 33, 34, 35, 36, 37, 38, 39, 40, 41, west part of 42, 43, 44, 45, 5, 47, 48, 49, 50, 51, 53, 54, 55, 56, 57, 58, 59, 60, 61, 62, 63, 64, 65, 66, 7 and 68, according to a survey and plan of said south half town- hip made by J. C. Norris, and lying east of Mattaceunk Lake nd west of the tier of lots abutting on the Aroostook road; lso lots 1, 2, 3, 4, 15, 16, 17, 18, 19, 20, 21, 22 and 23, abutting on the roostook road, according to a survey and plan of said south alf township by J. C. Norris. Said lots are reputed to be owned y Charles P. Weber, et al, and contain seven thousand six undred ninety-six acres, more or less	Ninety-two dollars and thirty-five cents	92 35	
R. 5, W. E. L. S., part of, being lot 15 in the south part of aid township, according to a survey and plan of said township hade by J. C. Norris. Said lot lies west of Mattaceunk Lake in			
aid township, is reputed to be owned by C. Handy, and con- ains one hundred thirty-six acres, more or less	Two dollars and four cents	2 04	1

.

-

T. A, nor bou. line Mac by M line said reput conta. acres,

- T. A. 1 lots div 26, 2 half incl tain out of set in th sell lots : 46, 47 67 anc ship and y also 1 Aroos half tc by Ch
- T. A, said mad said tains

T. A. R. 5, W. E. L. S., part of, being lot 14, in the southwest part of said township, according to a survey and plan of said township made by J. C. Norris, Said lot lies west of Mattaceunk Lake in said township, is reputed to be owned by T. Bartlett and contains fifty acres, more or less Seventy-five cents_____ 75 T. A. R. 5, W. E. L. S., part of, being lot 2, in the south part of said township, according to a survey and plan of certain lots in the southwest corner of said township that were laid out to sell to settlers, by F. J. Fiske, in 1889. Said lot is reputed to be owned by W. Clark and contains fifty-three acres, more or less Seventy-nine cents_____ 79 T. A. R. 5, W. E. L. S., part of, being lot 3, in the south part of said township, according to a survey and plan of certain lots in the southwest corner of said township that were laid out to sell to settlers, by F. J. Fiske, in 1889. Said lot is reputed to be owned by J. Caswell and contains forty-nine acres, more or less-Seventy-four cents_____ 74 T. A. R. 5, W. E. L. S., part of, being lots 5, 6, 7, 8 and 9, in the south part of said township, said lots abutting, and being bounded on the east, by the Aroostook road, according to a survey and plan of said township made by J. C. Norris. Said lots are re-puted to be owned by Jerome Butterfield and contain five hun-STATE dred thirty-two acres, more or less_____ Seven dollars and ninety-eight cents 7.98 T. A. R. 5. W. E. L. S., part of, being lots 24 and 25, in the south TAX. part of said township, said lots abutting, and being bounded on the west, by the Aroostook road, according to a survey and plan of said township made by J. C. Norris. Said lots are reputed to be owned by one Shannon and contain forty acres, more or less ______ 60 Sixty cents-----T. A. R. 5, W. E. L. S., part of, being lots 13 and 14, in the south part of said township, said lots abutting on, and being bounded on the east, by the Aroostook road and the West Aroostook road. according to a survey and plan of the south part of said township made by J. C. Norris. Said lots are reputed to be owned by B. F. Coburn and contain one hundred fifty-eight acres, more or less ______ 2 37 Two dollars and thirty-seven cents T. A. R. 5. W. E. L. S., part of, being lots 26 and 27, lying east of the Aroostook road, and abutting thereon, in the south part of said township; also that part of lot 13 lying in the forks of the Aroostook road and the West Aroostook road, in the south part of said township, according to a survey and plan of said south part of the township made by J. C. Norris. Said lots are reputed to be owned by M. Johnson and contain two hundred 4 20 eighty-six acres, more or less_____ Four dollars and twenty-nine cents

Снар.

1133 446

AROOSTOOK COUNTY WILD LANDS-Continued.

Townships.

- T. A. R. 5, W. E. L. S., part of, being all that part of lot 14 lying between the east and west branches of the Aroostook road in the south part of said township, according to a survey and plan of said lot made by J. C. Norris. Said lot contains forty acres, more or less
- T. A. R. 5, W. E. L. S., part of, being lot 12 in the east part of the south half of said township, lying on the west side of the Aroostook road. Said lot contains one hundred twenty acres, more or less
- T. NO. I. R. 5, W. E. L. S., part of, being the northeast quarter of said township, in common and undivided, according to a survey and plan of said quarter made by Coe & Barker. Said quarter is reputed to be owned by Charles V. Lord estate, et als, and contains, exclusive of Public Lot, six thousand seventy-two acres, more or less______
- T. NO. 1, R. 5, W. E. L. S., part of, being the northwest quarter of said township, according to a survey and plan of said quarter made by Coe & Barker. Said quarter is reputed to be owned by Charles P. Webber, and contains, exclusive of Public Lot, six thousand seventy-three acres, more or less......
- T. NO. 1, R. 5, W. E. L. S., part of, being the south half of said township, according to a survey and plan of said south half made by Coe & Barker. Said south half is reputed to be owned by Lester Dwinel estate, et als, and contains, exclusive of Public Lot. eleven thousand five hundred sixty-five acres, more or less...

Tax.		
Sixty cents	60	>
One dollar and eighty cents	180)
Seventy-two dollars and eighty-six cents	72 86	3
Seventy-two dollars and eighty-seven cents	72 87	•
One hundred thirty dollars and ten cents	130 10	,

T. NO. 7, R. 5, W. E. L. S., part of, being the entire township, in common and undivided, with the exception of the farm lots in the southeast corner of said township, and excepting the Stimpson lot on the Patten and Ashland road, according to a survey and plan of said township made by Cobb & Robinson, in 1900. Said township, with the exceptions noted, is reputed to be owned by the Umbagog Paper Co., et al, and contains, exclusive of Public Lot. twenty-three thousand one hundred four acres, more or Three hundred eleven dollars and ninety cents 311 90 less T. NO. 7, R. 5, W. E. L. S., part of, being a farm lot in the south-east part of said township, bounded and described as follows: On the north and east by land lying in section 36 in said township, said to be owned by the Umbagog Paper Co., et al; on the south by the south line of said township; on the west by land said to be owned by H. Chase, according to a survey and plan of said township made by Cobb & Robinson, in 1900. Said lot is reputed to be owned by Mrs. Smart and contains one hundred acres, more or less One dollar and fifty cents-----1 50 T. NO. 7. R. 5, W. E. L. S., part of, being a farm lot in the south-east part of said township, bounded and described as follows: On the north by the south line of sections 35 and 36; on the east by land said to be owned by Mrs. Smart; on the south by the south line of said township; on the west by the Patten and Ash-land road, according to a survey and plan of said township made by Cobb & Robinson, in 1900. Said lot is reputed to be owned by H. Chase and contains one hundred acres, more or less One dollar and fifty cents 1 50 T. NO. 7, R. 5, W. E. L. S., part of, being a farm lot in the south-east part of said township, bounded and described as follows: On the north by south line of section 35; on the east by the Pat-ten and Ashland road; on the south by land said to be owned by one Knowles; on the west by easterly line of section 34 of said township, according to a survey and plan of said township made by Cobb & Robinson, in 1900. Said lot is reputed to be owned by G. L. Harris and contains eighty acres, more or less... 1 20 One dollar and twenty cents_____ T. NO. 7, R. 5, W. E. L. S., part of, being a farm lot in the northeast part of said township, lying on both sides of the Ashland and Patten road, as shown by a survey and plan of said township made by Cobb & Robinson, in 1900. Said farm lot is reputed to be owned by F. H. Stimpson and contains one hundred acres, more or less One dollar and fifty cents 1 50

STATE TAX

13.5



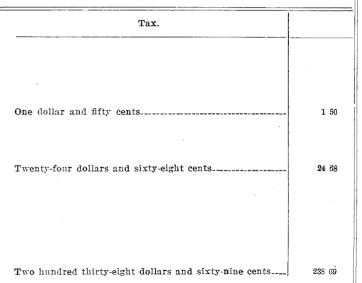
1135

STATE TAX.

AROOSTOOK COUNTY WILD LANDS-Continued.

Townships.

- T. NO. 7, R. 5, W. E. L. S., part of, being a farm lot in the southeast part of said township, bounded and described as follows: On the north by land said to be owned by G. L. Harris; on the east by the Patten and Ashland road; on the south by the south line of said township; con the west by the easterly line of section 34 in said township; cording to a survey and plan of said township made by Cobb & Robinson, in 1900. Said lot is reputed to be owned by one Knowles and contains one hundred acres, more or less
- T. NO. 8, R. 5, W. E. L. S., part of, being sections 8, 13 and 32, in common and undivided, according to a survey and plan of said township made and returned to the Land Office of the State of Maine by Rufus Gilmore, in 1833. Said sections are reputed to be owned by the Hinckley Heirs, et als, and contain one thousand eight hundred twenty-eight acres, more or less-------
- T. NO. 8, R. 5, W. E. L. S., part of, being sections 1, 2, 3, 4, 5, 6, 7, and lots A. C. and D in section 9; sections 10, 11, 12, 14, 15, 16, 17, 18, 19, 20, 21, 22, 23, 24, north half of 25, 26, 27, 28, 30, 33, 34, 35, and that part of section 29 not included in the Public Lot, according to a survey and plan of said township made and returned to the Land Office of the State of Maine by Rufus Gilmore, in 1833, A number of smaller lots having been surveyed by Noah Barker, in 1839, in said township, reference is hereby also made to said Barker's survey. the plan of which is recorded in the State of Maine Land Office. The foregoing lots are reputed to be owned by Frederick A. Powers and contain seventeen thousand six hundred eighty-one acres. more or less.



- - T. NO. 9, R. 5, W. E. L. S., part of, being the north part of section 31, in common and undivided, according to a survey and plan of said township made by Daniel Barker in 1864. Said tract is reputed to be owned by the William B. Hayford estate, et al, and contains three hundred nine acres, more or less-------


T. NO. 9, R. 5, W. E. L. S., part of, being a lot of land lying on both sides of the Patten and Ashland road and being known as the "Swett Farm," according to a survey and plan of said township made by Daniel Barker, in 1864. Said lot of land is reputed to be owned by Fleetwood Pride and contains three hundred twenty-one acres, more or less______

T. NO. 9. R. 5, W. E. L. S., part of, being the south part of section 31, according to a survey and plan of said township made by Daniel Barker, in 1864. Said described lot is reputed to be owned by Geo. B. Dunn, et als, and contains three hundred eighty acres, more or less Fifteen dollars and seven cents 15 07 One hundred ninety-nine dollars and eighty-one cents-----199 81 Two dollars and seventy-eight cents_____ 2 78 Two dollars and eighty-nine cents 2 89 Three dollars and forty-two cents_____ 3 42

STATE TAX

Townships.	Tax.	
2. NO. 13, R. 5, W. E. L. S., in common and undivided, according to a survey and plan of said township made by F. G. Quincy, in 1899. Said township is reputed to be owned by David Pingree, et als, and contains, exclusive of Public Lot, twenty-four thou- sand three hundred twenty-eight acres, more or less	Two hundred fifty-five dollars and forty-four cents	255 44
NO. 14, R. 5, W. E. L. S., in common and undivided, according to a survey and plan of said township made by F. G. Quincy, in 1894. Said township is reputed to be owned by David Pingree, et als, and contains, exclusive of Public Lot, twenty-five thou- sand five hundred one acres, more or less	Three hundred forty-three dollars and fifty-two cents	34 3 52
NO. 15, R. 5, W. E. L. S., in common and undivided, according to a survey and plan of said township made and returned to the Land Office of the State of Maine by J. & J. C. Norris, in 1826. Said township is reputed to be owned by the R. Mansur estate, et als, and contains, exclusive of Public Lot, twenty-two thou- sand forty acres, more or less	Two hundred ninety-seven dollars and fifty-four cents	297 54
NO. 16, R. 5, W. E. L. S., in common and undivided, according to a survey and plan of said township made and returned to the Land Offace of the State of Maine by J. & J. C. Norris, in 1826. Said township is reputed to be owned by J. P. Donworth, et als, and contains, exclusive of Public Lot, twenty-two thousand forty acres, more or less	One hundred forty-eight dollars and seventy-seven cents	148 77
NO. 17. R. 5. W. E. L. S., in common and undivided, being the entire township with the exception of certain settlers' lots lying principally in the northwest part of said township, according to a survey and plan of said township made by E. Hanson, in 1993, and recorded in the Aroostook County Registry of Deeds, northern district. Said township, with the exceptions noted, is reputed to be owned by the William B. Hayford estate, et als,		
and contains, exclusive of Public Lot, twenty-three thousand four hundred forty-nine acres, more or less	One hundred forty dollars and sixty-nine cents	14 0 6 9

- T. NO. 17, R. 5, W. E. L. S., part of, being lot 1 of the settlers' lots, so called, according to a survey and plan of said township made by E. Hanson, in 1893, and recorded in the Aroostook County Registry of Deeds, northern district. Said lot is reputed to be owned by Beatrice Ouillette and contains one hundred twenty acres, more or less.
- T. NO. 17, R. 5, W. E. L. S., part of, being lot 2 of the settlers' lots, so called, according to a survey and plan of said township made oy E. Hanson, in 1893, and recorded in the Aroostook County Registry of Deeds, northern registry district. Said lot is reputed to be owned by Xavier Daigle and contains one hundred twenty-three acres, more or less
- T. NO. 17, R. 5, W. E. L. S., part of, being lot 3 of the settlers' lots. so called, according to a survey and plan of said township made by E. Hanson, in 1893, and recorded in the Aroostook County Registry of Deeds, northern registry district. Said lot is reputed to be owned by Chrystom Daigle and contains one hundred twenty-seven acres, more or less......
- T. NO. 17, R. 5, W. E. L. S., part of, being lot 4 of the settlers' lots, so called, according to a survey and plan of said township made by E. Hanson, in 1893, and recorded in the Aroostook County Registry of Deeds, northern registry district. Said lot is reputed to be owned by Henry Daigle and contains ninety acres, more or less.
- T. NO. 17, R. 5, W. E. L. S., part of, being lot 5 of the settlers' lots, so called, according to a survey and plan of said township made by E. Hanson, in 1893, and recorded in the Aroostook County Registry of Deeds, northern registry district. Said lot is reputed to be owned by David Lagasse and contains one hundred twenty-three acres, more or less.....
- T. NO. 17, R. 5, W. E. L. S., part of, being lot 6 of the settlers' lots. so called, according to a survey and plan of said township made by E. Hanson, in 1893, and recorded in the Aroostook County Registry of Deeds, northern registry district. Said lot is reputed to be owned by Landore Daigle and contains seventytwo acres. more or less
- T. NO. 17, R. 5, W. E. L. S., part of, being lot 7 of the settlers' lots, so called, according to a survey and plan of said township made by E. Hanson, in 1893, and recorded in the Aroostook County Registry of Deeds, northern registry district. Said lot is reputed to be owned by Honore Pelletier and contains one hundred two acres, more or less......



AROOSTOOK COUNTY WILD LANDS-Continued.

Tax. Townships. T. NO. 17, R. 5, W. E. L. S., part of, being lot 8 of the settlers' lots. so called, according to a survey and plan of said township made by E. Hanson, in 1893, and recorded in the Aroostook County Registry of Deeds, northern registry district, containing one hundred eleven acres, more or less Sixty-seven cents T. NO. 17, R. 5, W. E. L. S., part of, being lot 9 of the settlers' lots, so called, according to a survey and plan of said township made by E. Hanson, in 1893, and recorded in the Aroostock County Registry of Deeds, northern registry district, said lot Forty-nine cents containing eighty-two acres, more or less_____ T. NO. 17, R. 5, W. E. L. S., part of, being lot 10 of the settlers' lots, so called, according to a survey and plan of said township made by E. Hanson, in 1893, and recorded in the Aroostook County Registry of Deeds, northern registry district, said lot Fifty cents containing eighty-three acres, more or less_____ T. NO. 17, R. 5, W. E. L. S., part of, being lot 11 of the settlers' lots. so called, according to a survey and plan of said township made by E. Hanson, in 1893, and recorded in the Aroostook County Registry of Deeds, northern registry district, said lot containing fifty-three acres, more or less_____ Thirty-two cents T. NO. 17, R. 5, W. E. L. S., part of, being lot 12 of the settlers' lots, so called, according to a survey and plan of said township made by E. Hanson, in 1893, and recorded in the Aroostook County Registry of Deeds, northern registry district. Said lot is reputed to be owned by Alexis Martin and contains fifty-three acres, more or less Thirty-two cents_____ T. NO. 17, R. 5, W. E. L. S., part of, being lot 13 of the settlers' lots, so called, according to a survey and plan of said township made by E. Hanson, in 1893, and recorded in the Aroostook County Registry of Deeds, northern registry district. Said lot is reputed to be owned by Catherine Ouillette and contains seventy-three acres, more or less_____ Forty-four cents

49 50


32

32

44

67

- T. NO. 17, R. 5, W. E. L. S., part of, being lot 14 of the settlers' lots, so called, according to a survey and plan of said township made by E. Hanson, in 1893, and recorded in the Aroostook County Registry of Deeds, northern registry district. Said lot is reputed to be owned by Sasson Ouillette and contains eightynine acres, more or less------
- T. NO. 17, R. 5, W. E. L. S., part of, being lot 15 of the settlers' lots, so called, according to a survey and plan of said township made by E. Hanson, in 1893, and recorded in the Aroostook County Registry of Deeds, northern registry district. Said lot is reputed to be owned by Benjamin Ouillette and contains eighty-eight acres, more or less.....
- T. NO. 17, R. 5, W. E. L. S., part of, being lot 16 of the settlers' lots, so called, according to a survey and plan of said township made by E. Hanson, in 1893, and recorded in the Aroostook County Registry of Deeds, northern registry district. Said lot is reputed to be owned by Emile Bouchard and contains fortyfive acres, more or less.....
- T: NO. 17, R. 5, W. E. L. S., part of, being lot 17 of the settlers' lots, so called, according to a survey and plan of said township made by E. Hanson, in 1893, and recorded in the Aroostook County Registry of Deeds, northern registry district. Said lot is reputed to be owned by Maximo Marquis, and contains one hundred thirty acres, more or less______
- T. NO. 17, R. 5, W. E. L. S., part of, being lot 18 of the settlers' lots, so called, according to a survey and plan of said township made by E. Hanson, in 1893, and recorded in the Aroostook County Registry of Deeds, northern registry district. Said lot contains one hundred eighteen acres, more or less.....
- T. NO. 17, R. 5, W. E. L. S., part of, being lot 19 of the settlers' lots, so called, according to a survey and plan of said township made by E. Hanson, in 1993, and recorded in the Aroostook County Registry of Deeds, northern registry district. Said lot is reputed to be owned by Magloire Martin and contains seventynine acres, more or less______
- T. NO. 17, R. 5, W. E. L. S., part of, being lot 20 of the settlers' lots, so called, according to a survey and plan of said township made by E. Hanson, in 1893, and recorded in the Aroostook County Registry of Deeds, northern registry district. Said lot contains one hundred twenty-five acres, more or less------





1142 Снар. 446

AROOSTOOK COUNTY WILD LANDS-Continued.

Townships. Tax. T. NO. 17, R. 5, W. E. L. S., part of, being lot 21 of the settlers' lots, so called, according to a survey and plan of said township made by E. Hanson, in 1893, and recorded in the Aroostook County Registry of Deeds, northern registry district. Said lot contains one hundred sixteen acres, more or less 70 Seventy cents_____ T. NO. 17, R. 5, W. E. L. S., part of, being lot 22 of the settlers' lots, so called, according to a survey and plan of said township made by E. Hanson, in 1893, and recorded in the Aroostook County Registry of Deeds, northern registry district. Said lot is reputed to be owned by Maxime Marquis and contains ninetyseven acres, more or less_____ 58 Fifty-eight cents_____ T. NO. 17, R. 5, W. E. L. S., part of, being lot 23 of the settlers' lots, so called, according to a survey and plan of said township made by E. Hanson, in 1893, and recorded in the Aroostook County Registry of Deeds, northern registry district. Said lot contains fifty-eight acres, more or less_____ Thirty-five cents_____ 35 T. NO. 17, R. 5, W. E. L. S., part of, being lot 24 of the settlers' lots, so called, according to a survey and plan of said township made by E. Hanson, in 1393, and recorded in the Aroostook County Registry of Deeds, northern registry district. Said lot contains thirty-nine acres, more or less_____ Twenty-three cents_____ 23 T. NO. 17, R. 5, W. E. L. S., part of, being lot 25 of the settlers' lots, so called, according to a survey and plan of said township made by E. Hanson, in 1893, and recorded in the Aroostook County Registry of Deeds, northern registry district. Said lot is reputed to be owned by Paul Lachance and contains fifty-two acres, more or less Thirty-one cents_____ 31 T. NO. 17, R. 5, W. E. L. S., part of, being lot 26 of the settlers' lots, so called, according to a survey and plan of said township made by E. Hanson, in 1893, and recorded in the Aroostook County Registry of Deeds, northern registry district. Said lot is reputed to be owned by Sasson Ouillette and contains sixtynine acres, more or less 41 Forty-one cents_____

STATE TAX.

T. NO. 17, R. 5. W. E. L. S., part of, being lot 27 of the settlers' lots, so called, according to a survey and plan of said township made by E. Hanson, in 1893, and recorded in the Aroostook County Registry of Deeds, northern registry district. Said lot is reputed to be owned by Archilo Michaud and contains forty- five acres, more or less	Twenty-seven cents
T. NO. 17, R. 5, W. E. L. S., part of, being lot 28 of the settlers' lots, so called, according to a survey and plan of said township made by E. Hanson, in 1893, and recorded in the Aroostook County Registry of Deeds, northern registry district. Said lot is reputed to be owned by Alexis Martin and contains forty- four acres, more or less	Twenty-six cents
T. NO. 17, R. 5, W. E. L. S., part of, being lot 100 of the settlers' lots. so called, according to a survey and plan of said township made by E. Hanson. in 1893, and recorded in the Aroostook County Registry of Deeds, northern registry district. Said lot contains one hundred seven acres, more or less	Eighty-one cents
T. NO. 17, R. 5, W. E. L. S., part of, being lot 101 of the settlers' lots, so called, according to a survey and plan of said township made by E. Hanson, in 1393, and recorded in the Aroostook County Registry of Deeds, northern registry district. Said lot is reputed to be owned by Bartellme Pelletier and contains sev- enty-five acres, more or less.	Fifty-six cents
T. NO. 17, R. 5, W. E. L. S., part of, being lots 200 and 201 of the settlers' lots, so called, according to a survey and plan of said township made by E. Hanson, in 1893, and recorded in the Aroostook County Registry of Deeds, northern registry district. Said lots contain eighty-two acres, more or less	Sixty-two cents
T. NO. 17, R. 5, W. E. L. S., part of, being lot 202 of the settlers' lots, so called, according to a survey and plan of said township made by E. Hanson, in 1893, and recorded in the Aroostook County Registry of Deeds, northern registry district. Said lot contains thirty-seven acres, more or less	Twenty-eight cents
T. NO. 17, R. 5, W. E. L. S., part of, being lot 203 of the settlers' lots, so called, according to a survey and plan of said township made by E. Hanson, in 1893, and recorded in the Aroostook County Registry of Deeds, northern registry district. Said lot contains forty-nine acres, more or less	Thirty-seven cents

STATE TAX.

2

8

.

ŗ

AROOSTOOK COUNTY WILD LANDS-Continued.		
Townships.	Tax.	
T. NO. 17, R. 5, W. E. L. S., part of, being lot 204 of the settlers' lots, so called, according to a survey and plan of said township made by E. Hanson, in 1893, and recorded in the Aroostook County Registry of Deeds, northern registry district. Said lot contains seventy-two acres, more or less	, Fifty-four cents	54
T. NO. 17, R. 5, W. E. L. S., part of, being lot 285 of the settlers' lots. so called, according to a survey and plan of said township made by E. Hanson. in 1893, and recorded in the Aroostook County Registry of Deeds, northern registry district. Said lot contains thirty-two acres, more or less	Twenty-four cents	24
T. NO. 17, R. 5, W. E. L. S., part of, being lot 286 of the settlers' lots, so called, according to a survey and plan of said township made by E. Hanson, in 1893, and recorded in the Aroostook County Registry of Deeds, northern registry district. Said lot contains thirty-three acres, more or less	Twenty-five cents	25
T. NO. 17, R. 5, W. E. L. S., part of, being lot 287 of the settlers' lots, so called, according to a survey and plan of said township made by E. Hanson, in 1893, and recorded in the Aroostook County Registry of Deeds, northern registry district. Said lot contains twenty-two acres, more or less	Seventeen cents	17
T. NO. 17, R. 5, W. E. L. S., part of, being lot 288 of the settlers' lots, so called, according to a survey and plan of said township made by E. Hanson, in 1893, and recorded in the Aroostook County Registry of Deeds, northern registry district. Said lot contains twenty acres more or less.	Fifteen cents	15
T. NO. 17, R. 5, W. E. L. S., part of, being lot 289 of the settlers' lots, so called, according to a survey and plan of said township made by E. Hanson, in 1893, and recorded in the Aroostook County Registry of Deeds, northern registry district. Said lot contains twenty-four acres, more or less	Eighteen cents	18

Twenty cents	20	
Twenty-five cents	25	
Thirty-eight cents	33	
Sixty-nine cents	6 9	STATE TAX
Fifty-three cents	53	X,
Forty-three cents	43	
Forty-three cents	43	
	Twenty-five cents Thirty-eight cents Sixty-nine cents Fifty-three cents Forty-three cents	Twenty-five cents 25 Thirty-eight cents 33 Sixty-nine cents 69 Fifty-three cents 53 Forty-three cents 43

.

.

Townships.	Tax.	
T. NO. 17, R. 5, W. E. L. S., part of, being lot 297 of the settlers' lots. so called, according to a survey and plan of said township made by E. Hanson, in 1893, and recorded in the Aroostook County Registry of Deeds, northern registry district. Said lot is reputed to be owned by Edward Garneau and contains twen- ty-two acres, more or less	Seventeen cents	
T. NO. 17, R. 5. W. E. L. S., part of, being lot 298 of the settlers' lots. so called, according to a survey and plan of said township made by E. Hanson, in 1893, and recorded in the Aroostook County Registry of Deeds, northern registry district. Said lot is reputed to be owned by Aimaible Ayotte and contains forty- three acres, more or less	Thirty-two cents	32
T. NO. 17, R. 5, W. E. L. S., part of, being lot 299 of the settlers' lots, so called, according to a survey and plan of said township made by E. Hanson, in 1893, and recorded in the Aroostook County Registry of Deeds, northern registry district. Said lot is reputed to be owned by Larain Derosier and contains seventy- four acres, more or less	Fifty-six cents	56
T. NO. 17. R. 5, W. E. L. S., part of, being lot A in the southeast part of said township, according to a survey and plan of said township made by E. Hanson, in 1898, and recorded in the Aroos- took County Registry of Deeds, northern registry district. Said lot is reputed to be owned by Joseph Geurette and contains six- teen acres, more or less	Fourteen cents	14
T. NO. 17. R. 5, W. E. L. S., part of, being lot B in the southeast part of said township, according to a survey and plan of said township made by E. Hanson, in 1893, and recorded in the Aroos- took County Registry of Deeds, northern registry district. Said lot is reputed to be owned by Charles Bouchard and contains seventeen acres, more or less	Fifteen cents	15

OXBOW PLANTATION, (formerly T. No. 9, R. 6, W. E. L. S.), according to a survey and plan made by Cunningham & Barker in 1839 and recorded in the Aroostook County Registry of Deeds, plan book 5, page 25, said plantation containing twenty thou- sand acres, more or less	Two hundred ten dollars	210 00
T. NO. 10, R. 6, W. E. L. S., part of, being the north half of said township, in common and undivided, according to a survey and plan of said north half township made and returned to the Land Office of the State of Maine by William Dwelley, Jr., in 1849. Said north half is reputed to be owned by D. Pingree, et als, and contains, exclusive of Public Lot, eleven thousand forty acres, more or less	One hundred thirty-two dollars and forty-eight cents	132 48
T. NO. 10, R. 6, W. E. L. S., part of, being the south half of said township, in common and undivided, according to a survey and plan of said south half township made and returned to the Land Office of the State of Maine by William Dwelley, Jr., in 1849. Said south half is reputed to be owned by the S. H. Blake estate and contains, exclusive of Public Lot, eleven thousand forty acres, more or less.	Ninety-nine dollars and thirty-six cents	99 36
GARFIELD PLANTATION, (formerly T. No. 11, R. 6, W. E. L. S.), according to a survey and plan of said plantation made and returned to the Land Office of the State of Maine by J. & J. C. Norris, in 1826, said plantation containing twenty-one thousand five hundred forty-four acres, more or less	Two hundred ninety dollars and eighty-four cents	290 84
NASHVILLE PLANTATION, (formerly T. No. 12, R. 6, W. E. L. S.), according to a survey and plan of said plantation made and returned to the Land Office of the State of Maine by J. & J. C. Norris, in 1826, said plantation containing twenty-two thousand forty acres, more or less	Two hundred ninety-seven dollars and fifty-four cents	297 54
T. NO. 14, R. 6. W. E. L. S., in common and undivided, according to a survey and plan of said township made and returned to the Land Office of the State of Maine by J. & J. C. Norris, in 1826. Said township is reputed to be owned by Louise J. Sawyer, et als, and contains, exclusive of Public Lot, twenty-two thousand eighty acres, more or less	Two hundred sixty-four dollars and ninety-six cents	264 96

AROOSTOOK COUNTY WILD LANDS-Continued.

.

AROOSTOOK COUNTY WILD LANDS-Continued.		
Townships.	Tax.	
T. NO. 15, R. 6, W. E. L. S., part of, being the east half of said township, in common and undivided, according to a survey and plan of said township made and returned to the Land Office of the State of Maine by J. & J. C. Norris, in 1826. Said east half is reputed to be owned by the E. G. Dunn estate, et als, and contains, exclusive of Public Lot, eleven thousand twenty acres, more or less	One hundred thirty-two dollars and twenty-four cents	132 24
T. NO. 15, R. 6, W. E. L. S., part of, being the west half of said township, in common and undivided, with the exception of cer- tain settlers' lots surveyed by Zebulon Bradley in 1844, accord- ing to a survey and plan of said township made and returned to the Land Office of the State of Maine by J. & J. C. Norris, in 1826. Said west half is reputed to be owned by William C. Donnell, et als, and contains, exclusive of Public Lot, nine thou- sand three hundred eighty acres, more or less	One hundred twelve dollars and fifty-six cents	112 56
T. NO. 15, R. 6, W. E. L. S., part of, being lot 1 in the west half of said township, according to a survey and plan of said town- ship by Zebulon Bradley, in 1844. Said lot contains one hun- dred six acres, more or less	One dollar and twenty-seven cents	1 27
T. NO. 15, R. 6, W. E. L. S., part of, being lot 2 in the west half of said township, according to a survey and plan of said town- ship made and returned to the Land Office of the State of Maine by Zebulon Bradley, in 1844. Said lot contains ninety- four acres, more or less	One dollar and thirteen cents	1 13
T. NO. 15, R. 6, W. E. L. S., part of, being lot 3 in the west half of said township, according to a survey and plan of said town- ship made and returned to the Land Office of the State of Maine by Zebulon Bradley, in 1844. Said lot contains ninety acres, more or less	One dollar and eight cents	1 08
T. NO. 15, R. 6, W. E. L. S., part of, being lot 4 in the west half of said township, according to a survey and plan of said town- ship made and returned to the Land Office of the State of Maine by Zebulon Bradley, in 1844. Said lot contains one hun- dred eight acres, more or less	One dollar and thirty cents	1 30

of said township, according to a survey and plan of said town- ship made and returned to the Land Office of the State of Maine by Zebulon Bradley, in 1844. Said lot contains ninety acres, more or less	One dollar and eight cents	1 08
NO. 15. R. 6, W. E. L. S., part of, being lot 13 in the west half of said township, according to a survey and plan of said town- ship made and returned to the Land Office of the State of Maine by Zebulon Bradley, in 1844. Said lot contains one hun- dred three acres, more or less	One dollar and twenty-four cents	1 24
NO. 15, R. 6, W. E. L. S., part of, being lot 10 in the west part of said township, according to a survey and plan of said town- ship made and returned to the Land Office of the State of Maine by Zebulon Bradley, in 1844. Said lot contains ninety- four acres, more or less	One dollar and thirteen cents	1 13
NO. 15, R. 6, W. E. L. S., part of, being lot 9 in the west part of said township, according to a survey and plan of said town- ship made and returned to the Land Office of the State of Maine by Zebulon Bradley, in 1844. Said lot contains one hun- dred seven acres, more or less	One dollar and twenty-eight cents	1 28
NO. 15. R. 6, W. E. L. S., part of, being lot 8 in the west half of said township, according to a survey and plan of said town- ship made and returned to the Land Office of the State of Maine by Zebulon Bradley, in 1844. Said lot contains fifty- seven acres, more or less	Sixty-eight cents	68
NO. 15. R. 6; W. E. L. S., part of, being lot 7 in the west half of said township, according to a survey and plan of said town- ship made and returned to the Land Office of the State of Maine by Zebulon Bradley, In 1844. Said lot contains ninety- two acres, more or less	One dollar and ten cents	1 10
NO. 15, R. 6, W. E. L. S., part of, being lot 6 in the west half of said township, according to a survey and plan of said town- ship made and returned to the Land Office of the State of Maine by Zebulon Bradley, in 1844. Said lot contains eighty acres, more or less	Ninety-six cents	96
of said township, according to a survey and plan of said town- ship made and returned to the Land Office of the State of Maine by Zebulon Bradley, in 1844. Said lot contains one hun- dred seven acres, more or less	One dollar and twenty-eight cents	1 28

Townships.	Tax.	
T. NO. 15. R. 6, W. E. L. S., part of, being lot 17 in the west part of said township, according to a survey and plan of said town- ship made and returned to the Land Office of the State of Maine by Zebulon Bradley in 1844. Said lot contains one hun- dred twelve acres, more or less	One dollar and thirty-four cents	. 1 34
T. NO. 15, R. 6, W. E. L. S., part of, being lot 19, in the west part of said township, according to a survey and plan of said town- ship made and returned to the Land Office of the State of Maine by Zebulon Bradley, in 1844. Said lot contains seventy- two acres, more or less	Eighty-six cents	86
T. NO. 15, R. 6, W. E. L. S., part of, being lot 21, in the west half of said township, according to a survey and plan of said town- ship made and returned to the Land Office of the State of Maine by Zebulon Bradley, in 1844. Said lot contains thirty-two acres, more or less.	Thirty-eight cents	3 8
T. NO. 15, R. 6, W. E. L. S., part of, being lot 23, in the west part of said township, according to a survey and plan of said town- ship made and returned to the Land Office of the State of Maine by Zebulon Bradley, in 1844. Said lot contains one hun- dred acres, more or less.	One dollar and twenty cents	1 20
T. NO. 15. R. 6, W. E. L. S., part of, being lot 24, in the west half of said township, according to a survey and plan of said town- ship made and returned to the Land Office of the State of Maine by Zebulon Bradley, in 1844. Said lot contains ninety- eight acres, more or less	One dollar and eighteen cents	1 18
T. NO. 15. R. 6, W. E. L. S., part of, being lot 25, in the west half of said township, according to a survey and plan of said town- ship made and returned to the Land Office of the State of Maine by Zebulon Bradley, in 1844. Said lot contains ninety- eight acres. more or less	One dollar and eighteen cents	1 18
	one donar and opproon contraction and and and	1 40 .

T. NO. 16, R. 6, W. E. L. S., in common and undivided, according to a survey and plan of said township made and returned to the Land Office of the State of Maine by J. & J. C. Norris, in 1826. Said township is reputed to be owned by D. Pingree, et als, and contains, exclusive of Public Lot, twenty-two thousand eighty acres, more or less	One hundred thirty-two dollars and forty-eight cents	132 48
T. NO. 9 ,R. 7, W. E. L. S., in common and undivided, according to a survey and plan of said township made and returned to the Land Office of the State of Maine by J. & J. C. Norris, in 1826. Said township is reputed to be owned by David Pingree, et als, and contains, exclusive of Public Lot, twenty-two thou- sand eighty acres, more or less	Two hundred ninety-eight dollars and eight cents	298 08
T. NO. 10, R. 7, W. E. L. S., in common and undivided, according to a survey and plan of said township made and returned to the Land Office of the State of Maine by J. & J. C. Norris, in 1826. Said township is reputed to be owned by David Pingree, et als, and contains, exclusive of Public Lot, twenty-two thou- sand forty acres, more or less	Two hundred ninety-seven dollars and fifty-four cents	297 54
T. NO. 11, R. 7, W. E. L. S., part of, being the east half of said township, in common and undivided, according to a survey and plan of said township made and returned to the Land Office of the State of Maine by J. & J. C. Norris, in 1326. Said east half is reputed to be owned by the Bradley Land & Lumber Co., et als, and contains, exclusive of Public Lot, eleven thousand twenty acres, more or less.	One hundred thirty-two dollars and twenty-four cents	132 24
T. NO. 11, R. 7, W. E. L. S., part of, being the west half of said township, in common and undivided, according to a survey and plan of said township made and returned to the Land Office of the State of Maine by J. &. J. C. Norris, in 1826. Said west half is reputed to be owned by David Pingree, et als, and contains, exclusive of Public Lot, eleven thousand twenty acres, more or less	One hundred thirty-two dollars and twenty-four cents	132 24
T. NO. 12. R. 7, W. E. L. S., in common and undivided, according to a survey and plan of said township made and returned to the Land Office of the State of Maine by J. & J. C. Norris, in 1826. Said township is reputed to be owned by E. G. Dunn, Jr., et als. and contains, exclusive of Public Lot, twenty-two thou- sand forty acres, more or less	Two hundred sixty-four dollars and forty-eight cents	264 43

1151 Chap. 446

1152 Снар. 446

STATE TAX.

Townships.	Tax.	
I. NO. 13, R. 7, W. E. L. S., part of, being all the pine and spruce timber which was standing on said township on December 3, 1850, and now remaining. Said pine and spruce timber is re- puted to be owned by Louise J. Sawyer	Eighty-two dollars and sixty-five cents	S 2 6 5
F. NO. 13, R. 7, W. E. L. S., in common and undivided, being the soil of said township, according to a survey and plan made and returned to the Land Office of the State of Maine by J. & J. C. Norris, in 1826, and also all the growth on said township, except the pine and spruce timber which was standing thereon Decem- ber 3, 1850, and now remaining. Said soil and other growth is reputed to be owned by F. A. Powers, et als, and contains, ex- clusive of Public Lot, twenty-two thousand forty acres, more or less	One hundred eighty-one dollars and eighty-three cents	191 83
F. NO. 14, R. 7, W. E. L. S., part of, in common and undivided, being the south half and the northeast quarter of said township, according to a survey and plan of said township made and re- turned to the Land Office of the State of Maine by J. & J. C. Norris, in 1826. Said three-quarters is reputed to be owned by J. P. Bass, et als, and contains, exclusive of Public Lot, sixteen thousand five hundred acres, more or less	Two hundred twenty-two dollars and seventy-five cents	222 75
C. NO. 14, R. 7, W. E. L. S., part of, in common and undivided, being the northwest quarter of said township, according to a survey and plan of said township made and returned to the Land Office of the State of Maine by J. & J. C. Norris, in 1826. Said quarter is reputed to be owned by the Jenness Land Co., et als, and contains, exclusive of Public Lot, five thousand five hundred forty acres, more or less	Oue hundred thirty-four dollars and seventy-nine cents	134 79
IILL PLANTATION, (formerly T. No. 15, R. 7, W. E. L. S.), according to a survey and plan of said township made by F. G. Quincy in 1896, containing twenty-two thousand eighty acres, more or less	Two hundred sixty-four dollars and ninety-six cents	264 96

T. NO. 9, R. 8, W. E. L. S., in common and undivided, according to a survey and plan of said township made and returned to the Land Office of the State of Maine by Isaac S. Small, in 1848. Said township is reputed to be owned by D. Pingree, et als, and contains, exclusive of Public Lot, twenty-one thousand six hun- dred ninety-two acres, more or less	Two hundred sixty dollars and thirty cents	260 30
T. NO. 10, R. 8, W. E. L. S., in common and undivided, according to a survey and plan of said township made and returned to the Land Office of the State of Maine by Isaac S. Small, in 1848. Said township is reputed to be owned by S. H. Blake estate, et als, and contains, exclusive of Public Lot, twenty-two thousand six hundred sixteen acres, more or less	Two hundred seventy-one dollars and thirty-nine cents	271 39
T. NO. 11, R. 8, W. E. L. S., in common and undivided, according to a survey and plan of said township made and returned to the Land Office of the State of Maine by Isaac S. Small, in 1848. Said township is reputed to be owned by D. Pingree, et als, and contains, exclusive of Public Lot, twenty-two thousand five hundred sixty acres, more or less	Two hundred seventy dollars and seventy-two cents	27 0 72
T. NO. 12, R. S. W. E. L. S., in common and undivided, according to a survey and plan of said township made and returned to the Land Office of the State of Maine by Isaac S. Small, in 1848. Said township is reputed to be owned by the William B. Hay- ford estate, et als, and contains, exclusive of Public Lot, twenty- two thousand six hundred seventy-nine acres, more or less	Two hundred seventy-two dollars and fifteen cents	272 15
T. NO. 13, R. 8, W. E. L. S., in common and undivided, according to a survey and plan of said township made and returned to the Land Office of the State of Maine by Isaac S. Small, in 1848. Said township is reputed to be owned by D. Pingree, et als, and contains. exclusive of Public Lot, twenty-two thousand five hun- dred eighty-two acres, more or less	Two hundred fifty-four dollars and five cents	254 05
T. NO. 14, R. 8, W. E. L. S., in common and undivided, according to a survey and plan of said township made and returned to the Land Office of the State of Maine by Isaac S. Small, in 1848. Said township is reputed to be owned by the Jenness Land Co., et als, and contains, exclusive of Public Lot, twenty-two thou- sand thirty-four acres, more or less	Two hundred sixty-four dollars and forty-one cents	264 41

.

٠

.

٠

٠

STATE TAX.

Спар. 446 1153

AROOSTOOK COUNTY WILD LANDS-Continued.

Townships.	. Tax.	
C. NO. 15, R. 8, W. E. L. S., part of, being the north half of said township, in common and undivided, according to a survey and plan of said township made and returned to the Land Office of the State of Maine by Isaac S. Small, in 1848. Said north half is reputed to be owned by J. P. Bass, et als, and contains, exclu- sive of Public Lot, ten thousand four hundred eighteen acres, more or less	One hundred one dollars and fifty-eight cents	101 58
NO. 15, R. 8, W. E. L. S., part of, being the south half of said township, in common and undivided, according to a survey and plan of said township made and returned to the Land Office of the State of Maine by Isaac S. Small, in 1848. Said south half is reputed to be owned by the estate of Geo. and Heirs of I. Stet- son and contains, exclusive of Public Lot, ten thousand four hundred eighteen acres, more or less	One hundred one dollars and fifty-eight cents	101 58
. NO. 16, R. 8, W. E. L. S., in common and undivided, according to a survey and plan of said township made and returned to the Land Office of the State of Maine by Isaac S. Small, et al, in 1843. Said township is reputed to be owned by the William B. Hayford estate, et als, and contains, exclusive of Public Lot, twenty-two thousand four hundred forty-seven acres, more or less	Two hundred eighteen dollars and eighty-six cents	218 86
. NO. 11, R. 9, W. E. L. S., according to a survey and plan of said township made and returned to the Land Office of the State of Maine by Small & Barker, in 1848. Said township is reputed to be owned by S. H. Blake estate, et als, in common and un- divided, and contains, exclusive of Public Lot, twenty-three thousand sixty-six acres, more or less	Two hundred forty-two dollars and nineteen cents	24 2 19
NO. 12, R. 9, W. E. L. S., in common and undivided, according to a survey and plan of said township made and returned to the Land Office of the State of Maine by Small & Barker, in 1848. Said township is reputed to be owned by D. Pingree, et als, and contains, exclusive of Public Lot, twenty-two thousand six hun- dred two acres, more or less.	Two hundred fifty-four dollars and twenty-seven cents	254 27

STATE TAX,

T. NO. 13, R. 9, W. E. L. S., in common and undivided, according to a survey and plan of said township made and returned to the Land Office of the State of Maine by Small & Barker, in 1848. Said township is reputed to be owned by D. Pingree, et als, and contains, exclusive of Public Lot, twenty-two thousand one hun- dred twenty-three acres, more or less.	* Two hundred forty-eight dollars and eighty-eight cents	248 88
T. NO. 14, R. 9, W. E. L. S., in common and undivided, according to a survey and plan of said township made and returned to the Land Office of the State of Maine by Small & Barker, in 1848. Said township is reputed to be owned by D. Pingree, et als, and contains, exclusive of Public Lot, twenty-one thousand seven hundred sixty-four acres, more or less	One hundred ninety-five dollars and eighty-eight cents	195 88
T. NO. 15. R. 9, W. E. L. S., in common and undivided, according to a survey and plan of said township made and returned to the Land Office of the State of Maine by Small & Barker, in 1848. Said township is reputed to be owned by D. Pingree, et als, and contains, exclusive of Public Lot, twenty thousand nine hun- dred sixty-seven acres, more or less.	One hundred eighty-eight dollars and seventy cents	188 70
T. NO. 16, R. 9, W. E. L. S., in common and undivided, according to a survey and plan of said township made and returned to the Land Office of the State of Maine by Isaac S. Small, in 1848. Said township is reputed to be owned by D. Pingree, et als, and contains, exclusive of Public Lot, twenty-two thousand three hundred forty acres, more or less.	Two hundred seventeen dollars and eighty-one cents	217 81
T. NO. 11, R. 10, W. E. L. S., in common and undivided, according to a survey and plan of said township made and returned to the Land Office of the State of Maine by Small & Barker, in 1848. Said township is reputed to be owned by the Henry F. Eaton estate, et als, and contains, exclusive of Public Lot, twenty-four thousand one hundred fifty-five acres, more or less	Two hundred eighty-nine dollars and eighty-six cents	289 86
T. NO. 12, E. 10, W. E. L. S., in common and undivided, according to a survey and plan of said township made and returned to the Land Office of the State of Maine by Small & Barker, in 1848. Said township is reputed to be owned by the E. G. Dunn estate, et als, and contains, exclusive of Public Lot, twenty-three thou- sand six hundred thirty-two acres, more or less	Two hundred forty-eight dollars and fourteen cents	248 14

11

AX.

1155 Снар. 446

.

.

AROOSTOOK COUNT	Y WILD LANDS-Continued.	
Townships.	Tax.	
T. NO. 13, R. 10, W. E. L. S., in common and undivided, according to a survey and plan of said township made and returned to the Land Office of the State of Maine by Small & Barker, in 1848. Said township is reputed to be owned by the Henry F. Eaton estate, et als, and contains, exclusive of Public Lot, twenty- two thousand nine hundred ninety-four acres, more or less	Two hundred six dollars and ninety-five cents	306 95
T. NO. 14, R. 10, W. E. L. S., in common and undivided, according to a survey and plan of said township made and returned to the Land Office of the State of Maine by Isaac S. Small, in 1848. Said township is reputed to be owned by the Wm. B. Hayford estate, et als, and contains, exclusive of Public Lot, twenty-two thousand six hundred thirty-four acres, more or less	Two hundred three dollars and seventy-one cents	203 71
T. NO. 15, R. 10, W. E. L. S., in common and undivided, according to a survey and plan of said township made and returned to the Land Office of the State of Maine by Isaac S. Small, in 1848. Said township is reputed to be owned by D. Pingree, et als, and contains, exclusive of Public Lot, twenty-two thousand two hun- dred five acres, more or less	One hundred eighty-three dollars and nineteen cents	183 19
ALLEGASH PLANTATION, part of, being that part of said plantation formerly comprised in T. No. 16, R. 10, W. E. L. S., according to a survey and plan of said township made by Isaac S. Small, in 1845. Said part of said plantation contains nineteen thousand nine hundred fifty-five acres, more or less	One hundred forty-nine dollars and sixty-six cents	149 66
ALLEGASH PLANTATION, part of, being that part of said plantation formerly comprised in T. No. 17, R. 10, W. E. L. S., according to a survey and plan of said township made by Isaac S. Small, in 1845. Said part of said plantation contains twelve thousand three hundred twenty acres, more or less	Ninety-two dollars and forty cents	92 ±0
ALLEGASH FLANTATION, part of, being that part of said plantation formerly comprised in T. No. 16, R. 11, W. E. L. S., according to a survey and plan of said township made by Isaac S. Small, in 1845. Said part of said plantation contains twenty- one thousand five hundred seventy-one acres, more or less	One hundred forty-five dollars and sixty-one cents	1 4 5 61

· ·	
One hundred sixty-four dollars and seven cents	164 07
Two hundred three dollars and fifty-four cents	203 54
Two hundred forty-eight dollars and fifty cents	248 50
Two hundred thirty-three dollars and eighty-one cents	233 51
Two hundred dollars and thirty cents	200 30
One hundred one dollars and thirty cents	
	Two hundred three dollars and fifty-four cents Two hundred forty-eight dollars and fifty cents Two hundred thirty-three dollars and eighty-one cents

1157 Снар. 446

& .

1158 Снар. 446

AROOSTOOK COUNTY WILD LANDS-Continued.

- 25

.

Townships.	Tax.	
NO. 14, R. 11, W. E. L. S., part of, being the south half of said township, in common and undivided, according to a survey and plan of said township made and returned to the Land Office of the State of Maine by Small & Barker, in 1848. Said south half is reputed to be owned by D. Pingree, et als, and contains, ex- clusive of Public Lot, eleven thousand two hundred fifty-six acres, more or less.	One hundred one dollars and thirty-one cents	101 32
C. NO. 15, R. 11, W. E. L. S., part of, being the north half of said township, in common and undivided, according to a surrey and plan of said township made and returned to the Land Office of the State of Maine by Isaac S. Small, et al, in 1843. Said north half is reputed to be owned by D. Pingree, et als, and contains, exclusive of Public Lot, ten thousand nine hundred forty-seven acres, more or less	Ninety dollars and thirty-one cents	90 31
C. NO. 15, R. 11, W. E. L. S., part of, being the south half of said township, in common and undivided, with the exception of 695 acres granted by the State of Maine to the Allegash Dam Co. under Chapter 448 of the Private Laws of 1851, according to a survey and plan of said township made and returned to the Land Office of the State of Maine by Isaac S. Small, et al, in 1848. Said south half is reputed to be owned by T. U. Coe, et als, and contains, exclusive of Public Lot, ten thousand two hundred fifty-two acres, more or less	Eighty-four dollars and fifty-eight cents	84 58
C. NO. 15, R. 11, W. E. L. S., part of, being section Letter A, in the south half of said township, containing 695 acres and being the same tract of land that was granted by the State of Maine to the Allegash Dam Co. under Chapter 448 of the Private Laws of 1851, according to a survey and plan of said section made and returned to the Land Office of the State of Maine by John S. Webber, in 1849, and recorded in plan book 3 B, at page 33. Said section is reputed to be owned by the Maine Central Railroad Co. and contains six hundred ninety-five acres, more or less	Eight dollars and thirty-four cents	8 34

STATE TAX.

- T. NO. 18, R. 11, W. E. L. S., in common and undivided according to a survey and plan of said township made and returned to the Land Office of the State of Maine by Small & Barker, in 1845. Said township is reputed to be owned by D. Pingree, et als, and contains, exclusive of Public Lot, twenty-two thousand one hundred thirty-nine acres, more or less_____
- T. NO. 19, R. 11, W. E. L. S., in common and undivided, according to a survey and plan of said township made and returned to the Land Office of the State of Maine by Small & Barker, in 1845. Said township is reputed to be owned by D. Pingree, et als, and contains, exclusive of Public Lot, twenty-six thousand four hundred thirty-three acres, more or less
- T. NO. 11, R. 12, W. E. L. S., in common and undivided, according to a survey and plan of said township made and returned to the Land Office of the State of Maine by Noah Barker, in 1847. Said township is reputed to be owned by the American Realty Co., et als, and contains, exclusive of Public Lot, twenty-two thousand two hundred fifteen acres, more or less
- T. NO. 12, R. 12, W. E. L. S., in common and undivided, according to a survey and plan of said township made and returned to the Land Office of the State of Maine by Noah Barker, in 1847. Said township is reputed to be owned by the S. F. Hersey estate, et als, and contains, exclusive of Public Lot, twenty-two thousand two hundred ninety-eight acres, more or less_____
- T. NO. 13, R. 12, W. E. L. S., in common and undivided, according to a survey and plan of said township made and returned to the Land Office of the State of Maine by Noah Barker, in 1847. Said township is reputed to be owned by the S. P. Strickland estate, et als, and contains, exclusive of Public Lot, twenty-two thousand two hundred fifty acres, more or less_____
- T. NO. 14, R. 12, W. E. L. S., in common and undivided, according to a survey and plan of said township made and returned to the Land Office of the State of Maine by Small & Barker, in 1848. Said township is reputed to be owned by the Jenness Land Co., et als, and contains, exclusive of Public Lot, twenty-two thousand one hundred eighty-two acres, more or less-----

One hundred ninety-nine dollars and twenty-six cents	199 26
Two hundred eighteen dollars and seven cents	218 07
Two hundred thirty-three dollars and twenty-six cents	233 26
Two hundred dollars and sixty-eight cents	200 6 8
Two hundred dollars and twenty-five cents	200 25
Two hundred thirty-two dollars and ninety-one cents	232 91

Chap. 446159

1160 Снар. 446

Townships.	Tax.	
T. NO. 15. R. 12. W. E. L. S., in common and undivided, according to a survey and plan of said township made and returned to the Land Office of the State of Maine by Small & Barker, in 1848. Said township is reputed to be owned by D. Pingree, et als, and contains, exclusive of Public Lot, twenty-one thousand four hun- dred eighty-four acres, more or less	One hundred ninety-three dollars and thirty-six cents	193 36
T. NO. 16, R. 12, W. E. L. S., in common and undivided, according to a survey and plan of said township made and returned to the Land Office of the State of Maine by Small & Barker, in 1845. Said township is reputed to be owned by D. Pingree, et als, and contains, exclusive of Public Lot, twenty-one thousand nine hun- dred seventeen acres, more or less	Two hundred seven dollars and ninety-four cents	207 94
I. NO. 17, R. 12, W. E. L. S., in common and undivided, according to a survey and plan of said township made and returned to the Land Office of the State of Maine by Small & Barker, in 1845. Said township is reputed to be owned by D. Pingree, et als, and contains, exclusive of Public Lot, twenty-two thousand thirty- seven acres, more or less	One hundred ninety-eight dollars and thirty-three cents	19 3 3 3
T. NO. 18, R. 12, W. E. L. S., part of, being the northeast quarter, in common and undivided, according to a survey and plan of said township made and returned to the Land Office of the State of Maine by Small & Barker, in 1845. Said quarter is reputed to be owned by D. Pingree, et als, and contains, exclusive of Public Lot, five thousand six hundred fifty-eight acres, more or less	Fifty dollars and ninety-two cents	50 92
T. NO. 18. R. 12, W. E. L. S., part of, being the southeast quarter, according to a survey and plan of said township made and re- turned to the Land Office of the State of Maine by Small & Barker, in 1845. Said quarter is reputed to be owned by the Isaac M. Bragg estate and contains, exclusive of Public Lot, five thousand six hundred fifty-eight acres, more or less	Fifty dollars and ninety-two cents	5 0 92

,		
T. NO. 13. R. 12, W. E. L. S., part of, being the west half of said township, in common and undivided, according to a survey and plan of said township made and returned to the Land Office of the State of Maine by Small & Barker, in 1845. Said west half township is reputed to be owned by D. Pingree, et als, and con- tains, exclusive of Public Lot, ten thousand eight hundred six- teen acres, more or less	Ninety-seven dollars and thirty-four cents	97 34
T. NO. 19, R. 12, W. E. L. S., according to a survey and plan of said township made and returned to the Land Office of the State of Maine by Small & Barker, in 1845. Said township is reputed to be owned by W. W. Thomas, Jr., and contains, exclusive of Public Lot, twenty-five thousand eight hundred thirty-three acres, more or less	Two hundred thirty-two dollars and fifty cents	232 50
T. NO. 20, RANGES 11 AND 12, W. E. L. S., in common and un- divided, according to a survey and plan of said township made and returned to the Land Office of the State of Maine by Small & Barker, in 1845. Said township is reputed to be owned by David Pingree, et als, and contains, exclusive of Public Lot, thirty-four thousand nine hundred thirty-eight acres, more or less	Three hundred fourteen dollars and forty-four cents	314 44
T. NO. 11, R. 13, W. E. L. S., in common and undivided, according to a survey and plan of said township made and returned to the Land Office of the State of Maine by Noah Barker, in 1847. Said township is reputed to be owned by the American Realty Co., et als, and contains, exclusive of Public Lot, twenty-two thousand two hundred eighteen acres, more or less	Two hundred thirty-three dollars and twenty-nine cents	. 233 29
T. NO. 12, R. 13, W. E. L. S., in common and undivided, according to a survey and plan of said township made and returned to the Land Office of the State of Maine by Noah Barker, in 1847. Said township is reputed to be owned by the Harriet S. Gris- wold estate, et als, and contains, exclusive of Public Lot, twenty- two thousand one hundred thirty-seven acres, more or less	Two hundred fifteen dollars and eighty-four cents	215 84
T. NO. 13, R. 13, W. E. L. S., in common and undivided, according to a survey and plan of said township made and returned to the Land Office of the State of Maine by Noah Barker, in 1847. Said township is reputed to be owned by the Harriet S. Gris- wold estate, et als, and contains, exclusive of Public Lot, twenty- two thousand two hundred twenty-six acres, more or less	Two hundred thirty-three dollars and thirty-seven cents	233 37

AROOSTOOK COUNTY WILD LANDS-Continued.

.

Townships.	. Tax.	
T. NO. 14. R. 13. W. E. L. S., in common and undivided, according to a survey and plan of said township made and returned to the Land Office of the State of Maine by Small & Barker, in 1845. Said township is reputed to be owned by D. Pingree, et als, and contains, exclusive of Public Lot, twenty-two thousand ninety- six acres, more or less	One hundred ninety-eight dollars and eighty-six cents	198 86
T. NO. 15, R. 13, W. E. L. S., in common and undivided, according to a survey and plan of said township made and returned to the Land Office of the State of Maine by Isaac S. Small, in 1845. Said township is reputed to be owned by D. Pingree, et als, and contains, exclusive of Public Lot, twenty-two thousand acres, more or less	One hundred ninety-eight dollars	298 0 0
T. NO. 16, R. 13, W. E. L. S., in common and undivided, according to a survey and plan of said township made and returned to the Land Office of the State of Maine by Small & Barker, in 1845. Said township is reputed to be owned by D. Pingree, et als, and contains, exclusive of Public Lot, twenty-two thousand thirty- eight acres, more or less	One hundred ninety-eight dollars and thirty-four cents	1 98 3 4
T. NO. 17, R. 13, W. E. L. S., in common and undivided, according to a survey and plan of said township made and returned to the Land Office of the State of Maine by Small & Barker, in 1845. Said township is reputed to be owned by D. Pingree, et als, and contains, exclusive of Public Lot, twenty-two thousand two hun- dred ninety-nine acres, more or less.	One hundred eighty-three dollars and ninety-seven cents	183 97
T. NO. 13, R. 13, W. E. L. S., in common and undivided, according to a survey and plan of said township made and returned to the Land Office of the State of Maine by Small & Barker, in 1845. Said township is reputed to be owned by D. Pingree, et als, and contains, exclusive of Public Lot, twenty thousand fifty-one acres, more or less.	One hundred sixty-five dollars and forty-two cents	165 42

8

T. NO. 11, R. 14, W. E. L. S., in common and undivided, according to a survey and plan of said township made and returned to the Land Office of the State of Maine by Small & Barker, in 1848. Said township is reputed to be owned by T. U. Coe, et als, and contains, exclusive of Public Lot, twenty-one thousand nine hundred eighty-nine acres, more or less.	Two hundred thirty dollars and eighty-nine cents	230 89
T. NO. 12, R. 14, W. E. L. S., part of, being the east half of said township, in common and undivided, according to a survey and plan of said township made and returned to the Land Office of the State of Maine by Small & Barker, in 1848. Said east half is reputed to be owned by E. & I. K. Stetson, et als, and contains, exclusive of Public Lot, eleven thousand one hundred eleven acres, more or less	Ninety-nine dollars and ninety-nine cents	99 99
C. NO. 12, R. 14, W. E. L. S., part of, being the west half of said township, in common and undivided, according to a survey and plan of said township made and returned to the Land Office of the State of Maine by Small & Barker, in 1848. Said west half is reputed to be owned by D. Pingree, et als, and contains, ex- clusive of Public Lot, eleven thousand one hundred eleven acres, more or less	Ninety-one dollars and sixty-seven cents	91 67
NO. 13, R. 14, W. E. L. S., in common and undivided, according to a survey and plan of said township made and returned to the Land Office of the State of Maine by Small & Barker, in 1848. Said township is reputed to be owned by the E. G. Dunn estate, et als, and contains, exclusive of Public Lot, twenty-two thousand three hundred ninety-six acres, more or less	Two hundred one dollars and fifty-six cents	201 56
NO. 14, R. 14, W. E. L. S., in common and undivided, according to a survey and plan of said township made and returned to the Land Office of the State of Maine by Small & Barker, in 1848. Said township is reputed to be owned by the E. G. Dunn estate, et als, and contains, exclusive of Public Lot, twenty-one thousand seven hundred fifty-one acres, more or less	Two hundred twenty-eight dollars and thirty-nine cents	228 39
. NO. 15, R. 14, W. E. L. S., in common and undivided. according to a survey and plan of said township made and returned to the Land Office of the State of Maine by Small & Barker, in 1848. Said township is reputed to be owned by the E. G. Dunn estate, et als, and contains. exclusive of Public Lot, twenty-one thou- sand nine hundred forty-five acres, more or less	One hundred ninety-seven dollars and fifty cents	197 50

~

Townships.	Tax.	
2. NO. 16, R. 14, W. E. L. S., in common and undivided, according to a survey and plan of said township made and returned to the Land Office of the State of Maine by Small & Barker, in 1845. Said township is reputed to be owned by D. Pingree, et als, and contains, exclusive of Public Lot, twenty-eight thousand five hundred nineteen acres, more or less	Two hundred thirty-five dollars and twenty-eight cents	23 5 2 3
NO. 17, R. 14, W. E. L. S., in common and undivided, according to a survey and plan of said township made and returned to the Land Office of the State of Maine by Small & Barker, in 1845. Said township is reputed to be owned by D. Pingree, et als, and contains, exclusive of Public Lot, thirteen thousand two hun- dred sixty-five acres, more or less	Ninety-nine dollars and forty-nine cents	99 49
C. NO. 11, R. 15, W. E. L. S., part of, being the east half of said township, in common and undivided, according to a survey and plan of said township made and returned to the Land Office of the State of Maine by Small & Barker, in 1848. Said half town- ship is reputed to be owned by the S. F. Hersey estate, et als, and contains, exclusive of Public Lot, eleven thousand thirty- six acres, more or less	Ninety-nine dollars and thirty-two cents	99 32
C. NO. 11, R. 15, W. E. L. S., part of, being the west half of said township, in common and undivided, according to a survey and plan of said township made and returned to the Land Office of the State of Maine by Small & Barker, in 1848. Said west half is reputed to be owned by D. Pingree, et als, and contains, ex- clusive of Public Lot, eleven thousand thirty-six acres, more or less	Ninety-nine dollars and thirty-two cents	99 32
NO. 12, R. 15, W. E. L. S., in common and undivided, according to a survey and plan of said township made and returned to the Land Office of the State of Maine by Small & Barker, in 1848. Said township is reputed to be owned by D. Pingree, et als, and contains, exclusive of Public Lot, twenty-two thousand eighty- seven acres, more or less	One hundred sixty-five dollars and sixty-five cents	165 65

Снар. 446 1164

STATE TAX.

Two hundred dollars and thirty-four cents	200-34
One hundred minety-one dollars and ninety-one cents	191 01
One hundred ninety-four dollars and fifty-four cents	194 54
Forty-one dollars and thirty-three cents	41 33
Forty-one dollars and thirty-three cents	41 33
Eighty-two dollars and sixty-five cents	82 65
	One hundred ninety-one dollars and ninety-one cents One hundred ninety-four dollars and fifty-four cents Forty-one dollars and thirty-three cents Forty-one dollars and thirty-three cents

-

AROOSTOOK COUNTY WILD LANDS-Concluded.

.

Townships.	Tax.	
2. NO. 12, K. 16, W. E. L. S., in common and undivided, according to a survey and plan of said township made and returned to the Land Office of the State of Maine by Small & Barker, in 1850. Said township is reputed to be owned by the Henry F. Eaton heirs, et als, and contains, exclusive of Public Lot, twenty-two thousand thirty-eight acres, more or less	One hundred sixty-five dollars and twenty-nine cents	165 29
NO. 13, R. 16, W. E. L. S., in common and undivided, according to a survey and plan of said township made and returned to the Land Office of the State of Maine by Small & Barker, in 1850. Said township is reputed to be owned by the heirs of Rufus Mansur, et als, and contains, exclusive of Public Lot, thirty thousand nine hundred twenty-eight acres, more or less	Two hundred seventy-eight dollars and thirty-five cents	2 78 3 5
NO. 14, R. 16, W. E. L. S., in common and undivided, according to a survey and plan of said township made and returned to the Land Office of the State of Maine by Small & Barker, in 1850. Said township is reputed to be owned by D. Pingree, et als, and contains, exclusive of Public Lot, fourteen thousand seven hun- dred forty-seven acres, more or less	One hundred ten dollars and sixty cents	110 6 0
NO. 11, R. 17, W. E. L. S., part of, not including the Powers Gore, so called, in common and undivided, according to a survey and plan of said township made and returned to the Land Office of the State of Maine by Small & Barker, in 1850. Said township, with the exception noted, is reputed to be owned by John M. Oak, et als, and contains twenty-three thousand four hundred twenty-seven acres, more or less	One hundred seventy-five dollars and seventy cents	175 70
2. NO. 11, R. 17, W. E. L. S., part of, known as the Powers Gore, in common and undivided, according to a survey and plan of said township made and returned to the Land Office of the State of Maine by Small & Barker, In 1850. Said gore is reputed to be owned by the American Realty Co., et als, and contains, exclusive of Public Lot, six thousand six hundred seventy-one acres, more or less.	Fifty dollars and three cents	50 83

area sevency acres, i	mon and undivided, accord vnship made and returned ine by Small & Barker, nn ned by the E. G. Dunn est Public Lot, twenty-two th more or less	Twenty-se	red seventy-two dollars and even thousand six hundred	seventy-five dollars	172 28
 		and twe	enty-six cents		\$27,675 26
			4		
				-	

.

11 52 12 96

STATE TAX.

AROOSTOOK COUNTY PUBLIC LANDS.

Tax.
Four dollars and thirty-four cents
Two dollars and seventy-eight cents
Thirteen dollars and fifty cents
Fourteen dollars and twenty-three cents
Ten dollars and fifty cents
Six dollars and five cents
Eleven dollars and fifty-two cents
Twelve dollars and ninety-six cents
Thirteen dollars and fifty cents
Eighteen dollars
Eight dollars and twenty-five cents
Twelve dollars and seventy-five cents
Eleven dollars and fifty-two cents
Twelve dollars
Fifteen dollars
Eight dollars and twenty-five cents
Thirteen dollars and fifty cents
Twelve dollars and thirty-eight cents
Seven dollars and fifty cents

	No. 16, R. 4, W. E. L. S	Twelve dollars	12 00
	No. 17, R. 4, W. E. L. S.	Five dollars and sixty-three cents	5 63
	No. 1, R. 5, W. E. L. S	Ten dollars and eight cents	10 OS
7	No. 7, R. 5, W. E. L. S	Eleven dollars and fifty-two cents	11 52
4	No. 8, R. 5, W. E. L. S	Twelve dollars	12 00
	No. 9, R. 5, W. E. L. S	Seven dollars and fifty cents	7 50
	No. 13, R. 5, W. E. L. S	Eight dollars and sixty-four cents	8 61
	No. 14, R. 5, W. E. L. S	Twelve dollars	12 00
	No. 15, R. 5, W. E. L. S	Twelve dollars	12 00
	No. 16, R. 5, W. E. L. S	Five dollars and twenty-five cents	5 25
	No. 17, R. 5, W. E. L. S.	Four dollars and fifty cents	4 50
	No. 10, R. 6, W. E. L. S	Eight dollars and sixty-four cents	8 64
	No. 14, R. 6, W. E. L. S	Ten dollars and eight cents	10 08
	No. 15, R. 6, W. E. L. S	Ten dollars and fifty cents	10 50
	No. 16 R. 6, W. E. L. S	Four dollars and fifty cents	4 50
	No. 9, R. 7, W. E. L. S	Twelve dollars	12 00
	No. 10, R. 7, W. E. L. S	Twelve dollars	12 00
	No. 11, R. 7, W. E. L. S	Ten dollars and fifty cents	10 50
	No. 12, R. 7, W. E. L. S	Ten dollars and fifty cents	10 50
	No. 13, R. 7, W. E. L. S	Ten dollars and fifty cents	10 50
	No. 14, R. 7, W. E. L. S	Twelve dollars	12 00
	No. 9, R. 8, W. E. L. S.	Ten dollars and fifty cents	10 50
	No. 10, R. 8, W. E. L. S	Ten dollars and fifty cents	10 50

Townships.	Tax.	1
No. 11, R. 8, W. E. L. S	Ten dollars and fifty cents	10 50
No. 12, R. 8, W. E. L. S	Ten dollars and fifty cents	10 50
No. 13, R. 8, W. E. L. S	Nine dollars and seventy-five cents	9 75
No. 14, R. 8, W. E. L. S	Ten dollars and fifty cents	10 50
No. 15, R. 8, W. E. L. S	Eight dollars and twenty-five cents	8 25
No. 16, R. 8, W. E. L. S	Eight dollars and twenty-five cents	8 25
No. 11, R. 9, W. E. L. S	Nine dollars	9 00
No. 12, R. 9, W. E. L. S	Nine dollars and seventy-five cents	9 75
No. 13, R. 9, W. E. L. S	Nine dollars and seventy-five cents	9 75
No. 14, R. 9, W. E. L. S	Seven dollars and fifty cents	7 50
No. 15, R. 9, W. E. L. S	Seven dollars and fifty cents	7 55
No. 16, R. 9, W. E. L. S	Eight dollars and twenty-five cents	8 25
No. 11, R. 10, W. E. L. S	Ten dollars and fifty cents	10 50
No. 12, R. 10, W. E. L. S	Nine dollars	9 00
No. 13, R. 10, W. E. L. S.	Seven dollars and fifty cents	7 50
No. 14, R. 10, W. E. L. S	Seven dollars and fifty cents	7 50
No. 15, R. 10, W. E. L. S.	Six dollars and seventy-five cents	6 75
No. 18, R. 10, W. E. L. S	Seven dollars and fifty cents	7 50
No. 11, R. 11, W. E. L. S.	Nine dollars and seventy-five cents	9 75

AROOSTOOK COUNTY PUBLIC LANDS-Continued.

	ſ
No. 12, R. 11, W. E. L. S	Nine dollars
No. 13, R. 11, W. E. L. S	Five dollars and sixty-three cents
No. 14, R. 11, W. E. L. S	Seven dollars and fifty cents
No. 15, R. 11, W. E. L. S	Six dollars and seventy-five cents
No. 18, R. 11, W. E. L. S	Seven dollars and fifty cents
No. 19, R. 11, W. E. L. S	Seven dollars and fifty-nine cents
No. 20, R. 11 & 12, W. E. L. S	Nine dollars and thirty-eight cents
No. 11, R. 12, W. E. L. S	Nine dollars
No. 12, R. 12, W. E. L. S.	Seven dollars and fifty cents
No. 13, R. 12, W. E. L. S	Seven dollars and fifty cents
No. 14, R. 12, W. E. L. S	Nine dollars
No. 15, R. 12, W. E. L. S	Seven dollars and fifty cents
No. 16, R. 12, W. E. L. S	Five dollars and twenty-five cents
No. 17, R. 12, W. E. L. S	Seven dollars and fifty cents
No. 18, R. 12, W. E. L. S	Seven dollars and fifty cents
No. 19, R. 12, W. E. L. S	Seven dollars and fifty cents
No. 11, R. 13, W. E. L. S	Nine dollars
No. 12, R. 13, W. E. L. S	Eight dollars and twenty-five cents
No. 13, R. 13, W. E. L. S.	Nine dollars
No. 14, R. 13, W. E. L. S	Seven dollars and fifty cents
No. 15, R. 13, W. E. L. S	Seven dollars and fifty cents
No. 16, R. 13, W. E. L. S.	Seven dollars and fifty cents
No. 17, R. 13, W. E. L. S	Six dollars and seventy-five cents

Townships.	Tax.	
No. 18, R. 13, W. E. L. S	Six dollars and seventy-five cents	6 75
No. 11, R. 14, W. E. L. S	Nine dollars	9 00
No. 12, R. 14, W. E. L. S	Seven dollars and fifty cents	7 50
No. 13, R. 14, W. E. L. S	Seven dollars and fifty cents	7 50
No. 14, R. 14, W. E. L. S	Nine dollars	9 00
No. 15, R. 14, W. E. L. S	Six dollars and ninety cents	6 90
No. 16, R. 14, W. E. L. S	Seven dollars and eighty-seven cents	787
No. 17, R. 14, W. E. L. S	Five dollars and twenty-five cents	5 25
No. 11, R. 15, W. E. L. S	Seven dollars and fifty cents	7 50
No. 12, R. 15, W. E. L. S	Six dollars	6 00
No. 13, R. 15, W. E. L. S	Seven dollars and fifty cents	7 50
No. 14, R. 15, W. E. L. S	Seven dollars and fifty cents	7 50
No. 15, R. 15, W. E. L. S	Seven dollars and fifty cents	7 50
No. 11, R. 16, W. E. L. S.	Six dollars	6 00
No. 12, R. 16, W. E. L. S	Six dollars	6 00
No. 13, R. 16, W. E. L. S	Nine dollars and thirty-seven cents	9 37
No. 14, R. 16, W. E. L. S.	Five dollars and twenty-five cents	5 25
No. 11, R. 17, W. E. L. S	One dollar and thirty-eight cents	1 38
No. 12, R. 17, W. E. L. S		6 0 0
Total	Nine hundred six dollars and seventy-two cents	\$906 72

AROOSTOOK COUNTY PUBLIC LANDS-Continued.

STATE TAX.

CUMBERLAND COUNTY.

Towns.	Tax.	
Baldwin	One thousand seventy-seven dollars and eighty-seven	\$1.077 87
Bridgton	cents Four thousand three hundred nineteen dollars and	(.)
Brunswick	eighty-three cents Eleven thousand four hundred six dollars and forty-five	4,319 83
Cape Elizabeth	cents	11,406 45
Caseo	five cents	2,656 85 851 38
Cumberland	Three thousand one dollars and sixty-one cents	3,001 61
Falmouth	Three thousand nine hundred twenty-seven dollars and eighty-three cents	3,927 83
Freeport	Four thousand twenty-five dollars and thirty cents	4,025 30
Gorham	Four thousand five hundred fifty-nine dollars and thirty-	4.559 36
Gray	six cents One thousand six hundred sixty-six dollars and eight	
Harpswell	cents Two thousand four hundred eighty dollars and fifty-	1,666 08
Harrison	seven cents One thousand three hundred fourteen dollars and eighty-	2,480 57
Naples	four cents Eight hundred twenty-five dollars and ninety-eight cents	1,314 84 825 98
-		849 98
New Gloucester	Three thousand eight hundred fifteen dollars and eighty- one cents	3,815 81
North Yarmouth	Nine hundred eighty-four dollars and thirty-nine cents	984 39
Otisfield	Seven hundred thirty-eight dollars and thirty-seven cents	738 37
Portland	One hundred sixty-four thousand five hundred forty-	
Pownal	seven dollars and forty-nine cents Seven hundred ninety-five dollars and sixty-four cents	164,547 49 795 64

.

.

STATE TAX.

CUMBERLAND COUNTY-Concluded.

Tax-	
Seven hundred forty-two dollars and fifteen cents	
Three thousand three hundred ninety-five dollars and fifty-one cents 3,395 51	
Five hundred twenty-two dollars and thirty cents 522 30	
Nine thousand one hundred seventy-two dollars and ten	
Two thousand two hundred twenty-three dollars and	
Thirteen thousand six hundred seventy-one dollars and	
twenty cents 13,671 20 Three thousand two hundred ninety-nine dollars and ninety-seven cents 3.299 97	
Four thousand four hundred sixty-four dollars and thirty-five cents 4,464 35	
Two hundred fifty thousand four hundred eighty-seven dollars and nineteen cents \$250,487 19	

FRANKLIN COUNTY.

Towns.	Tax.	
Avon	Five hundred one dollars and eighteen cents	\$501 1S
Carthage	Four hundred seventy-one dollars and forty-nine cents	471 49
Chesterville	Seven hundred sixty-three dollars and five cents	763 05
Eustis	Six hundred twenty-three dollars and fifty-nine cents	623 59
Farmington	Five thousand six hundred eighty-nine dollars and sev- enty-two cents Three hundred four dollars and fifty-two cents	$5,689 \ 72 \ 304 \ 52$
Industry	Three hundred thirty-one dollars and sixty-six cents	331 66
Jay Kingfield	Five thousand two hundred twenty-six dollars and forty- five cents One thousand one hundred twenty dollars and forty- eight cents Two hundred sixty-seven dollars and thirty-four cents	5,226 45 1,120 48 267 34
New Sharon	One thousand one hundred seventy-seven dollars and tbirty-nine cents Five hundred forty-five dollars and twenty-five cents	1,177 39 545 25
Phillips Rangeley	One thousand eight hundred thirty-three dollars and twenty-three cents Two thousand dollars and fifty-four cents	1,833 23 2,000 54
Salem	One hundred eighty-eight dollars and eighty cents	188 80
Strong	Eight hundred forty-eight dollars and ninety-two cents	84 8 92
Temple	Four hundred fifteen dollars and twenty-one cents	415 21
Weld	Seven hundred thirty-four dollars and forty-six cents	734 46
Wilton	Two thousand eight hundred fifty-six dollars and seven- ty-two cents	2,856 72
Total	Twenty-five thousand nine hundred dollars	\$25,900 00

STATE TAX.

FRANKLIN COUNTY WILD LANDS.

Townships.	Tax.	
C. NO. 4, WASHINGTON PLANTATION, so called, part of, being lot 5, in the first range of lots in said township, containing one hundred nineteen acres, more or less	Eighty cents	\$ 80
F. NO. 4, WASHINGTON PLANTATION, so called, part of, being lot 6, in the first range of lots in said township, containing one hundred eighteen acres, more or less	Eighty cents	80
r. NO. 4, WASHINGTON PLANTATION, so called, part of, being lot 7, in the first range of lots in said township, containing one hundred seventeen acres, more or less	Seventy-nine cents	79
C. NO. 4, WASHINGTON PLANTATION, so called, part of, being lot S, in the first range of lots in said township, containing one hundred sixteen acres, more or less	Seventy-eight cents	78
F. NO. 4, WASHINGTON PLANTATION, so called, part of, being lot 9, in the first range of lots in said township, containing fifty acres, more or less	Thirty-three cents	33
r. NO. 4, WASHINGTON PLANTATION, so called, part of, being lot 5, in the second range of lots in said township, containing one hundred sixty acres, more or less	One dollar and eight cents	1 08
C. NO. 4. WASHINGTON PLANTATION, so called, part of, being lot 6, in the second range of lots in said township, containing one hundred sixty acres, more or less	One dollar and eight cents	108
F. NO. 4, WASHINGTON PLANTATION, so called, part of, being lot 7, in the second range of lots in said township, containing one hundred sixty acres, more or less	One dollar and eight cents	1 08
T. NO. 4, WASHINGTON PLANTATION, so called, part of, being lot 8, in the second range of lots in said township, containing one hundred sixty acres, more or less	One dollar and eight cents	1 08

T. NO. 4, WASHINGTON PLANTATION, so called, part of, being lot 9, in the second range of lots in said township, containing one hundred sixty acres, more or less	One dollar and eight cents	1 08
T. NO. 4, WASHINGTON PLANTATION, so called, part of, being lot 10, in the second range of lots in said township, containing forty-four acres, more or less	Twenty-nine cents	29
T. NO. 4, WASHINGTON PLANTATION, so called, part of, being lot 5, in the third range of lots in said township, containing one hundred sixty acres, more or less	One dollar and eight cents	1 08
T. NO. 4, WASHINGTON PLANTATION, so called, part of, being lot 6, in the third range of lots in said township, containing one hundred sixty acres, more or less	One dollar and eight cents	1 08
T. NO. 4. WASHINGTON PLANTATION, so called, part of, being lot 7, in the third range of lots in said township, containing one hundred sixty acres, more or less	One dollar and eight cents	1 08
T. NO. 4. WASHINGTON PLANTATION, so called, part of, being lot 8, in the third range of lots in said township, containing one hundred sixty acres, more or less	One dollar and eight cents	1 0S
T. NO. 4, WASHINGTON PLANTATION, so called, part of, being lot 9, in the third range of lots in said township, containing one hundred sixty acres, more or less	One dollar and eight cents	1 08
T. NO. 4. WASHINGTON PLANTATION, so called, part of, being lot 10, in the third range of lots in said township, containing one hundred sixty acres, more or less	One dollar and eight cents	1 08
T. NO. 4, WASHINGTON PLANTATION, so called, part of, being lot 11, in the third range of lots in said township, containing twenty-eight acres, more or less	Nineteen cents	19
SANDY RIVER PLANTATION, (formerly T. No. 2, R. 1, W. B. K. P.), containing twenty-three thousand forty acres, more or less	Two hundred seventy-six dollars and forty-eight cents	276 48
RANGELEY PLANTATION, (formerly T. No. 3, R. 1, W. B. K. P.), containing thirty thousand six hundred sixty acres, more or less	Nine hundred nineteen dollars and eighty cents	: 919 80

.

STATE TAX.

1177 Снар. 446

٠

\$


. ||

STATE TAX.

FRANKLIN COUNTY WILD LANDS-Continued.

Townships.	Tax.	
NO. 4, R. 1, B. K. P., W. K. R., (Mt. Abram), part of, being a tract of land in the east part of said township, bounded and described as follows: Beginning at the southwest corner of T. No. 4, R. 2, B. K. P., W. K. R.; thence east along the south line of T. No. 4, R. 2, B. K. P., W. K. R., 6 miles to the northwest corner of the town of Kingfield; thence south along the west line of the town of Kingfield to the north line of the Public Lot 320 rods; thence east along the south line of the Public Lot 320 rods; thence east along the south line of the Public Lot 320 rods; thence south along the west line of the form of Kingfield; to the north line of the fown of Salem; thence west along the north line of the town of Salem; thence west along the north line of the town of Salem; thence in a direct line to the point begun at. Said described tract is reputed to be owned by R. L. Melcher, and contains thirteen thousand eight hundred ninety-six acres.	• Eighty-three dollars and thirty-eight cents	83 38
NO. 4, R. 1, E. K. P., W. K. R., (Mt. Abram), part of, being a tract of land in the west part of said township bounded and described as follows: Beginning at the southwest corner of T. No. 4, R. 2, B. K. P., W. K. R.; thence in a direct line to a point in the north line of the town of Salem 2 miles west of the west line of the town of Kingfield; thence west along the north line of the town of the Public Lot 320 rods; thence west along the north line of the Public Lot 320 rods; thence south along the west line of the Public Lot 320 rods; thence south along the west along the north line of the Public Lot 320 rods; thence south along the west along the north line of the Public Lot 320 rods; thence south along the west along the north line of the Farmer lot 320 rods, more or less, to the east line of the Farmer lot 220 rods, more or less, to the east line of the farmer lot 220 rods, more or less, to the east line of the town of Madrid; thence north along the east line of the town of Madrid; thence north along the east line of the town of Madrid and T. No. 1, R. 2, W. B. K. P., to the point begun at. Said described land is reputed to be owned by E. C. Burleigh, et als, and contains five thousand three	Sixty-three dollars and sixty-four cents	62 64

- T. NO. 4, R. 1, B. K. P., W. K. R., (Mt. Abram), part of, being a tract of land in the southwest part of said township, bounded and described as follows: Beginning on the east line of the town of Madrid one mile north of the north line of the town of Salem; thence north along the east line of the town of Madrid 228 rods, more or less; thence easterly along the south line of land said to be owned by E. C. Burleigh, et als, one mile; thence south 228 rods, more or less, to the north line of the town of Salem; thence west one mile, more or less, to the point begun at. Said land is reputed to be owned by one Farmer, and contains four hundred fifty-six acres, more or less.
- T. NO. 4. R. 1, B. K. P., W. K. R., (Mt. Abram), part of, being a lot of land in the southwest corner of said township, bounded and described as follows: On the north by the Farmer lot, so called; on the east and south by the town of Salem; on the west by the town of Madrid. Said lot is reputed to be owned by the J. F. Prescott estate and contains two hundred fourteen acres, more or less
- T. NO. 4. R. 2, B. K. P., W. K. R., (Crockertown), part of, being a tract of land lying in the northeast part of said township on both sides of the Carrabasset river, bounded and described as follows: Beginning on the west line of T. N. 3, R. 2, B. K. P., W. K. R., on the Carrabasset river; thence north along the said west line of T. No. 3, R. 2, B. K. P., W. K. R., 180 rods, more or less; thence west parallel to the north line of said T. No. 4, R. 2, B. K. P., W. K. R., 180 rods, more or less; thence west parallel to the north line of said T. No. 4, R. 2, B. K. P., W. K. R., 60 rods, more or less; thence southerly 500 rods, more or less; thence easterly 527 rods, more or less, to the west line of the Public Lot, numbered 2; thence north along the west line of the Public Lot, numbered 2, 320 rods, more or less, to the Carrabasset river; thence easterly along the Carrabasset river to the point of beginning. Said described land is reputed to be owned by Prouty & Miller and contains two thousand acres, more or less.



11

STATE TAX.

.

FRANKLIN COUNTY WILD LANDS-Continued.		
Townships.	Tax.	
 NO. 4. R. 2, B. K. P., W. K. R., (Crockertown), being the entire township, exclusive of the Public Lot and the 2,000 acre tract, so called, lying in the northeasterly part of said township, bounded and described as follows: On the north by the south line of T. No. 4, R. 3, B. K. P., W. K. R.; on the east by the west line of T. No. 3, R. 2, B. K. P., W. K. R.; on the south by the north line of T. No. 4, R. 1, B. K. P., W. K. R.; on the west by the east line of township, with the exceptions noted, is reputed to be owned by the Great Northern Paper Co. and contains twenty thousand forty acres, more or less N. No. 4, R. 3, B. K. P., W. K. R., 1 mile, 283 rods, to the west line of the Public Lot; thence northerly along the north line of the Public Lot; thence northerly along the most line of the State Lot, so called, 320 rods to the north line of T. No. 4, R. 2, B. K. P., W. K. R., 1 mile, 283 rods, to the State Lot, so called, 320 rods to the north line of the State Lot, so called, 320 rods to the north line of T. No. 4, R. 2, B. K. P., W. K. R.; thence east line of the State Lot, so called, 320 rods to the north line of T. No. 4, R. 2, B. K. P., W. K. R.; thence north along the exet line of the State Lot, so called, 320 rods to the north line of T. No. 4, R. 2, B. K. P., W. K. R.; thence north along said west line of the State Lot, so called, see north line of T. No. 4, R. 2, B. K. P., W. K. R.; thence north line of T. No. 4, R. 3, B. K. P., W. K. R.; thence north line of T. No. 4, R. 2, B. K. P., W. K. R.; thence north line of T. No. 4, R. 3, B. K. P., W. K. R.; thence north line of T. No. 4, R. 3, B. K. P., W. K. R.; thence north line of T. No. 4, R. 3, B. K. P., W. K. R.; thence north line of T. No. 4, R. 3, B. K. P., W. K. R.; thence north line of T. No. 4, R. 4, B. 5, K. P., W. K. R.; thence north line of T. No. 4, R. 4, B. 5, K. P., W. K. R.; thence north line of T. No. 4, R. 5, B. K. P., W. K. R.; thence north line of T. No. 4, R. 5, B. K. P., W. K. R.; thence north line of Said T.	Two hundred seventy dollars and fifty-four cents	270 54
No. 1, R. 3, W. B. K. P., to the point of beginning. Said described land is reputed to be owned by Philbrick & Butler, et als, in common and undivided, and contains ten thousand two hundred acres, more or less	One hundred sixty-eight dollars and thirty cents	16 8 30

.

- T. D. R. 1, according to a survey and plan of said township made by A. M. Carter, in 1896, Said township is reputed to be owned by the Berlin Mills Co., and contains, exclusive of Public Lot, eighteen thousand five hundred forty acres, more or less------
- DALLAS PLANTATION, (formerly T. No. 2, R. 2, W. B. K. P.), containing twenty-two thousand forty acres, more or less------
- COPLIN PLANTATION, (formerly T. No. 1, R. 3, W. B. K. P.), containing twenty-two thousand forty acres, more or less-----
- LANG PLANTATION, (formerly T. No. 2, R. 3, W. B. K. P.), containing twenty-two thousand forty acres, more or less------

Two dollars and sixty-four cents	2	64
Three hundred seven dollars and forty-one cents	307	41
Two hundred fifty dollars and seventy cents	250	70
Three hundred sixty-three dollars and sixty-six cents	363	66
Three hundred ninety-six dollars and seventy-two cents	396	72
Two hundred sixty-four dollars and forty-eight cents	264	48
Five hundred two dollars and twenty cents	502	20

STATE TAX

STATE TAX.

FRANKLIN COUNTY WILD LANDS-Continued.

Townships.	Tax.	
T. NO. 3, R. 2, B. K. P., W. K. R., (Jerusalem), part of, being a tract of land in the southwest part of said township, being the same premises that were set off to K. Kershaw Treadwell in the partition of the said Jerusalem by Turner Buswell, Isaac W. Green and Albion P. Gordon, Commissioners appointed by the S. J. Court for Franklin County as appears by their report, recorded in the Franklin County Registry of Deeds, in book 148, page 536. Said tract is reputed to be owned, in common and undivided, by Prouty & Miller, and contains, exclusive of Public Lot, four thousand two hundred sixty acres, more or less	One hundred two dollars and twenty-four cents	102 24
T. NO. 3, R. 2, B. K. P., W. K. R., (Jerusalem), part of, being the entire township, with the exception of the Public Lot, the set- tlers' lots on the Carrabasset river and the Prouty & Miller tract, so called, in the southwest part of said township. Said township is reputed to be owned by Annie F. Clark, et als, in common and undivided, and contains seventeen thousand two hundred fifty-two acres, more or less	One hundred eighty-one dollars and fifteen cents	181 15
F. NO. 3, R. 2, B. K. P., W. K. R., (Jerusalem), part of, being lot 1 of the settlers' lots, according to a survey and plan of said lots made by Eleazar Coburn, in 1828. Said lot contains two hundred forty acres, more or less	Two dollars and fifty-two cents	» 52
P. NO. 3, R. 2, B. K. P., W. K. R., (Jerusalem), part of, being lot 2 of the settlers' lots, according to a survey and plan of said lots made by Eleazar Coburn, in 1828. Said lot contains one hundred twenty acres, more or less	One dollar: and twenty-six cents	1 26
P. NO. 3, R. 2, B. K. P., W. K. R., (Jerusalem), part of, being lot 3 of the settlers' lots, according to a survey and plan of said lots made by Eleazar Coburn, in 1828. Said lot contains seventy acres, more or less	Seventy-three cents	73
NO. 3, R. 2, B. K. P., W. K. R., (Jerusalem), part of, being lot 4 of the settlers' lots, according to a survey and plan of said lots made by Eleazar Coburn, in 1828. Said lot contains seventy-four acres, more or less	Seventy-eight cents	78

·	r state in the second	
T. NO. 3, R. 2, B. K. P., W. K. R., (Jerusalem), part of, being lot 5 of the settlers' lots, according to a survey and plan of said lots made by Eleazar Coburn, in 1828. Said lot contains eighty-three acres, more or less	Eighty-seven cents	87
T. NO. 3, R. 2, B. K. P., W. K. R., (Jerusalem), part of, being lot 6 of the settlers' lots, according to a survey and plan of said lots made by Eleazar Coburn, in 1828. Said lot contains ninety acres, more or less	Ninety-four cents	. 94
T. NO. 3, R. 2, B. K. P., W. K. R., (Jerusalem), part of, being lot 7 of the settlers' lots, according to a survey and plan of said lots made by Eleazar Coburn, in 1828. Said lot contains one hundred twenty-two acres, more or less	One dollar and twenty-eight cents	1 28
T. NO. 3, R. 2, B. K. P., W. K. R., (Jerusalem), part of, being lot 3 of the settlers' lots, according to a survey and plan of said lots made by Bleazar Coburn, in 1328. Said lot contains sixty-six acres, more or less	Sixty-nine cents	6 9
T. NO. 3, R. 2, B. K. P., W. K. R., (Jerusalem), part of, being lot 9 of the settlers' lots, according to a survey and plan of said lots made by Eleazer Coburn, in 1828. Said lot contains thirty- eight acres, more or less	Forty cents	40
T. NO. 3, R. 2, B. K. P., W. K. R., (Jerusalem), part of, being lot 10 of the settlers' lots, according to a survey and plan of said lots made by Eleazar Coburn, in 1828. Said lot contains one hundred thirteen acres, more or less	One dollar and nineteen cents	1 19
T. NO. 3, R. 2, B. K. P., W. K. R., (Jerusalem), part of, being lot 11 of the settlers' lots, according to a survey and plan of said lots made by Bleazar Coburn, in 1828. Said lot contains fifty- three acres, more or less	Fifty-six cents	56
T. NO. 3, R. 2, B. K. P., W. K. R., (Jerusalem), part of, being lot 12 of the settlers' lots, according to a survey and plan of said lots made by Eleazar Coburn, in 1828. Said lot contains one hundred four acres, more or less	One dollar and nine cents	1 09
T. NO. 3, R. 2, B. K. P., W. K. R., (Jerusalem), part of, being lot 13 of the settlers' lots, according to a survey and plan of said lots made by Eleazar Coburn, in 1828. Said lot contains one hundred thirty-eight acres, more or less	One dollar and forty-five cents	1 45

ſ

.

STATE TAX.

FRANKLIN COUNTY WILD LANDS-Continued.

Townships.	Tax.	•
T. NO. 3, R. 2, B. K. P., W. K. R., (Jerusalem), part of, being lot 14 of the settlers' lots, according to a survey and plan of said lots made by Eleazar Coburn, in 1828. Said lot contains one hundred thirty-nine acres, more or less	One dollar and forty-six cents	1 46
T. NO. 3, R. 2, B. K. P., W. K. R., (Jerusalem), part of, being lot 15 of the settlers' lots, according to a survey and plan of said lots made by Eleazar Coburn, in 1828. Said lot contains seventy- eight acres, more or less	Bighty-two cents	82
T. NO. 2, R. 4, W. B. K. P., (Tim Pond), according to a survey and plan of said township made and returned to the Land Office of the Commonwealth of Massachusetts by Ephraim Ballard, et al, in 1794. Said township is reputed to be owned by the Berlin Mills Co., and contains, exclusive of Public Lot, twenty-two thousand forty acres, more or less	Four hundred twenty-nine dollars and seventy-eight cents	429 78
T. NO. 3. R. 4. W. B. K. P., (Stetsontown), in common and un- divided, according to a survey and plan of said township made and returned to the Land Office of the Commonwealth of Massa- chusetts by Ephraim Ballard, et al, in 1794. Said township is reputed to be owned by the estate of George and Heirs of I. Stetson and contains, exclusive of Public Lot, twenty-two thou- sand two hundred ten acres, more or less	Two hundred thirty-three dollars and twenty-one cents	2 33 2 1
T. NO. 1, R. 5, W. B. K. P., (Jim Pond), according to a survey and plan of said township made and returned to the Land Office of the Commonwealth of Massachusetts by Ephraim Ballard, et al, in 1796. Said township is reputed to be owned by Viles & Good- win, in common and undivided, and contains, exclusive of Pub- lic Lot, twenty-one thousand eighty acres, more or less	One hundred twenty-six dollars and forty-eight cents	126 48

- 75
- T. NO. 3, R. 5, W. B. K. P., (Seven Ponds), according to a survey and plan of said township made and returned to the Land Office of the State of Maine by Charles V. Barker, in 1870. Said township is reputed to be owned by the Berlin Mills Co., and contains, exclusive of Public Lot, twenty-four thousand one hundred nineteen acres, more or less......
- T. NO. 1, R. 6, W. B. K. P., (Kibby), part of, being the south part of said township, bounded and described as follows: Beginning at the southeast corner of T. No. 2, R. 6, W. B. K. P., thence north along the east line of said T. No. 2, R. 6, W. B. K. P., about 1 mile to the south line of the Public Lot; thence east along the south line of the Public Lot 291 rods to the east line of the Public Lot; thence north along the east line of the Public Lot; thence east along the north line of the Public Lot 291 rods to the east line of the Public Lot; thence north along the east line of T. No. 2, R. 6, W. B. K. P.; thence north along the east line of T. No. 2, R. 6, W. B. K. P.; thence north along the east line of T. No. 2, R. 6, W. B. K. P.; thence north along the east line of T. No. 2, R. 6, W. B. K. P., 1 mile, 9 rods to the south line of the Public Lot lying in the north half of said township; thence east along the south line of the Public Lot 98 rods; thence continuing in the same direction ensterly 2,046 rods to the west line of T. No. 5, R. 6, B. K. P., W. K. R.; thence southerly along the west line of townships 5, R. 6, B. K. P., W. K. R., and 4, R. 5, B. K. P.; W. B. K. P.; thence west along the north line of townships 1, R. 5, W. B. K. P.; thence west along the north line of townships 1, R. 5, W. B. K. P.; and 2, R. 5, W. B. K. P.; 2,144 rods, to the point begin at. Said described land is reputed to be owned by the Hollingsworth & Whitney Co., and contains twelve thousand eight hundred fifty-seven acres. more or less.
- Two hundred ninety-seven dollars and fifty-four cents..... 297 54

STATE TAX.

1185 Спар. 446

FRANKLIN COUNTY WILD LANDS-Continued.

Townships.	Tax.	
F. NO. 1, R. 6, W. B. K. P., (Kibby), part of, being the "Half Mile Strip," so called, bounded and described as follows: Beginning on the east line of T. No. 1, R. 6, W. B. K. P., 3 miles, 9 rods from the southeast corner of said township; thence westerly 2046 rods to the southeast corner of the Public Lot in the north half of said township; thence north along the east line of said Public Lot; thence easterly 2046 rods to the northeast corner of said Public Lot; thence easterly 2046 rods to the east line of said township; thence south along the east line of said township; thence south along the east line of said township; thence south along the east line of said township; thence south along the east line of said township; thence and M. L. Woodruff, in common and undivided, and contains one thousand eight hundred thirty-six acres, more or less	Thirty-three dollars and five cents	33 05
NO. 1, R. 6, W. B. K. P., (Kibby), part of, being the north part of said township, bounded and described as follows: Beginning on the east line of T. No. 2, R. 6, W. B. K. P., at the northwest corner of the Public Lot in the north half of said township, thence northerly along the east line of T. No. 2, R. 6, W. B. K. P., 814 rods, more or less, to the south line of T. No. 2, R. 7, W. B. K. P.; thence easterly along the south line of T. No. 2, R. 7, W. B. K. P.; thence easterly along the south line of T. No. 2, R. 7, W. B. K. P.; thence easterly along the south line of T. No. 2, R. 7, W. B. K. P.; thence easterly along the point line of T. No. 2, R. 7, W. B. K. P.; thence easterly along the point line of the south line of T. No. 3, R. 7, W. B. K. P., 2,144 rods to the west line of No. 5, R. 6, B. K. P., W. K. R.; thence south along the west line of T. No. 5, R. 6, B. K. P., W. K. R. 314 rods, more or less; thence westerly 2,144 rods to the bowned by the Hollingsworth & Whitney Co., and contains, exclusive of Public Lot, eleven thousand eighty acres, more or less.	One hundred ninety-nine dollars and forty-four cents	199 44
. NO. 2, R. 6, W. B. K. P., (Chain of Ponds), according to a survey and plan of said township made by A. M. Carter, in 1899. Said township is reputed to be owned by the Berlin Mills Co., and contains, exclusive of Public Lot, twenty-six thousand eight hundred thirty-nine acres, more or less	" Three hundred sixty-two dollars and thirty-three cents	362 3 3

- T. NO. 3, R. 6, W. B. K. P., (Massachusetts Gore), according to a survey and plan made by A. M. Carter, in 1898. Said township is reputed to be owned by the Berlin Mills Co., and contains. exclusive of Public Lot, nine thousand acres, more or less-----
- T. NO 1, R. 7, W. B. K. P., according to a survey and plan of said township made and returned to the Land Office of the Commonwealth of Massachusetts by John Neal, in 1812. Said township is reputed to be owned by Skinner, French & Co., and contains, exclusive of Public Lot, twenty thousand two hundred acres. more or less
- T. NO. 2, R. 7, W. B. K. P., (Merrill Strip), according to a survey and plan made and returned to the Land Office of the Common-wealth of Massachusetts by John Neal, in 1812. Said township is reputed to be owned by the Isaac H. Merrill estate and con-tains, exclusive of Public Lot, eight thousand nine hundred eighty-nine acres, more or less
- T. NO. 1, R. 8, W. B. K. P., (Lowelltown), according to a survey and plan of said township made by Lewis Oakes, in 1900. Said town-ship is reputed to be owned by the Great Northern Paper Co., and contains, exclusive of Public Lot, twenty-one thousand eight hundred thirty acres, more or less
- T. NO. 2, R. 8, W. B. K. P., (Beattie), according to a survey and plan made and returned to the Land Office of the Commonwealth of Massachusetts by John Neal, in 1812. Said township is reputed to be owned by George Van Dyke and contains, exclusive of Public Lot, seven thousand acres, more or less
- GORE NORTH OF TOWNSHIPS NO. 2 AND 3. R. 6. W. B. K. P., (Coburn Gore). Said gore is reputed to be owned by the Coburn heirs and contains, exclusive of the Public Lot, five thousand acres, more or less

Two hundred seventy dollars	270 00
Three hundred thirty-three dollars and thirty cents	\$33 30
One hundred seven dollars and eighty-seven cents	107 S7
Two hundred sixty-one dollars and ninety-six cents	261 98
One hundred forty-seven dollars	147 00
One hundred thirty-five dollars	135 00

STATE TAX

CHAP. 446ò

-1

.

FRANKLIN COUNTY WILD LANDS-Continued.

Townships.	Tax.	
NO. 6, NORTH OF WELD, part of, being lots 8 to 18 inclusive, in the eleventh range of lots in said township; lots 8 to 18 inclu- sive in the twelfth range of lots in said township; lots 5 to 18, inclusive, in the thirteenth range of lots in said township; lots 5 to 18, inclusive, in the fourteenth range of lots in said town- ship; lots 5 to 18, inclusive, in the fifteenth range of lots in said township; lots 5 to 18, inclusive, in the fifteenth range of lots in said township; lots 5 to 18, inclusive, in the seventeenth range of lots in said township; lots 5 to 18, inclusive, in the seventeenth range of lots in said township; according to a survey and plan of said township made by Joseph Norris, in 1820. Said lots are reputed to be owned by Geo. W. Blanchard & Son Co., and con- tain ten thousand eight hundred ten acres, more or less	Sixty-four dollars and eighty-six cents	64 86
NO. 6. NOETH OF WELD, part of, being lots 3, 10, 11, 14, and the south two-thirds part of lot 15, in the fifth range of lots in said township; lots 4, 5, 6, north half of lot 3 and the west half of lot 7, and lots 10, 11, 12, 14 and 15, in the sixth range of lots in said township; lots 3 to 14, inclusive, in the seventh range of lots in said township; lots 2 to 14, inclusive, in the eighth range of lots in said township; lots 1 to 5, inclusive, and 9 to 14, in- clusive, and west half of lot 18, in the ninth range of lots in said township; lots 1 to 4, inclusive, and 14 to 17, inclu- sid township; lots 1 to 4, inclusive, and 14 to 17, inclu- sive, in the tenth range of lots in said township; lots 1 to 7, inclusive, in the elventh range of lots in said township; lots 1 to 4, inclusive, in the fourteenth range of lots 1 is and township; lots 1 to 4, inclusive, and 10 to 7, inclu- sive, in the tenth range of lots in said township; lots 1 to 4, inclusive, in the fourteenth range of lots in said township; lots 1 to 4, inclusive, in the fourteenth range of lots in said township; lots 1 to 4, inclusive, in the fifteenth range of lots in said township; lots 1 to 4, inclusive, in the seventeenth range of lots in said township; lots 1 to 4, inclusive, in the fifteenth range of lots in said township; lots 1 to 4, inclusive, in the sidteenth range of lots in said township; lots 1 to 4, inclusive, in the fifteenth range of lots in said township; lots 1 to 4, inclusive, in the seventeenth range of lots in said township made by Joseph Norris, in 1820. Said lots are reputed to be owned by the Berlin Mills Co., and contain nine thousand nine hundred fifty-six acres, more		
or less	One hundred forty-nine dollars and twenty-five cents	149 25

T. NO. 6, NORTH OF WELD, part of, being the south half of lot 1, in the fifth range of lots in said township, according to a survey and plan of said township made by Joseph Norris, in 1820. Said half lot contains fifty acres, more or less	Seventy-five cents	75	
T. NO. 6, NORTH OF WELD, part of, being lot 2 and the north half of lot 1 in the fifth range of lots in said township, accord- ing to a survey and plan of said township made by Joseph Nor- ris, in 1820. Said lot and part of lot are reputed to be owned by Walter E. Heath and contain one hundred fifty acres, more or less	Two dollars and twenty-five cents	2 25	
T. NO. 6, NORTH OF WELD, part of, being lot 4 in the fifth range of lots in said township, according to a survey and plan of said township made by Joseph Norris, in 1820. Said lot contains one hundred six acres, more or less	Two dollars and forty-nine cents		
T. NO. 6, NORTH OF WELD, part of, being lot 5, in the fifth range of lots in said township, according to a survey and plan of said township made by Joseph Norris, in 1820. Said lot contains one hundred acres, more or less	One dollar and fifty cents	1 50	STATE
T. NO. 6, NORTH OF WELD, part of, being lot 6, in the fifth range of lots in said township, according to a survey and plan of said township made by Joseph Norris, in 1820. Said lot contains one hundred acres, more or less	One dollar and fifty cents	1 50	E TAX.
T. NO. 6, NORTH OF WELD, part of, being lot 7 in the fifth range of lots in said township, according to a survey and plan of said township made by Joseph Norris, in 1820. Said lot contains one hundred acres, more or less	One dollar and fifty cents	1 50	
T. NO. 6. NORTH OF WELD, part of, being lots 8, 9 and 13 in the fifth range of lots in said township, and lot 13 in the sixth range of lots, according to a survey and plan of said township made by Joseph Norris, in 1820. Said lots are reputed to be owned by S. G. Haley and contain four hundred acres, more or			
 less T. NO. 6. NORTH OF WELD, part of, being lot 12 in the fifth range of lots in said township, according to a survey and plan of said township made by Joseph Norris, in 1820. Said lot is reputed to be owned by G. L. Kempton and contains one hundred acres, 	Six dollars	6 00	
more or less	One dollar and fifty cents	1 50	

.

 $\|$

.

FRANKLIN COUNTY WILD LANDS-Continued.

.

Tewnships.	Tax.	
F. NO. 6, NORTH OF WELD, part of, being lot 16 and the north third of lot 15 in the fifth range of lots in said township, accord- ing to a survey and plan of said township made by Joseph Nor- ris, in 1820. Said lot and part lot are reputed to be owned by Julia D. Pearson and contain one hundred forty acres, more or less	Two dollars and ten cents	2 10
C. NO. 6, NORTH OF WELD, part of, being lot 17 in the fifth range of lots in said township, according to a survey and plan of said township made by Joseph Norris, in 1820. Said lot contains one hundred six acres, more or less	One dollar and fifty-nine cents	1 59
F. NO. 6, NORTH OF WELD, part of, being lot 18 in the fifth range of lots in said township, according to a survey and plan of said township made by Joseph Norris, in 1820. Said lot contains one hundred six acres, more or less	One dollar and fifty-nine cents	1 59
NO. 6, NORTH OF WELD, part of, being lots 1 and 2 and the south half of lot 3 in the sixth range of lots in said township, according to a survey and plan of said township made by Joseph Norris, in 1820. Said lots are reputed to be owned by John A. Twaddle and contain two hundred fifty-two acres, more or less	Three dollars and seventy-eight cents	3 78
C. NO. 6, NORTH OF WELD, part of, being the east half of lot 7 in the sixth range of lots in said township, according to a sur- vey and plan of said township made by Joseph Norris, in 1820. Said half lot contains fifty acres, more or less	Seventy-five cents	75
C. NO. 6, NORTH OF WELD, part of, being lot 8 in the sixth range of lots in said township, according to a survey and plan of said township made by Joseph Norris, in 1820. Said lot contains one hundred ten acres, more or less	- One dollar and sixty-five cents	1 65
C. NO. 6, NORTH OF WELD, part of, being lot 9 in the sixth range of lots in said township, according to a survey and plan of said township made by Joseph Norris, in 1820. Said lot contains one hundred acres, more or less.	One dollar and fifty cents	1 50

T. NO. 6. NOETH OF WELD. part of. being lots 16 and 17 in the sixth range of lots in said township; lots 15, 16, 18 and the north half of lot 17 in the seventh range of lots in said township; lot 15 in the eighth range of lots in said township; the east onequarter part of lot 15 and the east half of lot 18 in the ninth range of lots in said township, according to a survey and plan of said township made by Joseph Norris, in 1820. Said lots and parts of lots are reputed to be owned by James Morrison and contain seven hundred fifty acres, more or less.

- T. NO. 6, NORTH OF WELD, part of, being lots 1 and 2 in the seventh range of lots in said township, according to a survey and plan of said township made by Joseph Norris, in 1820. Said lots are reputed to be owned by I. D. Newman and contain two hundred acres, more or less______
- T. NO. 6, NORTH OF WELD, part of, being the south half of lot 17 in the seventh range of lots in said township, according to a survey and plan of said township made by Joseph Norris, in 1820. Said half lot contains fifty-three acres, more or less_____
- T. NO. 6, NORTH OF WELD, part of, being lot 1 in the eighth range of lots in said township, according to a survey and plan of said township made by Joseph Norris, in 1820. Said lot contains one hundred acres, more or less______
- T. NO. 6, NORTH OF WELD, part of, being lot 16 in the eighth range of lots in said township, according to a survey and plan of said township made by Joseph Norris, in 1820. Said lot contains one hundred acres, more or less.....
- T. NO. 6, NORTH OF WELD, part of, being lot 17 in the eighth range of lots in said township, according to a survey and plan of said township made by Joseph Norris, in 1820. Said lot contains one hundred acres, more or less.....

T. NO. 6, NORTH OF WELD, part of, being the north half of lot 18 in the eighth range of lots in said township, according to a survey and plan of said township made by Joseph Norris, in 1820. Said half lot is reputed to be owned by the International Paper Co., and contains fifty acres, more or less.....

Eleven dollars and twenty-five cents	11 25
One dollar and fifty cents	1 50
Three dollars	3 00
Eighty cents	80
One dollar and fifty cents	1 50
One dollar and fifty cents	1`50
One dollar and fifty cents	1 50
Seventy-five cents	75

Снар. 446

191

я

FRANKLIN COUNTY WILD LANDS-Continued.

Townships.	Tax.	
T. NO. 6, NORTH OF WELD, part of, being the south half of lot 18 in the eighth range of lots in said township, according to a survey and plan of said township made by Joseph Norris, in 1820. Said south half contains fifty acres, more or less	Seventy-five cents	75
P. NO. 6, NORTH OF WELD, part of, being lot 16 in the ninth range of lots in said township, according to a survey and plan of said township made by Joseph Norris, in 1820. Said lot contains one hundred acres, more or less	One dollar and fifty cents	1 5 0
C. NO. 6, NORTH OF WELD, part of, being lot 17 in the ninth range of lots in said township, according to a survey and plan of said township made by Joseph Norris, in 1820. Said lot is reputed to be owned by G. G. Batchelder and contains one hundred six acres, more or less	One dollar and fifty-nine cents	1 59
T. NO. 6, NORTH OF WELD, part of, being lot 5 in the tenth range of lots in said township, according to a survey and plan of said township made by Joseph Norris, in 1820. Said lot contains one hundred acres, more or less	One dollar and fifty cents	1 5 0
F. NO. 6, NORTH OF WELD, part of, being lot 12 in the tenth range of lots in said township, according to a survey and plan of said township made by Joseph Norris, in 1820. Said lot contains one hundred acres, more or less	One dollar and fifty cents	1 50
F. NO. 6, NORTH OF WELD, part of, being lot 13 in the tenth range of lots in said township, according to a survey and plan of said township made by Joseph Norris, in 1820. Said lot contains one hundred acres, more or less.	One dollar and fifty cents	I 50
I. NO. 6, NORTH OF WELD, part of, being lot 18 in the tenth range of lots in said township, according to a survey and plan of said township made by Joseph Norris, in 1820. Said lot is reputed to be owned by Frank W. Chick and contains one hundred acres, more or less	One dollar and fifty cents	1 50

GORE NORTH OF T. NO. 1 R. 8, W. B. K. P., part of, being a tract
in the east part of said gore bounded and described as follows:
On the east by the west line of T. No. 6, R. 2, N. B. K. P.; on
the south by the north line of T. No. 1, R. 8, W. B. K. P.; on
the west by land said to be owned by T. U. Coe, et al.; on the
north by the height of land which is the boundary between
Maine and the Dominion of Canada. Said described tract is
reputed to be owned by the Coburn Heirs and contains, exclu-
sive of Public Lot, three thousand one hundred sixty-two acres,
more or less

- T. E. according to a survey and plan of said township made by E. McMacy in 1994. Said township is reputed to be owned by the International Paper Co., and contains seventeen thousand two hundred ninety-two acres, more or less______
- PERKINS. (formerly Perkins Plantation), part of, being lot 4 in the first range of lots in said township. Said lot contains one hundred twenty acres, more or less.
- PERKINS. (formerly Perkins Plantation), part of, being lot 3 in the first range of lots in said township. Said lot contains one hundred twenty-one acres, more or less______
- PERKINS. (formerly Perkins Plantation), part of, being lot 2 in the first range of lots in said township. Said lot contains one hundred twenty-two acres, more or less.....
- PERKINS. (formerly Perkins Plantation), part of, being lot 1 in the first range of lots in said township. Said lot contains one hundred twenty-three acres, more or less______

Forty-five dollars and six cents	45 06
Seventy-seven dollars and fifteen cents	77 15
One hundred forty-two dollars and sixty-six cents	142 66
One dollar and sixty-two cents	1 62
One dollar and sixty-four cents	1 64
One dollar and sixty-five cents	1 65
One dollar and sixty-six cents	16 6

STATE TAX.

Снар, 446

193

FRANKLIN COUNTY WILD LANDS-Continued.

Townships.	Tax.	
PERKINS, (formerly Perkins Plantation), part of, being lot 1 in the second range of lots in said township. Said lot contains one hundred sixty acres, more or less	Two dollars and sixteen cents	2 16
PERKINS, (formerly Perkins Plantation), part of, being lot 2 in the second range of lots in said township. Said lot contains one hundred sixty acres, more or less	Two dollars and sixteen cents	2 16
PERKINS. (formerly Perkins Plantation), part of. being lot 3 in the second range of lots in said township. Said lot contains one hundred sixty acres, more or less	Two dollars and forty cents	2 40
PERKINS. (formerly Perkins Plantation), part of, being lot 4 in the second range of lots in said township. Said lot contains one hundred sixty acres, more or less	Two dollars and sixteen cents	2 16
ERKINS, (formerly Perkins Plantation), part of, being lot 1 in the third range of lots in said township. Said lot contains one hundred sixty acres, more or less	Two dollars and sixteen cents	2 16
PERKINS. (formerly Perkins Plantation), part of, being lot 2 in the third range of lots in said township. Said lot contains one hundred sixty acres, more or less	Two dollars and sixteen cents	2 16
PERKINS. (formerly Perkins Plantation), part of, being lot 3 in the third range of lots in said township. Said lot contains one hundred sixty acres, more or less	Two dollars and sixteen cents	2 16
PERKINS. (formerly Perkins Plantation), part of, being lot 4 in the third range of lots in said township. Said lot contains one hundred sixty acres, more or less	Two dollars and sixteen cents	2 16
PERKINS. (formerly Perkins Plantation), part of, being lot 1 in the fourth range of lots in said township. Said lot contains one bundred sixty acres, more or less	Two dollars and sixteen cents	2 16

ERKINS, (formerly Perkins Plantation), part of, being lot 2 in the fourth range of lots in said township. Said lot contains one hundred sixty acres, more or less	Four dollars and eighty cents	4 80
'ERKINS, (formerly Perkins Plantation), part of, being lot 3 in the fourth range of lots in said township. Said lot contains one hundred sixty acres, more or less	Two dollars and sixteen cents	2 16
ERKINS, (formerly Perkins Plantation), part of, being lot 4 in the fourth range of lots in said township. Said lot contains one hundred sixty acres, more or less	Two dollars and sixteen cents	2 16
ERKINS, (formerly Perkins Plantation), part of, being lot 5 in the fourth range of lots in said township. Said lot contains one hundred sixty acres, more or less	Two dollars and sixteen cents	2 16
ERKINS, (formerly Perkins Plantation), part of. being lot 6 in the fourth range of lots in said township. Said lot contains one hundred sixty acres, more or less	Two dollars and sixteen cents	2 16
ERKINS, (formerly Perkins Plantation), part of, being lot 7 in the fourth range of lots in said township. Said lot contains one hundred sixty acres, more or less	Two dollars and sixteen cents	2 16
ERKINS. (formerly Perkins Plantation), part of, being lot 1 in the fifth range of lots in said township. Said lot contains one hundred sixty acres, more or less	Two dollars and sixteen cents	2 16
ERKINS. (formerly Perkins Plantation), part of. being lot 2 in the fifth range of lots in said township. Said lot contains one hundred sixty acres, more or less	Two dollars and sixteen cents	2 16
ERKINS. (formerly Perkins Plantation), part of, being lot 3 in the fifth range of lots in said township. Said lot contains one hundred sixty acres, more or less	Two dollars and sixteen cents	2 16
ERKINS, (formerly Perkins Plantation), part of, being lot 4 in the fifth range of lots in said township. Said lot contains one hundred sixty acres, more or less	Two dollars and sixteen cents	2 16
ERKINS. (formerly Perkins Plantation), part of, being lot 5 in the fifth range of lots in said township. Said lot contains one hundred sixty acres, more or less	Two dollars and sixteen cents	2 16

STATE TAX.



FRANKLIN COUNTY WILD LANDS-Concluded.

Townships	Tax.	
PERKINS, (formerly Perkins Plantation), part of, being lot 6 in the fifth range of lots in said township. Said lot contains one hundred sixty acres, more or less	Two dollars and sixteen cents	2 16
PERKINS, (formerly Perkins Plantation), part of, being lot 7 in the fifth range of lots in said township. Said lot contains one hundred sixty acres, more or less	Two dollars and sixteen cents	2 16
PERKINS, (formerly Perkins Plantation), part of, being lot 1 in the sixth range of lots in said township. Said lot contains one hundred sixty acres, more or less	Two dollars and sixteen cents	2 16
PERKINS. (formerly Perkins Plantation), part of, being lot 2 in the sixth range of lots in said township. Said lot contains one hundred sixty acres, more or less	Two dollars and sixteen cents	2 16
PERKINS. (formerly Perkins Plantation), part of, being lot 3 in the sixth range of lots in said township. Said lot contains one hundred sixty acres, more or less	Two dollars and sixteen cents	2 16
PERKINS. (formerly Perkins Plantation), part of, being lot 4 in the sixth range of lots in said township. Said lot contains one hundred sixty acres, more or less	Two dollars and sixteen cents	2 16
PERKINS, (formerly Perkins Plantation), part of, being lot 5 in the sixth range of lots in said township. Said lot contains one hundred sixty acres, more or less	Two dollars and sixteen cents	2 16
PERKINS, (formerly Perkins Plantation), part of, being lot 6 in the sixth range of lots in said township. Said lot contains one hundred sixty acres, more or less	Two dollars and sixteen cents	2 16
PERKINS, (formerly Perkins Plantation), part of, being lot 7 in the sixth range of lots in said township. Said lot contains one hundred sixty acres, more or less	Two dollars and sixteen cents	2 16
Total	Eight thousand four hundred thirty-two dollars and ninety-one cents	\$8,432 91

Townships.	Tax.	
D, Ř. 1	Fourteen dollars and forty cents	\$14 40
No. 1, R. 2, W. B. K. P	Nine dollars	9 00
No. 3, R. 3, W. B. K. P	Twenty-one dollars and sixty cents	21 60
No. 2, R. 4, W. B. K. P	Seventeen dollars and sixty-four cents	17 64
No. 3, R. 4, W. B. K. P	Nine dollars	9 00
No. 1, R. 5, W. B. K. P	Four dollars and thirty-two cents	4 32
No. 2, R. 5, W. B. K. P	Twelve.dollars	12 00
No. 3, R. 5, W. B. K. P	Nineteen dollars and fifty cents	19 5 0
No. 1, R. 6, W. B. K. P., south part	Five dollars and twenty-five cents	5 25
No. 1, R. 6, W. B. K. P., middle part	One dollars and thirty-seven cents	1 37
No. 1, R. 6, W. B. K. P., north part	Eight dollars and twenty-five cents	8 2 5
No. 2, R. 6, W. B. K. P	Twelve dollars	12 00
No. 3, R. 6, W. B. K. P	Eleven dollars and seventeen cents	1 1 1 7
No. 1, R. 7, W. B. K. P	Fifteen dollars	15 00
No. 2, R. 7, W. B. K. P	Four dollars and ten cents	4 10
No. 1, R. 8, W. B. K. P	Ten dollars and fifty cents	10 50
No. 4, R. 1, B. K. P	Seven dollars and twenty cents	7 20
No. 3, R. 2, B. K. P	Eight dollars and sixty-four cents	8 64
	1 	

FRANKLIN COUNTY PUBLIC LANDS.

STATE TAX.

н

. Ф.

a,

Townships.	Tax.	
No. 4, R. 2, B. K. P	Eleven dollars and fifty-two cents	11 52
No. 4, R. 3, south one-half, B. K. P.	Seven dollars and twenty cents	7 20
Tract north of No. 1, R. 8, W. B. K. P	Four dollars and ninety-three cents	4 93
No. 6, north of Weld, in southwest one-quarter	Four dollars and thirty-two cents	4 32
Total	Two hundred eighteen dollars and ninety-one cents	\$218 91

FRANKLIN COUNTY PUBLIC LANDS-Concluded.

Towns.	Tax.	
Amherst	Two hundred forty-three dollars and thirty-four cents	\$243 34
Aurora	One hundred thirty-eight dollars and ninety-eight cents	138 98
Bluehill Brooklin	One thousand seven hundred ninety-one dollars and fifty- five cents	1,7 91 5 5 609 04
Brooksville	Eight hundred thirty-five dollars and eighty-two cents	835 82
Bucksport Castine Cranberry Isles	Two thousand eight hundred forty-five dollars and two cents One thousand six hundred fifty-seven dollars and fifty- eight cents Six hundred twenty-one dollars and fifty-three cents	2,845 02 1,657 58 621 53
Deer Isle	One thousand two hundred fourteen dollars and six cents	1,214 06
Dedham	Three hundred four dollars and eighty-one cents	304 81
Eastbrook	One hundred fifty-seven dollars and fifty-nine cents	157 59
Eden	Nineteen thousand one hundred fifty-nine dollars and forty-eight cents Six thousand fifty-eight dollars and sixty-three cents	19,159 48 6,058 63
Franklin	One thousand forty dollars and ninety-seven cents	1,040 97
Gouldsboro	One thousand two dollars and forty-four cents	1,002 44
Hancock	Nine hundred thirty-three dollars and thirty-seven cents	933 3 7
Isle au Haut	Two hundred forty dollars	240 60
Lamoine	Five hundred fifty-nine dollars and twenty-nine cents	559 29
Mariaville	Ong hundred fifty-four dollars and twenty-one cents	154 21

HANCOCK COUNTY.

1199

HANCOCK COUNTY-Concluded.

Towns.	Tax.	
Mount Desert	Five thousand six hundred thirty-one dollars and forty	5,631 40
Orland	cents Eight hundred twenty-five dollars and sixty-nine cents	825 69
Otis	One hundred ten dollars and eighty-nine cents	110 89
Penobscot	Eight hundred three dollars and thirty-two cents	803 32
Sedgwick	Six hundred sixty dollars and seventy-three cents	660 73
Sorrento	Eight hundred twenty-two dollars and thirty-six cents	822 36
Southwest Harbor	One thousand two hundred twenty-one dollars and forty	1,221 40
Stonington	cents One thousand one hundred seventy-eight dollars and eighty-two cents	1,221 4
Sullivan	One thousand sixteen dollars and sixty-seven cents	1,016 6
Surry	Five hundred seventy-six dollars and four cents	576 0 :
Swan's Island	Four hundred dollars and eighty-one cents	400 81
Cremont	Seven hundred sixty-four dollars and fifty-three cents	764 53
Crenton	Four hundred five dollars and forty-two cents	405 4
Verona	Two hundred five dollars and seven cents	205 0'
Waltham	Two hundred thirty-five dollars and thirty-two cents	235 35
Winter Harbor	One thousand four hundred ninety-nine dollars and fifty-nine cents	1.499 59
long Island Pl	Seventy-two dollars and twenty-eight cents	1,499 5 72 28
Total	Fifty-six thousand five dollars and five cents	\$56,005 05

Townships.	Tax.	
T. NO. 3. NORTH DIVISION, part of, being sections 16, 17, 18, 22, 23, 24, 25, 26, 31, 32, 33, 37, 38, 39, 43, 44, 45, and that part of section 27 not included in the Public Lot. Said sections are reputed to be owned by John Cassidy and contain eleven thousand forty acres, more or less.	One hundred thirty-two dollars and forty-eight cents	\$132 48
T. NO. 3, NORTH DIVISION, part of, being sections 13, 14, 15, 19, 20, 21, 29, 30, 35, 36, 40, 41, 42, 46, 47, 48, and that part of sections 28 and 34 not included in the Public Lot. Said sections are reputed to be owned by H. B. Morison and contain eleven thousand forty acres, more or less.	One hundred thirty-two dollars and forty-eight cents	132 48
T. NO. 4. NORTH DIVISION, part of, being sections 13, 14, 15, 16, 17, 18, 19, 20, 21, 22, 23, and 24 in said township. Said sections are reputed to be owned by H. F. Eaton & Sons and contain seven thousand nine hundred eighty-six acres, more or less	Ninety-five dollars and eighty-three cents	95 8 3
T. NO. 4, NORTH DIVISION, part of, being sections 25, 30, and the south half of sections 27 and 28 in said township, in common and undivided. Said sections are reputed to be owned by H. F. Eaton & Sons, et als, and contain one thousand eight hundred ninety-five acres, more or less	Twenty-two dollars and seventy-four cents	22 74
T. NO. 4, NORTH DIVISION, part of, being sections 26 and 29 in said township, in common and undivided. Said sections are reputed to be owned by F. H. Todd & Sons, et als, and con- tain one thousand two hundred ninety-nine acres, more or less	Fifteen dollars and fifty-nine cents	15 59
T. NO. 4. NORTH DIVISION, part of, being sections 31, 32, 33, 37, 38, 39, 43, 44, and 45 in said township. Said sections are reputed to be owned by the Lester Dwinel estate and contain five thou- sand seven hundred twenty-seven acres, more or less	Sixty-eight dollars and seventy-two cents	68 72

.

٠

HANCOCK COUNTY WILD LANDS.

- . . .

- - -

-

STATE TAX.



H.

EANCOCK COUNTY WILD LANDS-Continued.

Townships.	Tax.	
T. NO. 4, NORTH DIVISION, part of, being that part of section 34 not included in the Public Lot, all of sections 40 and 46 and the west half of sections 35, 41 and 47 in said township. Said described land is reputed to be owned by C. L. Hathaway and contains two thousand six hundred eighty-three acres, more or less	Thirty-two dollars and twenty cents	32 20
T. NO. 4, NORTH DIVISION, part of, being sections 36, 42, 49, and the east half of sections 35, 41 and 47, in said township. Said sections are reputed to be owned by the Machias Lumber Co., and contain two thousand eight hundred thirty-four acres, more or less	Thirty-four dollars	3± 0 0
TWO-MILE STRIP NORTH OF T. NO. 3, NORTH DIVISION, part of, being the east half of said strip, or lots 4, 5, 6, 10, 11 and 12. Said lots are reputed to be owned by John Cassidy and contain three thousand nine hundred twenty-two acres, more or less	Forty-one dollars and eighteen cents	41 18
TWO-MILE STRIP NORTH OF T. NO. 3, NORTH DIVISION, part of, being the west half of said strip, or lots 1, 2, 3, 7. 8 and 9. Said lots are reputed to be owned by H. B. Morison and con- tain three thousand nine hundred twenty-two acres, more or less	Forty-one dollars and eighteen cents	41 18
STRIP NORTH OF T. NO. 4, NORTH DIVISION. Said strip is reputed to be owned by H. F. Eaton & Sons and contains eight thousand two hundred seven acres, more or less	Eighty-six dollars and eighteen cents	86 18
T. NO. 7. SOUTH DIVISION, part of, being the north part of said township, containing, exclusive of Public Lot, eight thousand seven hundred twenty acres, more or less	Ninety-one dollars and fifty-six cents	91 56

T. NO. 7, SOUTH DIVISION, part of, being the south part of said township, containing, exclusive of Public Lot, nine thousand two hundred twenty acres, more or less	Sixty-two dollars and twenty-three cents	62 23	
PLANTATION NO. 8. (formerly T. No. 8, South Division), contain- ing nine thousand six hundred acres, more or less	Seventy-two dollars	72 00	
T. NO. 9, SOUTH DIVISION, part of, in common and undivided, being the north part of said township, bounded and described as follows: Beginning at the northwest corner of T. No. 10, South Division; thence south along the west line of said town- ship to the north line of land said to be held by John E. Chap- man, as trustee; thence westerly along the north line of said land of Chapman to the east line of the town of Franklin; thence northerly by the east line of said Franklin to the south line of the town of Eastbrook; thence east along the south line of the town of Eastbrook and along the south line of T. No. 16, M. D., to the point begun at. Said land is reputed to be owned by Hannibal E. Hamlin, et al, and contains two thousand twenty-five acres, more or less	Twelve dollars and fifteen cents	12 15	
T. NO. 9, SOUTH DIVISION, part of, being the south part of said township, bounded and described as follows: Beginning at the northeast corner of the town of Sullivan; thence west along the north line of Sullivan 328 rods; thence northerly 484 rods; thence westerly 160 rods, to the east line of the town of Frank- lin; thence north along the east line of the town of Franklin to the south line of land said to be owned by Hannibal E. Hamlin, et als: thence east along the south line of said Hamlin to the west line of T. No. 10, South Division; thence south along the west line of T. No. 10, South Division, to the point of begin- ning. Said described land is reputed to be held by John E. Chapman as trustee and contains three thousand two hundred			
thirty-five acres, more or less	Nineteen dollars and forty-one cents	19 41	

STATE TAX.

.

1203 Снар. 446

.


Townships.	Tax.	
 T. NO. 9, SOUTH DIVISION, part of, being a tract of land in the southwest part of said township, bounded and described as follows: Beginning at the southeast corner of the town of Franklin; thence east on the north line of the town of Sullivan 184 rods; thence northerly 484 rods, more or less; thence west 160 rods to the east line of the town of Franklin; thence south along the east line of said town of Franklin to the point of beginning, according to a survey and plan of said township made by G. E. Simpson, in 1832. Said land is reputed to be owned by E. P. Grimes, and contains five hundred acres, more or less T. NO. 10, SOUTH DIVISION, part of, being a tract of land, in common and undivided, in the northeast part of said township, bounded and described as follows: Beginning on the north line of T. No. 10, S. D., 334 rods, more or less, west from the north. 	Three dollars	3 00
west corner of the Public Lot; thence east along said north line 334 rods, more or less, to the northwest corner of the Public Lot; thence south on the west line of said Public Lot about 160 rods to the southwest corner of said Public Lot; thence east along the south line of said Public Lot 800 rods, more or less, to the west line of the town of Cherryfield; thence south on said west line of the town of Cherryfield wo rods, more or less, to the northeast corner of land said to be owned by Truman Leighton; thence west along the north line of said Leighton and on the north line of land said to be owned by M. L. Kobin- son and on the north line of land said to be owned by F. W. Goodwin 1,134 rods, more or less, to the southeast corner of land said to be owned by A. Campbell & Co.; thence north 560 rods, more or less, to the point of beginning. Said tract is reputed to be owned by A. Campbell & Co., et als, and contains three thousand three hundred thirty-two acres, more or less.	Twenty-four dollars and ninety-nine cents	24 99

HANCOCK COUNTY WILD LANDS-Continued.

1204 Снар. 446

- T. NO. 10, SOUTH DIVISION, part of, being a tract of land lying in the northwest part of said township, bounded and described as follows: Beginning on the south line of township No. 16, M. D., at a point about 400 rods east of the northeast corner of T. No. 9, S. D.: thence south 230 rods, more or less, to the northeast corner of land said to be owned by A. Campbell & Co.; thence west 400 rods, more or less, to land said to be owned by Gideon L. Joy, et als; thence north 230 rods, more or less, to the south line of T. No. 16, M. D.; thence east along the south line of T. No. 16, M. D., 400 rods, more or less, to the point of beginning. Said tract is reputed to be owned by W. M. Nash and contains seven hundred arees, more or less.
- T. NO. 10. SOUTH DIVISION, part of, being a tract of land lying in the northwest part of said township, bounded and described as follows: Beginning at the southeast corner of land said to be owned by W. M. Nash; thence south 280 rods, more or less, to land said to be owned by F. W. Goodwin; thence west along the north line of said Goodwin's land 400 rods, more or less, to the southeast corner of land said to be owned by Gideon L. Joy, et als; thence north along the east line of said Joy's land 280 rods, more or less, to the southwest corner of land said to be owned by W. M. Nash; thence east along the south line of said Nash's land 400 rods, more or less, to the point of beginning. Said described tract is reputed to be owned by A. Campbell & Co., and contains seven hundred acrees, more or less


T. NO. 10, SOUTH DIVISION, part of, being a tract of land lying in the northwest corner of said township, bounded and described as follows: Beginning at the northwest corner of said T. No. 10, South Division; thence east on the south line of T. No. 16, M. D., across Narraguagus Lake, about 400 rods to the northwest corner of land said to be owned by W. M. Nash; thence south along the west line of said Nash's land 240 rods, more or less, to the northeast corner of land said to be owned by Gideon L. Joy, et als; thence west along the north line of said Joy's land 400 rods, more or less, to the east line of said T. No. 9, South Division; thence north along the east line of said T. No. 9, South Division, 240 rods, more or less, to the point of beginning. Said described land is reputed to be owned by A. L. Stewart & Sons, and contains six hundred acres, more or less



STATE TAX

Townships.	Tax.	
NO. 10, SOUTH DIVISION, part of, being a tract of land lying in the northwest part of said township, bounded and described as follows: Beginning on the east line of T. No. 9, South Division, at the southwest corner of land said to be owned by A. L. Stewart & Sons; thence east 400 rods, more or less, to land said to be owned by W. M. Nash; thence south 320 rods, more or less, to hand said to be owned by F. W. Goodwin; thence west along the north line of said Goodwin's land 400 rods, more or less, to the east line of T. No. 9, South Division; thence north on the east line of said township No. 9, South Division; and the control of beginning. Said described tract is reputed to be owned by Gideon L. Joy, et als, and con- tains eight hundred acres, more or less	Six dollars	¢ 00

- T. NO. 10, SOUTH DIVISION, part of, being a tract of land in the east part of said township, bounded and described as follows: Beginning on the west line of the town of Cherryfield at the southeast corner of land said to be owned by A. Campbell & Co., et als, and at a point about 560 rods south of the south line of the town of Deblois; thence south on the west line of the town of Cherryfield 220 rods, more or less, to land said to be owned by F. W. Goodwin: thence west 72 rods. more or less, to the southeast corner of land said to be owned by F. W. Goodwin: thence west 72 rods. more or less, to the southeast corner of land said to be owned by M. L. Robinson; thence north along the east line of said Robinson's land 220 rods, more or less, to the south line of land said to be owned by A. Campbell, et als; thence east along the south line of said Campbell's land 72 rods, more or less, to the point of beginning. Said described land is reputed to be owned by Truman Leighton and contains one hundred acres, more or less
- T. NO. 10, SOUTH DIVISION, part of, being a tract of land lying in the northeast part of said township, bounded and described as follows: Beginning at the northwest corner of land said to be owned by Truman Leighton; thence south along the west line of said Leighton's land 220 rods, more or less; thence west iS0 rods, more or less; thence north 220 rods, more or less, to south line of land said to be owned by A. Campbell, et als; thence east along the south line of said Campbell 150 rods to the point begun at. Said land is reputed to be owned by M. L. Robinson and contains two hundred sixty acres, more or less.
- T. NO. 10. SOUTH DIVISION, part of, being one of the settlers' lots, so called, in the southeast part of said township near the Cherryfield road. Said lot is reputed to be owned by Frank E. Small and contains one hundred fifty acres, more or less....




STATE TAX.

HANCOCK COUNTY WILD LANDS-Continued.

Townships.	Tax.	
T. NO. 10. SOUTH DIVISION, part of, being one of the settlers' lots, so called, in the southeast part of said township near the Cherryfield road. Said lot is reputed to be owned by George S. Downing and contains one hundred thirty-nine acres, more or less	One dollar and four cents	1 04
T. NO. 10, SOUTH DIVISION, part of, being one of the settlers' lots, so called, in the southeast part of said township near the Cherryfield road. Said lot is reputed to be owned by Aaron T. Worster and contains fifty acres, more or less	Thirty-eight cents	38
T. NO. 10, SOUTH DIVISION, part of, being one of the settlers' lots, so called, in the southeast part of said township. Said lot is reputed to be owned by Hattie Worster and contains twenty- eight acres, more or less	Twenty-one cents	21
T. NO. 10. SOUTH DIVISION, part of, being the "Tilden Block," so called, in common and undivided. Said lot lies near the center of the township and is bounded on all sides by land said to be owned by F. W. Goodwin. Said lot is reputed to be owned by Campbell and Nash and contains two hundred sixty acres, more or less.	One dollar and ninety-six cents	196
T. NO. 10. SOUTH DIVISION, part of, being a lot of land lying near the center of said township, and at the westerly end of Spring River Lake, bounded on the north by Spring River Lake; on the east by land said to be owned by F. W. Goodwin: on the southerly side by the Cherryfield road and on the west by land said to be owned by F. W. Goodwin. Said lot is reputed to be owned by Jacob Bailey and contains thirty acres, more or less	Twenty-two cents	22
T. NO. 10. SOUTH DIVISION, part of. being a small lot of land reserved for a camp lot lying near the east end of Spring River Lake on the east side of Tunk Bridge. Said lot is reputed to be owned by Mary J. Dutton and contains ten acres, more or less	Eight cents	08

- T. NO. 10, SOUTH DIVISION, part of, being a tract of land in the southwest corner of said township, bounded and described as follows: Beginning at the southwest corner of said township; thence running east on the line between said township and T. No. 7, South Division, 307 rods, more or less, to the west line of land said to be owned by E. P. Grimes; thence north 220 rods; thence west 307 rods, more or less, to the east line of T. No. 9, South Division; thence south along said east line of T. No. 9, South Division; thence south along said east line of T. No. 9, South Division; thence ror less, to the point of beginning. Said described tract is reputed to be owned by E. P. Grimes and contains four hundred twenty-five acres, more or less.
- 1. NO. 10, SOUTH DIVISION, part of, being a tract of land in the southwest part of said township bounded and described as follows: Beginning on the west line of T. No. 10, S. D., 560 rods from the southwest corner of said township and on the north line of land said to be owned by Eagene Danforth; thence east along the north line of said Danforth 400 rods; thence north 400 rods, more or less; thence west 400 rods, more or less, to the west line of T. No. 10, S. D., thence south along the west line of said T. No. 10, S. D., 400 rods to the point begun at. Said described land is reputed to be owned by the Franklin Land, Mill & Water Co., and contains one thousand acres, more or less



TAX.

STATE

STATE

TAX.

HANCOCK COUNTY WILD LANDS-Continued.

Townships.	Tax.	
F. NO. 10, SOUTH DIVISION, part of, being a tract of land lying in the west part of said township, bounded and described as follows: Beginning on the west line of said township at a point 960 rods from the southwest corner of said township and on the north line of land said to be owned by the Franklin Land, Mill & Water Co.; thence east along said north line 256 rods to the west line of land said to be owned by F. W. Good- win, et al; thence north along the west line of said Goodwin, et al, 200 rods, more or less; thence west 256 rods to the west line of T. No. 10, S. D.; thence south along said west line of T. No. 10, S. D., 200 rods, more or less, to the point begun at. Said described land is reputed to be owned by E. P. Grimes and contains three hundred twenty acres, more or less	Two dollars and forty cents	2 40
I. NO. 10, SOUTH DIVISION, part of, being a tract of land in the southwest part of said township bounded and described as follows: Beginning on the south line of said township 307 rods, more or less, from the southwest corner of said township; thence north 560 rods, more or less, to the south line of land said to be owned by the Franklin Land, Mill & Water Co.; thence east along the south line of said Franklin Land, Mill & Water Co.; the east line of said Franklin Land, Mill & Water Co.; the east line of said Franklin Land, Mill & Water Co.; 400 rods, more or less, to the south line of said to be owned by F. W. Goodwin, et al; thence east along the south line of said Goodwin's land 322 rods, more or less; to the west line of said Goodwin's land 322 rods, more or less; thence south 308 rods; thence east 16 rods, more or less; thence south 308 rods; thence east 16 rods, more or less; thence west along said line to the point begun at. Said described land is reputed to be owned by F. P. Grimes and contains two thousand seven		
hundred fifty acres more or less	Twenty dollars and sixty-two cents	20 62

- T. NO. 10, SOUTH DIVISION, part of, being a tract of land in the west part of said township, bounded and described as follows: Beginning on the north line of land said to be owned by the Franklin Land. Mill & Water Co. 256 rods, more or less, from the west line of said T. No. 10, S. D.; thence east following the course of the said company's north line 544 rods, more or less; thence north 228 rods, more or less; thence west 544 rods, more or less; thence south 228 rods, more or less; the the point begun at. Said described land is reputed to be owned, in common and undivided, by Grimes & Goodwin, and contains eight hundred acres, more or less.
- T. NO. 16, MIDDLE DIVISION, part of, being sections 1 and 2, in said township. Said sections are reputed to be owned by Whitcomb, Haynes & Co., and contain one thousand two hundred eighty acres, more or less.....
- T. NO. 16. MIDDLE DIVISION, part of, being section 5, 6 and 12, in said township, reputed to be owned by A. L. Stewart & Sons and containing one thousand nine hundred twenty acres, more or less
- T. NO. 16, MIDDLE DIVISION, part of, being the south half of section 8; the southwest quarter of section 10; section 24; and up to a section 36 lving west of the Narraguagas river, all of said land being owned in common and undivided. Said land is reputed to be owned by Stewart & Wyman and contains one thousand two hundred twenty acres, more or less......

Six dollars	6 0 0
Seven dollars and sixty-eight cents	7 68
Sixty-eight dollars and eighty-two cents	68 82
Eleven dollars and fifty-two cents	11 52
Seven dollars and thirty-two cents	7 82


STATE

TAX.

HANCOCK COUNTY WILD LANDS-Continued.

Townships.	Tax.	
NO. 16, MIDDLE DIVISION, part of, being the east part of section 13, section 14, south half of section 15, and that part of the south half of section 26 lying west of the Narraguagas river. the east part of section 20, all of section 21 and that part of the north half of section 22 lying west of the Narraguagas river. Said land is reputed to be owned by Jasper Wyman and contains two thousand seven hundred four acres, more or less	Sixteen dollars and twenty-two cents	16 22
. NO. 16, MIDDLE DIVISION, part of, being section 30 in said township, reputed to be owned by Jasper Wyman & Son and containing six hundred forty acres, more or less	Three dollars and eighty-four cents	3 84
NO. 16, MIDDLE DIVISION, part of, being that part of section 36 lying east of the Narragnagas river. Said land is reputed to be owned by W. M. Nash and contains five hundred forty acres, more or less	Three dollars and twenty-four cents	3 24
NO. 16, MIDDLE DIVISION, part of, being section 18, the west part of section 20 and the south half of section 33. Said land is reputed to be owned by A. Campbell & Co., and contains one thousand four hundred acres, more or less	Bight dollars and forty cents	8 40
. NO. 16, MIDDLE DIVISION, part of, being section 9 in said township, in common and undivided. Said section is reputed to be owned by the William Freeman estate, et al, and contains six hundred forty acres, more or less	Three dollars and eighty-four cents	3 84
NO. 16, MIDDLE DIVISION, part of, being the west part of section 13 in said township, containing two hundred sixteen acres, more or less	One dollar and thirty cents	1 30

- T. NO. 16. MIDDLE DIVISION, part of, being a lot ln section 7 in said township, bounded and described as follows: On the north, east and south by land said to be owned by A. Campbell & Co., et als; on the west by the east line of the town of Eastbrook. Said lot is reputed to be owned by J. D. Crimmins and contains fifty acres, more or less______
- MOOSE HILL PLANTATION, (formerly T. No. 21, Middle Division), containing twenty-two thousand eighty acres, more or less
- T. NO. 22, M. D., part of, being a tract of land in the northeast corner of said township, bounded and described as follows: Beginning at the southeast corner of T. No. 28, M. D., thence west along the south line of said T. No. 28, M. D., two miles, more or less; thence south one mile and a half, more or less; thence east one mile, more or less; thence south one-half mile, more or less; thence east one mile to the west line of Beddington; thence north along the west line of Beddington two miles, more or less, to the point begun at, excepting from said description a reservation of 195 acres on the shore of Chalk Pond. Said described land, with the exception noted, is reputed to be owned, in common and undivided, by A. Campbell & Co., et als, and contains two thousand forty-five acres, more or less.
- T. NO. 22, M. D., part of, being a tract of land in the northeast part of said township, bounded and described as follows: Beginning at the northeast corner of the Public Lot that lies in the north part of said township; thence north 160 rods, more or less, to land said to be owned by A. Campbell & Co., et als; thence east along the line of said Campbell's land 320 rods, more or less; thence south 160 rods, more or less; thence west 320 rods to the point of beginning. Said lot, known as a "ticket lot," is reputed to be owned by A. Campbell & Co., and contains three hundred twenty acres, more or less.



Townships.	Tax.	
NO. 22, M. D., part of, being a tract of land in the east part of said township, bounded and described as follows: Beginning on the east line of said township two miles, more or less, from the northeast corner of said township and on the south line of land said to be owned by A. Campbell, et als, thence west along the south line of A. Campbell & Co., et als, one mile and a half, more or less; thence south two miles and a half, more or less; thence east one and a half miles to the east line of T. No. 22, M. D.; thence north along said east line two miles, more or less, to the point begun at. Said land is reputed to be owned by G. R. Campbell & Co., and contains two thousand four hundred acres, more or less.	Fourteen dollars and forty cents	14 40
NO. 22, M. D., part of, being a tract of land bounded and de- scribed as follows: Beginning at the southwest corner of the town of Beddington; thence north along said west line one mile and a half, to the south line of land said to be owned by; G. R. Campbell & Co.; thence west along the south line of said Campbell one and a half miles, more or less; thence north along the west line of said Campbell two and a half miles, more or less, to the south line of land said to be owned by A. Campbell; thence west along the south line of said Campbell one-half mile, more or less, to the northeast corner of the Public Lot lying in the north half of said township; thence northerly along the west line of land of A. Campbell & Co. and A. Campbell & Co., et als, to the south line of T. No. 28, M. D.; thence west along said south line four miles, more or less, to the east line, more or less, to the north line of T. No. 16, M. D.; thence east along said north line, six miles, more or less, to the point begun at, excepting from said description the Public Lots, in said township, of 960 acres. Said described land is reputed to be owned by Whitcomb, Haynes & Co., and contains, exclusive of Public Lots, seventeen thousand one hundred twenty acres, more or less	One hundred two dollars and seventy-two cents	102 72

T. NO. 22, M. D., part of, being a lot of land lying on the east line of said township, being that parcel of land containing Chalk Pond. Said lot contains one hundred ninety-five acres, more or less

- T. NO. 28, M. D., part of, in common and undivided, being the "two-mile strip," so called, in the east part of said township, bounded and described as follows: On the north by the south line of T. No. 34, M. D.; on the east by the west line of T. No. 29, M. D.; on the south by the north line of T. No. 22, M. D.; on the west by land said to be owned by J. W. M. & F. C. Nash and by the Public Lots, not including in said description a ticket lot, so called numbered 33 and containing 160 acres. Said described land is reputed to be owned by W. M. Nash, et als, and contains, exclusive of said ticket lot, seven thousand five hundred twenty acres, more or less.
- T. NO. 28. M. D., part of, in common and undivided, being the half-mile strip, so called, in the east half of said township, bounded and described as follows: On the north by the south line of T. No. 34, M. D.; on the east by the two-mile strip, so called, and said to be owned by W. M. Nash, et als; on the south by the north line of T. No. 22, M. D.; on the west by land said to be owned by Whitcomb. Haynes & Co., not including in said description that part of the Public Lots that lie within the bounds of said half-mile strip here described. Said strip is reputed to be owned by J. W. M. & F. C. Nash and contains, exclusive of said Public Lots, one thousand six hundred acres, more or less.

T. NO. 23, M. D., part of, being the west part of said township, bounded and described as follows: On the north by the south line of T. No. 34, M. D.; on the east by the half-mile strip, so called, and said to be owned by J. W. M. & F. C. Nash; on the south by the north line of T. No. 22, M. D.; on the west by the east line of the town of Aurora. Said land is reputed to be owned by Whitcomb, Haynes & Co., and contains, exclusive of Public Lot, twelve thousand nine hundred nineteen acres, more or less.

One dollar and three cents 1 03 Seventy-eight dollars and ninety-six cents..... 78 96 Sixteen dollars and eighty cents 16 80 One hundred thirty-five dollars and sixty-five cents_____ 135 65

STATE TAX.

HANCOCK COUNTY WILD LANDS-Continued.

Townships.	Tax.	
T. NO. 28, M. D., part of, being lot 33, a ticket lot, so called, in common and undivided, lying northeast of and cornering on the Public Lot that lies in the south half of said township. Said lot is reputed to be owned by Nichols & Campbell and contains one hundred sixty acres, more or less.	One dollar and sixty-eight cents	1 63
T. NO. 32, M. D., part of, being a strip of land in the eastern part of the township, bounded and described as follows: Beginning at the southeast corner of the town of Greenfield; thence west along the south line of said Greenfield one and a half miles; thence south one mile; thence west 50 rods; thence south one mile: thence east 80 rods to the northwest corner of tacket lot. so called, numbered 19; thence 160 rods in the same direction along the north line of said ticket lot; thence south 160 rods along the east line of said ticket lot; thence south 160 rods along the north line of said ticket lot; thence south three miles and a half to the north line of faid town of Amherst; thence east along the north line of faid town of Amherst one and a half miles to the west line of Great Pond Plantation; thence north along the west line of said Great Pond Plantation six miles, to the point of beginning, not including in said description the farm lots of B. F. Jackson and C. H. Jackson, in the north part of said described land. Said described land is reputed to be owned by R. B. Dunning and contains, exclusive of said farm lots, five thousand five hundred sixty acres, more or less	Forty-one dollars and seventy cents	41 70
T. NO. 32, M. D., part of, being a ticket lot, so called, numbered 19, in the northeast quarter of said township, bounded on the north, east and south by land said to be owned by R. B. Dun- ning and on the west by land said to be owned by Whitcomb, Haynes & Co., according to the plan of said township made by Rufus Putnam, in 1786. Said lot is reputed to be owned by Buzzell & Engel, in common and undivided, and contains one hundred sixty acres, more or less		

STATE TAX.

T. NO. 32, M. D., part of, being a tract of land lying in the easu half of said township bounded and described as follows: Beginning on the south line of the town of Greenfield one and a half miles from the southeast corner of said town: thence south one mile; thence west 80 rods; thence south one mile; thence east 80 rods to the west line of ticket lot number 19; thence south along the west line of said ticket lot 160 rods and in the same direction three miles and a half to the north line of the town of Amherst; thence west along the north line of said Amherst one and a half miles to the center line of T. 32, M. D.: thence north along said center line six miles to the south line of Greenfield; thence east along said south line of Greenfield one and a half miles, to the point begun at, not including in said description the Public Lots and ticket lot number 23. Said described land is reputed to be owned by Whitcomb, Haynes & Co., and contains, with the exceptions noted, four thousand eight hundred acres, more or less

N

- T. NO. 32, M. D., part of, being the west half of said township, in common and undivided. Said west half is reputed to be owned by Henry Prentiss estate and contains eleven thousand two hundred acres, more or less______
- T. NO. 32, M. D., part of, being a farm lot in the northeast part of said township. Said lot is reputed to be owned by BenJ. F. Jackson and contains one hundred acres, more or less.
- T. NO. 32, M. D., part of, being a farm lot in the northeast part of said township. Said lot is reputed to be owned by M. W. Jackson and contains one hundred acres, more or less------
- GREAT POND PLANTATION, (formerly T. No. 33, M. D.), containing twenty-two thousand eighty acres, more or less.....

Thirty-six dollars	36 0	ø
One dollar and twenty cents	14	80
Eighty-four dollars	34 (0
Ninety cents	1	90
Ninety cents	!	2 0
One hundred sixty-five dollars and sixty cents	165	50

STATE TAX.

HANCOCK COUNTY WILD LANDS-Continued.

Townships.	Tax.	
T. NO. 34, MIDDLE DIVISION, part of, being a mile and a half strip in the north half of said township, in common and un- divided, bounded and described as follows: On the north by the south line of township No. 40, M. D.; on the east by the west line of township No. 35, M. D.; on the south by land said to be owned by A. Campbell, and W. M. Nash et als; on the west by the east line of Great Pond Plantation. Said land is reputed to be owned by Engene Hale, et als, and contains five thousand seven hundred sixty acres, more or less	Sixty-nine dollars and twelve cents	69 13
T. NO. 34, MIDDLE DIVISION, part of, being the south three- quarters of said township, in common and undivided, bounded and described as follows: On the north by land said to be owned by Eugene Hale, et als; on the east by the west line of township No. 35, M. D.; on the south by the north line of town- ship No. 28, M. D.; on the south by the east line of Great Pond Plantation; not including in the above description the ticket lots, so called, numbered 25, 34, 47 and 55, and the Public Lots, the ticket lots and the Public Lots being according to a plan of said township made by Rufus Putnam, in 1786, and recorded in the Land Office of the State of Maine, all of which ticket lots lie in the south three-quarters of said township. The said south three-quarters of said township, with the exceptions noted, is owned by A. Campbell, W. M. Nash, et als, and con- tains fitteen thousand five hundred twenty acres, more or less	One hundred eighty-six dollars and twenty-four cents	186 24
C. NO. 34, MIDDLE DIVISION, part of, being a ticket lot, so called, numbered 25 and lying in the south half of said town- ship, according to a survey and plan of said township made and returned to the Land Office of the Commonwealth of Massa- chusetts by Rufus Putnam, in 1786. Said lot is reputed to be owned by A. Campbell & Co., and contains one hundred sixty acres, more or less	One dollar and ninety-two cents	1 92

		-
T. NO. 34, MIDDLE DIVISION, part of, being a ticket lot, so called, numbered 34 according to a survey and plan of said township made and returned to the Land Office of the Common- wealth of Massachusetts by Rufus Putnam, in 1786. Said lot is reputed to be owned by Whitcomb, Haynes & Co., and con- tains three hundred twenty acres, more or less	Three dollars and eighty-four cents	3 84
T. NO. 34, MIDDLE DIVISION, part of, being two ticket lots, so called, numbered 47 and 55, according to a survey and plan of said township made by Rufus Putnam, in 1786. Said lots are reputed to be owned by J. W. M. Nash, et al, in common and undivided, and contain three hundred twenty acres, more or less	Three dollars and eighty-four cents	3 84
T. NO. 35, MIDDLE DIVISION, part of, being the east half of said township, in common and undivided. Said east half of said township is reputed to be owned by E. B. Curtis, et als, and contains, exclusive of Public Lot, ten thousand eight hundred eighty acres, more or less	Fifty-seven dollars and twelve cents	57 12
T. NO. 35, MIDDLE DIVISION, part of, being a tract of land lying in the northwest part of said township, bounded and described as follows: On the north by the south line of township No. 41, M. D.; on the east by land said to be owned by E. B. Curtis, et als; on the south by land said to be owned by E. D. O'B. Hol- way, et al, and by the Public Lot; on the west by the east line of township No. 34, M. D. Said land is reputed to be owned by E. B. Curtis, et al, and contains three thousand eight hun- dred eighty-four acres, more or less	Twenty-nine dollars and thirteen cents	29 13
T. NO. 35. MIDDLE DIVISION, part of, being a tract of land lying in the northwest part of said township, bounded and described as follows: On the north by land said to be owned by E. B. Curtis, et als; on the east by the Public Lot; on the south by land said to be owned by W. M. Nash; on the west by the east line of township No. 34, M. D. Said land is reputed to be owned by L. O'B. Holway, et al, in common and undivided, and contains six hundred forty acres, more or less	Four dollars and eighty cents	4 80

STATE TAX.

1219 Спар. 446

STATE

TAX.

HANCOCK COUNTY WILD LANDS-Continued.

Tax.	
Seventeen dollars and sixty-four cents	17 64
Seventeen dollars and sixty-four cents	17 64
Thirty-one dollars and sixty-eight conts	31 63
	Thirty-one dollars and sixty-eight cents

- T. NO. 39, MIDDLE DIVISION, part of, being that part of lot 23 lying east of Buffalo Stream, in said township, according to a survey and plan of said township made and returned to the Land Office of the Commonwealth of Massachusetts by Rufus Putnam, in 1786. Said lot, known as the "Tannery Lot," is reputed to be owned by the Hancock Leather Co., and contains one hundred acres, more or less.....
- T. NO. 39, MIDDLE DIVISION, part of, being lots 35, 36 and 51, in said township, according to a survey and plan of said township made and returned to the Land Office of the Commonwealth of Massachusetts by Rufus Putnam, in 1786. Said lots are reputed to be owned by Eugene Hale, et als, in common and undivided, and contain eight hundred acres, more or less

- STATE TAX

Townships.	Tax.	
C. NO. 40. MIDDLE DIVISION, part of, being a small tract of land on the extreme point of the peninsula extending from the north into Nicatous Lake: also two small islands in said lake. Said land is reputed to be owned by the Darling heirs, and contains twenty acres, more or less	Twenty cents	20
C. NO. 41, MIDDLE DIVISION, according to a survey and plan of said township made and returned to the Land Office of the Commonwealth of Massachusetts by Rufus Putnam, in 1786. Said township is reputed to be owned by the H. E. Prentiss estate, et als, in common and undivided, and contains twenty- two thousand eighty acres, more or less	Two hundred ninety-eight dollars and eight cents	298-08
BUTTER ISLAND. Said island is reputed to be owned by Harri- man Brothers and contains two hundred sixty acres, more or less	Eight dollars and forty cents	8 40
EAGLE ISLAND. Said island is reputed to be owned by E. C. Quinn and contains three hundred acres, more or less	Fifteen dollars	15 00
SPRUCE HEAD. Said island is reputed to be owned by Mrs. J. S. Eaton and contains two hundred forty acres, more or less	Two dollars and fifty-seven cents	2 57
BEAR ISLAND. Said island is reputed to be owned by Caroline W. Andrews and contains forty acres, more or less	Forty-three cents	43
BEACH ISLAND. Said island is reputed to be owned by Fred A. Carver and contains seventy-five acres, more or less	One dollar and eighty cents	I 80
HOG ISLAND. Said island is reputed to be owned by Fred A. Carver and contains seventy-five acres, more or less	Four dollars and eighty cents	4 80
BRADBURY'S ISLAND. Said island is reputed to be owned by J. M. Vogell and contains one hundred fifty acres, more or less	Three dollars and sixty cents	3 60

.

HANCOCK COUNTY WILD LANDS-Concluded.

POND ISLAND, NEAR LITTLE DEER ISLE. Said island is re- puted to be owned by Fred A. Carver, and contains thirty-two acres, more or less	Sixty cents	60
WESTERN ISLAND. Said island is reputed to be owned by J. M. Vogell and contains twenty-seven acres, more or less	Sixty cents	60
LITTLE SPRUCE ISLAND. Said island is reputed to be owned by Freeman C. Leadbetter and contains forty acres, more or less	Seventy-five cents	75
MARSHALL'S ISLAND. Said island is reputed to be owned by M. D. Lane and contains eight hundred forty-three acres, more or less	Fifteen dollars	15 00
PICKERING'S ISLAND. Said island is reputed to be owned by Stacy B. Collins and contains three hundred acres, more or less	` Nine dollars and ninety cents	9 90
Total	Three thousand two hundred thirty-four dollars and thirty-two cents	\$3,234 32

-

~

н

.

•

Townships.	Tax.	
No. 3, North Division		\$10 08
No. 4, North Division	Ten dollars and eight cents	10 08
No. 7, South Division	Seventy-eight cents	78
No. 10	One dollar and ninety-two cents	1 92
No. 16, Middle Division	Four dollars and thirty-two cents	4 32
No. 22, Middle Division	Four dollars and thirty-two cents	4 32
No. 28, Middle Division	Eight dollars and sixty-four cents	8 64
No. 32, Middle Division	Five dollars and seventy-six cents	5 76
No. 34, Middle Division	Ten dollars and eight cents	10 08
No. 35, Middle Division	Four dollars and thirty-two cents	4 32
No. 39, Middle Division	Six dollars and forty-eight cents	648
No. 40, Middle Division	Seven dollars and ninety-two cents	792
No. 41. Middle Division	Eleven dollars and fifty-two cents	11 52
Total	Eighty-six dollars and twenty-two cents	\$86 22

.

÷

9

KENNEBEC COUNTY.

Towns.	Tax.	
Albion	One thousand one hundred thirty-nine dollars and twen-	\$1.139 20
Augusta	ty cents Twenty-two thousand five hundred eighty-eight dollars	22,588 24
Belgrade	and twenty-four cents One thousand four hundred dollars and ninety-seven	1.400 97
Senton	cents One thousand five hundred one dollars and sixty-eight	1,400 97
belsea	cents Six hundred ninety-six dollars and seventy-eight cents	696 78
Thina	One thousand six hundred twenty-eight dollars and sixty-	1,628 64
linton	four cents One thousand seven hundred fifty-three dollars and	1,028 01
armingdale	twenty-three cents One thousand six bundred forty dollars and twenty-	1,753 23
Payette	seven cents	677 59
ardiner	Eleven thousand twelve dollars and thirty-six cents	1 1,01 2 36
Hallowell	Four thousand four hundred seventy-eight dollars and	4 (70 70
itchfield	thirteen cents One thousand seventy-eight dollars and thirty-five cents	4,478 13 1,078 35
lanchester	Eight hundred seventy-three dollars and fifty-four cents	873 54
Ionmouth	One thousand nine hundred sixty dollars and twenty-	1.960 27
fount Vernon	seven cents One thousand seven dollars and seventy-seven cents	1,960 27 1,007 77
akland	Two thousand nine hundred eighty-five dollars and nine-	0.005 10
ittston	teen cents One thousand four hundred six dollars and fourteen	2,985 19
andolph	Nine hundred one dollars and ninety-nine cents	1,406 14 901 99

4

Towns. Tax. Readfield One thousand five hundred dollars and seventy-seven cents _____ 1,500 77 Rome _____ Three hundred fourteen dollars and seventy-six cents_____ 314 76 Sidney ______ One thousand two hundred fifty-three dollars and fiftynine cents 1.253 59 Vassalborough Three thousand one hundred thirty-one dollars and ninety-six cents 3,131 96 Vienna Three hundred eighty-three dollars and seventy-nine cents 383 79 Waterville Eighteen thousand eight hundred sixty-seven dollars and thirty cents _____ 18.867 30 Wayne _____ Seven hundred four dollars and thirteen cents------704 13 West Gardiner Nine hundred twenty-five dollars and fourteen cents_____ 925 14 Seven hundred fifty-six dollars and eighteen cents_____ Windsor 756 18 Window _____ Six thousand nine hundred nineteen dollars and twentythree cents _____ 6,919 23 Three thousand eight hundred eighty-six dollars and six-Winthrop ty-seven cents 3,886 67 Unity Pl. _____ Forty-seven dollars and forty-five cents_____ 47 45 Total Ninety-seven thousand four hundred twenty-one dollars and thirty-one cents_____ \$97.421 31

KENNEBEC COUNTY-Concluded.

KNOX COUNTY.

KNOX COUNTY.		
Towns.	Tax.	
Appleton		\$751 36
Camden		7,181 48
Cushing	Three hundred eighty-seven dollars and thirty-three cents	3 87 3 3
Friendship	Six hundred ninety-six dollars and ten cents	696 10
Hope	Six hundred eleven dollars and seventy cents	611 70
Eurricane Isle	One hundred seventy-five dollars and fifty-nine cents	175 5 9
North Haven	Seven hundred eighty-two dollars and seventy-six cents	782 76
Rockland	Seventeen thousand sixty dollars and eighty-seven cents	17,060 87
Rockport	Four thousand one hundred fifty-four dollars and eighty-	4.154 88
South Thomaston		1,134 29
St. George		1,134 29
Luomaston	Three thousand eight hundred one dollars and eighty-	,
Union	eight cents One thousand five hundred thirty-two dollars and fifteen	3,801 88
Vinalhaven	Two thousand one hundred ten dollars and twenty-one	1,532 15
Warren	cents Two thousand five hundred twenty-three dollars and	2,110 21
Washington	nine cents	2,523 09 817 04
Criehaven Pl.	Sixty dollars and ninety-two cents	60 92
Matinicus Isle Pl	One hundred sixteen dollars and sixty-eight cents	116 68
Muscle Ridge Pl	One hundred five dollars	105 00
Total		\$45,211 61

STATE TAX.

1227

STATE

TAX.

One thousand eight hundred twelve dollars and thirty- seven cents Two thousand eight hundred seven dollars and sixty-one cents Four hundred fourteen dollars and twenty-nine cents	1,812 37 2,807 61 414 29
Two thousand six hundred thirty-seven dollars and thir- ty cents One thousand four hundred fifty-one dollars and six cents One thousand forty-six dollars and nine cents	2,637 30 1,451 03 1,046 09
Five hundred sixty dollars and seventy-nine cents One thousand two hundred eighty-six dollars and forty- two cents Two thousand forty-seven dollars and sixty-three cents	560 79 1,286 42 2,047 63
Seven hundred thirty-one dollars and forty-five cents One hundred seventy-nine dollars and eight cents	731 45 179 08
One thousand one hundred forty-eight dollars and twen- ty-six cents Three thousand two hundred ninety-nine dollars and thirty-eight cents Two hundred seventy-four dollars and thirty-six cents_	1,148 26 3,299 38 274 36

1,250 50

1,446 23

115 74

\$498 93

LINCOLN COUNTY.

Tax.

Four hundred ninety-eight dollars and ninety-three cents

One thousand two hundred fifty dollars and fifty cents ...

One thousand four hundred forty-six dollars and twenty-

three cents One hundred fifteen dollars and seventy-four cents_____

Twenty-three thousand seven dollars and forty-nine cents \$23,007 49

101115.
alna
Boothbay
Boothbay Harbor
Bremen
Bristol
Damariscotta
Dresden
Edgecomb
lefferson
Newcastle
Nobleborough
Somerville
Southport
Waldoboro
Westport
Whitefield
Wiscasset
Monhegan Pl.
Total

Town

Towns.	Tax.	
Albany	Four hundred seventy-one dollars and seven cents	\$471 07
Andover	Seven hundred ninety-two dollars and twenty-nine cents	792 29
Bethel	Two thousand eight hundred fifty-three dollars and sixty- five cents	2,853 65 943 51
3uckfield	One thousand two hundred sixty-seven dollars and nine- ty-three cents	1,267 93 290 37
Canton	Nine hundred eighty-five dollars and eighty cents	985 80
Denmark	One thousand two dollars and twenty-three cents	1,002 23
Dixfield	One thousand one hundred eighty-three dollars and nine	1.183 09
ryeburg	Two thousand three hundred ninety-seven dollars and	2,397 30
ilead	thirty cents Three hundred eighty-three dollars and ninety cents	383 90
rafton	Two hundred ninety-four dollars and seventy-eight cents	294 78
reenwood	Five hundred fifty dollars and eighty-three cents	550 83
Ianover	Two hundred forty-three dollars and fifty-six cents	243 56
Iartford	Eight hundred seventy-two dollars and ninety-five cents	872 95
Iebron	Six hundred seventy-seven dollars and seventy-five cents One thousand one hundred twenty-nine dollars and sixty cents	677 75 1.129 60
ovell	One thousand one hundred eighty-two dollars and ninety- two cents	1,129 00

STATE TAX.

STATE TAX.

Towns. Tax. One hundred fifty-eight dollars and fifty-six cents_____ 158 56 Mason _____ One thousand seven hundred eighty-three dollars and Mexico seventy-four cents ______ Four hundred one dollars and seventy-seven cents_____ 1.783 74 Newry 401 77 Norway Three thousand nine hundred forty-seven dollars and fifty-nine cents _____ 3,947 59 Oxford _____ One thousand four hundred forty-five dollars and four cents _____ 1,445 04 Four thousand two hundred seventy-four dollars and Paris _____ nine cents 4,274 09 Seven hundred sixty-three dollars and five cents Peru 763 05 Porter Seven hundred twelve dollars and seventy-one cents-----712 71 Three hundred thirty-four dollars and thirty-seven cents Roxbury _____ 334 37 Nine thousand seven hundred forty-two dollars and seven Rumford cents _____ 9,742 07 Three hundred thirty dollars and fifty-four cents-----Stoneham 330 54 Stow ______ Four hundred fourteen dollars and twelve cents_____ 414 12 Eight hundred forty-one dollars and forty cents_____ 841 40 Sumner Five hundred four dollars and four cents_____ 504 04 Sweden Three hundred sixty dollars and forty-four cents-----Upton 360 44

OXFORD COUNTY-Concluded.

Waterford	Nine hundred twenty-three dollars and ninety-six cents	923 96
Woodstock	Eight hundred fifteen dollars and forty-three cents	815 43
Milton Pl.	One hundred ninety-seven dollars and seventy cents	197 70
Total	Forty-five thousand four hundred seventy-four dollars	\$45,474 15

STATE	
TAX.	

OXFORD COUNTY WILD LANDS.

FRYEBURG ACADEMY GRANT, part of, being lots 1, 2, 3, 4, 5 and 6, in the fifth range of lots in said grant; lots 4, 6 and 9 in the sixth range of lots in said grant; lots 7, 8, and the north half of lot 2 in the seventh range of lots in said grant; lot 4, in the eighth range of lots in said grant. Said lots are reputed to be owned by Mrs. Lucinda E. Bean and contain one thousand two hundred acres, more or less	Nineteen dollars and eighty cents	\$19 30
east corner of said grant. Said lot contains forty-nine acres, more or less		
FRYEBURG ACADEMY GRANT, part of, being lot 2 in the south-	Eighty-one cents	81
the fifth range of lots in said grant. Said lot contains twenty- one acres, more or less	Thirty-five cents	35
FRYEBURG ACADEMY GRANT, part of, being lot 5, In the sixth range of lots in said grant. Said lot is reputed to be owned by F. B. Brooks and R. F. Cross, in common and undivided, and contains one hundred acres, more or less	One dollar and sixty-five cents	165
FRYEBURG ACADEMY GRANT, part of, being lot 8, in the sixth range of lots in said grant. Said lot is reputed to be owned by Henry F. Stiles and contains one hundred fifty acres, more or less	Two dollars and forty-eight cents	2 43
FRYEBURG ACADEMY GRANT, part of, being lot 1 in the seventh range of lots in said grant. Said lot is reputed to be owned by W. A. Farwell, et als, and contains eighty-eight acres, more or less	One dollar and forty-five cents	1 45

	FRYEBURG ACADEMY GRANT, part of, being lots 1, 2 and 3 and the gore easterly of lot 1, in the eighth range of lots in said township. Said described land is reputed to be owned by Hast- ings Brothers, et al, in common and undivided, and contains two hundred four acres, more or less	
78	FRYEBURG ACADEMY GRANT, part of, being lot 7, in the fifth range of lots in said grant; lot 7 in the sixth range of lots in said grant. Said lots are reputed to be owned by Allison Brown and contain one hundred fifty acres, more or less	, ,
	FRYEBURG ACADEMY GRANT, part of, being lots 8 and 9 in the fifth range of lots in said grant. Said lots are reputed to be owned by the C. S. Edwards heirs and contain two hundred two acres, more or less	
•	FRYEBURG ACADEMY GRANT, part of, being lot 1 in the sixth range of lots in said grant. Said lot contains one hundred acres, more or less	
	FRYEBURG ACADEMY GRANT, part of, being lot 2 in the sixth range of lots in said grant. Said lot contains one hundred acres, more or less	
	FRYEBURG ACADEMY GRANT, part of, being lot 3 in the sixth range of lots in said grant. Said lot contains one hundred acres, more or less	
	FRYEBURG ACADEMY GRANT, part of, being lot 3 in the seventh range of lots in said grant. Said lot contains one hundred acres, more or less	
	FRYEBURG ACADEMY GRANT, part of, being lot 4 in the seventh range of lots in said grant. Said lot contains one hundred acres, more or less	
	FRYEBURG ÀCADEMY GRANT, part of, being lot 5 in the seventh range of lots in said grant. Said lot contains one hundred acres, more or less	
	FRYEBURG ACADEMY GRANT, part of, being lot 6 in the seventh range of lots in said grant. Said lot contains one hundred acres, more or less	

.

Three dollars and thirty-seven cents	3 37
Two dollars and forty-eight cents	2 48
Three dollars and thirty-three cents	3 3 3
One dollar and sixty-five cents	1 65
One dollar and sixty-five cents	1 65
One dollar and sixty-five cents	1 65
One dollar and sixty-five cents	1 65
One dollar and sixty-five cents	1 65
One dollar and sixty-five cents	1 65
One dollar and sixty-five cents	1 65

STATE TAX.

ſ

Снар. 446

1233

OXFORD COUNTY WILD LANDS--Continued.

Townships.	Tax.	
FRYEBURG ACADEMY GRANT, part of, being lot 9 in the seventh range of lots in said grant. Said lot contains one hundred acres, more or less	One dollar and sixty-five cents	1 65
FRYEBURG ACADEMY GRANT, part of, being the south half of lot 2 in the seventh range of lots in said grant. Said described land contains fifty acres, more or less	Eighty-three cents	83
FRYEBURG ACADEMY GRANT, part of, being lot 5 in the eighth range of lots in said grant. Said lot contains one hundred acres, more or less	One dollar and sixty-five cents	1 65
FRYEBURG ACADEMY GRANT, part of, being lot 6 in the eighth range of lots in said grant. Said lot contains one hundred fifty acres, more or less	One dollar and sixty-five cents	1 65
FRYEBURG ACADEMY GRANT, part of, being lot 7 in the eighth range of lots in said grant. Said lot contains one hundred acres, more or less	One dollar and sixty-five cents	1 65
FRYEBURG ACADEMY GRANT, part of, being lot 1 in the ninth range of lots in said grant. Said lot contains twelve acres, more or less	Twenty cents	20
FRYEBURG ACADEMY GRANT, part of, being lot 2 in the ninth range of lots in said grant. Said lot contains thirty-slx acres, more or less	Fifty-nine cents	59
FRYEBURG ACADEMY GRANT, part of, being lot 3 in the ninth range of lots in said grant. Said lot contains one hundred twelve acres, more or less	One dollar and fifty-one cents	1 51

FRYEBURG ACADEMY GRANT, part of, being lot 4 in the ninth range of lots in said grant. Said lot contains one hundred three acres, more or less	One dollar and thirty-nine cents
T. A. NO. 1, (Riley), part of, being lots 1, 2, 3, 4, 5 and that part of lot 6 lying easterly of the height of land in the second range of lots in said township; lots 1, 2, 3, 4, 5, and that part of lot 6 lying easterly of the height of land in the third range of lots in said township; lots 1, 3, 4, 5, 6, and that part of lot 7 lying easterly of the height of land in the fourth range of lots in said township; lots 5 and 6 and that part of lots of lots 1 and southerly of the height of land in the fifth range of lots in said township; lots 3, 4, 5, 6, 7, and that part of lot 8 lying easterly and southerly of the height of land in the fifth range of lots in said township; lots 3, 4, 5, 6, 7, and that part of lot 8 lying easterly and southerly of the height of land in the sixth range of lots in said township; lots 1, 3, 4, 5, 6, 7, and that part of lots 8 lying easterly and southerly of the height of land in the sevent hrange of lots in said township; lot 1, west half of lot 8, that part of lot 6 not included in the Public Lot, and lots 7, 8 and 9 in the eighth range of lots in said township; lots 1, 2, 3, 4, 5, 6, 7, 8 and 9 in the eighth range of lots in said township; lots 1, 2, 3, 4, 5, 6, 7, 8 and 9 in the ther trange of lots in said township; lots 1, 2, 3, 4, 5, 6, 7, 8 and 9 in the there there are of lots in said township; lots 1, 2, 3, 4, 5, 6, 7, 8 and 9 in the twelfth range of lots in said township; lots 1, 2, 3, 4, 5, 6, 7, 8 and 9 in the twelfth range of lots in said township; lots 1, 2, 3, 4, 5, 6, 7, 8 and 9 in the thirdeenth range of lots in said township; lots 1, 2, 3, 4, 5, 6, 7, 8 and 9 in the fuffeenth range of lots in said township; lots 1, 2, 3, 4, 5, 6, 7, 8 and 9 in the twelfth range of lots in said township; lots 1, 2, 3, 4, 5, 6, 7, 8 and 9 in the twelfth range of lots in said township; lots 1, 2, 3, 4, 5, 6, 7, 8 and 9 in the fuffeenth range of lots in said township; lots 1, 2, 3, 4, 5, 6, 7, 8 and 9 in the fuffeenth range of lots in said township; lots 1, 2, 3, 4, 5, 6, 7, 8 and 9 in t	Three hundred twelve dollars and eighty-eight cents
T. A. NO. 1, (Riley), part of, being lots 1, 2, 3, 4 and 5 in the first range of lots in said township, according to a survey and plan of said township made by E. McC. Macy, in 1905. Said lots are reputed to be owned by the International Paper Co., et als, in common and undivided, and contain one thousand five hundred twenty-two acres, more or less	Twenty dollars and fifty-five cents
reputed to be owned by the International Paper Co., et als, in	Twenty dollars and fifty-five cents

1 39 _____

STATE TAX.

312 88

20 **5**5

11

OXFORD COUNTY WILD LANDS-Continued.

Townships.	Tax.	
T. A. NO. 1. (Riley), part of, being lots 6. 7, 8 and 9 in the first range of lots in said township; lots 7, 8 and 9 and that part of lot 6 that lies westerly of the height of land in the second range of lots in said township; lots 7, 8 and 9 and that part of lot 6 lying westerly of the height of land in the third range of lots in said township; lots 8, 9 and that part of lot 6 lying westerly of the height of land in the third range of lots in said township; lots 8, 9 and that part of lot 7 that lies westerly of the height of land in the fourth range of lots in said township; lot 9 and that part of lots 7 and 8 lying westerly and northerly of the height of land in the fifth range of lots in said township; lot 9 and that part of lots i lying westerly of the height of land in the sixth range of lots in said township; that part of lots 8 and 9 lying northerly and westerly of the height of land in the seventh range of lots in said township; cording to a survey and plan of said township made by E. McC. Macy, in 1905. Said described land is reputed to be owned by the Geo. W. Blanchard & Son Co., and contains four thousand four hundred forty acres, more or less	Twenty-six dollars and sixty-four cents	26 64
T. A. NO. 1. (Riley), part of, being lot 2 in the fourth range of lots in said township, according to a survey and plan of said town- ship made by E. McC. Macy, in 1905. Said lot is reputed to be owned by Charles O. Demerritt and contains two hundred thirty-three acres, more or less	Five dollars and fifty-nine cents	5 59
T. A. NO. 1. (Riley), part of, being lots 1 and 3 in the fifth range of lots in said township; lot 1 in the sixth range of lots in said township; the southwest quarter of lot 2 and the east half of lot 3 in the eighth range of lots in said township, according to a survey and plan of said township made by E. McC. Macy, 'n 1905. Said described land is reputed to be owned by the Alonzo Fifield estate and contains eight hundred forty-five acres, more or less	Twenty dollars and twenty-eight cents	20 28

Fi	T. A. NO. 1, (Riley), part of, being lot 2 in the fifth range of lots in said township; lot 2 in the sixth range of lots in said township; the east half of lot 2 in the eighth range of lots in said town- ship, according to a survey and plan of said township made by E. McC. Macy, in 1905. Said lots are reputed to be owned by S. N. Littlehale and contain six hundred sixty-six acres, more or less	
Fi	T. A, NO. 1, (Riley), part of, being lot 4 in the fifth range of lots in said township, according to a survey and plan of said town- ship made by E. McC. Macy, in 1905. Said lot is reputed to be owned, in common and undivided, by the Alonzo Fifield estate, et al, and contains two hundred eighteen acres, more or less	
Th	T. A. NO. 1. (Riley), part of, being lot 2 in the seventh range of lots in said township and the northwest quarter of lot 2 in the eighth range of lots in said township, according to a survey and plan of said township made by E. McC. Macy, in 1905. Said described land is reputed to be owned by J. A. Twaddle and contains two hundred eighty-one acres, more or less	
Th	T. A. NO. 1. (Riley), part of, being lot 3 in the ninth range of lots in said township, according to a survey and plan of said town- ship made by E. McC. Macy, in 1905. Said lot is reputed to be owned by one Mason and contains two hundred twenty-two acres, more or less	
On	T. A. NO. 1. (Riley), part of, being the north half of lot 9 in the thirteenth range of lots in said township, according to a survey and plan of said township made by E. McC. Macy, in 1905. Said described land is reputed to be owned by T. E. Estes and contains one hundred nineteen acres, more or less	
	T. A. NO. i. (Riley), part of, being the south half of lot 9 in the thirteenth range of lots in said township, according to a survey and plan of said township made by E. McC. Macy, in 1905. Said described land is reputed to be owned by Hastings Brothers and contains one hundred fourteen acres, more or less	
	T. A. NO. 1, (Riley), part of, being lot 1 in the fifteenth range of lots in said township, according to a survey and plan of said township made by E. McC. Macy, in 1905. Said lot is reputed to be owned by one Chapman and contains one hundred forty- five acres, more or less.	
1		

Fifteen dollars and ninety-eight cents	15 93
Five dollars and twenty-three cents	5 23
Three dollars and eighty cents	3 80
Three dollars	3 00
One dollar and sixty-one cents	1 61
One dollar and fifty-four cents	1 54
One dollar and ninety-six cents	196

STATE TAX.

-

STATE TAX.

OXFORD COUNTY WILD LANDS-Continued.

Townships.	Tax.	
T. A. NO. 1, (Riley), part of, being the east half of lot 2 in the fifteenth range of lots in said township, according to a survey and plan of said township made by E. McC. Macy, in 1905. Said described land contains fifty-five acres, more or less	Seventy-five cents	75
ANDOVER NORTH SURPLUS, part of, being lots 40, 41, 42, 47, 48, 49 and 50 in said surplus, according to a survey and plan of said surplus made by E. McC. Macy, in 1905. Said lots are reputed to be owned by the International Paper Co., and con- tain seven hundred fifty-eight acres, more or less	Ten dollars and twenty-three cents	10 23
ANDOVER NORTH SURPLUS, part of, being lots 22, 23 and 32 in said sarplus, according to a survey and plan of said surplus made by E. McC. Macy, in 1905. Said lots are reputed to be owned by S. A. Abbott and contain three hundred sixteen acres, more or less	Four dollars and twenty-six cents	4 26
ANDOVER NORTH SURPLUS, part of, being lots 30 and 31 in said surplus, according to a survey and plan of said surplus made by E. McC. Macy, in 1905. Said lots are reputed to be owned by Mrs. C. P. Bartlett and contain two hundred six acres, more or less	Two dollars and seventy-eight cents	2 78
ANDOVER NORTH SURPLUS, part of, being an irregular lot of land in said surplus lying easterly of and being bounded on the west by the Moody brook, so called; said described lot lying immediately north of 10 34 in said surplus, and being bounded on all sides by land said to be owned by the Umbagog Paper Co. Said lot is reputed to be owned by Charles and George Smith and contains eighty-one acres, more or less	One dollar and nine cents	1 09

ANDOVER NORTH SURPLUS, part of, being a lot of land in the northwesterly corner of said surplus, bounded and described as follows: Beginning at the northeast corner of the town of Grafton, thence running southerly along the east line of said Grafton to the northwest corner of the Public Lot that lies in the northwest part of said Andover North Surplus; thence easterly along the north line of said Public Lot 160 rods, more or less, to the northeast corner of said Public Lot; thence east- erly in the same direction S4 rods, more or less; thence north- erly 25 rods to the road leading to the town of Upton; thence northwesterly along said road to the south line of C Surplus, so called; thence westerly along the south line of said C Sur- plus to the point of beginning, according to a survey and plan of said surplus made by E. McC. Macy, in 1905. Said described land is reputed to be owned by E. I. Brown and contains one hundred seventy-four acres, more or less.	Two dollars and thirty-five cents	2 35
ANDOVER NORTH SURPLUS, part of, being lot 24 in said sur- plus, according to a survey and plan of said surplus made by E. McC. Macy, in 1905. Said lot is reputed to be owned by D. A. Marston and contains one hundred fifteen acres, more or less	One dollar and fifty-five cents	1 55
ANDOVER NORTH SURPLUS, part of, being an irregular tract of land lying in the west part of said surplus, bounded and described as follows: Beginning at a point on the Andover and Upton road about 375 rods southeasterly from the point at which said road crosses the north line of said Andover North Surplus; thence northerly 35 rods, more or less; thence east- erly 225 rods, more or less; thence southerly 96 rods, more or less; thence westerly 180 rods to the east side of said Andover and Upton road; thence northwesterly along said road to the point of beginning, being lot 7 in said surplus, according to a survey and plan of said surplus made by E. MCC. Macy, in 1905. Said lot is reputed to be owned by Charles Chase and contains one hundred thirty-six acres, more or less	One dollar and eighty-four cents	1 84
NDOVER NORTH SURPLUS, part of, being lots 43, 44, 45 and 46 in said surplus, according to a survey and plan of said sur- plus made by E. McC. Macy, in 1905. Said lots are reputed to be owned by the Umbagog Paper Co., and contain four hundred thirty-six acres, more or less.	Four dollars and sixty-eight cents	4 68

-

1239 ____ Снар. 446

STATE TAX.

OXFORD COUNTY WILD LANDS-Continued.

OXFORD COUNTY W	VILD LANDS-Continued.	/
Townships.	Tax.	
ANDOVER NORTH SURPLUS, part of, being a lot of land in the west part of said surplus bounded and described as follows: Beginning at the northwest corner of land said to be owned by R. L. Melcher; thence east along the north line of said Melcher 400 rods, more or less: thence northerly 169 rods, more or less; thence westerly 400 rods, more or less; thence southerly 164 rods, more or less; thence southwesterly 12 rods, more or less, to the point of beginning, according to a survey and plan of said Andover North Surplus made by E. McC. Macy, in 1905. Said described land is reputed to be owned by Charles Chase and contains four hundred twenty-three acres, more or less.	Five dollars and seventy-one cents	5 71
ANDOVER NORTH SURPLUS, part of, being a lot of land in the west part of said surplus bounded and described as fol- lows: Beginning at the northwest corner of land said to be owned by H. W. Dunn; thence east along the north line of said Dunn 400 rods, more or less; thence northwesterly 85 rods, more or less; thence northerly 87 rods, more or less; thence westerly 400 rods; thence southerly 87 rods, more or less; thence south- easterly 85 rods, more or less; to the point of beginning, accord- ing to a survey and plan of said surplus made by E. McC. Macy, in 1005. Said land is reputed to be owned by R. L. Mel- cher and contains four hundred thirty-two acres, more or less	Five dollars and eighty-three cents	5 83
ANDOVER NORTH SURPLUS, part of, being a lot of land in the west part of said surplus bounded and described as follows: Beginning at a point on the south line of said surplus 320 rods, more or less, from the southwest corner of said surplus; thence easterly along the south line of said surplus across the Andover and Upton road and the west branch of the Ellis river 400 rods, more or less; thence northwesterly 100 rods, more or less; thence westerly across the west branch of the Ellis river and the Andover and Upton road 400 rods, more or less; thence south- easterly 100 rods, more or less; thence south- easterly 100 rods, more or less; thence south- easterly 100 rods, more or less, to the point of beginning, accord- ing to a survey and plan of said surplus made by E. McC. Macy, in 1905. Said described land is reputed to be owned by H. W. Dunn and contains two hundred fifty-two acres, more or less	Three dollars and forty cents	8 40

ANDOVER NORTH SURPLUS, part of, being a tract of land in said surplus bounded and described as follows: Beginning at the northwest corner of the town of Byron: thence south along the west line of said town of Byron 640 rods, more or less, to the northeast corner of lot numbered 45 in said surplus: thence west along the north line of lots 45, 46, 47 and 48 in said surplus to the east line of lot 50; thence north along the east line of lot 50 to the north line of lot 50; thence west along the north line of lots 50, 30, 31 and 32 to the northwest corner of lot 32; thence south on the west line of lots 32 and 24 to the north line of the town of Andover; thence west along the north line of the town of Andover to the southeast corner of land said to be owned by H. W. Dunn; thence northerly along the east line of said Dunn, and along the east line of land said to be owned by R. L. Melcher and along the east line of land said to be owned by Charles Chase 441 rods, more or less, to the northeast corner of said Chase's land; thence west along said Chase's land 400 rods, more or less; thence west line of said to have shall and to chase's land and along the west line of said Melcher's land, and along the west line of said Dunn's land 448 rods, more or less, to the north line of Andover West Surplus: thence west on the north line of said Andover West Surplus 320 rods, more or less, to the east line of the town of Grafton; thence northerly or less to the east line of the town of Grafton to the southwest corner of the Public Lot that lies in the west part of said Andover North Surplus; thence easterly along the south line of the Public Lot 172 rods, more or less, to the southeast corner of said Public Lot; thence northerly along the east line of the Public Lot 320 rods, more or less, to the northeast corner of the Public Lot; thence easterly along the south line of land said to be owned by E. I. Brown S4 rods, more or less; thence northerly along the east line of said Brown's land 25 rods, more for less, to the Andover and Upton road; thence northerly along said road to the south line of C Surplus; thence northerly along the south line of said C Surplus and Township C to the point of beginning; excepting, however, from said description a lot of SI acres said to be owned by Charles and George Smith, on the east side of the Moody brook and lying immediately north of lot 34; also excepting a lot of 136 acres lying on the east side of the Andover and Upton road in the northwest part of said surplus, and said to be owned by Charles Chase, according to a survey and plan of said surplus made by E. McC. Macy, in 1905. Said described land is reputed to be owned by the Umbagog Paper Co., and contains twelve thousand two hundred fourteen acres, more or less_____

One hundred sixty-four dollars and eighty-nine cents____ 164 89

STATE TAX

STATE TAX.

OXFORD COUNTY WILD LANDS-Continued.

. Townships.	Tax.	
ANDOVER WEST SURPLUS, part of, being the entire surplus with the exception of the north part of lots 1, 2 and 3 and the northeast part of lot 4 in the first range of lots in said surplus, (known as the Stoddard Lots), according to a survey and plan of said surplus made by E. McC. Macy, in 1905. Said described land, with the exception noted, is reputed to be owned by the Umbagog Paper Co., and contains six thousand two hundred fifty-two acres, more or less	Eighty-four dollars and forty cents	84 40
ANDOVER WEST SURPLUS, part of, being the north part of lots 1, 2 and 3 and the northeast part of lot 4 in the first range of lots in said surplus, and known as the Stoddard Lots, accord- ug to a sarvey and plan of said surplus made by E. McC. Macy, in 1905. Said described land is reputed to be owned by H. W. Dunn and contains one hundred sixty-four acres, more or less	Two dollars and twenty-one cents	2 21
TOWNSHIP C, in common and undivided, according to a survey and plan of said township made by John Peabody, in 1792. Said township is reputed to be owned by D. Pingree, et als, and contains, exclusive of Public-Lot, twenty-six thousand eight hundred fifty-one acres, more or less	Six hundred four dollars and fifteen cents	604 15
C SURPLUS, in common and undivided, according to a survey and plan of said township made by F. G. Quincy, in 1894. Said sur- plus is reputed to be owned by D. Pingree, et als, and contains, exclusive of Public Lot, ten thousand three hundred acres, more or less	Two hundred forty-seven dollars and twenty cents	247 20
T. NO. 4, R. 1. W. B. K. P., (Richardsontown), in common and un- divided, according to a survey and plan of said township made by J. W. Sewall, in 1886. Said township is reputed to be owned by Coe & Pingree and contains, exclusive of Public Lot, twenty- three thousand four hundred eighty acres, more or less	Four hundred ninety-three dollars and eight cents	493 08

.

MAGALLOWAY PLANTATION, (formerly T. No. 5, R. 1, W. B. K. P.), containing thirty thousand seven hundred thirty acres, more or less	Five hundred ninety-nine dollars and twenty-four cents	599`24
T. NO. 4, R. 2, W. B. K. P., (Adamstown), according to a survey and plan of said township made and returned to the Land Office of the State of Maine by Ephraim Ballard, et al, in 1794. Said township is reputed to be owned by the Berlin Mills Co., et als, in common and undivided, and contains, exclusive of Public Lot, twenty-two thousand eighty acres, more or less	Nine hundred ninety-three dollars and sixty cents	993 60
LINCOLN PLANTATION, (formerly T. No. 5, R. 2, W. B. K. P.), according to a survey and plan of said plantation made by Daniel Barker, in 1875, Said plantation contains twenty-one thousand four hundred fifty-three acres, more or less	Four hundred fifty dollars and fifty-one cents	450 51
T. NO. 4. R. 3, W. B. K. P., (Lower Cupsuptic), in common and undivided, according to a survey and plan of said township made by Noah Barker, in 1860. Said township is reputed to be owned by Coe & Pingree and contains, exclusive of Public Lot, twenty-one thousand acres, more or less.	Five hundred sixty-seven dollars	567 00
T. NO. 5, R. 3, W. B. K. P., (Parkertown), being the entire town- ship, with the exception of the Public Lot and the State Lot, so called, said State Lot being number 3 of the lots set off by John M. Wilson, et als, Commissioners appointed by the Su- preme Judicial Court for Oxford County, in 1849. Said town- ship, with the exceptions noted, is reputed to be owned by the Berlin Mills Co., and contains twenty-two thousand three hun- dred ninety-seven acres, more or less.	Five hundred three dollars and ninety-three cents	503 93
T. NO. 5, R. 3, W. B. K. P., (Parkertown), part of, being the State Lot, so called, in common and undivided, being lot number 3 of the lot set off by John M. Wilson, et als, Commissioners appointed by the Supreme Judicial Court for Oxford County, in 1849, according to the survey and plan of said lot recorded in the Oxford County Registry of Deeds. Said lot is reputed to be owned by Coe & Pingree and contains three hundred twenty acres, more or less.	Six dollars and ninety cents	6 90

STATE TAX.

||

.

OXFORD COUNTY WILD LANDS-Continued.

Townships.	Tax.	
C. NO. 4, R. 4, W. B. K. P., (Upper Cupsuptic), in common and undivided, according to a survey and plan of said township made by Ephraim Ballard, et al. Said township is reputed to be owned by Coe & Pingree and contains, exclusive of Public Lot, twenty-five thousand nine hundred eighty-seven acres, more or less	Five hundred six dollars and seventy-five cents	506 75
C. NO. 5, R. 4, W. B. K. P., (Lynchtown), being the entire town- ship with the exception of the Public Lot and the State Lot, so called, said State Lot being number 2 of the lots set off by John M. Wilson, et als, Commissioners appointed by the Su- preme Judicial Court for Oxford County, in 1849. Said town- ship, with the exceptions noted, is reputed to be owned by the Berlin Mills Co., and contains twenty-three thousand one hun- dred fifty-six acres, more or less	Four hundred sixteen dollars and eighty-one cents	446 81
C. NO. 5, R. 4, W. B. K. P., (Lynchtown), part of, being the State Lot, so called, in common and undivided, being lot number 2 of the lots set off by John M. Wilson, et als, Commissioners appointed by the Supreme Judicial Court for Oxford County, in 1849, according to a survey and plan of said lot recorded in the Oxford County Registry of Deeds. Said lot is reputed to be owned by Coe & Pingree and contains three hundred twenty acres, more or less.	Five dollars and seventy-six cents	5 76
P. NO. 4, R. 5, W. B. K. P., (Oxbow), in common and undivided. Said township is reputed to be owned by the American Realty Co., et als, and contains, exclusive of Public Lot, nineteen thousand eight hundred forty-eight acres, more or less	Three hundred twelve dollars and sixty-one cents	312 61
P. NO. 4, R. 6, W. B. K. P., (Bowmantown), in common and un- divided. Said township is reputed to be owned by the Ameri- can Realty Co., et als, and contains, exclusive of Public Lot, twenty-four thousand acres, more or less	Three hundred sixty dollars	⁻ 360 00

T. NO. 5, R. 5, W. B. K. P., (Parmachenee), according to a survey and plan of said township made by Ephraim Ballard, et al, in 1794. Said township is reputed to be owned by the Berlin Mills Co., and contains, exclusive of Public Lot, twenty-one thousand five hundred ninety-nine acres, more or less	Three hundred eighty-eight dollars and seventy-eight cents385	~c
BATCHELDER'S GRANT, part of, being lots 5, 6, 17, 18, 26, 27 and 28, in what is known as the First Division of said grant. Said lots are reputed to be owned by Mrs. Lucinda E. Bean and contain seven hundred acres, more or less	Ten dollars and fifty cents 10	,
BATCHELDER'S GRANT, part of, being the First Division of Batchelder's Grant, with the exception of lots 5, 6, 17, 18, 28, 27 and 28, said to be owned by Mrs. L. E. Bean. Said land is reputed to be owned by Hastings Brothers and contains, with the exception noted, two thousand three hundred seventy-six acres, more or less	Thirty-five dollars and sixty-four cents 85	
BATCHELDER'S GRANT, part of, being certain lots in what is known as the Second Division of said grant, as follows: Lots 1 to 5, inclusive, in the first range; the fractional lots 1 to 5, inclusive, lying northerly of said first range; lots 1 to 5, inclu- sive in the second range; lots 1 to 5, inclusive, in the third range; lots 1 to 5, inclusive, in the fourth range; lots 1 to 5, inclusive, in the fifth range; lots 1 to 5, inclusive, in the sixth range; lots 1 to 5, inclusive, in the seventh range; lots 1 to 5, inclusive, in the eighth range; lots 1 to 5, inclusive, in the sixth range; lots 2 to 5, inclusive, in the seventh range; lots 1 to 5, inclusive, in the eighth range; lots 1 to 5, inclusive, in the trange; lots 2, a 4 and 5 in the the threath range; lots 1 to 5, inclusive, in the fourteenth range; lots 1 to 5, inclusive, in the fifteenth range; lots 1 to 5, inclusive, in the twelfth range; lots 1, 2, 4 and 5 in the thirteenth range; lots 1 to 5, inclusive, in the fourteenth range; lots 1 to 5, inclusive, in the eighteenth range; lots 1 to 5, inclusive, in the eighteenth range; lots 1 to 5, inclusive, in the seventeenth range; lots 1 to 5, inclusive, in the eighteenth range; also the following lots in the south part of said Second Division, and not included in any range; lots 5, gore south of lot 5, lots 6, 7, 8, 9, 19, 20, 23, 24, 25, 26, 27, 29, 30, 33 and 34. Said described lots are reputed to be owned by the Hastings Brothers and contain ten thousand two hun-		~
dred six acres, more or less	One hundred fifty-three dollars and nine cents 153	09

1

.

STATE TAX.

STATE TAX.

OXFORD COUNTY WILD LANDS-Concluded.

 Townships.
 Tax.

 BATCHELDER'S GRANT, part of, being certain lots in what is known as the Second Division of said grant, as follows: Lot 1 in the tenth range; lot 3 in the thirteenth range; lot 1 in the seventeenth range; also the following lots in the south part of said Second Division, and not included in any range: lots 10, 21 and 22. Said lots contain five hundred ninety acres, more or less ________
 Eight dollars and eighty-five cents_______
 8 85

 Total acreage of Batchelder's Grant, 13,872.
 Seven thousand four hundred thirty-seven dollars and eighty-two cents ________
 \$7,437 82

Townships.	Tax.	
·	Twenty-one dollars and sixty cents	\$21 60
No. 4, R. 1, W. B. K. P	Eighteen dollars and seventy-two cents	18 72
No. 4, R. 2, W. B. K. P	Forty-one dollars and seventy-six cents	41 76
No. 4, R. 3, W. B. K. P	Twenty-four dollars and forty-eight cents	24 48
No. 5, R. 3, W. B. K. P	Twenty dollars and sixteen cents	20 16
Io. 4, R. 4, W. B. K. P	Twenty-three dollars and four cents	23 04
10. 5, R. 4, W. B. K. P	Fifteen dollars and eighty-four cents	15 84
No. 4, R. 5, W. B. K. P	Thirteen dollars and sixty-eight cents	13 68
No. 5, R. 5, W. B. K. P	Ten dollars and sixty-three cents	10 63
Io. 4, R. 6, W. B. K. P	Twelve dollars and forty-five cents	12 45
., No. 1, (Riley)	Eleven dollars and fifty-two cents	11 52
ndover North Surplus	Five dollars and seventy-six cents	5 76
Surplus	Fourteen dollars and forty cents	14 40
Total	Two hundred thirty-four dollars and four cents	\$234 04

OXFORD COUNTY PUBLIC LANDS.

Towns. Tax. Alton Two hundred twenty-nine dollars and thirty-one cents____ \$229 31 Argyle _____ One hundred seventy-six dollars and seventy-nine cents... 176 79 Bangor Fifty-seven thousand two hundred forty-nine dollars and 57,249 04 four cents Seven hundred ninety dollars and forty-six cents_____ Bradford 790 46 Bradley _____ Five hundred forty-nine dollars and ninety-one cents____ 549 91 Brewer Six thousand three dollars and forty-nine cents------6,003 49 Burlington Four hundred forty-six dollars and ninety-four cents 446 94 Carmel Eight hundred ninety-two dollars and thirty-five cents ... 892 35 Carroll Three hundred sixty-one dollars and sixteen cents_____ 361 16 Charleston _____ Nine hundred thirteen dollars and sixty-nine cents-----913 69 Chester Two hundred nineteen dollars and thirty-four cents_____ 219 34 Clifton One hundred eighty-four dollars and seventy-seven cents 184 77 Corinna _____ One thousand three hundred fifty-six dollars and sixteen cents _____ 1,356 16 Corinth _____ One thousand three hundred nineteen dollars and eightytwo cents 1.319 82 Dexter Three thousand eight hundred sixty-three dollars and 3.863 28 Dixmont _____ 745 07 Eddington Five hundred seven dollars and three cents_____ 507 03 Edinburg _____ Sixty-six dollars and forty-three cents..... 66 43

PENOBSCOT COUNTY.

	Wasseld	
	Enfield	Seven hundred thirty-six dollars and forty-five cents
	Etna	Three hundred ninety-five dollars and forty-six cents
	Exeter	Nine hundred fifteen dollars and fifty-three cents
	Garland	Zight hundred ninety-eight dollars and forty-three cents
79	Glenburn	Three hundred ninety dollars and eighty-three cents
	Greenbush	Two hundred fifty-one dollars and six cents
	Greenfield	One hundred thirty-one dollars and seventy-eight cents
· .	Hampden	Two thousand three hundred dollars and eighty-five cents
	Hermon	One thousand one hundred forty-seven dollars and twen-
	Holden	ty-seven cents
	Howland	cents
	Hudson	Three hundred thirty-two dollars and twenty cents
	Kenduskeag	
۲	Kingman	Five hundred twenty-four dollars and seventy cents
	-	Four hundred seventy-seven dollars and eighty-one cents
	Lagrange	Six hundred seventy-one dollars and seventy-six cents
	Lee	Three hundred eighty-seven dollars and seven cents
	Levant	Seven hundred thirty-three dollars and ten cents
	Lincoln	One thousand seven hundred eighty-eight dollars and
	Lowell	seventy-seven cents Two hundred eighteen dollars and fifty-one cents
	Mattamiscontis	Fifty-four dollars and eighty-four cents
	Mattawamkeag	Four hundred twenty-two dollars and fifty cents
	Maxfield	Ninety-five dollars and thirty-eight cents
	Medway	One hundred eighty-two dollars and forty-seven cents

•

736 45

1,147 27 473 73 829 10

332 20₀

STATE

TAX

Towns. Tax. One thousand three hundred ninety-five dollars and twen-Milford ty-four cents Two thousand six hundred four dollars and thirty-eight 1.395 24 Millinocket 2.604 38 cents _____ Two hundred five dollars and nine cents. Mount Chase 205 09 Eight hundred two dollars and forty-eight cents_____ 802 48 Newburgh Two thousand one hundred thirty-three dollars and nine-Newport _____ ty-four cents Six thousand two hundred one dollars and thirty-six 2,133 94 Old Town 6.201 36 cents _____ Orono Three thousand two hundred seventy dollars and sixtythree cents _____ 3.270 63 One thousand two hundred fifty-one dollars and ninety-Orrington five cents _____ 1.251 95 Passadumkeag Two hundred eighty-seven dollars and eighty-four cents____ 287 84 Patten _____ One thousand seven hundred ninety-eight dollars and 1,798 92 ninety-two cents _____ Plymouth Five hundred thirty-seven dollars and sixty-one cents____ 537 61 Prentiss Two hundred ninety-five dollars and eighteen cents_____ 295 18 Springfield _____ Three hundred fifty-three dollars and twenty-seven cents 353 27 Stetson Six hundred forty-six dollars and four cents..... 646 04 Veazie Eight hundred fifty-three dollars and sixty-one cents----853 61 Winn _____ Four hundred ninety-four dollars and twenty-one cents ... 494 21 Woodville _____ One hundred seventy-four dollars and ninety-eight cents 174 98 Total One hundred thirteen thousand five hundred forty-two dollars and thirty-eight cents______ \$118,542 38

PENOBSCOT COUNTY-Concluded.

PENOBSCOT CO	UNTY WILD LANDS.	
Townships.	Tax.	
T. NO. 3, R. 1, N. B. P. P., part of, being the east part of said township, as shown by the survey of D. Barker, made in 1859, exclusive of two farms, known as the True farm and the Mai- lett farm, respectively. Said east part of said township, with the exceptions noted, is said to be owned by the Maine Timber- land Co., and contains fourteen thousand two hundred eighty acres, more or less	One hundred thirty-nine dollars and twenty-three cents	\$139 23
F. NO. 3, R. 1, N. B. P. P., part of, being the True farm, so called, in the northeast part of said township. Said farm is reputed to be owned by C. M. True and contains two hundred acres, more or less	One dollar and ninety-five cents	1 95
F. NO. 3, R. 1, N. B. P. P., part of, being the Mallett farm, so called, in the northeast part of said township. Said farm is reputed to be owned by I. J. Mallett and contains two hundred acres, more or less	One dollar and ninety-five cents	1 95
F. NO. 3, R. 1, N. B. P. P., part of, being the west part of said township, as shown by the survey of D. Barker, made in 1859. Said west part is reputed to be owned by Tabor D. Bailey and contains, exclusive of Public Lot, ten thousand six hundred fifty-nine acres, more or less	Ninety-five dollars and ninety-three cents	95 93
LAKEVILLE PLANTATION, (formerly T. No. 4, R. 1, N. B. P. P.), containing thirty-seven thousand acres, more or less	Four hundred sixteen dollars and twenty-five cents	416 25
I. NO. 5, R. 1, N. B. P. P., in common and undivided, according to a survey and plan of said township made and returned to the Land Office of the State of Maine by Lore Alfred, in 1846. Said township is reputed to be owned by Henry F. Eaton & Sons and contains eleven thousand twenty acres, more or less	Ninety dollars and ninety-two cents	90 92

STATE TAX.


1251

PENOBSCOT COUNTY WILD LANDS-Continued.

.

PENOBSCOT COUNTY WILD LANDS-Continued.		
Townships.	Tax.	
WEBSTER PLANTATION, (formerly T. No. 6, R. 3, N. B. P. P.), containing twenty-one thousand acres, more or less	One hundred fifty-seven dollars and fifty cents	157 50
DREW PLANTATION, (formerly T. No. 7, R. 4, N. B. P. P.), according to a survey and plan of said township made by Charles D. Bryant, in 1852. Said plantation contains, exclusive of Public Lot, twenty-four thousand forty-seven acres, more of less	Three hundred sixty dollars and seventy cents	360 70
T. NO. 2, R. 8, N. W. P., being the entire township, in common and undivided, according to a survey and plan of said township made by James Sewall. Said township is reputed to be owned by Pierce & Townsend, et al, and contains twenty-five thou- sand eight hundred thirty acres, more or less	Three hundred eighty-seven dollars and forty-five cents	387 45
SEBOELS PLANTATION, (formerly township No. 3, R. 8, N. W. P.), containing twenty-four thousand seven hundred sixty-five acres, more or less	Two hundred seventy-eight dollars and sixty-one cents	278 61
T. NO. 2. R. 9. N. W. P., part of, being a tract of land in the north- ern part of said township, bounded and described as follows: Beginning at the northeast corner of T. No. 3, R. 9, N. W. P., thence south along the east line of said T. No. 3, R. 9, N. W. P., one mile, more or less, to the Ware tract, so called; thence east along the north line of the Ware tract and land said to be owned by C. P. Webber, et al, 1,087 rods more or less, to the northeast corner of said Webber's land; thence south along the east line of said Webber's land; two miles, more or less, to the north line of the Public Lots; thence east along the north line of said Public Lots; thence south along the north line of said Public Lots; thence south along the east line of the Public Lots one mile, more or less; thence east line of the Sublic Lots one mile, more or less; thence east line of the Sublic Lots one mile, more or less; thence east line of the Sublic Lots one mile, more or less; thence east line of the Sublic Lots one mile, more or less; thence east line of the Sublic Lots one mile, more or less; the south line of Wood- ville to the south line of Medway; thence west line of wood- ville to the south line of and the south lines of Medway and T. A, R. 7, W. E. L. S., to the point of beginning. Said described land is reputed to be owned by the William B. Hayford estate and contains eleven thousand one hundred fifty-eight acres, more or less.	One hundred dollars and forty-two cents	100 42

- T. NO. 2, R. 9, N. W. P., part of, being a tract of land in the north part of said township, bounded and described as follows: Beginning at the northwest corner of the Public Lot; thence west along the north line of land of one Rice 320 rods to the east line of the "Ware Tract," so called; thence north along the east line of said "Ware Tract" two miles, more or less, to land said to be owned by the William B. Hayford estate; thence east along the line of said Hayford land one mile; thence south along the line of said Hayford land two miles, more or less, to the point begun at. Said land is reputed to be owned by C. P. Webber and contains one thousand two hundred eighty acres, more or less_____
- T. NO. 2, R. 9. N. W. P., part of, being a tract of land in the west part of said township, bounded and described as follows: Beginning at the southeast corner of T. No. 3, R. 9, N. W. P., thence north along the east line of said T. No. 3, R. 9, N. W. P., six miles, more or less, to land said to be owned by the William B. Hayford estate; thence east along the south line of said land of the Hayford estate 787 rods, to land said to be owned by C. P. Webber: thence south along the west line of said Web-C. P. Webber; intence south along the west line of said re-ber's land and land said to be owned by one Rice six miles, more or less, to the north line of T. No. 2, R. 8, N. W. P.; thence west along the north line of said T. No. 2, R. 8, N. W. P. 790 rods to the point begun at. Said tract, known as the "Ware Tract," is reputed to be owned by C. P. Webber, et als, in common and undivided, and contains nine thousand three hundred and thirty-six acres, more or less_____



STATE TAX



PENOBSCOT COUNTY WILD LANDS-Continued.		
Townships.	Tax.	
T. NO. 2, R. 9, N. W. P., part of, being a tract of land in the south- east part of said township, bounded and described as follows: Beginning on the south line of said township and on the east line of the "Ware Tract." so called, 700 rods east of the south- west corner of said township: thence north along the east line of the "Ware Tract." so called, 700 rods east of the south used corner of said to be owned by C. P. Webber; thence east along said south line 320 rods to the west line of the Public Lots; thence south along said west line 320 rods to the south line of the Public Lots; thence east along the said south line of Public Lots 480 rods and thence in the same direction to the west line of the town of Woodville; thence south along the west line of the town of Woodville; then orth line of Chester and T. No. 2, R. 8, N. W. P., to the point begun at. Said land is reputed to be owned by one Rice and contains ten thousand two hundred forty-acres, more or less	Ninety-two dollars and sixteen cents	92 16
F. NO. 3, R. 9, N. W. P., part of, (easterly division), being that part of said township that was set off by order of the Supreme Judicial Court of Penobscot County to Newall Ware, et als, according to a survey and plan of said township made by Rufus Gilmore, et als, in 1841, and recorded in Penobscot Registry of Deeds, volume 131, page 345. Said land is reputed to be owned by Charles P. Webber, et als, in common and undivided, and contains nine thousand four hundred fifty-six acres, more or less	Eighty-five dollars and ten cents	85 10

- T. NO. 3, R. 9, N. W. P., part of, (middle division), being that part of said township that was set off by order of the Supreme Judicial Court for Penobscot County to James Hunnewell, according to a survey and plan of said township made by Rufus Gilmore, et als, in 1841, and recorded in Penobscot County Registry of Deeds, volume 131, page 345. Said land is reputed to be owned by Sprague Adams' estate, et als, in common and undivided, and contains eleven thousand seven acres, more or less
- T. NO. 1, R. 6, W. E. L. S., part of, being the entire township, in common and undivided, according to a survey and plan of said township made and returned to the Land Office of the State of Maine by Lore Alfred, et als, in 1846, not, however, including in said description a section of about one square mile in the southwest part of said township, said to be owned by Charles J. Hathaway. Said township, exclusive of the section noted, is reputed to be owned by the American Realty Co., et als, and contains twenty-one thousand four hundred acres, more or less
- T. NO. 1, R. 6, W. E. L. S., part of, being a tract of land in the southwest part of said township, bounded and described as follows: On the north and east by land said to be owned by the American Realty Co., et als; on the south by the north line of Medway; on the west by the east line of T. No. 1, R. 7, W. E. L. S. Said tract is reputed to be owned by Charles J. Hathaway and contains six hundred acres, more or less.

.

Townships.	Tax.	
T. NO. 2, R. 6, W. E. L. S., (Herseytown), being the entire town- ship with the exception of lot 132. Said township, with the exception noted, is reputed to be owned by the Summit Lum- ber Co., and contains twenty-four thousand six hundred eighty acres, more or less	Four hundred forty-four dollars and twenty-four cents	414 24
I. NO. 2, R. 6, W. E. L. S., (Herseytown), part of, being lot 132, in said township. Said lot is reputed to be owned by Thomas Lawlor and contains one hundred sixty-three acres, more or less	Two dollars and ninety-three cents	2 93
STACEYVILLE PLANTATION, (formerly T. No. 3, R. 6, W. E. L. S.), containing twenty-one thousand acres, more or less	Three hundred fifteen dollars	31 5 00
F. NO. 6, R. 6, W. E. L. S., part of, being the west half and the northeast quarter of said township, less a strip off the south part of the northeast quarter, containing 1,388 acres, according to a survey and plan of said township made by R. M. Nason, in 1894. Said described land is reputed to be owned by the estate of George and heirs of I. Stetson, et als, in common and undivided, and contains, exclusive of Public Lot, fifteen thou- sand three hundred thirty acres, more or less	One hundred twenty-six dollars and forty-seven cents	126 4 7
C. NO. 6, R. 6. W. E. L. S., part of, being the southeast quarter of said township and a strip off the south part of the northeast quarter containing 1,388 acres, according to a survey and plan of said township made by R. M. Nason, in 1894. Said described land is reputed to be owned by the Eastern Land Co., and con- tains, exclusive of Public Lot, six thousand eight hundred ninety-eight acres, more or less	Fifty-six dollars and ninety-one cents	- 56 91

PENOBSCOT COUNTY WILD LANDS-Continued.

- T. NO. 7, R. 6, W. E. L. S., in common and undivided, according to a survey and plan of said township made and returned to the Land Office of the State of Maine by Joseph L. Kelsey, et al, in 1832. Said township is reputed to be owned by F. A. Powers, et als, and contains, exclusive of Public Lot, twenty-two thousand one hundred fifteen acres, more or less.
- T. NO. S. R. 6, W. E. L. S., part of, being the north half of said township, according to a survey and plan made and returned to the Land Office of the State of Maine by Joseph C. Norris, in 1826. Said north half is said to be owned by the E. G. Dunn estate. et als, in common and undivided, and contains, exclusive of Public Lot, eleven thousand forty acres, more or less......
- T. NO. 8, R. 6, W. E. L. S., part of, being the south half of said township, according to a survey and plan of said township made and returned to the Land Office of the State of Maine by Joseph C. Norris, in 1826. Said south half is reputed to be owned by Dr. T. U. Coe, et als, in common and undivided, and contains, exclusive of Public Lot, eleven thousand forty acres, more or less ______

Two hundred thirty-two dollars and twenty-one cents	232 21
One hundred forty dollars and seventy-six cents	140 76
One hundred forty dollars and seventy-six cents	140 76

STATE TAX.

PENOBSCOT COUNTY WILD LANDS-Continued.

Townships.	Tax.	
T. A. R. 7, W. E. L. S., part of, being a tract of land in the east half of said township bounded and described as follows: Commencing at the northeast corner of said township at a cedar post, thence running north 71 degrees west on the north line of said township two miles, 195 rods. to a cedar post; thence south 18 degrees west seven miles, 115 rods, to a cedar post on the south line of said township; thence on said south line 84 degrees east to the southeast corner of said township north 19 degrees, 30 minutes east, six miles, 256 rods, more or less, to the northeast corner of said township north 19 degrees, 30 minutes east, six miles, 256 rods, more or less, to the northeast corner of said township, at a birch post; therefrom the Fiske lot, so called, in the northeast quarter of said township; also excepting all the land (containing 50 acres, more or less), lying east of the east branch of the Penobscot river; also excepting all of lot 9, excepting that part of said lot deeded by James F. Kimball to Garrett Schenck, et als, recorded in Penobscot Registry of Deeds, volume 758, page 208; also excepting a Public Lot in the northeast part of said township, and by John C. Hutchinson and Joseph Lobley, in 1900. Said described tract, with the exceptions noted, is reputed to be owned by the Great Northern Paper Co., and contains nine thousand six hundred sixty-four acres, more or less	Six hundred dollars	600 00
T. A. R. 7, W. E. L. S., part of, being part of lot 9 in the east part of said township as described in the deed of James F. Kimball to Freeman W. Powers, et als, and recorded in the Penobscot County Registry of Deeds, volume 756, page 237, said lot being delineated on a plan of said township made from a survey by John C. Hutchinson and Joseph Lobley, in 1900. Said part of lot 9 here described is reputed to be owned by Freeman W. Powers, et als, and contains five hundred ninety acres, more or less	Ten dollars and thirty-two cents	10 32

T. A, R. 7. W. E. L. S., part of, being the Fiske lot, so called, bounded and described as follows: Beginning at the northeast corner of the Public Lot in the northeast quarter of said township and on the east line of same; thence north 71 degrees west, along the north line of the Public Lot, 160 rods; thence north 19 degrees east 104 rods; thence south 71 degrees west 160 rods to the east line of said township; thence south along the town line to the point of beginning, said lot being shown on a plan of said township made from a survey by John C. Hutchinson and Joseph Lobley, in 1900. Said lot is reputed to be owned by Melvin A. Fiske and contains one hundred four acres, more or less

One dollar and eighty-seven cents	1 87
Ninety cents	90

PENOBSCOT COU	UNTY WILD LANDS-Continued.	
Townships.	Tax.	
T. A. R. 7. W. E. L. S., part of, being a tract of land in the west part of said township bounded and described as follows: Beginning at a cedar stake on the north line of said township two miles 195 rods from the northeast corner of said township; thence along the north line of said township north 71 degrees west 1.094 rods to the northwest corner of said township; thence south 4 degrees west, 1.313 rods along the line between said township A. R. 7, and T. No. 3. Indian Purchase; thence south 86 degrees east, 531 rods along the line between said township A. R. 7, and Hopkins Academy Grant; thence south 18 degrees, 30 minutes west, three miles, 153 rods along the line between said township A. R. 7, and Hopkins Academy Grant; thence north 86 degrees west, three miles, 59 rods on the line between said township A. R. 7, and Hopkins Academy Grant; thence south 19 degrees west, 159 rods to the southwest corner of said town- ship; thence south 84 degrees east along the south line of said township A. R. 7, to the division line as run between the east and west part of said township by John C. Hutchinson and Joseph Lobley, in 1900; thence along said division line north 18 degrees east, 7 miles, 115 rods to the point of beginning, excepting from said description the Rice farm, so called, of 70 acres, on the west branch of the Penobscot river, and the Eugenia Powers lot, so called, of 100 acres. Said described tract is according to a division of said township made by John C. Hutchinson and Joseph Lobley, in 1900, end, with the exceptions noted, is reputed to be owned by Charles P. Webber, et als, in common and undivided, and contains ten thousand ninety-nine acres, more or less	One hundred fifty-one dollars and forty-nine cents	151 49

. .

- T. A. R. 7, W. E. L. S., part of, being a lot of land in the west part of said township, bounded and described as follows: Commencing on the north shore of the west branch of the Penobscouriver; thence north 19 degrees east 150 rods; thence north 71 degrees west 70 rods; thence south 19 degrees west 186 rods to the west branch of the Penobscot river; thence down the north shore of the west branch of the Penobscot river to the point begun at, according to a survey of said township made by John C. Hutchinson and Joseph Lobley, in 1900. Said described land, known as the Rice farm, is reputed to be owned by the Great Northern Paper Co., and contains seventy acres, more or less.-

11

PENOBSCOT COUNTY WILD LANDS-Continued.

.

.

1		
Townships.	Tax.	
C. NO. 2, R. 7, W. E. L. S., (Soldiertown), part of, being lots 1, 3, 6, 3, 9, 10, 18, 14, 15, 17, 20, 21, 32, 33, 24, 26, 27, 28, 29, 30, 31, 33, 34, 38, 40, 41, 42, 43, 44, 45, 46, 47, 50, 52, 53, 54, 55, 56, 57, 58, 59, 60, 62, 63, 64, 65, 66, 67, 63, 69, 70, 71, 72, 74, 75, 76, 77, 78, 79, 80, 83, 84, 87, 88, 39, 91, 92, 93, 94, 96, 98, 99, 100, 101, 102, 103, 104, 106, 109, 112, 113, 114, 117 and 118, according to a survey and plan of said township made and returned to the Land Office of the State of Maine by Joseph L. Kelsey, in 1829. Said lots are reputed to be owned by Herbert J. Banton, et als, in common and undivided, and contain sixteen thousand eight hundred twenty-five acres, more or less	Two hundred fifty-two dollars and thirty-eight cents	252 33
C. NO. 2, R. 7, W. E. L. S., (Soldiertown), part of, being lots 36, 43, and gore in the north part of lot 60. Said land is reputed to be owned by J. W. Cassidy and contains five hundred eighty- three acres, more or less	Eight dollars and seventy-five cents	3 75
I. NO. 2, R. 7, W. E. L. S., (Soldiertown), part of, being lot 105, in said township, according to a survey and plan of said town- ship made and returned to the Land Office of the State of Maine by Joseph L. Kelsey, in 1829. Said lot is reputed to be owned by P. T. Dugan, et al, in common and undivided, and contains two hundred acres, more or less	Fhree dollars	3 00
I. NO. 2, R. 7, W. E. L. S. (Soldiertown), part of, being lot 2 in said township, according to a survey and plan of said town- ship made and returned to the Land Office of the State of Maine by Joseph L. Kelsey, in 1839. Said lot is reputed to be owned by Chas. P. Hazelton, et als, in common and undivided, and contains two hundred acres, more or less	Three dollars	3 00

.

.

T. NO. 2, R. 7, W. E. L. S., (Soldiertown), part of, being lots 106, 116 and 120, in said township, according to a survey and plan of said township made and returned to the Land Office of the State of Maine by Joseph L. Kelsey, in 1829. Said lots are reputed to be owned by S. C. Leslie, Jr., and contain five hundred ninety- three acres, more or less	Eight dollars and ninety cents	8 90
T. NO. 2, R. 7, W. E. L. S., (Soldiertown), part of, being lots 73, 95, 107 and 115, according to a survey and plan of said township made and returned to the Land Office of the State of Maine by Joseph L. Kelsey, in 1829. Said lots are reputed to be owned by Leslie & Fisher and contain seven hundred eighty-nine acres, more or less	· Eleven dollars and eighty-three cents	11 83
T. NO. 2, R. 7, W. E. L. S., (Soldiertown), part of, being lot 33, in said township, according to a survey and plan of said township made and returned to the Land Office of the State of Maine by Joseph L. Kelsey, in 1829. Said lot is reputed to be owned by the estate of Job Lord and contains two hundred acres, more or less	Three dollars	3 00
T. NO. 2. R. 7, W. E. L. S., (Soldiertown), part of, being lot 32 in said township, according to a survey and plan of said township made and returned to the Land Office of the State of Maine by Joseph L. Kelsey, in 1829. Said lot is reputed to be owned by M. C. Pierce and contains two hundred acres, more or less	Three dollars	3 00
T. NO. 2, R. 7, W. E. L. S., (Soldiertown), part of, being lot 35, in said township, according to a survey and plan of said township made and returned to the Land Office of the State of Maine by Joseph L. Kelsey, in 1829. Said lot is reputed to be owned by Alvin J. Saunders, et al, in common and undivided, and con- tains two hundred acres, more or less.	Three dollars	3 00
T. NO. 2, R. 7, W. E. L. S., (Soldiertown), part of, being lots 11, 12, 85, 90 and 97, in said township, according to a survey and plan of said township made and returned to the Land Office of the State of Maine by Joseph L. Kelsey, in 1829. Said lots are reputed to be owned by Charles P. Webber and contain one thousand eighty-two acres, more or less	Sixteen dollars and twenty-three cents	16 23

•

.

h

.

Townships.	Tax.	
F. NO. 2, R. 7, W. E. L. S., (Soldiertown), part of, being lots 4, 5, 16, 18, 19, 37, 39, 49, 51, 61, 51 and 86, in said township, according to a survey and plan of said township made and returned to the Land Office of the State of Maine by Joseph L. Kelser, in 1829. Said lots are reputed to be owned by the estates of Wilson Crosby and T. N. Egery, in common and undivided, and contain two thousand four hundred forty-five acres, more or less	Thirty-six dollars and sixty-seven cents	36 67
P. NO. 3, R. 7, W. E. L. S., part of, being the north part of said township bounded and described as follows: On the north by the south line of township No. 4, R. 7, W. E. L. S.; on the east by the west line of Stacyville Plantation; on the south by the Ware Strip, so called, said to be owned by Simon B. Gates; on the west by the east line of T. No. 3, R. 8, W. E. L. S., accord- ing to a survey and plan of said township made by Noah Barker, in 1863. Said tract is reputed to be owned by James Adams, et als. in common and undivided, and contains ten thousand one hundred forty-seven acres, more or less	One hundred six dollars and fifty-four cents	106 54
C. NO. 3, R. 7, W. E. L. S., part of, being a tract of land near the center part of said township, bounded and described as follows: Beginning on the east line of T. No. 3, R. 8, W. E. L. S.; thence south along said line three-quarters of a mile, more or less, to the north line of land said to be owned by W. G. Crosby heirs; thence east along said north line 1,040 rods, more or less; thence south 368 rods, more or less; thence east 220 rods, more or less; thence north 296 rods, more or less, to the north line of land said to be owned by the Crosby heirs; thence east along said north line 500 rods, more or less, to the west line of the town of Stacyville; thence orthess, to the west line of Stacyville one mile, more or less, to the south line of land said to be owned by James Adams, et als; thence west along said south line to the point begun at. Said land is reputed to be owned by Simon B. Gates, and contains three thousand nine hundred one acres. more or less.	Forty dollars and ninety-six cents	40 96

- T. NO. 3, R. 7, W. E. L. S., part of, being a tract of land in the south part of said township, bounded and described as follows: Beginning at the southwest corner of Stacyville Plantation; thence north along the west line of said plantation, to the south line of land said to be owned by S. B. Gates; thence west along said south line 800 rods, more or less; thence south 296 rods, more or less; thence west 220 rods, more or less; thence north 368 rods, more or less, to the south line 1,040 rods, more or less, to the east line of T. No. 3, R. 8, W. E. L. S.; thence south along said east line to the north line of T. No. 2, R. 7, W. E. L. S.; thence east along said north line to the point begun at. Said described land is reputed to be owned by the W. G. Crosby heirs and contains, exclusive of Public Lot, seven thousand eight hundred ninety-two acres, more or less.
- T. NO. 4, R. 7, W. E. L. S., part of, being the northeast quarter of said township, according to a survey and plan of said township made and returned to the Land Office of the State of Maine by Isaac S. Small, in 1836. Said quarter is reputed to be owned by the American Realty Co., and contains, exclusive of Public lot, five thousand seven hundred ninety-eight acres, more or less
- T. NO. 4, R. 7, W. E. L. S., part of, being the northwest quarter of said township, according to a survey and plan of said township made and returned to the Land Office of the State of Maine by Isaac S. Small, in 1836. Said northwest quarter is reputed to be owned by J. P. & C. P. Webber and contains, exclusive of Public Lot, five thousand seven hundred ninety-nine acres, more or less

T. NO. 4, R. 7, W. E. L. S., part of, being the south half of said township, according to a survey and plan of said south half made and returned to the Land Office of the State of Maine by Isaac S. Small, in 1836. Said south half is reputed to be owned by D. Pingree, et als, and contains, exclusive of Public Lot, eleven thousand five hundred ninety-seven acres, more or less...

Eighty-two dollars and eighty-seven cents	82 87
Sixty dollars and eighty-eight cents	60 88
Seventy-three dollars and ninety-four cents	73 94
Eighty-six dollars and ninety-eight cents	86 98

STATE TAX

1265 Снар. 446

80

1

1

PENOBSCOT COUNTY WILD LANDS-Continued.

Townships.	Tax.	
T. NO. 5, R. 7, W. E. L. S., part of, being the northeast quarter of said township, according to a survey and plan of said township made by J. & J. C. Norris, in 1826. Said quarter is reputed to be owned by J. P. & C. P. Webber and contains, exclusive of Public Lot, five thousand five hundred ten acres, more or less	Forty-nine dollars and fifty-nine cents	49 59
T. NO. 5, R. 7, W. E. L. S., part of, being the northwest quarter of said township, according to a survey and plan of said quarter township made and returned to the Land Office of the State of Maine by William Dwelley, Jr., in 1348. Said quarter is reputed to be owned by the Maine Timberland Co., et als, and con- tains, exclusive of Public Lot, five thousand five hundred twen- ty-eight acres, more or less	Forty-nine dollars and seventy-five cents	49 75
T. NO. 5, R. 7, W. E. L. S., part of, being the south half of said township, according to a survey and plan of said township made and returned to the Land Office of the State of Maine by J. & J. C. Norris, in 1326. Said south half is reputed to be owned by J. P. & C. P. Webber and contains, exclusive of Public Lot, eleven thousand fifty-two acres, more or less	Ninety-nine dollars and eighteen cents	99 18
T. NO. 6, R. 7, W. E. L. S., part of, being the entire township, in common and undivided, with the following exceptions: A lot of land lying in the northeast part of said township containing 720 acres and said to be owned by N. M. Jones, et als; also a lot of land lying in the northwest part of said township, known as "Seboeis Farm," containing 320 acres, and said to be owned by the Palmer Co.; also a lot of land in the southeast corner of said township of 160 acres and said to be owned by Ted Crom- mett; according to a survey and plan of said township made by Fred. Fisk. Said township, with the exceptions noted, is reputed to be owned by the Caleb Holyake estate, et als, and contains, exclusive of Public Lot, twenty thousand eight hun- dred forty acres, more or less.	One hundred eighty-seven dollars and fifty-six cents	187 56

T. NO. 6, R. 7, W. E. L. S., part of, being a lot of land in the north- east part of said township, in common and undivided, according to a survey and plan of said township made by Fred. Fisk, Said lot is reputed to be owned by N. M. Jones, et als, and con- tains seven hundred twenty acres, more or less	Six dollars and forty-eight cents	6 48
T. NO. 6, R. 7, W. E. L. S., part of, being a lot of land in the north- west part of said township, known as "Seboeis Farm," accord- ing to a survey and plan of said township made by Fred. Fisk. Said lot is reputed to be owned by the Palmer Co., and con- tains three hundred twenty acres, more or less	Two dollars and eighty-eight cents	2 88
T. NO. 6, R. 7, W. E. L. S., part of, being a lot of land in the south- east corner of said township, bounded and described as follows: Beginning at the southwest corner of T. No. 6, R. 6, W. E. L. S.; thence north along the west line of T. No. 6, R. 6, W. E. L. S., 160 rods, more or less; thence west 160 rods; thence south 160 rods to the north line of T. No. 5, R. 7, W. E. L. S.; thence east along the said north line 160 rods to the point begun at. Said lot is reputed to be owned by Ted Crommett and contains one hundred sixty acres, more or less.	One dollar and forty-four cents	1 44
I. NO. 7, R. 7, W. E. L. S., part of, being sections 3, 4, 5, 6, 7, 8, 9, 10, 11, 16, 17, 18, 19 and 20, and the west half of section 2, also sections 29, 30 and 31; also the east part of section 2, being that part that was set off to Richard Davis, as shown by plan recorded in the Penobscot County Registry of Deeds, volume 334, page 32. The foregoing description is according to a survey and plan of said township made and returned to the Land Office of the State of Maine by David Haynes, et als, in 1846. Said land is reputed to be owned by F. H. & K. Holyoke, et als, in common and undivided, and contains eleven thousand one hundred twenty acres, more or less.	One hundred eight dollars and forty-two cents	108 42
I. NO. 7, R. 7, W. E. L. S., part of, being sections 1, 12, 32, 33, and the west part of section 2, in said township, according to a survey and plan of said township made and returned to the Land Office of the State of Maine by David Haynes, et als, in 1846. Said land is reputed to be owned, in common and un- divided, by the J. H. & St. John Smith heirs and contains three thousand six hundred acres, more or less	Thirty-five dollars and ten cents	85 10

PENOBSCOT COU	NTY WILD LANDS-Continued.		
Townships.	Tax.		
T. NO. 7, R. 7, W. E. L. S., part of, being sections 13, 14, 15, 23, 26, 28, 34, and the east half of section 21, in said township, according to a survey and plan of said township made and returned to the Land Office of the State of Maine by David Haynes, et als, in 1846. Said land is reputed to be owned by the Harriet S. Griswold estate and contains four thousand four hundred eighty acres, more or Pess.	Forty-three dollars and sixty-eight cents	43 68	
T. NO. 7, R. 7, W. E. L. S., part of, being that part of section 22 that lies west of the outlet of Grand Lake and north of Snow- shoe Lake, according to a survey and plan of said township made and returned to the Land Office of the State of Maine by David Haynes, et als, in 1846. Said part of said section con- tains four hundred twenty acres, more or less	Four dollars and ten cents	4 10	STATE TAX
T. NO. 7, R. 7, W. E. L. S., part of, being sections 27, 35 and 36, and that part of section 22 that lies east of the outlet of Grand Lake and east of Snowshoe Lake, according to a survey and plan of said township made and returned to the Land Office of the State of Maine by David Haynes, et als, in 1846. Said land is reputed to be owned by L. A. Buzzell, et als, in common and undivided, and contains two thousand four hundred sixty acres, more or less	Twenty-three dollars and ninety-nine cents	23-99	
T. NO. 8, R. 7, W. E. L. S., part of, being the north half of said township, with the exception of the north half of section 9, according to a survey and plan of said township made and returned to the Land Office of the State of Maine by Joseph L. Kelsey, in 1832. Said north half, with the exception noted, is reputed to be owned by D. Pingree, et als, in common and un- divided, and contains ten thousand seven hundred twenty-two acres, more or less	One hundred four dollars and fifty-four cents	104 54	

PENOBSCOT COUNTY WILD LANDS-Continued

T. NO. 8, R. 7, W. E. L. S., part of, being the north half of section 9, in said township, according to a survey and plan of said township made and returned to the Land Office of the State of Maine by Joseph L. Kelsey, in 1832. Said half section is reputed to be owned by the estate of Harriet S. Griswold and contains three hundred acres, more or less	Two dollars and ninety-two cents	2 92
T. NO. S. R. 7, W. E. L. S., part of, being the southeast quarter of said township, according to a survey and plan of said township made and returned to the Land Office of the State of Maine by Joseph L. Kelsey, in 1832. Said southeast quarter is reputed to be owned by James Adams, et als, in common and undivided. and contains five thousand eight hundred eighty acres, more or less	Fifty-seven dollars and thirty-three cents	57 33
T. NO. S. R. 7. W. E. L. S., part of, being the southwest quarter of said township, according to a survey and plan of said township made and returned to the Land Office of the State of Maine by Joseph L. Kelsey, in 1332. Said southwest quarter is reputed to be owned by Lester Dwinel estate, et als, in common and un- divided, and contains, exclusive of Public Lot, four thousand eight hundred eighty acres, more or less	Thirty-six dollars and sixty cents	36 60
EAST PART HOPKINS ACADEMY GRANT, in common and un- divided, according to a survey and plan of said grant made and returned to the Land Office of the State of Maine by David Haynes, in 1846. Said east part is reputed to be owned by the Eastern Land Co., and contains, exclusive of Public Lot, six thousand five hundred acres, more or less	Fifty-eight dollars and fifty cents	58 50
WEST PART HOPKINS ACADEMY GRANT, in common and un- divided, according to a survey and plan of said grant made and returned to the Land Office of the State of Maine by David Haynes. in 1846. Said west part is reputed to be owned by T. U. Coe, et al. and contains, exclusive of Public Lot, five thou- sand nine hundred twenty acres, more or less	Sixty-two dollars and sixteen cents	62 16

STATE TAX.

PENOBSCOT COUNTY WILD LANDS-Continued.

Townships.	· Tax.	
T. NO. S. R. S. W. E. L. S., in common and undivided, according to a survey and plan of said township made and returned to the Land Office of the State of Maine by David Haynes, in 1846. Said township is reputed to be owned by the S. F. Hersey estate, et als, and contains twenty-one thousand eighty acres, more or less	Two hundred fifty-two dollars and ninety-six cents	253 96
I. A. RANGES 8 AND 9, W. E. L. S., ("Long A"), according to a survey and plan made and returned to the Land Office of the State of Maine by Joseph Norris, in 1827. Said township is reputed to be owned by Coffin & Pierce, in common and un- divided, and contains seventeen thousand fifty-five acres, more or less	One hundred fifty-three dollars and fifty cents	153 50
VEAZIE GORE, so called, according to a survey and plan of said gore made and returned to the Land Office of the State of Maine by Joseph Norris, in 1827. Said gore is reputed to be owned by Coffin & Pierce and contains one thousand acres, more or less	Nine dollars	9 00
I. NO. 3, INDIAN PURCHASE, part of, being lots 4, 5, 6, 8, 11, 14, 15, 16, 18, 21, 25, 29, 31, 32, 33, 34, 35, 37, 38, 39, 40, 41, 47, 54, 55, 57, 66 and 74, according to a survey and plan of said township made and returned to the Land Office of the State of Maine by Isaac S. Small. in 1836. Said lots are reputed to be owned by the Indian Township Syndicate, in common and undivided, and contain five thousand six hundred acres, more or less	Fifty dollars and forty cents	50 40
T. NO. 3, INDIAN PURCHASE, part of, being lots 12, 27, 28, 36 and 46, in said township, according to a survey and plan of said township made and returned to the Land Office of the State of Maine by Isaac S. Small, in 1836. Said lots are reputed to be owned, in common and undivided, by the Indian Township Syndicate, et als, and contain one thousand acres, more or less	Nine dollars	9 00

- T. NO. 3, INDIAN PURCHASE, part of, being lots 1, 2, 13, 43, 58 and 65, according to a survey and plan of said township made and returned to the Land Office of the State of Maine by Isaac S. Small, in 1836. Said lots are reputed to be owned by the Indian Township Syndicate, et als, in common and undivided. and contain one thousand two hundred acres, nore or less
- T. NO. 3, INDIAN PURCHASE, part of, being lots 3, 9, 19, 20, 22, 23, 24, 26, 30, 44, 56, 64 and 68, according to a survey and plan of said township made and returned to the Land Office of the State of Maine by Isaac S. Small, in 1836. Said lots are reputed to be owned by H. E. Prentiss, et als, in common and undivided, and contain two thousand six hundred acres, more or less-----
- T. NO. 3. INDIAN PURCHASE, part of, being lots 93, 94, 95, 96, 97, 98, 99, 100, 101, 102, 103, 104, 105, 106, 107, 103, 109, 110, 111, 112, 113, 114, 115, 116, 117, 118, 119, 120, 121, 122, 123, 124, 125, 126, 127 and 128, according to a survey and plan of said township made and returned to the Land Office of the State of Maine by Isaac S. Small, in 1836. Said lots are reputed to be owned by the Appleton estate, et als and contain seven thousand two hundred acres more or less _____
- T. NO. 3, INDIAN PURCHASE, part of, being lots 7, 17, 45 and 67, according to a survey and plan of said township made and returned to the Land Office of the State of Maine by Isaac S. Small, in 1836. Said lots are reputed to be owned by H. E. Prentiss and contain eight hundred acres, more or less
- T. NO. 3, INDIAN PURCHASE, part of, being lot 10, according to a survey and plan of said township made and returned to the Land Office of the State of Maine by Isaac S. Small, in 1836. Said lot is reputed to be owned by F. A. Gilbert and contains two hundred acres, more or less_____
- T. NO. 3. INDIAN PURCHASE, part of, being lot 42, according to a survey and plan of said township made and returned to the Land Office of the State of Maine by Isaac S. Small, in 1836. Said lot contains two hundred acres, more or less_____
- Ten dollars and eighty cents 10.80 Twenty-three dollars and forty cents------23 40 Sixty-four dollars and eighty cents_____ 64 80 Seven dollars and twenty cents------7 20 One dollar and eighty cents..... 1 80 1 80 One dollar and eighty cents

JHAP. 446

PENOBSCOT COUNTY WILD LANDS-Continued.

Townships.	Tax.	
C. NO. 4, INDIAN PURCHASE, part of, being lots 5, 27, 28, 29, 37, 43, 44, 46, 51, 52, 53, 55, 56, 57, 59, 60, 64, 66, 73, 74, 82, 99, 100 and 101, according to a survey and plan of said township made and returned to the Land Office of the State of Maine by Isaac S. Small, Jr., in 1836. Said lots are reputed to be owned by the Indian Township Syndicate, in common and undivided, and contain four thousand eight hundred acres, more or less	Fifty dollars and forty cents	50 40
C. NO. 4, INDIAN PURCHASE, part of, being lots 1, 2, 3, 4, 6, 7, 8, 9, 10, 11, 12, 13, 14, 15, 16, 17, 18, 19, 20, 21, 22, 23, 24, 25, 26, 35, 38, 49, 50, 54, 58, 61, 62, 63, 65, 67, 68, 69, 75, 76, 77, 78, 79, 80, 83, 84, 86, 87, 88, 89, 90, 91, 92, 93, 94, 95, 96, 97, 98, 102, 104, 105, 107, 108, 110, 111, 112 and 113. Said lots are according to a survey and plan of said township made and returned to the Land Office of the State of Maine by Isaac S. Small, Jr., in 1836. Said lots are reputed to be owned by the H. E. Prentiss heirs and contain thirteen thousand six hundred acres, more or less	One hundred forty-two dollars and eighty cents	142 80
C. NO. 4. INDIAN PURCHASE, part of, being lot 32, according to a survey and plan of said township made and returned to the Land Office of the State of Maine by Isaac S. Small, Jr., in 1836. Said lot contains two hundred acres, more or less	Two dollars and ten cents	2 10
C. NO. 4, INDIAN PURCHASE, part of, being lot 33, according to a survey and plan of said township made and returned to the Land Office of the State of Maine by Isaac S. Small, Jr., in 1836. Said lot contains two hundred acres, more or less	Two dollars and ten cents	2 10
C. NO. 4, INDIAN PURCHASE, part of, being lot 45. according to a survey and plan of said township made and returned to the Land Office of the State of Maine by Isaac S. Small, Jr., in 1836. Said lot contains two hundred acres, more or less	Two dollars and ten cents	2 16

	-	
T. NO. 4, INDIAN PURCHASE, part of, being lot 70, according to a survey and plan of said township made and returned to the Land Office of the State of Maine by Isaac S. Small, Jr., in 1836. Said lot contains two hundred acres, more or less	Two dollars and ten cents	2 10
T. NO. 4, INDIAN PURCHASE, part of, being lot 106, according to a survey and plan of said township made and returned to the Land Office of the State of Maine by Isaac S. Small, Jr., in 1836. Said lot contains two hundred acres, more or less	Two dollars and ten cents	.2 10
P. NO. 4, INDIAN PURCHASE, part of, being lot 109, according to a survey and plan of said township made and returned to the Land Office of the State of Maine by Isaac S. Small, Jr., in 1836. Said lot contains two hundred acres, more or less	Two dollars and ten cents	2 10
I. NO. 4, INDIAN PURCHASE, part of, being lot 36, according to a survey and plan of said township made and returned to the Land Office of the State of Maine by Isaac S. Small, Jr., in 1836. Said lot is reputed to be owned by the heirs of H. Niles and contains two hundred acres, more or less	Two dollars and ten cents	. 2 10
I. NO. 4, INDIAN PURCHASE, part of, being lot 31, according to a survey and plan of said township made and returned to the Land Office of the State of Maine by Isaac S. Small, Jr., in 1836. Said lot is reputed to be owned by Hathaway & Whittler and contains two hundred acres, more or less	Two dollars and ten cents	2 10
I. NO. 4, INDIAN PURCHASE, part of, being lot 85, according to a survey and plan of said township made and returned to the Land Office of the State of Maine by Isaac S. Small, Jr., in 1836. Said lot is reputed to be owned by the George Dillingham estate and contains two hundred acres, more or less	Two dollars and ten cents	2 10
F. NO. 4, INDIAN PURCHASE, part of, being lot 39, according to a survey and plan of said township made and returned to the Land Office of the State of Maine by Isaac S. Small, Jr., in 1836. Said lot contains two hundred acres, more or less	Two dollars and ten cents	2 10
F. NO. 4, INDIAN PURCHASE, part of, being lot 42, according to a survey and plan of said township made and returned to the Land Office of the State of Maine by Isaac S. Small, Jr., in 1836. Said lot contains two hundred acres, more or less	Two dollars and ten cents	2 10

Снар. 446

STATE TAX.

PENOBSCOT COUNTY WILD LANDS-Continued.

Townships.	Tax.	
T. NO. 4, INDIAN PURCHASE, part of, being lot 30, according to a survey and plan of said township made and returned to the Land Office of the State of Maine by Isaac S. Small, Jr., in 1836. Said lot contains two hundred acres, more or less	Two dollars and ten cents	2 10
T. NO. 1, R. 8, W. E. L. S., part of, being that part of said township that lies easterly of Millinocket Lake and Millinocket stream and southerly of Big Smith brook, not including the Public Lots, numbered 1, 2 and 3. Said tract is reputed to be owned by E. J. Murch and contains seven thousand six hundred acres, more or less	* Forty-five dollars and sixty cents	45 60
T. NO. 1, R. 8, W. E. L. S., part of, being a tract of land, in common and undivided, in the west and south part of said township, bounded and described as follows: On the north by Millinocket lake; on the east by Millinocket stream; on the south by Big Smith brook and by the north line of T. No. 3, Indian Purchase; on the west by the east line of T. No. 1, R. 9, W. E. L. S., excepting a lot on the shore of Millinocket Lake, containing 75 acres, and formerly known as the Stevens Farm. Said described tract is reputed to be owned by J. P. Bass, et als, and contains three thousand three hundred forty-five acres, more or less	Thirty-five dollars and twelve cents	· 35 12
T. NO. 1, R. 8, W. E. L. S., part of, being a lot of land on the shore of Millinocket Lake, about 21-2 miles from the carry, formerly known as the Stevens Farm. Said lot is reputed to be owned by Louis P. Church and contains seventy-five acres. more or less	Two dollars and twenty-five cents	2 25

0

T. NO. 2, R. 8, W. E. L. S., part of, being the north half of said township, in common and undivided, according to a survey and plan of said township made and returned to the Land Office of the State of Maine by David Haynes, et als, in 1846. Said north half is reputed to be owned by the Harriet S. Griswold estate, et al, and contains, exclusive of Public Lot, eleven thousand twenty acres, more or less	One hundred fifteen dollars and seventy-one cents	115 71
T. NO. 2, R. 8, W. E. L. S., part of, being the south half of said township, in common and undivided, according to a survey and plan of said township made and returned to the Land Office of the State of Maine by David Haynes, et als, in 1846. Said south half is reputed to be owned by John Cassidy, et als, and contains, exclusive of Public Lot, eleven thousand twenty acres, more or less	Eighty-two dollars and sixty-five cents	82 65
T. NO. 3. R. 8, W. E. L. S., part of, being the east half of said township, in common and undivided, according to a survey and plan of said east half made and returned to the Land Office of the State of Maine by Charles K. Eddy, et als, in 1846. Said east half is reputed to be owned by the estate of Caleb Holyoke, et al, and contains eleven thousand twenty acres, more or less	One hundred seven dollars and forty-five cents	107 45
T. NO. 3. R. 8, W. E. L. S., part of, being the west half of said township, in common and undivided, according to a survey and plan of said township made and returned to the Land Office of the State of Maine by Joseph L. Kelsey, in 1835. Said west half is reputed to be owned by the estate of Geo. and heirs of I. Stetson and contains eleven thousand twenty acres, more or less	One hundred seven dollars and forty-four cents	107 44
T. NO. 4, R. 8, W. E. L. S., part of, being sections 4, 5, 6, 7, 8, 9, 16, 17, 18, 25, 26, 27, 28, 29, 30, 31, 32, 33, 34, 35 and 36, in common and undivided, according to a survey and plan of said township made and returned to the Land Office of the State of Maine by Peter Moulton, in 1838. Said sections are reputed to be owned by the American Realty Co., et als, and contain thirteen thousand seven hundred thirty-three acres, more or less	Fifty-one dollars and fifty cents	51 50

.

PENOBSCOT COUNTY WILD LANDS-Continued.

Townships.	Tax.	
T. NO. 4, R. S. W. E. L. S., part of, being sections 1, 2, 3, 10, 11, 12, 13, 14, 15, 19, 20, 21, 24, and the east part of section 23, in common and undivided, according to a survey and plan of said town- ship made and returned to the Land Office of the State of Maine by Peter Moulton, in 1836. Said sections are reputed to be owned by the American Realty Co., et als, and contain eight thousand seven hundred eighty-eight acres, more or less-	Thirty-nine dollars and fifty-five cents	39 55
T. NO. 5, R. 8, W. E. L. S., in common and undivided, according to a survey and plan of said township made and returned to the Land Office of the State of Maine by John Webber, et als, in 1832. Said township is reputed to be owned by the Caleb Holyoke estate, et als, and contains, exclusive of Public Lot, twenty-two thousand five hundred twenty acres, more or less	Eighty-four dollars and forty-five cents	84 4 5
T. NO. 6, R. 8, W. E. L. S., part of, being the northeast quarter of said township, according to a survey and plan of said town- ship made and returned to the Land Office of the State of Maine by Ira D. Eastman, in 1899. Said quarter is reputed to be owned by the Moses Giddings estate and contains, exclusive of Public Lot, five thousand five hundred ten acres, more or less	Fifty-seven dollars and eighty-five cents	57 85.
T. NO. 6. R. S. W. E. L. S., part of, being the southeast quarter of said township, according to a survey and plan of said township made and returned to the Land Office of the State of Maine by Ira D. Eastman, in 1899. Said quarter is reputed to be owned by Tabor D. Bailey and contains, exclusive of Public Lot, five thousand five hundred ten acres, more or less	Thirty-seven dollars and nineteen cents	37 19


- T. NO. 6, R. 8, \mathbf{W} . E. L. S., part of, being the west half of said township, in common and undivided, according to a survey and plan of said township made and returned to the Land Office of the State of Maine by Ira D. Eastman, in 1899. Said west half is reputed to be owned by D. Pingree, et al, and contains, exclusive of Public Lot, eleven thousand twenty acres, more or less
- T. NO. 7, R. 8, W. E. L. S., part of, being the north half of said township, in common and undivided, according to a survey and plan of said township made and returned to the Land Office of the State of Maine by Noah Barker, in 1849. Said north half is reputed to be owned by the Lester Dwinel estate, et als, and contains, exclusive of Public Lot, ten thousand seven hundred twenty acres, more or less_______
- T. NO. 7, R. 8, W. E. L. S., part of, being the south half of said township, in common and undivided, according to a survey and plan of said township made and returned to the Land Office of the State of Maine by Noah Barker, in 1849. Said south half is reputed to be owned by the H. F. Eaton heirs, et als, and contains, exclusive of a Public Lot of 250 acres, in the southwest quarter, ten thousand nine hundred seventy acres, more or less
- STATE TAX.

STATE TAX.

PENOBSCOT COUNTY WILD LANDS-Continued.

Townships. Tax. T. NO. 1, NORTH DIVISION, (formerly Summit Plantation), part of, being a tract of land in the north and southwest part of said township, bounded and described as follows: Beginning at the southeast corner of the town of Lowell; thence west along the south line of Lowell six miles, more or less, to the east line of the town of Greenbush; thence south along the east line of the town of Greenbush; thence south along the east line of the town of Greenbush six miles, more or less, to the north line of the town of Greenfield; thence east along the north line of the town of Greenfield three miles and 80 rods, more or less; thence north 160 rods; thence west 80 rods; thence north 481 rods, more or less; thence east 320 rods, more or less; thence north 320 rods, more or less; thence east two miles, more or less, to the west line of T. No. 2, North Division, (Grand Falls Plantation); thence north along said west line three miles, more or less, to the point of beginning, excepting from said description 128 acres, said to be owned by Mrs. L. Myrick; 50 acres, said to be owned by E. C. Lord; 100 acres, said to be owned by W. H. Lord; 50 acres, said to be owned by Alfred Lord; 50 acres, said to be owned by H. C. Arthur; also excepting the Public Lots in said township. Said described land is reputed to be owned by the B. B. Thatcher estate, et als, in common and undivided, and contains sixteen thousand six hundred sixty-two acres, more or less One hundred thirty-seven dollars and forty-six cents-----137 46 T. NO. 1, NORTH DIVISION, (formerly Summit Plantation), part of, being a lot of land in the northeast part of said township, bounded and described as follows: Beginning on the north line of said township one mile west from the northeast corner of said township; thence south 100 rods, more or less; thence west 80 rods; thence north 100 rods; thence east along the north line of said township to the point of beginning. Said lot is reputed to be owned by E. C. Lord and contains fifty acres, more or less Forty-one cents 41

- T. NO. 1, NORTH DIVISION, (formerly Summit Plantation), part of, being a lot of land in the northeast part of said township bounded and described as follows: Beginning on the north line of said township one mile and 80 rods from the northeast corner; thence south along the west line of land said to be owned by E. C. Lord, 100 rods, more or less; thence west 80 rods, more or less; thence north 100 rods, more or less, to the north line of said township; thence east along the said north line of the point of beginning. Said described lot is reputed to be owned by Afred Lord and contains fifty acres, more or less.
- T. NO. 1, NORTH DIVISION, (formerly Summit Plantation), part of, being a lot of land in the northeast part of said township, bounded and described as follows: On the east by land said to be owned by H. C. Arthur; on the south, north and west by land said to be owned by B. B. Thatcher, et als. Said lot is reputed to be owned by Mrs. L. Myrick and contains twentyeight acres, more or less......
- T. NO. 1, NORTH DIVISION, (formerly Summit Plantation), part of, being a lot of land in the northeast part of said township, bounded and described as follows: Beginning on the east line of said township 300 rods from the northeast corner of the township; thence west 160 rods, more or less; thence south 100 rods, more or less; thence east 160 rods, more or less, to the east line of said township; thence north along said east line to the point of beginning. Said lot is reputed to be owned by Mrs. L. Myrick and contains one hundred acres, more or less
- T. NO. 1, NORTH DIVISION, (formerly Summit Plantation), part of, being a lot of land in the northwest corner of the southeast guarter of said township. Said lot is reputed to be owned by W. H. Lord and contains one hundred acres, more or less.....



STATE TAX

1279 Снар. 446

PENOBSCOT COUNTY WILD LANDS-Continued.

- T. NO. 1, NORTH DIVISION, (formerly Summit Plantation), part of, being a tract of land in the southeast part of said township, bounded and described as follows: Beginning at a point on the east line of said township three miles from the northeast corner of said township; thence west two miles, more or less; thence south one mile, more or less; thence west one mile, more or less; thence south 481 rods, more or less; thence east 160 rods, more or less: thence north 160 rods, more or less; thence east .277 rods, more or less; thence north 159 rods, more or less; thence east 43 rods, more or less: thence north 162 rods, more or less; thence east 386 rods, more or less, to the east line of said township; thence north along said east line 322 rods, to the point of beginning. Said described land is reputed to be owned by the Lester Dwinel estate, et als, in common and undivided, and contains two thousand three hundred fifty-seven acres, more or less T. NO. 1, NORTH DIVISION, (formerly Summit Plantation), part of, being a tract of land in the southeast part of said township. bounded and described as follows: Beginning at the southeast corner of said township; thence north along the west line of Grand Falls Plantation, 480 rods, more or less; thence east 320 rods, more or less; thence south 320 rods, more or less; thence west 320 rods, more or less; thence south 108 rods, more or less: thence west 67 rods, more or less: thence north 108 rods, more or less; thence west 74 rods, more or less; thence south 108 rods, more or less: thence west 77 rods, more or less:
 - south 108 rods, more or less; thence west 17 rods, more or less; thence south 52 rods, more or less; to the north line of the town of Greenfield; thence east along the north line of the town of Greenfield 880 rods, more or less, to the point of beginning. Said described land is reputed to be owned by the Lester Dwinel estate, et als, and contains one thousand four hundred twenty-three acres, more or less.

Townships.

Nineteen dollars and forty-five cents...... 19 45 Eleven dollars and seventy-four cents...... 11 74

Tax.

	Tax.	
T. NO. 1, NORTH DIVISION, (formerly Summit Plantation), part of, being a tract of land in the southeast part of said township, bounded and described as follows: Beginning on the east line of said township 480 rods from the southeast corner of said township: thence west 320 rods, more or less; thence west 133 rods; thence northwest 150 rods, more or less; thence west 133 rods, more or less; thence north 100 rods, more or less; thence east 43 rods, more or less; thence north 162 rods, more or less; thence east 326 rods, more or less, to the point of beginning. Said described land is reputed to be owned by Stanley P. Dennett, et als, and contains six hundred twenty-eight acres, more or less	Five dollars and eighteen cents	5 13
T. NO. 1. NORTH DIVISION, (formerly Summit Plantation), part of, beginning at a point on the east line of land said to be owned by B. B. Thatcher, et als, and 52 rods north of the south line of said township; thence north along said east line 103 rods, more or less; thence east 77 rods, more or less; thence north 160 rods, more or less; thence east 277 rods, more or less; thence south 84 rods, more or less; thence southeast 119 rods, more or less; thence west 215 rods, more or less; thence north 108 rods, more or less; thence west 74 rods, more or less; thence south 84 rods, more or less; thence west 74 rods, more or less; thence south 105 rods, more or less; thence west 74 rods, more or less; thence south 105 rods; thence west 77 rods, more or less, to the point begun at. Said described land is reputed to be owned by Stanley P. Dennett, et als, and contains three hundred ninety-five acres, more or less		

.

-

PENOBSCOT COUNTY WILD LANDS-Continued

STATE TAX.

1281 Снар. 446

11

PENOBSCOT COUNTY WILD LANDS-Concluded.

Townships.	Tax.	
T. NO. 1, NORTH DIVISION, (formerly Summit Plantation), part of, being a lot of land in the southeast part of said township, bounded and described as follows: Beginning at a point one mile west of the east line and one-half mile north of the south line of said township; thence north 94 rods, more or less; thence northwesterly 150 rods, more or less; thence west 136 rods, more or less; thence south 143 rods, more or less; thence southeast 119 rods, more or less; thence east 107 rods, more or less, to the point of beginning. Said described land is reputed to be owned by C. A. Gray and contains two hundred thirty- seven acres, more or less.	One dollar and ninety-six cents	1 96
GRAND FALLS PLANTATION, (formerly township No. 2, North Division), containing twenty-two thousand eighty acres, more or less	One hundred ninety-eight dollars and seventy-two cents	198 72
Total	Nine thousand two hundred sixty-three dollars and twenty-seven cents	\$9,263 27

STATE TAX.

.0

Townships.	Tax.	
No. 1, R. 6, W. E. L. S	Six dollars and seventy-five cents	\$6 75
No. 2, R. 6, W. E. L. S	Sixteen dollars and fifty cents	16 50
No. 6, R. 6, W. E. L. S	Five dollars and forty-eight cents	548
No. 7, R. 6, W. E. L. S	Nine dollars	9 00
No. 8, R. 6, W. E. L. S	Ten dollars and eighty cents	10 80
A, R. 7, W. E. L. S., in northeast part	Four dollars and ninety-seven cents	4 97
A, R. 7, W. E. L. S., in south part	Nine dollars and sixty cents	960
No. 1, R. 7, W. E. L. S	Thirteen dollars and fifty cents	13 50
No. 2, R. 7, W. E. L. S	Twelve dollars and ninety-six cents	12 96
No. 3, R. 7, W. E. L. S	Nine dollars	9 00
No. 4, R. 7, W. E. L. S	Seven dollars and fifty cents	7 50
No. 5, R. 7, W. E. L. S	Seven dollars and twelve cents	7 12
No. 6, R. 7, W. E. L. S	Seven dollars and fifty cents	7 50
No. 7, R. 7, W. E. L. S	Seven dollars and ninety-two cents	7 92
No. 8, R. 7, W. E. L. S	Seven dollars and fifty cents	7 50
A, R. 8 and 9, W. E. L. S.	Five dollars and forty cents	5 40
No. 1, R. 8, W. E. L. S	Three dollars and twenty-four cents	3 24
No. 2, R. 8, W. E. L. S	Seven dollars and twenty cents	7 20

PENOBSCOT COUNTY PUBLIC LANDS.

.

•

STATE TAX.

1283 Снар. 446

STATE TAX.

Tax.		
Eight dollars and nine cents	8	09
Three dollars	3	00
Three dollars	3	00
Six dollars	6	00
Seven dollars and eighty-seven cents	7	87
Ten dollars and fifty cents	10	50
Nine dollars	9	00
Seven dollars and fifty cents	7	50
Two dollars and seventy cents	2	70
Twelve dollars and ninety-six cents	12	9 6
Seven dollars and twenty cents	7	20
Seven dollars and twenty cents	7	7 20
Three dollars and thirty cents	3	30
Two hundred forty dollars and twenty-six cents	\$240) 26

PENOBSCOT COUNTY PUBLIC

Townships.
No. 3, R. 8, W. E. L. S
No. 4, R. 8, W. E. L. S
No. 5, R. 8, W. E. L. S
No. 6, R. 8, W. E. L. S
No. 7, R. 8, W. E. L. S
No. 8, R. 8, W. E. L. S.
No. 4, Indian Purchase, W. E. L. S
No. 3, R. 1, N. B. P. P.
No. 5, R. 1, N. B. P. P
No. 2, R. 8, N. W. P
No. 2, R. 9, N. W. P
No. 3, R. 9, N. W. P
Hopkins Academy Grant
Total

Towns.	Tax.	
Abbot	Five hundred nineteen dollars and fifty-four cents	\$519 54
Atkinson	Four hundred sixty-five dollars and thirty-two cents	465 32
Blanchard	Two hundred forty-one dollars and twenty-three cents	241 23
Brownville	One thousand five hundred ninety-eight dollars and twelve cents	1,598 12 3,012 75
Foxeroft Greenville Guilford	Two thousand four hundred thirty-six dollars and eighty- three cents	2,436 83 1,471 07 2,042 60
Medford	Two hundred seventy-eight dollars and fifteen cents	278 15
Milo Monsor Drneville	Two thousand nine hundred seventy-seven dollars and forty-three cents Seven hundred seventy-three dollars and eighty-seven cents Three hundred twenty-six dollars and thirteen cents	2,9 77 43 773 87 326 13
Parkman	Seven hundred dollars and fifty-five cents	700 55
Sangerville SebecShirlev	One thousand six hundred and twenty dollars and nine- ty-five cents	1,620 95 526 15 262 15

.

PISCATAQUIS COUNTY.

STATE TAX.

4

1

PISCATAQUIS COUNTY-Concluded.

Towns.	Tax.	
Wellington	Three hundred seventy-seven dollars and eleven cents	377 11
Williamsburg	One hundred fifty-five dollars and thirty-seven cents	155 37
Willimantie	Two hundred forty-six dollars and six cents	246 06
Total	Twenty thousand thirty-one dollars and thirty-eight cents	\$20,031 38

STATE TAX.

Townships.	Tax.	
AKEVIEW PLANTATION, (formerly T. No. 4, R. 8, N. W. P.), containing twenty-six thousand two hundred seventy acres, more or less	Four hundred seventy-two dollars and eighty-six cents	\$472 86
containing fourteen thousand five hundred eighty-four acres, more or less	One hundred thirty-one dollars and twenty-five cents	131 25
OWERBANK PLANTATION, (formerly T. No. 7, R. 8, N. W. P.), containing twenty-two thousand forty acres, more or less	Four hundred twenty-nine dollars and seventy-eight cents	429 78
2. NO. 4, R. 9, N. W. P., in common and undivided, according to a survey and plan of said township made and returned to the Land Office of the State of Maine by Silas Holman, et al, in 1822. Said township is reputed to be owned by the Charles Stetson estate, et als, and contains twenty-two thousand eighty acres, more or less	Two hundred ninety-eight dollars and eight cents	298 05
NO. 5, R. 9, N. W. P., part of, being the east part of said town- ship, bounded and described as follows: Beginning at the northeast corner of the town of Brownville, thence west along the north line of the town of Brownville 962 rods; thence north 480 rods, more or less, to the south line of the Public Lots; thence enst along the south line of said Public Lots 160 rods; thence north along the east line of said Public Lots 160 rods; thence north y22 rods, more or less, to the south line 962 rods; thence west line of T. No. 4, R. 9, N. W. P.; thence south along said west line 1,932 rods to the point of beginning. Said described land contains eleven thousand one hundred thirty-six acres, more or less.	One hundred fifty dollars and thirty-three cents	150 33

•

STATE TAX.

1287 Снар. 446

í I

PISCATAQUIS COUNTY WILD LANDS-Continued.

Townships.	Tax.	•
T. NO. 5, R. 9, N. W. P., part of, being the west part of said town- ship, bounded and described as follows: Beginning at the north- west corner of the town of Brownville; thence east along the north line of Brownville 300 rods, more or less; thence north 480 rods, more or less, to the south line of the Public Lot; thence west along said south line 160 rods; thence north along the west line of said Public Lots 480 rods; thence north 972 rods, more or less, to the south line 50 rods; thence north 972 rods, more or less, to the south line 50 r. B, R. 10, W. E. L. S.; thence west along the south lines of B, R. 10, and B, R. 11, W. E. L. S., 800 rods, more or less, to the east line of T. No. 6, R. 9, N. W. P.; thence south along the said east line 1,932 rods, more or less, to the point of beginning; excepting from said description the Snow Lot, so called, now said to be owned by A. F. Arbo. Said described land is reputed to be owned by the Piscataquis Iron Works and contains, with the exception noted, nine thousand eighty acres, more or less.	. One hundred twenty-two dollars and fifty-eight cents	122 58
T. NO. 5, R. 9, N. W. P., part of, being the Snow lot, so called. in the southwest part of said township, bounded and described as follows: Beginning on the south line of said township at the road leading to Katahdin Iron Works; thence east- erly on the town line 150 rods; thence northerly at right angles with the south line of said town 60 rods; thence west- erly and parallel to the south line 150 rods to the aforesaid road; thence north 24 degrees west 70.5 rods by said road; thence south 86 degrees west 9 rods by said road; thence north 41 degrees west 23 rods by said road; thence south 86 degrees east 94 rods on said townsbip; thence south 85 degrees east 94 rods on said town line to the point of beginning. Said lot is reputed to be owned by A. F. Arbo and contains one hundred ten acres, more or less	One dollar and forty-eight cents	1 48

T. NO. 6. R. 9. N. W. P., part of, being the entire township with the exception of the Mixer Tract, so called, in the southeast part of said township. Said described part of said township is reputed to be owned by the Piscataquis Iron Works and contains, exclusive of Public Lots, twenty-one thousand six hundred ninety-seven acres, more or less	Two hundred ninety-two dollars and ninety-one cents	292 91
T. N. 6, R. 9, N. W. P., part of, being the Mixer Tract, so called, in the southeast part of said township, bounded and described as follows: Beginning at the southwest corner of T. No. 5, R. 9, N. W. P.; thence north along the west line of said T. No. 5, R. 9, N. W. P., 480 rods, more or less; thence west 1,080 rods, more or less; thence south 480 rods, more or less, to the south line of said township; thence east along said south line 1,080 rods, more or less; to the point begun at. Said tract contains, exclusive of Public Lot, three thousand forty acres, more or less	Forty-one dollars and four cents	41 04
T. NO. 7, R. 9, N. W. P., in common and undivided, according to a survey and plan of said township made and returned to the Land Office of the State of Maine by Silas Holman, in 1822. Said township is reputed to be owned by the H. F. Eaton estate and contains twenty thousand six hundred fifty acres, more or less	Two hundred seventy-eight dollars and seventy-seven	
ELLIOTTSVILLE PLANTATION, (formerly T. No. 8, R. 9, N. W. P.), containing thirty-one thousand six hundred fifty acres,	cents	278 77
more or less	Three hundred fifty-six dollars and six cents	356 06

STATE TAX.

1289 Chap. 446

STATE TAX.

PISCATAQUIS COUNTY WILD LANDS-Continued.

PISCATAQUIS COUNTY	WILD LANDS-Continued.	
Townships.	Tax.	
NO. 3, R. 5, B. K. P., E. K. R., (Little Squaw), part of, being a tract of land in the northeast part of said township bounded and described as follows: Beginning at the northeast corner of said township; thence south along the west line of the town of Greenville four miles, more or less; thence west two miles and a half, more or less, to the east line of said Appleton, et als; thence north one and a half miles, more or less, it hence north one and a half miles, more or less, to the east line of said Appleton, et als; thence west one-half mile to the east line of said Appleton, et als; thence west one-half mile to the east line of bard said to be owned by J. S. & F. T. Bradstreet; thence north along said east line two and a half miles, more or less, to the south line of T. No. 2, R. 6, B. K. P., E. K. R.; thence east along said south line three miles, more or less, to the point of beginning, according to a survey and plan of said township made by Calvin S. Doughty, et als, in 1849, and recorded in the Piscataquis County Registry of Deeds plan book, page 53. Said tract is reputed to be owned by the Great Northern Paper Co., and contains seven thoasand eight hundred thirty-five acres, more or less	One hundred seventeen dollars and fifty-two cents	117 52
reputed to be owned by Dr. C. C. Hall, et als, and contains two thousand five hundred acres, more or less	Eighteen dollars and seventy-five cents	18 75

- T. NO. 3, R. 5, B. K. P. E. K. R., (Little Squaw), part of, being a tract of land in the northwest part of said township, bounded and described as follows: On the north by the south line of township No. 2, R. 6, B. K. P., E. K. R.; on the east by land said to be owned by the Great Northern Paper Co.; on the south by land said to be owned by F. H. Appleton, et als; on the west by the east line of township No. 2, R. 5, B. K. P., E. K. R.; according to a survey and plan of said township made by Calvin S. Doughty in 1849 and recorded in Piscataquis County Registry of Deeds, plan book, page 53. Said tract is reputed to be owned by J. S. & F. T. Bradstreet and contains four thousand acres, more or less.
- T. NO. 3, R. 5, B. K. P., E. K. R., (Little Squaw), part of, being a tract of land in the southwest part of said township, bounded and described as follows: On the north by land said to be owned by J. S. & F. T. Bradstreet and by land said to be owned by the Great Northern Paper Co.; on the east by land said to be owned by the Great Northern Paper Co., by land said to be owned by Dr. C. C. Hall, et als, and by the west line of the Public Lot; on the south by the north line of the town of Shirley; on the west by the east line of T. No. 2, R. 5, B. K. P., E. K. R., according to a survey and plan of said township made by Calvin S. Doughty in 1849 and recorded in Piscataquis County Registry of Deeds, plan book, page 53. Said tract is reputed to be owned by F. H. Appleton, et als, in common and undivided, and contains seven thousand seven hundred
- T. NO. 2, R. 6, B. K. P., E. K. R., (Big Squaw). Said township is reputed to be owned by the M. G. Shaw Lumber Co., and contains, exclusive of Public Lot, nineteen thousand four hundred twenty-five acres, more or less______
- T. NO. 1, R. 9, W. E. L. S., in common and undivided, according to a survey and plan of said township made and returned to the Land Office of the State of Maine by Joseph Norris, in 1827. Said township is reputed to be owned by the S. F. Hersey estate, et al, and contains, exclusive of Public Lot, twenty-two thousand forty acres, more or less.
- Sixty dollars
 60 00

 One hundred fifteen dollars and fifty-seven cents.....
 115 57

 Three hundred forty-nine dollars and sixty-five cents.....
 349 65

 One hundred eighty-one dollars and eighty-three cents....
 181 83
- STATE TAX

11

PISCATAQUIS COUNTY WILD LANDS-Continued.

-

Townships.	Tax.	
T. NO. 2, R. 9, W. E. L. S., in common and undivided, according to a survey and plan of said township made and returned to the Land Office of the State of Maine by Joseph L. Kelsey, et al, in 1832. Said township is reputed to be owned by the S. F. Hersey estate, et als, and contains, exclusive of Public Lot, twenty-two thousand forty acres, more or less	Two hundred fourteen dollars and eighty-nine cents	214 89
T. NO. 3, R. 9, W. E. L. S., (Mt. Katahdin), in common and un- divided, according to a survey and plan of said township made and returned to the Land Office of the State of Maine by Joseph Norris, in 1827. Said township is reputed to be owned by the S. H. Blake estate, et als, and contains, exclusive of Public Lot, twenty-two thousand forty acres, more or less	One hundred sixty-five dollars and thirty cents	165 30
T. NO. 4, R. 9, W. E. L. S., according to a survey and plan of said township made and returned to the Land Office of the State of Maine by Zebulon Bradley, in 1833. Said township is reputed to be owned by the Katahdin Pulp & Paper Co., and contains, exclusive of Public Lot, twenty-two thousand forty acres, more or less	One hundred eighty-one dollars and eighty-three cents	181 83
T. NO. 5, R. 9, W. E. L. S., in common and undivided, according to a survey and plan of said township made and returned to the Land Office of the State of Maine by John Webber, et al, in 1832. Said township is reputed to be owned by P. A. Strick- land, et als, and contains, exclusive of Public Lot, twenty-two thousand seventeen acres, more or less	One hundred thirty-two dollars and ten cents	132 10

- T. NO. 6, R. 9, W. E. L. S., (Trout Brook Town), part of, being sections 1 to 12, inclusive; also the north part of sections 13 and 14, and sections 15, 16, 17, 18, 21, 22, 23, 24, 27, 28, 29, 30, 33, 34, 35 and 36, or five-sixths part of said township, according to a survey and plan of said township made and returned to the Land Office of the State of Maine by Isaac S. Small, et als, in 1834. Said five-sixths part described is reputed to be owned by the Katahdin Pulp & Paper Co., and contains nineteen thousand six hundred ninety-one acres, more or less_____
- T. NO. 6, R. 9, W. E. L. S., (Trout Brook Town), part of, being the south part of sections 13 and 14, and that part of section 19 not included in the Public Lot, 20, 26, 31 and 32, in said township, or one-sixth of said township, according to a survey and plan of said township made and returned to the Land Office of the State of Maine by Isaac S. Small, et als, in 1834. Said one-sixth part described is reputed to be owned by the Umbagog Paper Co., and contains three thousand nine hundred thirty-eight acres, more or less_____
- T. NO. 7, R. 9, W. E. L. S., part of, being the east half of said township, in common and undivided, according to a survey and plan of said township made and returned to the Land Office of the State of Maine by David Haynes, in 1849. Said east half is reputed to be owned by the Thomas W. Baldwin estate, et als, and contains, exclusive of Public Lot, ten thousand nine hundred ninety-eight acres, more or less_____
- T. NO. 7. R. 9. W. E. L. S., part of, being the southwest quarter of said township, in common and undivided, according to a survey and plan of said township made and returned to the Land Office of the State of Maine by David Haynes, in 1849. Said southwest quarter is reputed to be owned by the estate of Arad Thompson, et als, and contains five thousand seven hundred forty-nine acres, more or less_____

Two hundred fifty-one dollars and six cents	251 06
٩	
Thirty-five dollars and forty-four cents	35 44
One hundred sixty-four dollars and ninety-seven cents	164 97
Sixty-eight dollars and ninety-nine cents	68 99

STATE TAX.

PISCATAQUIS COUNTY WILD LANDS-Continued.

Townships.	Tax.	
T. NO. 7, R. 9, W E. L. S., part of, being the northwest quarter of said township, according to a survey and plan of said township made and returned to the Land Office of the State of Maine by David Haynes, in 1849. Said northwest quarter is reputed to be owned by Tabor D. Bailey and contains, exclusive of Public Lot, five thousand two hundred forty-nine acres, more or less	Sixty-two dollars and ninety-nine cents	62 99
T. NO. S. R. 9, W. E. L. S., in common and undivided, according to a survey and plan of said township made and returned to the Land Office of the State of Maine by John Webber, et al, in 1832. Said township is reputed to be owned by the Boynton Land Co., et als, and contains, exclusive of Public Lot, twenty- one thousand nine hundred ninety-eight acres, more or less	Two hundred sixty-three dollars and ninety-seven cents	263 97
T. NO. 9, R. 9, W. E. L. S., in common and undivided, according to a survey and plan of said township made and returned to the Land Office of the State of Maine by Isaac S. Small, et al, in 1848. Said township is reputed to be owned by D. l'ingree, et als, and contains, exclusive of Public Lot, twenty-one thou- sand nine hundred sixty-nine acres, more or less	Two hundred forty-seven dollars and fifteen cents	247 15
T. NO. 10, R. 9, W. E. L. S., in common and undivided, according to a survey and plan of said township made and returned to the Land Office of the State of Maine by Isaac S. Small, in 1848. Said township is reputed to be owned by D. Pingree, et als, and contains, exclusive of Public Lot, twenty-three thousand forty-eight acres, more or less	° Two hundred forty-two dollars	242 00
T. A, R. 10, W. E. L. S., in common and undivided, according to a survey and plan of said township made and returned to the Land Office of the State of Maine by Caleb Leavitt, in 1834. Said township is reputed to be owned by John Cassidy, et al, and contains, exclusive of Public Lot, twenty-two thousand forty acres, more or less	One hundred eighty-one dollars and eighty-three cents,	181 83

STATE TAX.

T. B. R. 10, W. E. L. S., in common and undivided, according to a survey and plan of said township made and returned to the Land Office of the State of Maine by Joseph Norris, in 1827, not including in said description the Philbrook farm, so called, in said township, containing 283 acres. Said township, with the exception noted, contains, exclusive of Public Lot, sixteen thousand one hundred thirty-six acres, more or less.....

T. B. R. 10, W. E. L. S., part of, being the Philbrook Farm, so called, in said township. Said farm is reputed to be owned by F. H. Drummond and contains two hundred eighty-eight acres, more or less______

- T. NO. 1, R. 10, W. E. L. S., in common and undivided, according to a survey and plan of said township made and returned to the Land Office of the State of Maine by Joseph Norris, in 1827. Said township is reputed to be owned by James Adams, et als, and contans, exclusive of Public Lot, twenty-two thousand forty acres, more or less
- T. NO. 3, R. 10, W. E. L. S., in common and undivided, according to a survey and plan of said township made and returned to the Land Office of the State of Maine by Joseph Norris, in 1827. Said township is reputed to be owned by D. L'ingree, et als, and contains, exclusive of Public Lot, twenty-two thousand forty acres, more or less.
- T. NO. 4, R. 10, W. E. L. S., part of, being the north half of said township, in common and undivided, according to a survey and plan of said township made and returned to the Land Office of the State of Maine by John Webber, et al, in 1832. Said north half is reputed to be owned by the Charles V. Lord estate and contains, exclusive of Public Lot, ten thousand five hundred eighty-five acres, more or less.
- One hundred thirty-three dollars and twelve cents-----133 12 Two dollars and fifty-nine cents------2 59 Two hundred thirty-one dollars and forty-two cents-231 42 Two hundred forty-seven dollars and ninety-five cents.... 247 95 Two hundred forty-seven dollars and ninety-five cents_... 247 95 One hundred nineteen dollars and eight cents 119 08

П

Townships.	Tax.	
T. NO. 4, R. 10, W. E. L. S., part of, being the south half of said township, according to a survey and plan of said township made and returned to the Land Office of the State of Maine by John Webber, et al, in 1332. Said half township is reputed to be owned by J. P. Bass, et als, and contains, exclusive of Public Lot, eleven thousand six hundred fifty-five acres, more or less	One hundred thirty-one dollars and twelve cents	131 12
T. NO. 5, R. 10, W. E. L. S., part of, being the east half of said township, according to a survey and plan of said township made and returned to the Land Office of the State of Maine by E. Stewart, in 1339. Said east half is reputed to be owned by the estate of S. P. Strickland and contains, exclusive of Public Lot, eleven thousand forty-three acres, more or less	One hundred forty dollars and eighty cents	140 80
T. NO. 5, R. 10, W. E. L. S., part of, being the southwest quarter of said township, according to a survey and plan of said town- ship made and returned to the Land Office of the State of Maine by E. Stewart, in 1839. Said southwest quarter is re- puted to be owned by the Katahdin Pulp & Paper Co., and contains, exclusive of Public Lot, five thousand five hundred ten acres, more or less	Forty-nine dollars and fifty-nine cents	49 58
T. NO. 5. R. 10, W. E. L. S., part of, being the northwest quarter of said township, in common and undivided, according to a survey and plan of said township made and returned to the Land Office of the State of Maine by E. Stewart, in 1330. Said northwest quarter is reputed to be owned by J. P. & C. P. Webber, et als, and contains, exclusive of Public Lot, five thousand seven hundred thirty-two acres, more or less	Seventy-three dollars and eight cents	73 08

L'ISCATAQUIS COUNTY WILD LANDS-Continued.

8	T. NO. 6, R. 10, W. E. L. S., in common and undivided, according to a survey and plan of said township made and returned to the Land Office of the State of Maine by Zebulon Bradley, in 1833. Said township is reputed to be owned by the Moses Gid- dings estate, et als, and contains, exclusive of Public Lot, twenty-two thousand seven hundred twenty-nine acres, more	
N	or less	Two hundred seventy-two dollars and seventy-five cents o One hundred ninety-three dollars and seventy-eight cents
	T. NO. 8, R. 10, W. E. L. S., in common and undivided, according to a survey and plan of said township made and returned to the Land Office of the State of Maine by Zebulon Bradley, et al, in 1833. Said township is reputed to be owned by D. Pin- gree, et als, and contans, exclusive of Public Lot, twenty-two thousand seven hundred sixty acres, more or less	Two hundred seventy-three dollars and twelve cents
	T. NO. 9, R. 10, W. E. L. S., in common and undivided, according to a survey and plan of said township made and returned to the Land Office of the State of Maine by Isaac S. Small, in 1848. Said township is reputed to be owned by D. Pingree, et als, and contains, exclusive of Public Lot, twenty-two thousand nine hundred eighty-seven acres, more or less	Two hundred forty-one dollars and thirty-seven cents
	T. NO. 10, R. 10, W. E. L. S., in common and undivided, according to a survey and plan of said township made and returned to the Land Office of the State or Maine by Isaac S. Small, et al, in 1848. Said township is reputed to be owned by D. Pingree, et als, and contains, exclusive of Public Lot, twenty-four thou- sand three hundred ninety-three acres, more or less	Two hundred ninety-two dollars and seventy-two cents-
	T. A. R. 11, W. E. L. S., in common and undivided, according to a survey and plan of said township made and returned to the Land Office of the State of Maine by Joseph Norris, in 1827. Said township is reputed to be owned by John Cassidy, et als, and contains, exclusive of Public Lot, twenty-three thousand one hundred six acres, more or less	Two hundred seventy-seven dollars and twenty-seven cents

STATE TAX.

272 75

193 78

273 12

241 37

292 72

277 27

1297 Снар. 446

11

PISCATAQUIS COUNTY WILD LANDS-Continued.

Townships.	Tax.	
T. B, R. 11, W. E. L. S., part of, being sections 1, 2, 3, 4, 5, 9, 10, 11, 14, 16, 17, 18, 19 and lot 21, and that part of 20 not included in the Public Lot, according to a survey and plan of said town- ship made and returned to the Land Office of the State of Maine by D. Parker. Said sections are reputed to be owned by the Harriet S. Griswold estate, et als, and contain eight thousand five hundred seventy-seven acres, more or less	One hundred twenty-eight dollars and sixty-six cents	128 66
B, R. 11, W. E. L. S., part of, being section 7 in said township, in common and undivided, according to a survey and plan of said township made and returned to the Land Office of the State of Maine by D. Parker. Said section is reputed to be owned by F. H. Drummond, et als, and contains six hundred forty acres, more or less.	Nine dollars and sixty cents	9 60
2. B, R. 11, W. E. L. S., part of, being sections 13, 15, 24, 25, 31, and the north half of section 8, in common and undivided, according to a survey and plan of said township made and returned to the Land Office of the State of Maine by D. Parker. Said sec- tions are reputed to be owned by J. H. Smith, et als. and con- tain three thousand three hundred thirty acres, more or less	Forty-nine dollars and ninety-five cents	49 95
B. R. 11, W. E. L. S., part of, being sections 22, west half of 23, 26, 27, 28, 20, 30, 32, 33, 34, 35 and 36, A. B. C. D. E and F, in common and undivided, according to a survey and plan of said township made and returned to the Land Office of the State of Maine, by D. Parker. Said sections are reputed to be owned by the estate of Harriet S. Griswold, et als, and contain thirteen thousand one hundred eighty-three acres, more or less	• One hundred ninety-seven dollars and seventy-five cents	197 75
NO. 1, R. 11, W. E. L. S., in common and undivided, according to a survey and plan of said township made and returned to the Land Office of the State of Maine by Joseph Norris, in 1827. Said township is reputed to be owned by J. P. Bass, et als, and contains, exclusive of Public Lot, twenty-two thousand forty acres, more or less	Two hundred forty-seven dollars and ninety-five cents	247 95

STATE TAX.

- T. NO. 2. E. 11, W. E. L. S., (Rainbow Town), part of, being sections 1, 9, 3, 7, 9, 10, 11, 13, 14, 15, 16, 19, 20, 21, 22, 25, 26, 27, 28, 29, 30, 31, 32, 33, 34, 35 and 36, in common and undivided, according to a survey and plan of said township made and returned to the Land Office of the State of Maine by Zebulon Bradley, in 1842. Said sections are reputed to be owned by A. W. Benson, et als, and contain seventeen thousand four hundred thirty-three acres, more or less
- T. NO. 2, R. 11, W. E. L. S., (Rainbow Town), part of, being sections 4, 5, 6, 12, 17, 23 and 24, in common and undivided, according to a survey and plan of said township made and returned to the Land Office of the State of Maine by Zebulon Bradley, in 1842. Said sections are reputed to be owned by the heirs of C. G. Sterns and contain four thousand six hundred seven acres, more or less______
- T. NO. 3, R. 11, W. E. L. S., in common and undivided, according to a survey and plan of said township made and returned to the Land Office of the State of Maine by Joseph Norris, in 1827. Said township is reputed to be owned by Frances P. Hallett, et als, and contains, exclusive of Public Lot, twenty-three thousand acres, more or less------

T. NO. 4, R. 11, W. E. L. S., part of, being the west and northeast parts of said township, bounded and described as follows: Beginning at the northwest corner of T. No. 3, R. 11, W. E. L. S.; thence east along the north line of said township three miles, 48 rods; thence north three miles; thence east three miles to the west line of T. No. 4, R. 10, W. E. L. S.; thence north along said west line three miles, 264 rods to the south line of T. No. 5, R. 11, W. E. L. S.; thence west along said south line of T. No. 5, R. 11, W. E. L. S.; thence west along said south line of T. No. 5, R. 11, W. E. L. S.; thence west along said south line six miles and 48 rods, to the east line of T. No. 4, R. 12, W. E. L. S.; thence south along said tract is reputed to be owned by J. Hopkins Smith, et als, and contains, exclusive of Public Lot, twenty thousand one hundred three acres, more or less

- .

STATE TAX.

1299 Снар. 446

PISCATAQUIS COUNTY WILD LANDS-Continued.

Townships.	Tax.	
T. NO. 4, R. 11, W. E. L. S., part of, being a tract of land in the southeast part of said township, bounded and described as follows: Beginning at the southeast corner of said township; thence west along the south line of said township three miles; thence north 336 rods; thence east one mile; thence south 80 rods; thence east two miles, to the east line of said township; thence south along the east line of said township to the point of beginning. Said tract is reputed to be owned by Rosalie Waterman and contains one thousand six hundred ninety-six acres, more or less	Twenty-two dollars and ninety cents	22 90
T. NO. 4, R. 11, W. E. L. S., part of, being a tract of land in the southeast part of said township, bounded and described as follows: Beginning on the east line of said township 256 rods from the southeast corner thereof and on the north line of land said to be owned by Rosalie Waterman; thence west along said north line two miles; thence north 80 rods; thence west one mile to the east line of land said to be owned by J. Hop- kins Smith. et als; thence north along the east line of said Smith, et als, 447 rods; thence east three miles to the east line of said township; thence south along said east line 527 rods to the point of beginning. Said tract is reputed to be owned by Engel & McNulty, in common and undivided, and contains three thousand two acres, more or less	Forty dollars and fifty-three cents	40 53
T. NO. 4, R. 11, W. E. L. S., part of, being a tract of land in the southeast part of said township, bounded and described as follows: Beginning at a pont on the east line of said township 733 rods from the southeast corner of said township and on the north line of land said to be owned by Engel & McNulty: thence west along said north line three miles; thence north 177 rods; thence east three miles to the east line of said township; thence south along said east line 177 rods, to the point of beginning. Said tract is reputed to be owned by Laura A. McNulty and contains one thousand sixty-two acres, more or less	Fourteen dollars and thirty-four cents	14 34

STATE TAX.

T. NO. 5, R. 11, W. E. L. S., in common and undivided, according to a survey and plan of said township made and returned to the Land Office of the State of Maine by William P. Parrott, et als, in 1840. Said township is reputed to be owned by the Boynton Land Co., et als, and contains, exclusive of Public Lot, twenty-two thousand three hundred eighty-three acres, more or less	• Three hundred two dollars and seventeen cents	302 17	
T. NO. 6, R. 11, W. E. L. S., in common and undivided, according to a survey and plan of said township made and returned to the Land Office of the State of Maine by William P. Parrott, et al. in 1840. Said township is reputed to be owned by the Prentiss estate and contains, exclusive of Public Lot, twenty- two thousand forty acres, more or less	Two hundred sixty-four dollars and forty-eight cents	264 48	
T. NO 7. R. 11, W. E. L. S., in common and undivided, according to a survey and plan of said township made and returned to the Land Office of the State of Maine by William P. Parrott, et al, in 1840. Said township is reputed to be owned by the S. H. Blake estate, et als, and contains, exclusive of Public Lot, twenty-two thousand eight hundred three acres, more or less	Two hundred seventy-three dollars and sixty-four cents	273 64	U FILL
NO. 8, R. 11, W. E. L. S., part of, being a tract of land in the north part of said township, bounded and described as follows: Beginning at the northwest corner of T. No. 8, R. 10, W. E. L. S.; thence south along the west line of said T. No. 8, R. 10, to the north line of land said to be owned by D. Pingree, et als; thence west along said north line to the east line of section number 7 in said township No. 8, R. 11, W. E. L. S.; thence north along the east line of said section 7 and thence in the same direction 252 rods, more or less; thence west 480 rods, more or less, to the west line of said township; thence north along said north line of said township; thence east along said north line to the point of beginning. Said tract is reputed to be owned by Engel & Lumbert, in common and undivided, and contains five thousand seven hundred ninety-nine acres, more or less.	Sixty dollars and eighty-nine cents	60 89	

.

۰

STATE TAX.

Снар. 446 .1301

۰

.

STATE TAX.

PISCATAQUIS COUNTY WILD LANDS-Continued.

Townships.	Tax.
T. NO. 8. R. 11, W. E. L. S., part of, being the south three-quarters of said township, bounded and described as follows: Beginning at the southwest corner of T. No. 8, R. 10, W. E. L. S.; thence north along the west line of said township No. 8, R. 10, W. E. L. S.; thence north along the south line of land said to be owned by Engel & Lumbert: thence west along the said south line to the east line of section 7; thence north along the east line of section 7 to the north line of said township; thence south along said west line of said township; thence south along said west line to the north line of T. No. 7, R. 11, W. E. L. S.; thence east along said north line of T. No. 7, R. 11, W. E. L. S.; thence east along said north line to the point of beginning. Said tract is reputed to be owned by D. Pingree, et als, and contains, exclusive of Public Lot, sixteen thousand three hundred ninety-five acres, more or less.	One hundred ninety-six dollars and seventy-four cents 196 74
T. NO. 9, R. 11, W. E. L. S. part of, being the north half of said township, in common and undivided, according to a survey and plan of said township made and returned to the Land Office of the State of Maine by Noah Barker, in 1848. Said half town- ship is reputed to be owned by the Fish River Lumber Co., and contains, exclusive of Public Lot, eleven thousand one hundred acres, more or less	One hundred thirty-three dollars and twenty cents 133 20
T. NO. 9. R. 11, W. E. L. S., part of, being the south half of said township, in common and undivided, according to a survey and plan of said township made and returned to the Land Office of the State of Maine by Noah Barker, in 1848. Said half town- ship is reputed to be owned by D. Pingree, et als, and contains, exclusive of Public Lot, eleven thousand one hundred acres, more or less	One hundred thirty-three dollars and twenty cents 133 20

- T. NO. 10, R. 11, W. E. L. S., according to a survey and plan of said township made and returned to the Land Office of the State of Maine by Noah Barker, in 1848. Said township is reputed to be owned by the American Realty Co., et al, and contains twenty-two thousand seven hundred sixty acres, more or less

- ". NO. 8, R. 10, N. W. P., (Bowdoin College West), part of, being the east three-eighths part of said township, in common and undivided, according to a survey and plan of said township made by Louis Oakes, et als, a committee appointed by the Supreme Judicial Court for Piscataquis County for the partition of said township. Said east part is reputed to be owned by the Hinckley heirs, et als, and contains eight thousand six

hundred forty acres, more or less_____

Two hundred thirty-eight dollars and ninety-eight cents	- 238 98
One hundred ninety-four dollars and forty cents	↓ 194 40
One hundred three dollars and sixty-eight cents	. 103 68
One hundred twenty-nine dollars and sixty cents	129 60

STATE TAX.

1303 Chap. 446

×

STATE TAX.

PISCATAQUIS COUNTY WILD LANDS-Continued.

Townships.	Tax.	
T. NO. 8, R. 10, N. W. P., (Bowdoin College West), part of, being the west five-eighths part of said township, according to a sur- vey and plan of said township made by Louis Oakes, et als, a committee appointed by the Supreme Judicial Court for Pis- cataquis County for the partition of said township. Said west part is reputed to be owned by the Moosehead Investment Co., and contains, exclusive of Public Lot, thirteen thousand four hundred forty acres, more or less-	Two hundred one dollars and sixty cents	201 60
T. A. R. 12. W. E. L. S., part of, being the north part of said town- ship, being that part set off to Wesleyan Academy, according to a survey and plan of said tract made and returned to the Land Office of the State of Maine by Hiram Rockwood, in 1831. Said tract is reputed to be owned by J. S. & F. T. Bradstreet and contains, exclusive of Public Lot, eleven thousand forty acres, more or less		140.04
T. A. R. 12, W. E. L. S., part of, being the south part of said town- ship, in common and undivided, according to a survey and plan of said south part made and returned to the Land Office of the State of Maine by Joseph Norris, in 1827. Said south part is reputed to be owned by the estate of Harriet S. Griswold, et als, and contains, exclusive of Public Lot, thirteen thousand seven hundred seventy-five acres, more or less	One hundred forty-nine dollars and four cents	149 04 185 96
T. NO. 1, R. 12, W. E. L. S., part of, being the north two-thirds part of said township, in common and undivided, according to a survey and plan of said township made and returned to the Land Office of the State of Maine by Joseph Norris, in 1827. Said two-thirds is reputed to be owned by the Great Northern Paper Co., et als, and contains, exclusive of Public Lot, four- teen thousand seven hundred twenty acres, more or less	One hundred seventy-six dollars and sixty-four cents	176 6 4

*

T. NO. 1, R. 12, W. E. L. S., part of, being the south one-third part of said township, according to a survey and plan of said township made and returned to the Land Office of the State of Maine by Zebulon Bradley, et als, in 1843. Said one-third is reputed to be owned by J. S. & F. T. Bradstreet and contains, exclusive of Public Lot, seven thousand three hundred sixty acres, more or less Ninety-three dollars and eighty-four cents_____ 93 84 T. NO. 2, R. 12, W. E. L. S., part of, being sections 1, 2, that part of section 7 lying west of Black brook, sections 28, 29, 30, 31, 36 and the west half of section 34, known as the "Neally Lots." according to a survey and plan of said township made by Edwin and Thomas Rose. Said sections are reputed to be owned by John Cassidy and contain five thousand one hundred fifty-six acres, more or less_____ 69 61 Sixty-nine dollars and sixty-one cents T. NO. 2, R. 12, W. E. L. S., part of, being sections 4, 5, 6, 10, 11 and 12, in common and undivided, known as the "Pickering Lots," according to a survey and plan of said township made by Edwin and Thomas Rose. Said sections are reputed to be owned by the heirs of H. E. Prentiss, et als, and contain three thousand eight hundred sixteen acres, more or less 51 62 Fifty-one dollars and fifty-two cents_____ T. NO. 2, R. 12, W. E. L. S., part of, being sections 3, that part of section 7 lying east of Black brook, sections 8, 9, 13, 14, 15, 16, 17, 18, 19, 20, 21, 22, 23, 24, 25, 26, 27, 32 and 33, in common and un-divided, known as the "Clark Lots," according to a survey and plan of said township made by Edwin and Thomas Rose. Said sections are reputed to be owned by John Cassidy, et als, and contain thirteen thousand sixty-eight acres, more or less_____ One hundred seventy-six dollars and forty-iwo cents 176 42 T. NO. 3, R. 12, W. E. L. S., part of, being the east half of said township, according to a survey and plan of said township made and returned to the Land Office of the State of Maine by Edwin Rose, in 1834. Said half is reputed to be owned by J. P. & C. P. Webber and contains, exclusive of Public Lot, eleven One hundred twenty-three dollars and ninety-seven cents 123 97 thousand twenty acres, more or less_____

11

PISCATAQUIS COUNTY WILD LANDS-Continued.

Townships.	Tax.	
T. NO. 3, R. 12, W. E. L. S., part of, being the west half of said township, according to a survey and plan of said township made and returned to the Land Office of the State of Maine by Edwin Rose, in 1834. Said half is reputed to be owned by F. H. Appleton, et al, and contains, exclusive of Public Lot, eleven thousand twenty acres, more or less	One hundred fifteen dollars and seventy-one cents	J15 71
T. NO. 4, R. 12, W. E. L. S., part of, being sections 4, 5, 6, 10, 11, 12, 16, 17, 18, 21, 22, 23, 26, 27, 28, 31, 32 and 33, according to a survey and plan of said township made and returned to the Land Office of the State of Maine by Caleb Leavitt, et als, in 1835. Said sections are reputed to be owned by Abbie P. Godfrey, et als, and contain, in common and undivided, exclusive of Public Lot, eleven thousand seventy-two acres, more or less.	One hundred sixteen dollars and twenty-six cents	116 26
T. NO. 4, R. 12, W. E. L. S., part of, being sections 2, 3, 7, 8, 9, 13, 14, 15, 19, 20, 24, 25, 29, 30, 34, 35, 36, 37 and 38, and that part of section I not included in the Public Lot. Said sections are reputed to be owned by the Great Northern Paper Co., and contain ten thousand eight hundred fifty-two acres, more or less	One hundred sixty-two dollars and seventy-eight cents	162 78
T. NO. 5, R. 12, W. E. L. S., in common and undivided, according to a survey and plan of said township made and returned to the Land Office of the State of Maine by William P. Parrott, et al, in 1840. Said township is reputed to be owned by the Hinckley heirs, et als, and contains, exclusive of Public Lot, twenty-three thousand three hundred thirty-seven acres, more or less	Three hundred fifteen dollars and five cents	315 05

- T. NO. 6, R. 12. W. E. L. S., in common and undivided, according to a survey and plan of said township made and returned to the Land Office of the State of Maine by William P. Parrott, et al. in 1840. Said township is reputed to be owned by John Cassidy, et als. and contains, exclusive of Public Lot, twentytwo thousand five hundred fifty-four acres, more or less......
- T. NO. 7, R. 12, W. E. L. S., part of, being the entire township with the exception of two lots of 500 acres and 200 acres respectively. in common and undivided, according to a survey and plan of said township made by Daniel Barker, in 1850. Said township, with the exceptions noted, is reputed to be owned by the Boynton Land Co., et als, and contains, exclusive of Public Lot, twenty-two thousand five hundred four acres, more or less.....
- T. NO. 7, R. 12, W. E. L. S., part of, being a lot in the southwest quarter of said township, according to a survey and plan of said township made by Daniel Barker, in 1850. Said lot, known as Chamberlain Farm, contains five hundred acres, more or less
- T. NO. 7. R. 12. W. E. L. S., part of, being a lot in the northwest quarter of said township, according to a survey and plan of said township made by Daniel Barker, in 1850. Said lot contains two hundred acres, more or less------
- T. NO. S. R. 12, W. E. L. S., (Soper Mountain), in common and undivided, according to a survey and plan of said township made and returned to the Land Office of the State of Maine by William P. Parrott, et al, in 1340. Said township is reputed to be owned by D. Pingree, et als, and contains, exclusive of Public Lot, twenty-two thousand one hundred twenty-four acres, more or less ------
- T. NO. 9. R. 12. W. E. L. S., part of, being the north half of said township. according to a survey and plan of said township made and returned to the Land Office of the State of Maine by R. B. Tarbox, et als, in 1849. Said north half is reputed to be owned by the Fish River Lumber Co., and contains ten thousand six hundred ninety-two acres, more or less______
- Two hundred seventy dollars and sixty-five cents 270 65 Two hundred seventy dollars and five cents 270 05 Six dollars 6 00 Two dollars and forty cents_____ 2 40 Three hundred ninety-eight dollars and twenty-three cents 398 23 One hundred four dollars and twenty-five cents_____ 104 25

1307

STATE TAX.

PISCATAQUIS COUNTY WI		
Townships.	Tax.	
T. NO. 9, R. 12, W. E. L. S., part of, being the south half of said township, in common and undivided, according to a survey and plan of said township made and returned to the Land Office of the State of Maine by R. B. Tarbox, et als, in 1849. Said south half is reputed to be owned by D. Pingree, et als, and contains ten thousand six hundred ninety-two acres, more or less	One hundred twenty-eight dollars and thirty cents	128 30
T. NO. 10, R. 12, W. E. L. S., in common and undivided, according to a survey and plan of said township made and returned to the Land Office of the State of Maine by Noah Barker, in 1847, not including the Heron Lake Dam Lot, so called. Said town- ship is reputed to be owned by the S. F. Hersey estate, et als, and contains, exclusive of Public Lot, twenty-one thousand two hundred seventy-six acres, more or less	Two hundred twenty-three dollars and forty cents	2 23 4 0
T. NO. 10, R. 12, W. E. L. S., part of, being a tract of land situated in the southeast corner of the west one-half of said township and on the Allegash river. Said lot, known as the Heron Lake Dam Lot, contains seven hundred fourteen acres, more or less	Seven dollars and fifty cents	7 50
T. A. R. 13. W. E. L. S., with the exception of the Sawyer Farm, so called, according to a survey and plan of said township made by William P. Oakes, in 1399. Said township is reputed to be owned by the Hollingsworth & Whitney Co., and contains, exclusive of Public Lot, twenty-one thousand seven hundred twenty acres, more or less	Four hundred seven dollars and twenty-five cents	407 25

PISCATAOUIS COUNTY WILD LANDS-Continued.

- T. A 2. RANGES 13 AND 14, W. E. L. S., part of, in common and undivided, being a tract of land lying in the east part of said township, known as the Baker Mountain Tract, and bounded and described as follows: On the north by the south line of township A, R. 13, W. E. L. S.; on the east by the west line of the Public Lots; on the south by the north line of townships 7, R. 10, and 8, R. 10, N. W. P.; on the west by land said to be owned by S. R. Prentiss, et als. Said tract is reputed to be owned by J. P. & C. P. Webber, et als, and contains two thousand six hundred ninety-five acres, more or less......
- T. A 2, RANGES 13 AND 14, W. E. L. S., part of, in common and undivided, bounded and described as follows: On the north by the south line of townships A, R. 13, and A, R. 14, W. E. L. S.; on the east by land said to be owned by J. P. & C. P. Webber, et als: on the south by the north line of township 8, R. 10, N. W. P., and the town of Greenville; on the west by Moosehead Lake, not including in said description two shore lots on Moosehead Lake of 100 acres and 82 acres, respectively. Said tract is reputed to be owned by S. R. Prentiss, et als, and contains fourteen thousand two hundred seventy acres, more or less.
- T. A 2, RANGES 13 AND 14, W. E. L. S., part of, being a shore lot on Moosehead Lake, in the southwest part of said township. Said lot is reputed to be owned by the Burnt Jacket Camp Club and contains one hundred acres, more or less.....

Н

PISCATAQUIS COUNTY WILD LANDS-Continued.

Townships.	Tax.	
T. A 2, RANGES 13 AND 14, W. E. L. S., part of, being a shore lot on Moosehead Lake at the end of the point north of Beaver Cove. Said lot is reputed to be owned by Charles B. Dunn and contains eighty-two acres, more or less	One dollar and twenty-three cents	1 23
T. NO. 1, R. 13, W. E. L. S., part of, being sections 1, 2, 3, 7, 8, 9, 13, 14, 19, 20, 21, 22, 23, 24, 25, 26, 37, 29, 30, 31, 32, 33, 34, 35 and 36, in common and undivided, according to a survey and plan of said township made and returned to the Land Office of the State of Maine by Isaac S. Small in 1842. Said sections are reputed to be owned by the H. W. & Eliza A. Bradbury estate and contain fourteen thousand nine hundred acres, more or less	Two hundred forty-five dollars and elghty-five cents	245 85
T. NO. 1, R. 13, W. E. L. S., part of, being sections 4, 5, 10, 11, 16 and 17, in said township, according to a survey and plan of said township made and returned to the Land Office of the State of Maine by Isaac S. Small, in 1842. Said sections are reputed to be owned by C. F. Woodard and contain three thousand eight hundred twenty-eight acres, more or less	Fifty-one dollars and sixty-eight cents	51 68
T. NO. 1, R. 13, W. E. L. S., part of, being sections 6, 12 and 18, in common and undivided, according to a survey and plan of said township made and returned to the Land Office of the State of Maine by Isaac S. Small, in 1842. Said sections are reputed to be owned by the Bradley Land & Lumber Co., et al, and con- tain one thousand eight hundred fifty-two acres, more or less	Thirty dollars and fifty-six cents	30 56

- T. NO. 2, R. 13, W. E. L. S., part of, being that part of said township that lies westerly and southerly of Ragged Lake and Ragged stream, according to a survey and plan of said township made and returned to the Land Office of the State of Maine by Joseph L. Kelsey, in 1831. Said described land is reputed to be owned by the Great Northern Paper Co., and contains thirteen thousand eight hundred forty acres, more or less------
- T. NO. 2, R. 13, W. E. L. S., part of, being that part of said township that lies easterly and northerly of Ragged Lake and stream, according to a survey and plan of said township made and returned to the Land Office of the State of Maine by Joseph L. Kelsey, in 1831. Said described land is reputed to be owned by T. U. Coe and contains five thousand one hundred eighty-one acres, more or less

- One hundred eighty-six dollars and eighty-four cents..... 186 84 69 94 Sixty-nine dollars and ninety-four cents 142 One dollar and forty-two cents 281 01 Two hundred eighty-one dollars and one cent_____ 291 56 Two hundred ninety-one dollars and fifty-six cents_____

Ш

PISCATAQUIS COUNTY WILD LANDS-Continued.

Townships.	Tax.	
T. NO. 5, R. 13, W. E. L. S., (Chesuncook), part of, being the tract of land conveyed by the State of Maine to the Maine Female Seminary, in common and undivided, according to a survey and plan of said township made and returned to the Land Office of the State of Maine by Mark Barker. Said tract is reputed to be owned by D. Pingree, et al, and contains three thousand nine hundred ninety-three acres, more or less	Fifty-three dollars and ninety-one cents	53 91
T. NO. 5, R. 13, W. E. L. S., (Chesuncook), part of, being the entire township, in common and undivided, not including the Maine Female Seminary Grant and the settlers' lots at the head of Chesuncook Lake, according to a survey and plan of said town- ship made and returned to the Land Office of the State of Maine by D. Barker, in 1859. Said township, with the exceptions noted, is reputed to be owned by John Cassidy, et als, and contains fourteen thousand four hundred nineteen acres, more or less	One hundred seventy-three dollars and three cents	173 03
T. NO. 5, R. 13, W. E. L. S., (Chesuncook), part of, being lot A of the settlers' lots, so called, according to a survey and plan of said township made and returned to the Land Office of the State of Maine by D. Barker, in 1859. Said lot contains one hundred fifty-four acres, more or less		-
T. NO. 5, R. 13, W. E. L. S., (Chesuncook), part of, being lot B of the settlers' lots, so called, according to a survey and plan of said township made and returned to the Land Office of the State of Maine by D. Barker, in 1859. Said lot contains one hundred fifty-one acres, more or less	Two dollars and thirty-one cents	2 31 2 26
T. NO. 5, R. 13, W. E. L. S., (Chesuncook), part of, being lot C of the settlers' lots, so called, according to a survey and plan of said township made and returned to the Land Office of the State of Maine by D. Barker, in 1359. Said lot contains one hundred ninety-two acres, more or less	Two dollars and eighty-eight cents	2 26
		× 60

STATE TAX.

	T. NO. 5, R. 13, W. E. L. S., (Chesuncook), part of, being lot D of the settlers' lots, so called, according to a survey and plan of said township made and returned to the Land Office of the State of Maine by D. Barker, in 1859. Said lot contains one hundred seventy-four acres, more or less	•	
83	T. NO. 5, R. 13, W. E. L. S., (Chesuncook), part of, being lot F of the settlers' lots, so called, according to a survey and plan of said township made and returned to the Land Office of the State of Maine by D. Barker, in 1859. Said lot contains one hundred forty-seven acres, more or less	Two dollars and sixty-one cents	2 61 2 21
1	T. NO. 5, R. 13, W. E. L. S., (Chesuncook), part of, being lot G of the settlers' lots, so called, according to a survey and plan of said township made and returned to the Land Office of the State of Maine by D. Barker, in 1859. Said lot contains one hundred fifty-one acres, more or less	Two dollars and twenty-seven cents	2 27
	T. NO. 5, R. 13, W. E. L. S., (Chesuncook), part of, being lot H of the settlers' lots, so called, according to a survey and plan of said township made and returned to the Land Office of the State of Maine by D. Barker, in 1859. Said lot contains one hundred sixty-four acres, more or less	Two dollars and forty-six cents	2 46
<u>c</u>	T. NO. 5, R. 13, W. E. L. S., part of, being lot E of the settlers' lots, so called, according to a survey and plan of said lot made and returned to the Land Office of the State of Maine by D. Barker, in 1859. Said lot contains one hundred acres, more or less	One dollar and fifty cents	1 50
	T. NO. 5, R. 13, W. E. L. S., part of, being lot I of the settlers' lots, so called, according to a survey and plan of said lot made by D. Barker, in 1859. Said lot contains one hundred fifty-five acres, more or less	Two dollars and thirty-three cents	2 33
	T. NO. 6, R. 13, W. E. L. S., in common and undivided, according to a survey and plan of said township made and returned to the Land Office of the State of Maine by William P. Parrott, et al, in 1840. Said township is reputed to be owned by John Cassidy, and contains, exclusive of Public Lot, twenty-one thousand nine hundred eighty-three acres, more or less	Two hundred ninety-six dollars and seventy-eight cents	2 96 73

1313 Снар. 446

PISCATAQUIS COUNTY WILD LANDS-Continued.


Townships.	Tax.	
NO. 7, R. 13, W. E. L. S., in common and undivided, according to a survey and plan of said township made and returned to the Land Office of the State of Maine by William P. Parrott, et al, in 1840. Said township is reputed to be owned by D. Pingree, et als, and contains, exclusive of Public Lot, twenty- three thousand two hundred seventy-two acres, more or less	Two hundred ninety-six dollars and seventy-three cents	296 73
. NO. 3, R. 13, W. E. L. S., (Eagle Lake), in common and un- divided, according to a survey and plan of said township made and returned to the Land Office of the State of Maine by Wil- liam P. Parrott, et al, in 1840. Said township is reputed to be owned by D. Pingree, et als, and contains, exclusive of Public Lot, twenty-two thousand eight hundred thirty-five acres, more or less	Two hundred ninety-one dollars and fifteen cents	291 15
. NO. 9, R. 13, W. E. L. S., in common and undivided, according to a survey and plan of said township made and returned to the Land Office of the State of Maine by Noah Barker, in 1847. Said township is reputed to be owned by D. Pingree, et als, and contains, exclusive of Public Lot, twenty-two thousand three hundred eighty-three acres, more or less	Two hundred sixty-eight dollars and sixty cents	263 60
. NO. 10, R. 13, W. E. L. S., part of, being the south half and the northeast quarter, in common and undivided, according to a survey and plan of said township made and returned to the Land Office of the State of Maine by Noah Barker, in 1347. Said described land is reputed to be owned by the American Realty Co., et als, and contains, exclusive of Public Lot, sixteen thou- sand six hundred eighty-nine acres, more or less	One hundred seventy-five dollars and twenty-four cents	175 24
NO. 10, R. 13, W. E. L. S., part of, being the northwest quarter of said township, in common and undivided, according to a survey and plan of said township made by Noah Barker, in 1847. Said described land is reputed to be owned by the estate of George and heirs of I. Stetson, et al, and contains, exclusive of Public Lot, five thousand five hundred sixty-three acres, more or less	• Fifty-eight dollars and forty-one cents	58 ±1

STATE TA

TAX.

- T. A, R. 14, W. E. L. S., (Lily Bay), with the exception of lot 1, according to a survey and plan of said township made by Robert Scammon, in 1837. Said township is reputed to be owned by the Hollingsworth & Whitney Co., and contains, exclusive of Public Lot, eighteen thousand four acres, more or less______
- T. A. R. 14, W. E. L. S., part of, being lot 1, in the northeast corner of said township, according to a survey and plan of said township made by Robert Scammon, in 1837. Said lot is reputed to be owned by C. L. Sawyer and contains one hundred sixty acres, more or less
- T. NO. 1, R. 14, W. E. L. S., (Spencer Bay), part of, being the north part of said township, in common and undivided, bounded and described as follows: Beginning on the east shore of Spencer Bay in Moosehead Lake at the north line of A, R. 14, W. E. L. S.; thence east along the north line of A, R. 14, W. E. L. S.; thence east along the north line of alad said to be owned by the Bradbury estate; thence west along the south line of said Bradbury to the shore of Spencer Bay to the point of beginning. Said described land is reputed to be owned by William Stanford Stevens, et als, and contains eleven thousand three hundred live acres, more or less

T. NO. 1, R. 14, W. E. L. S., (Blake Town), part of, being the south part of said township, in common and undivided, bounded and described as follows: Beginning on Moosehead Lake at the south line of Day's Academy Grant; thence easterly along the south line of Day's Academy Grant; thence north along said east line of said Day's Academy Grant; thence north along said east line two miles, 296 rods, to the south line of Middlesex Canal, W. E. L. S.; thence east along said south line seven miles, 64 rods, to the south line of X, R. 14, W. E. L. S.; thence east along said south line of T. No. 1, R. 13, W. E. L. S.; thence week line of T. No. 1, R. 13, W. E. L. S.; thence south along said west line to the north line of land said to be owned by William S. Stevens, et als; thence westerly along said north line to the shore of Spencer Bay; thence along the shore of Spencer Bay; thence along the shore of Spencer Bay; thence along the Bradbury estate, et als, and contains, exclusive of Public Lot, eleven thousand three hundred five acres, more or less.......



1315 Снар. 446

.

PISCATAQUIS COUNTY WILD LANDS-Continued.

•

•

-

.

Townships.	Tax.	
X, R. 14, W. E. L. S., according to a survey and plan of said town- ship made and returned to the Land Office of the State of Maine by Joseph L. Kelsey, in 1831. Said tract is reputed to be owned by John Cassidy and contains, exclusive of Public Lot, five thousand seven hundred fifty-four acres, more or less	Eighty-six dollars and thirty-one cents	86 31
T. NO. 3, RANGES 14 AND 15, W. E. L. S., part of, being the east part of said township, in common and undivided, according to a survey and plan of said township made and returned to the Land Office of the State of Maine by Josiah Spaulding, et als, in 1845. Said east part is reputed to be owned by Abbie P. God- frey, et als, and contains, exclusive of Public Lot, seventeen thousand nine hundred twenty-eight acres, more or less	Two hundred forty-two dollars and three cents	24 2 U3
T. NO. 3. RANGES 14 AND 15, W. E. L. S., part of, being a tract of land lying in the northeast part of the west part of said town- ship, in common and undivided, bounded and described as fol- lows: On the north by the south line of township 4, R. 14, W. E. L. S.; on the east, south and west by land said to be owned by F. H. and M. S. Appleton. Said tract is reputed to be owned by John Ross, et als, and contains one thousand eight hundred fifty-six acres, more or less.	Twenty-seven dollars and eighty-four cents	27 84
T. NO. 3, RANGES 14 AND 15, W. E. L. S., part of, being a tract of land lying in the southeast part of the west part of said town- ship, in common and undivided, bounded and described as fol- lows: On the north by the Public Lot; on the east by the west line of the east part of said township; on the south and west by land said to be owned by F. H. and M. S. Appleton. Said tract is reputed to be owned by John Ross, et als, and contains two thousand seven hundred twenty-five acres, more or less	Forty dollars and eighty-eight cents	40 88

- T. NO. 3, RANGES 14 AND 15, W. E. L. S., part of, being a tract of land lying in the northwest part of the west part of said township, in common and undivided, bounded and described as follows: On the north, east and south by land said to be owned by F. H. and M. S. Appleton; on the west by the east line of township known as Seboomook. Said tract is reputed to be owned by John Ross, et als, and contains one thousand three hundred ninety-two acres, more or less______
- T. NO. 3, RANGES 14 AND 15, W. E. L. S., part of, being the entire west part of the township, in common and undivided, with the exception of three tracts described as follows: A tract lying in the northeast part of the said west part and containing 1,854 acres; a tract lying in the southeast part of said west part and containing 2,725 acres; and a tract lying in the northwest part of said west part and containing 1,392 acres. Said west part of said township, with the exceptions noted, is reputed to be owned by John Ross, et als, and contains, exclusive of Public Lot, seventeen thousand two hundred sixteen acres, more or less....
- T. NO. 4, R. 14, W. E. L. S., part of, being the southeast quarter of said township, in common and undivided, according to a survey and plan of said township made and returned to the Land Office of the State of Maine by Zebulon Bradley, et al, in 1833. Said southeast quarter is reputed to be owned by John Cassidy, et als, and contains, exclusive of Public Lot, six thousand two hundred fourteen acres, more or less______

Twenty dollars and eighty-eight cents	20 88	
Two hundred fifty-eight dollars and twenty-four cents	258 24	
Eighty-three dollars and eighty-nine cents	83 89	
Two hundred fifty-one dollars and sixty-six cents	251 66	

STATE TAX.

STATE

TAX.

FISCATAQUIS COUNTY WILD LANDS-Continued.

Townships.	Tax.	
T. NO. 5. R. 14, W. E. L. S., in common and undivided, according to a survey and plan of said township made by Josiah Spauld- ing, et als, in 1845. Said township is reputed to be owned by P. A. Strickland and contains, exclusive of Public Lot, twenty- one thousand seven hundred seventy-three acres, more or less	Two hundred ninety-three dollars and ninety-four cents	293 94
T. NO. 6. R. 14, W. E. L. S., part of, being the north half of said township, in common and undivided, according to a survey and plan of said township made and returned to the Land Office of the State of Maine by R. B. Tarbox, et als, in 1849. Said north half is reputed to be owned by John Cassidy, and contains, exclusive of Public Lot, eleven thousand three hundred eighty- nine acres, more or less	One hundred forty-five dollars and twenty-one cents	145 21
F. NO. 6, R. 14, W. E. L. S., part of, being the south half of said township, in common and undivided, according to a survey and plan of said township made and returned to the Land Office of the State of Maine by R. B. Tarbox, et als, in 1849. Said south half is reputed to be owned by Chas. P. Stetson, et als, and con- tains, exclusive of Public Lot, eleven thousand three hundred eighty-nine acres, more or less.	One hundred forty-five dollars and twenty-one cents	145 21
I. NO. 7, R. 14, W. E. L. S., part of, being the west half and the northeast quarter of said township, in common and undivided, according to a survey and plan of said township made and returned to the Land Office of the State of Maine by William P. Parrott, in 1841. Said three-quarters is reputed to be owned by D. Pingree, et als, and contains, exclusive of Public Lot, seventeen thousand nine hundred eighty-four acres, more or less	Two hundred forty-two dollars and seventy-eight cents	242 78

T. NO. 7. R. 14, W. E. L. S., part of, being the southeast quarter of said township, in common and undivided, according to a survey and plan of said township made and returned to the Land Office of the State of Maine by William P. Parrott, in 1841. Said quarter is reputed to he owned by D. Pingree, et als, and contains, exclusive of Public Lot, five thousand nine hun- dred ninety-five acres, more or less	Seventy-six dollars and forty-four cents	76 41
T. NO. 8, R. 14, W. E. L. S., in common and undivided, according to a survey and plan of said township made and returned to the Land Office of the State of Maine by William P. Parrott, in 1841. Said township is reputed to be owned by D. Pingree, et als, and contains, exclusive of Public Lot, twenty-two thou- sand eight hundred twenty acres, more or less	Two hundred seventy-three dollars and eighty-four cents	273 84
T. NO. 9, R. 14, W. E. L. S., in common and undivided, according to a survey and plan of said township made and returned to the Land Office of the State of Maine by Isaac S. Small, et als, in 1848. Said township is reputed to be owned by the Bradley Land Co., et als, and contains, exclusive of Public Lot, twenty- two thousand five hundred fifty-eight acres, more or less	Two hundred seventy dollars and seventy cents	270 70
T. NO. 10, R. 14, W. E. L. S., in common and undivided, according to a survey and plan of said township made and returned to the Land Office of the State of Maine by Isaac S. Small, et als, in 1848. Said township is reputed to be owned by the estate of George and heirs of I. Stetson, et als, and contains, exclusive of Public Lot, twenty-three thousand one hundred twenty-three acres. more or less	Two hundred forty-two dollars and seventy-nine cents	242 79
SUGAR ISLAND, situated in Moosehead Lake, according to a survey and plan of said island made and returned to the Land Office of the State of Maine by Joseph Norris, in 1827, Said island contains five thousand four hundred thirty-two acres, more or less	One hundred ninety-five dollars and fifty-five cents	195 55
DEER ISLAND, situated in Moosehead Lake. according to a survey and plan of said island made and returned to the Land Office of the State of Maine by Joseph Norris, in 1827. Said island contains two thousand two hundred forty-two acres, more or less	Eighty dollars and seventy-one cents	80 71

.*

-

Снар. 446 1319

Townships. Tax. MIDDLESEX CANAL, so called, being one of the two townships of land conveyed by deed of the Land Agent of the Commonwealth of Massachusetts to the proprietors of the Middlesex Canal and lying east of Moosehead Lake, according to the surrey and plan of said township made by Andrew Strong and Eben Greenleaf, in September, 1816, said deed being recorded in the Land Office of the State of Maine, volume 5, page 99. Said township is reputed to be owned by the estate of George and heirs of I. Statson, and contains, exclusive of Public Lot, twenty-two thousand eighty acres, more or less Three hundred sixty-four dollars and thirty-two cents 364 32 DAY'S ACADEMY, so called, part of, being the tract of land conveyed by the deed of the Land Agent of the Commonwealth of Massachusetts to Day's Academy, December 14, 1816, and re-corded in the Land Office of the State of Maine, volume 4, page 139, excepting a lot of 50 acres near the south line of said township said to be owned by the Hajoalmean Club: also a lot of 89 acres situated on Moosehead Lake in the northwest part of said township: also a lot of land of 380 acres situated on Kineo Bay and Moosehead Lake in the western part of said township, said to be owned by the Kineo Co. Said tract, with the exceptions noted, is reputed to be owned by the Hollingsworth & Whitney Co., and contains, exclusive of Public Lot, fourteen thousand seven hundred fifty-two acres, more or less------Three hundred nine dollars and seventy-nine cents-----309 79 DAY'S ACADEMY, so called, part of, being a lot in the south part of said township, bounded and described as follows: On the north and east by land of the Hollingsworth & Whitney Co.; on the south by the south line of said Day's Academy Grant; on the west by land of Hollingsworth & Whitney Co. Said lot is reputed to be owned by the Hajoalmean Club and contains fifty acres, more or less 1 05 One dollar and five cents DAY'S ACADEMY, so called, part of, being a lot in the northwest part of said township, on the shore of Moosehead Lake. Said lot is reputed to be owned by Frank Smith and Levi Folsom and contains eighty-nine acres, more or less One dollar and eighty-seven cents 1 87

PISCATAQUIS COUNTY WILD LANDS-Continued.

1320 Снар.

446

- DAY'S ACADEMY, so called, part of, being a lot in the west part of said township on the shore of Moosehead Lake, bounded and described as follows: Beginning on the east shore of Kineo Bay; thence north 44 degrees east 385 rods; thence north 46 degrees west 201 rods to the shore of Moosehead Lake; thence south along said shore of Moosehead Lake to the point of beginning, according to a survey and plan of said lot made by William P. Oakes, in 1893. Said described lot is reputed to be owned by the Kineo Co. and contains 380 acres. more or less.-
- T. NO. 4, R. 15, W. E. L. S., in common and undivided, according to a survey and plan of said township made and returned to the Land Office of the State of Maine by Zebulon Bradley, et al, in 1833. Said township is reputed to be owned by John Cassidy, et als, and contains, exclusive of Public Lot, twenty thousand four hundred sixty-five acres, more or less______
- T. NO. 5, R. 15, W. E. L. S., part of, being the south half and the northeast quarter of said township, in common and undivided, according to a survey and plan of said township made and returned to the Land Office of the State of Maine by Zebulon Bradley, in 1843. Said south half and northeast quarter is reputed to be owned by the Harriet S. Griswold estate, et als, and contains, exclusive of Public Lot, sixteen thousand three hundred eighty-nine acres, more or less______
- T. NO. 5, R. 15, W. E. L. S., part of, being the northwest quarter of said township, in common and undivided, according to a survey and plan of said township made and returned to the Land Office of the State of Maine by Zebulon Bradley, in 1843. Said northwest quarter is reputed to be owned by D. Pingree, et als, and contains, exclusive of Public Lot, five thousand four hundred sixty-three acres, more or less......
- T. NO. 6, R. 15, W. E. L. S., in common and undivided, according to a survey and plan of said township made and returned to the Land Office of the State of Maine by William P. Parrott, in 1841. Said township is reputed to be owned by D. Pingree, et als, and contains, exclusive of Public Lot, twenty-two thousand six hundred fifty acres, more or less.

STATE TAX

1321 Снар. 44(

STATE

TAX.

PISCATAQUIS COUNTY WILD LANDS-Concluded.

Townships.	Tax.	
T. NO. 7, R. 15, W. E. L. S., part of, being the east part of said township, in common and undivided, according to a survey and plan of said township made and returned to the Land Office of the State of Maine by William Dwelley, Jr., in 1851. Said east part is reputed to be owned by James H. Smith, et als, and contains, exclusive of Public Lot, eleven thousand seven hundred eighty-eight acres, more or less	One hundred fifty-nine dollars and fourteen cents	1 59 14
T. NO. 7, R. 15, W. E. L. S., part of, being the west part of said township, in common and undivided, according to a survey and plan of said township made and returned to the Land Office of the State of Maine by William Dwelley, Jr., in 1851. Said west part is reputed to be owned by the estate of George and heirs of I. Stetson, et als, and contains, exclusive of Public Lot, eleven thousand three hundred sixty-eight acres, more or less	One hundred thirty-six dollars and forty-two cents	136 42
C. NO. 8, R. 15, W. E. L. S., in common and undivided, according to a survey and plan of said township made and returned to the Land Office of the State of Maine by William P. Parrott, in 1851. Said township is reputed to be owned by the estate of George and heirs of I. Stetson, et als, and contains, exclusive of Public Lot, twenty-two thousand seven hundred twenty-two acres, more or less	Two hundred fifty-five dollars and sixty-two cents	2 55 62
F. NO. 9, R. 15, W. E. L. S., in common and undivided, according to a survey and plan of said township made and returned to the Land Office of the State of Maine by Isaac S. Small, et al. in 1848. Said township is reputed to be owned by the estate of George and heirs of I. Stetson, et als, and contains, exclusive of Public Lot, twenty-two thousand nine hundred fifty acres, more or less	Two hundred fifty-eight dollars and eighteen cents	258 18

T. NO. 10, R. 15, W. E. L. S., in common and undivided, according to a survey and plan of said township made and returned to the Land Office of the State of Maine by Isaac S. Small, in 1848. Said township is reputed to be owned by D. Pingree, et als, and contains, exclusive of Public Lot, twenty-two thousand two hundred ninety acres, more or less	Two hundred thirty-four dollars and four cents	234 04
MOOSE ISLAND, situated in Moosehead Lake, according to a sur- vey and plan of said island made and returned to the Land Office of the State of Maine by Joseph Norris, in 1827. Said island contains three hundred acres, more or less	Nine dollars	9 00
KINEO, so called, being the peninsula extending into Moosehead Lake from the east side of said lake and lying immediately westerly and contiguous to Day's Academy Grant, according to a survey and plan of said Kineo made and returned to the Land Office of the State of Maine by Joseph Norris, in 1827. Said Kineo contains one thousand one hundred tifty acres, more or less	Four hundred fifty dollars	4 50 00
FARM ISLAND, situated in Moosehead Lake, according to a sur- vey and plan of said island made and returned to the Land Office of the State of Maine by Joseph Norris, in 1827. Said island contains five hundred acres, more or less	Fifteen dlolars	15 00
KINGSBURY PLANTATION, (formerly township No. 3, R. 2, B. K. P., E. K. R.), containing twenty-four thousand acres, more or less	Two hundred eighty-eight dollars	288 00
Total	Twenty-five thousand nine hundred sixty dollars and ninety cents	\$25,960 90

.

STATE TAX.

PISCATAQUIS COUNTY PUBLIC LANDS.

Townships.
No. 3, R. 5, B. P. E. K. R
No. 2, R. 6, B. P. E. K. R
No. 1, R. 9, W. E. L. S
No. 2, R. 9, W. E. L. S
No. 3, R. 9, W. E. L. S
No. 4, R. 9, W. E. L. S
No. 5, R. 9, W. E. L. S
No. 6, R. 9, W. E. L. S
No. 7, R. 9, W. E. L. S
No. 8, R. 9, W. E. L. S
No. 9, R. 9, W. E. L. S
No. 10, R. 9, W. E. L. S.
A, R. 10, W. E. L. S
B, R. 10, W. E. L. S
No. 1, R. 10, W. E. L. S
No. 2, R. 10, W. E. L. S.
No. 3, R. 10, W. E. L. S.
No. 4, R. 10, W. E. L. S
No. 5, R. 10, W. E. L. S.
No. 6, R. 10, W. E. L. S.

Tax.		
Five dollars and seventy-six cents	\$5	76
Fifteen dollars and eighty-four cents	15	84
Six dollars and forty-eight cents	6	48
Eight dollars and twenty-five cents	8	25
Six dollars	6	00.
Six dollars and seventy-five cents	6	75
Four dollars and fifty cents	4	50
Six dollars	6	00
Twelve dollars	12	00
Ten dollars and fifty cents	10	50
Nine dollars and seventy-five cents	9	75
Nine dollars	9	00
Six dollars and forty-eight cents	6	48
Five dollars and ten cents	5	10
Eight dollars and sixty-four cents	8	64
Nine dollars and thirty-six cents	9	36
Nine dollars and thirty-six cents	9	3 6
Nine dollars and seventy-five cents	9	75
Ten dollars and fifty cents	10	50
Ten dollars and fifty cents	10	50

No. 7, R. 10, W. E. L. S.	Six dollars and seventy-five cents	6 75
No. 8, R. 10, W. E. L. S.	Ten dollars and fifty cents	10 50
No. 9, R. 10, W. E. L. S.	Nine dollars	9 0 0
No. 10, R. 10, W. E. L. S	Ten dollars and fifty cents	10 50
A, R. 11, W. E. L. S	Ten dollars and fifty cents	10 50
B, R. 11, W. E. L. S	Thirteen dollars and fifty cents	13 50
No. 1, R. 11, W. E. L. S	Nine dollars and seventy-five cents	9 75
No. 2, R. 11, W. E. L. S	Twelve dollars and ninety-six cents	12 9 6
No. 3, R. 11, W. E. L. S	Nine dollars and seventy-five cents	975
No. 4, R. 11, W. E. L. S	Twelve dollars	12 00
No. 5, R. 11, W. E. L. S	Twelve dollars	12 00
No. 6, R. 11, W. E. L. S	Ten dollars and fifty cents	10 50
No. 7, R. 11, W. E. L. S	Ten dollars and fifty cents	10 50
No. 8, R. 11, W. E. L. S	Ten dollars and fifty cents	10 50
No. 9, R. 11, W. E. L. S.	Ten dollars and fifty cents	10 50
No. 10, R. 11, W. E. L. S	Nine dollars	9 00
A, R. 12, W. E. L. S	Eleven dollars and fifty-two cents	11 52
No. 1, R. 12, W. E. L. S	Ten dollars and eight cents	10 08
No. 2, R. 12, W. E. L. S.	Eleven dollars and fifty-two cents	11 52
No. 3, R. 12, W. E. L. S	Eight dollars and sixty-four cents	8 64
No. 4, R. 12, W. E. L. S	Eleven dollars and twenty-five cents	11 25
No. 5, R. 12, W. E. L. S	Twelve dollars	12 00
No. 6. R. 12, W. E. L. S	Ten dollars and fifty cents	10 50

•

.

STATE TAX.

1325 Снар. 446

Townships.	Tax.	
No. 7, R. 12, W. E. L. S	Ten dollars and fifty cents	10 50
No. 8, R. 12, W. E. L. S.	Sixteen dollars and fifty cents	16 50
No. 9, R. 12, W. E. L. S.	Nine dollars	9 00
No. 10, R. 12, W. E. L. S	Nine dollars	9 00
A, R. 13, W. E. L. S.	Eighteen dollars	18 00
A 2, R. 13 and 14, W. E. L. S	Eight dollars and seventy-five cents	8 75
No. 1, R. 13, W. E. L. S	Thirteen dollars and fifty cents	13 50
No. 2, R. 13, W. E. L. S	Twelve dollars	12 00
No. 3, R. 13, W. E. L. S	Eleven dollars and twenty-five cents	11 25
No. 4, R. 13, W. E. L. S	Twelve dollars	12 00
No. 5, R. 13, W. E. L. S	Ten dollars and fifty cents	10 50
No. 6, R. 13, W. E. L. S	Twelve dollars	12 00
No. 7, R. 13, W. E. L. S	Eleven dollars and twenty-five cents	11 25
No. 8, R. 13, W. E. L. S	Eleven dollars and twenty-five cents	11 25
No. 9, R. 13, W. E. L. S	Ten dollars and fifty cents	10 50
No. 10, R. 13, W. E. L. S	Nine dollars	9 00
A, R. 14, W. E. L. S	Twenty-two dollars and fifty cents	22 50
No. 1, R. 14, W. E. L. S	Ten dollars and eighty cents	10 80
Middlesex Canal, W. E. L. S.	Fourteen dollars and forty cents	14 +0
No. 3, R. 14 and 15, W. E. L. S., east half	Ten dollars and thirty-one cents	10 31

PISCATAQUIS COUNTY PUBLIC LANDS-Continued

STATE TAX.

No. 3, R. 14 and 15, W. E. L. S., west half	Twelve dollars and ninety-six cents	12 96
No. 4, R. 14, W. E. L. S	Twelve dollars	12 00
No. 5, R. 14, W. E. L. S	Twelve dollars	12 00
No. 6, R. 14, W. E. L. S	Twelve dollars	12 00
No. 7, R. 14, W. E. L. S	Twelve dollars	12 00
No. 8, R. 14, W. E. L. S	Ten dollars and fifty cents	10 50
No. 9, R. 14, W. E. L. S	Ten dollars and fifty cents	10 50
No. 10, R. 14, W. E. L. S	Nine dollars	9 00
X, R. 14, W. E. L. S	Three dollars and thirty-eight cents	3 38
Day's Academy, R. 15, W. E. L. S	Nine dollars and thirty-six cents	9 36
No. 4, R. 15, W. E. L. S	Twelve dollars	12 00
No. 5, R. 15, W. E. L. S	Nine dollars	9 00
No. 6, R. 15, W. E. L. S	Eleven dollars and twenty-five cents	11 25
No. 7, R. 15, W. E. L. S	Ten dollars and fifty cents	10 50
No. 8, R. 15, W. E. L. S	Nine dollars and seventy-five cents	9 7 5
No. 9, R. 15, W. E. L. S	Nine dollars and seventy-five cents	9 75
No. 10, R. 15, W. E. L. S	Nine dollars	9 00
No. 4, R. 9, N. W. P	Eleven dollars and seventy-six cents	11 76
No. 5, R. 9, N. W. P	Seven dollars and sixty-eight cents	7 68
No. 6, R. 9, N. W. P	Eleven dollars and fifty-two cents	11 52

.

PISCATAQUIS COUNTY PUBLIC LANDS-Concluded.

Townships.	Tax.	
No. 7, R. 9, N. W. P	Twelve dollars	12 00
No. 7, R. 10, Bowdoin College East, N. W. P.	Eleven dollars and fifty-two cents	11 52
No. 8, R. 10, Bowdoin College West, N. W. P	Twelve dollars and ninety-six cents	12 96
Total	Eight hundred ninety-nine dollars and sixty-four cents	\$899 64

•

Towns.	Tax.	
Arrowsic	One hundred ninety-four dollars and sixty-three cents	\$194 63
Bath	Twenty-two thousand fifty-one dollars and three cents	22,051 03
Bowdoin	Nine hundred twenty-two dollars and thirteen cents	922 13
Bowdoinham Georgetown	One thousand six hundred forty-eight dollars and two cents	1.648 0: 801 58
Perkins	One hundred twenty-four dollars and forty-eight cents	124 48
Phippsburg Richmond Topsham	One thousand two hundred sixty dollars and eighty-three cents Two thousand nine hundred ninety-five dollars and eighty-one cents Three thousand six hundred one dollars and thirty cents	1,260 83 2,995 81 3,601 30
West Bath	Four hundred ninety-one dollars and fifty-nine cents	491 59
Woolwich	One thousand twenty-eight dollars and thirty cents	1,028 8
Total	Thirty-five thousand one hundred nineteen dollars and seventy cents	\$35,119 70

SAGADAHOC COUNTY.

Towns.	Tax.	
Anson	Two thousand two hundred forty-three dollars and sixty- seven cents Nine hundred twenty-seven dollars and forty cents	\$2,243 67 927 40
Bingham	Eight hundred fifty-nine dollars and ninety-eight cents	859 98
Cambridge	Three hundred eighty-six dollars and ninety-two cents	386 92
Canaan	Nine hundred four dollars and sixty-five cents	904 65
Concord	Two hundred forty-seven dolla: and seventy-one cents	247 71
Cornville	Nine hundred sixty dollars and ninety-nine cents	960 99
Detroit	Four hundred seventy-two dollars and sixty-five cents	472 65
Embden	Seven hundred ninety-seven dollars and eighty-five cents	797 85
Fai.field	Four thousand nine hundred ninety dollars and two cents Six hundred ninety-nine dollars and ninety-six cents	4,990 03 699 96
Hartland Madison	One thousand four hundred forty-six dollars and seven- ty-six cents Five thousand four hundred ninety-five dollars and eighteen cents	1,446 76 5,495 18 509 76
Mercer	Five hundred nine dollars and seventy-six cents	309 78 381 77
Moscow	Three hundred eighty-one dollars and seventy-seven cents	
New Portland	Eight hundred seventeen dollars and fifty-six cents	817 56
Norridgewock	One thousand seven hundred fifty-six dollars and nine teen cents	1,756 19


SOMERSET COUNTY.

Palmyra	One thousand forty-one dollars and ninety-five cents	1,041 95
Pittsfield	Four thousand five hundred forty-nine dollars and fifty-	4,549 56
Ripley	six cents Four hundred twenty-nine dollars and sixty-two cents.	4,549 56 429 62
St. Albans	One thousand two hundred twenty-two dollars and	1,222 80
Skowhegan	eighty cents Eleven thousand one hundred ninety-eight dollars and	,
Smithfield	thirty-three cents Four hundred sixty dollars and eighty-two cents	11,198 33 460 82
Solon	One thousand one hundred forty-five dollars and seventy-	1,145 78
Starks	eight cents Seven hundred two dollars and three cents	702 03
Brighton Pl.	Two hundred fifteen dollars and eighty-one cents	215 81
Carratunk Pl.	Two hundred ninety-two dollars and sixty-eight cents	292 68
Total	Forty-five thousand one hundred fifty-eight dollars and forty cents	\$45,158 40

SOMERSET COUNTY WILD LANDS.

Townships.	Tax.	
LEXINGTON PLANTATION, (formerly T. No. 2, R. 1, B. K. P., W. K. R.), containing twenty-two thousand forty acres, more or less	Two hundred forty-seven dollars and ninety-five cents	\$247 95
PLEASANT RIDGE PLANTATION, (formerly T. No. 1, R. 2, B. K. P., W. K. R.), containing thirteen thousand four hundred thirty-six acres, more or less	One hundred eighty-one dollars and forty cents	181 40
HIGHLAND PLANTATION, (formerly T. No. 2, R. 2, B. K. P., W. K. R.), containing twenty-two thousand forty acres, more or less	Two hundred fourteen dollars and ninety cents	214 90
CARRYING PLACE PLANTATION, (formerly T. No. 1, R. 3, B. K. P., W. K. R.), containing eight thousand eight hundred eighty-three acres, more or less	One hundred six dollars and fifty-seven cents	106 5
C. NO. 2, R. 3, B. K. P., W. K. R., (Carrying Place Town), part of, being sections 1, 2, 3, 4, 6, 7, 8, 9, 10 and 15, according to a survey and plan of said township made by A. D. Murray, in 1830. Said sections are reputed to be owned by Boston, Lanigan & Haines and contain six thousand four hundred acres, more or less	Sixty-seven dollars and twenty-one cents	67 2
C. NO. 2, R. 3, B. K. P., W. K. R., (Carrying Place Town), part of, being sections 11, 12, 13, 14, 16, 17, 19, 21, and sections 3 and 4, Range 5, according to a survey and plan of said township made by A. D. Murray, in 1880. Said sections are reputed to be owned by the Berlin Mills Co., and contain six thousand four hundred acres. more or less.	Ninety-six dollars	96 0
actes, more of less	Milety-six dollars	50 0
acres, more or less	Forty-four dollars and eighty-six cents	44 8

- T. NO. 2, R. 3, B. K. P., W. K. R., (Carrying Place Town), part of, being section 18 in said township, according to a survey and plan of said township made by A. D. Murray, in 1880. Said section is reputed to be owned by G. B. Fairgrieve and contains six hundred forty acres, more or less.
- T. NO. 2, R. 3, B. K. P., W. K. R., (Carrying Place Town), part of, being lots 23 and 24, in said township, according to a survey and plan of said township made by A. D. Murray, in 1880. Said lots are reputed to be owned by Boston, Lanigan & Haines and contain seven hundred sixty-eight acres, more or less.....
- T. NO. 2, R. 3, B. K. P., W. K. R., (Carrying Place Town), part of, being a tract of land in the southeast corner of said township, bounded and described as follows: On the north by lots 23 and 24; on the east by the east line of said township; on the south by the south line of said township; on the west by the stream that is the outlet of Middle Carry pond, according to a survey and plan of said township made by A. D. Murray, in 1880. Said tract is reputed to be owned by the heirs of Oliver Moulton and contains four hundred acres, more or less.....
- T. NO. 2, R. 3, B. K. P., W. K. R., (Carrying Place Town), part of, being a tract of land called the Sandy Stream Tract, bounded and described as follows: On the north by lots 22 and 23; on the east by the stream that is the outlet of Middle Carry pond; on the south by the south line of said township; on the west by section 21. Said tract is reputed to be owned by Bartlett & Plummer and contains nine hundred forty-two acres, more or less ------
- T. NO. 2, R. 3, B. K. P., W. K. R., (Carrying Place Town), part of, being the mile and a half strip, so called, in the west part of said township, bounded and described as follows: On the north by the Public Lot; on the east by the west lines of sections 2, 3, 4, 5 and 6, range 5; on the south by the north line of T. No. 2, R. 2, B. K. P., W. K. R.; on the west by the east line of T. No. 3, R. 3, B. K. P., W. K. R., according to a survey and plan of said township made by A. D. Murray, in 1880. Said described land is reputed to be owned by the Franklin & Somerset Land & Lumber Co., and contains five thousand sixteen acres, more or less.



STATE TAX.

1333 Снар. 446

STATE TAX.

2

SOMERSET COUNTY WILD LANDS-Continued.

Townships.	Tax.	
DEAD RIVER PLANTATION, (formerly T. No. 3, R. 3, B. K. P., W. K. R.), containing twenty-two thousand forty acres, more or less	Two hundred forty-seven dollars and ninety-five cents	247 95
BIGELOW PLANTATION, (formerly T. No. 4, R. 3, B. K. P., W. K. R., north part), containing eleven thousand one hundred forty-four acres, more or less	Two hundred seventeen dollars and thirty-one cents	217 31
C. NO. I, R. 4, B. K. P., W. K. R., (Bowtown), in common and undivided, according to a survey and plan of said township made and returned to the Land Office of the State of Maine by Harris Garcelon, et als, in 1849. Said township is reputed to be owned by J. Gray & Sons, et al, and contains, exclusive of Public Lot, seventeen thousand twenty acres, more or less	Two hundred fifty-five dollars and thirty cents	255 30
C. NO. 2, R. 4, B. K. P., W. K. R., (Pierce Ponds), part of, being the east half of said township, according to a survey and plan of said township made by Lewis Oakes, in 1901. Said east half is reputed to be owned by the Great Northern Paper Co., and contains, exclusive of Public Lot, twelve thousand two hun- dred fifty-eight acres, more or less	One hundred ten dollars and thirty-two cents	110 32
P. NO. 2, R. 4, B. K. P., W. K. R., (Pierce Ponds), part of, being the southwest part of said township, in common and undivided, according to a survey and plan of said township made and returned to the Land Office of the State of Maine by Harris Garcelon, et als, in 1849. Said southwest part, known as the Black Brook Tract, is reputed to be owned by the Franklin		
& Somerset Land & Lumber Co., et al, and contains five thou- sand seven hundred sixty acres, more or less	Eighty-six dollars and forty cents	86 40

- T. NO. 3, R. 4, B. K. P., W. K. R., part of, being the north part of said township, in common and undivided, according to a survey and plan of said township made and returned to the Land Office of the State of Maine by John Pierce, et als, in 1847. Said north part is reputed to be owned by E. P. Page, et als, and contains, exclusive of Public Lot, eleven thousand six humdred sixty acres, more or less.....
- T. NO. 3, R. 4, B. K. P., W. K. R., part of, being the south part of said township, with the exception of a section of one square mile in the southwest corner of said township, according to a survey and plan of said township made and returned to the Land Office of the State of Maine by John Pierce, et als, in 1847. Said south part, with the exception noted, and with the exception of the Public Lot, is reputed to be owned by the Franklin & Somerset Land & Lumber Co., and contains, exclusive of Public Lot, eleven thousand seven hundred forty acres, more or less ______
- FLAGSTAFF PLANTATION, (formerly township No. 4, R. 4, B. K. P., W. K. R.), containing twenty thousand acres, more or less ______

.

SOMERSET COUNTY WILD LANDS-Continued.

.....

	Tax.	Townships.
292 01	'Two hundred ninety-two dollars and one cent	WEST FORKS PLANTATION, (formerly T. No. 1, R. 5, B. K. P., W. K. R.), containing twenty-nine thousand nine hundred fifty acres, more or less
48 06	Forty-eight dollars and six cents	T. NO. 2, R. 5, B. K. P., W. K. R., (Lower Enchanted Tract), part of, being the east two-thirds part of the east half of said town- ship. Said part of said tract is reputed to be owned by the estate of William B. Snow and contains seven thousand one hundred twenty acres, more or less
213 60	Two hundred thirteen dollars and sixty cents	T. NO. 2, R. 5, B. K. P., W. K. R., part of, being the west half of said township, known as the Stony Brook Tract; also the west one-third part of the east half of said township. Said parts of said township are reputed to be owned by the J. Manchester Haynes estate and contain, exclusive of l'ublic Lot, fourteen thousand two hundred forty acres, more or less
		T. NO. 3, R. 5, B. K. P., W. K. R., part of, being that part of said township that lies east of Big Spencer pond. Little Spencer stream, and easterly and northerly of Big Spencer stream and Dead river, and known as the 8,000-acre tract, according to a survey and plan of said township made and returned to the Land Office of the State of Maine by S. F. Webster, et als, in 1850. Said tract is reputed to be owned by the J. Manchester Haynes estate and contains eight thousand thirty acres, more
66 25	Sixty-six dollars and twenty-five cents	or less

- T. NO. 3, R. 5, B. K. P., W. K. R., part of, being lots 4, 8, 9, 13, 14, 16, 17, 18, 19, 21, 22, 23, 24, 26, 27, 28, 29, 31, 32, 33, 34, 36, 37, 38 and 41; also all the land lying between the east line of lots 37 and 38 and Little Spencer stream; also the south half of lots 5, 10, 15 and 20, situated in that part of said township known as the Pratt Tract. according to a survey and plan of said Pratt Tract made by J. R. Viles, et als. Commissioners appointed by the Supreme Judicial Court for Somerset County. In 1897. Said lots are reputed to be owned by the Coburn heirs and contain eight thousand four hundred sixty acres, more or less.
- T. NO. 3, R. 5, B. K. P., W. K. R., part of, being lots 25 and 30, situated in that part of said township known as the Pratt Tract, according to a survey and plan of said Pratt Tract made by J. R. Viles, et als, Commissioners appointed by the Supreme Judicial Court for Somerset County, in 1897. Said lots are reputed to be owned by Hammond V. Hayes and contain six hundred seventeen acres, more or less.
- T. NO. 3, R. 5, B. K. P., W. K. R., part of, being that part of said township lying south of Big Spencer stream and known as the Pray Tract, in common and undivided, according to a survey and plan of said township made and returned to the Land Office of the State of Maine by S. F. Webster, et als, in 1850. Said Pray Tract is reputed to be owned by Lawrence Brothers, et als, and contains, exclusive of Public Lot, three thousand six hundred forty acres, more or less.

Forty-three dollars and ninety-four cents	43 91
Two hundred fifty-three dollars and eighty cents	253 80
Eighteen dollars and fifty-one cents	18 51
Fifty-four dollars and sixty cents	54 60

STATE TAX.

STATE TAX.

SOMERSET COUNTY WILD LANDS-Continued.

Townships.	Tax.	
NO. 4, R. 5, B. K. P., W. K. R., part of, (King & Bartlett), being a tract of hand in the northeast part of said township, bounded and described as follows: Beginning at the northeast corner of said township, thence south along the east line of said township to the north line of the Public Lot in the north part of said township; thence west along the north line of said Public Lot 320 rods, more or less, to the west line of the Pub- lic Lot; thence south along said west line 160 rods, more or less, to the southwest corner of said Public Lot; thence west 140 rods, more or less, to the west line of land said to be owned by Boston, Lanigan & Haines; thence south along Big Spencer stream to the south line of T. No. 5, R. 6, B. K. P., W. K. R.; thence east along said south line to the point of beginning. Said described land is reputed to be owned by the Coburn heirs and contains four thousand five hundred sixty-eight acres, more or less	Forty-seven dollars and ninety-nine cents	47 99
NO. 4, R. 5, B. K. P., W. K. R., part of, being a tract of land in the east part of said township, bounded and described as follows: Beginning on the east line of said township at the southeast corner of the Public Lot; thence west along the south line of the Public Lot 320 rods; thence in the same direction 140 rods to the east line of land said to be owned by the Coburn heirs; thence south along said Big Spencer stream to the cast line of said township; thence north along the east line of said township 454 rods, more or less, to the south line of land said to be owned by the Coburn heirs; thence westerly along said south line 320 rods, to the west line of said Coburn land; thence north along said west line 340 rods; thence easterly 330 rods to the east line of said township; thence northerly along said east line 30 rods, more or less, to the point begun at. Said described land is reputed to be owned by Boston, Lanigan & Haines, in common and undivided, and contains one thousand one hundred seventy acres, more or less.	Twelve dollars and twenty-eight cents	12 28

- T. NO. 4, R. 5, B. K. P., W. K. R., part of, being a tract of land in the east part of said township, bounded and described as follows: Beginning on the east line of said township 30 rods, more or less, south of the southeast corner of the Fublic Lot that lies in the north part of said township; thence west 320 rods; thence south 340 rods; thence east 320 rods, to the east line of said township; thence north along said east line to the point begun at. Said described tract is reputed to be owned by the Coburn heirs and contains six hundred eighty-eight acres, more or less ______
- T. NO. 4. R. 5. B. K. P., W. K. E., part of, (Number 10), being a tract of land in the southeast part of said township, bounded and described as follows: Beginning on the east line of said township at the northeast corner of the Public Lot that lies in the southeast corner of said township; thence west along the north line of said Public Lot 160 rods; thence south along the west line of said Public Lot 320 rods to the south along the west line of said public Lot 320 rods to the south line of said running said south line two and a half miles, more or less, to the center line of said township; thence north along said Big Spencer stream; thence southeasterly along said Big Spencer stream to the east line of said township; thence south along the east line of said township; thence south along the east line of said township; thence south along the east line of said township; thence south along the east line of said township; thence south along the east line of said township; thence south along the east line of said township; thence south along the east line of said township; the coburn heirs, et als, in common and undivided, and contains four thousand five hundred fifty-two acres, more or less
- T. NO. 4, R. 5, B. K. P., W. K. R., part of, being the west part of said township, in common and undivided, bounded and described as follows: On the east by Big Spencer stream and the center line of said township; on the south by the north line of township No. 4, R. 4, B. K. P., W. K. R.; on the west by the east line of townships No. 1, R. 5, W. B. K. P., and T. 1, R. 6, W. B. K. P.; on the north by the south line of township No. 5, R. 6, B. K. P., W. K. R. Said west part is reputed to be owned by Forrest Goodwin, et als, and contains, exclusive of Public Lot, twelve thousand five hundred ten acres, more or less

SOMERSET COUNTY WILD LANDS-Continued.

Townships.	Tax.	
T. NO. 1, R. 6, B. K. P., W. K. R., part of, being the east part of said township, known as the Chase Stream Tract, in common and undivided, according to a survey and plan of said tract made and returned to the Land Office of the State of Maine by John Pierce, in 1838. Said east part is reputed to be owned by S. W. Philbrick, et als, and contains, exclusive of Public Lot, twelve thousand seven hundred twenty-two acres, more or less	One hundred fourteen dollars and fifty cents	114 50
T. NO. 1, R. 6, B. K. P., W. K. R., part of, being the west part of said township, known as the 10,000-acre tract, in common and undivided, according to a survey and plan of said township made and returned to the Land Office of the State of Maine by Abner Bradbury, et als, in 1845. Said tract is reputed to be owned by the Coburn heirs, et al, and contains, exclusive of Public Lot, ten thousand seven hundred fifty-eight acres, more or less	Ninety-six dollars and eighty-two cents	96 82
T. NO. 2, R. 6, B. K. P., W. K. R., part of, known as the Cold Stream Tract, in common and undivided, and being that part of said township that lies east of the Canada Road, according to a survey and plan of said township made and returned to the Land Office of the State of Maine by David White, et als, in 1844. Said east part is reputed to be owned by the Augusta Lumber Co., et als, and contains, exclusive of Public Lot, thir- teen thousand forty acres, more or less	One hundred seventeen dollars and thirty-six cents	117 36
T. NO. 2, R. 6, B. K. P., W. K. R., part of, known as the Johnson Mountain Tract, and being the part of said township lying west of the Canada Road, according to a survey and plan of said township made and returned to the Land Office of the State of Maine by David White, et als, in 1844. Said west part is re- puted to be owned by the J. Manchester Haynes estate and contains, exclusive of Public Lot, ten thousand acres, more or less	One hundred ninety-five dollars	195 00

STATE TAX.

T. NO. 3, R. 6, B. K. P., W. K. R., (Upper Enchanted Township), part of, being the south half of said township, according to a survey and plan of said township made and returned to the Land Office of the State of Maine by S. F. Weston, et als, in 1850. Said south half is reputed to be owned by Lawrence Bros. & Co., and contains, exclusive of Public Lot, eleven thousand twenty acres, more or less.	Two hundred fourteen dollars and eighty-nine cents	214 89
T. NO. 3, R. 6, B. K. P., W. K. R., (Upper Enchanted Township), part of, being the north half of said township, according to a survey and plan of said township made and returned to the Land Office of the State of Maine by S. F. Weston, et als, in 1850. Said north half is reputed to be owned by the Coburn heirs and contains, exclusive of Public Lot, eleven thousand twenty acres, more or less	One hundred seven dollars and forty-four cents	107 41
T. NO. 4, R. 6, B. K. P., W. K. R., (Hobbstown), in common and undivided, according to a survey and plan of said township made and returned to the Land Office of the State of Maine by William R. Flint, et als, in 1840. Said township is reputed to be owned by the United Box Board & Paper Co., et als, and contains, exclusive of Public Lot, twenty-two thousand forty acres, more or less	One hundred ninety-eight dollars and thirty-six cents	193 36
T. NO. 5, R. 6, B. K. P., W. K. R., according to a survey and plan of said township made and returned to the Land Office of the State of Maine by S. F. Weston, et als, in 1850. Said township is reputed to be owned by the J. Manchester Haynes estate and contains, exclusive of Public Lot, twenty-two thousand forty acres, more or less	Two hundred sixty-four dollars and forty-eight cents	. 264 45
T. NO. 1, R. 7, B. K. P., W. K. R., (Sapling Township), part of, being lots 1, 2, 4, 5, 7, 12, 15, 16, 18, 23, 24, 26, 28, 30, 37, 40, 45, 46, 48, 50, 52, 53, 54, 55, 56, 57, 58, 59, 60, 61, 62, 64, 66, 67, 69, 75 and 77, and that part of lot 27 lying west of Bog stream, according to a survey and plan of said township made and returned to the Land Office of the State of Maine by William R. Flint, et als, in 1845. Said lots are reputed to be owned by the G. H. New- hall estate and contain eight thousand two hundred fourteen acres, more or less	Ninety-eight dollars and fifty-seven cents	98 57

STATE TAX.

.

ł

1341 Снар. 446

Townships.	Tax.	
NO. 1, R. 7, B. K. P., W. K. R., (Sapling Township), part of, being lots 3, 6, 8, 9, 10, 11, 13, 14, 17, 19, 20, 21, 22, 25, 29, 31, 32, 33, 34, that part of lot 35 not included in the Public Lot, 36, 38, 41, 42, 43, 44, 47, 49, 51, 63, 65, 63, 74, 76, and that part of lot 27 lying east of Bog stream, according to a survey and plan of said township made and returned to the Land Office of the State of Maine by William R. Flint, et als, in 1845. Said lots are reputed to be owned by V. R. Connor and contain six thousand nine hundred fifty-nine acres, more or less.	Eighty-three dollars and fifty-one cents	83 51
. NO. 1, R. 7, B. K. P., W. K. R., (Sapling Township), part of, being lot 70, in said township, according to a survey and plan of said township made aud returned to the Land Office of the State of Maine by William R. Flint, et als, in 1845. Said lot is reputed to be owned by Michael Marr and contains five hundred forty acres, more or less	Six dollars and forty-eight cents	6 43
. NO. 2, R. 7, B. K. P., W. K. R., (Misery Town), according to a survey and plan of said township made and returned to the Land Office of the State of Maine by John Pierce, et als, in 1847. Said township is reputed to be owned by the Hollings- worth & Whitney Co., and contains, exclusive of Public Lot, twenty-one thousand nine hundred sixty-three acres, more or less	Two hundred ninety-six dollars and fifty cents	29 6 50
. NO. 3, R. 7, B. K. P., W. K. R., (Parlin Pond), according to a survey and plan of said township made and returned to the Land Office of the State of Maine by John Pierce, et als, in 1847. Said township is reputed to be owned by the J. Man- chester Haynes estate and contains, exclusive of Public Lot, fourteen thousand six hundred acres, more or less	Two hundred eighty-four dollars and seventy cents	284 70

•

.

STATE TAX.

-	
T. NO. 4, R. 7, B. K. P., W. K. R., according to a survey and plan of said township made and returned to the Land Office of the State of Maine by John Pierce, et als, in 1847. Said township is reputed to be owned by J. S. & F. T. Bradstreet and con- tains, exclusive of Public Lot, fifteen thousand one hundred forty-four acres, more or less	One hundred eighty-one dollars and
T. NO. 5, R. 7, B. K. P., W. K. R., according to a survey and plan of said township made and returned to the Land Office of the State of Maine by John Pierce, et als, in 1847. Said township is reputed to be owned by Lawrence Bros., and contains, ex- clusive of Public Lot, fifteen thousand seven hundred forty- four acres, more or less.	One hundred forty-one dollars and s
T. NO. 6, R. 7. B. K. P., W. K. R., (Appleton), in common and un- divided, according to a survey and plan of said township made and returned to the Land Office of the State of Maine by S. F. Weston, et al, in 1850. Said township is reputed to be owned by F. H. Appleton, et al, and contains, exclusive of Public Lot, fourteen thousand eight hundred sixty-six acres, more or less	Two hundred dollars and sixty-nine
GORE NORTH OF T. NOS. 1, 2 AND 3, RANGE 7, B. K. P., W. K. R., according to a survey and plan of said gore made and returned to the Land Office of the State of Maine by Eleazar Coburn, in 1834. Said gore is reputed to be owned by the J. Mancnester Haynes estate and contains two thousand eight hundred eighty acres, more or less	Thirty-four dollars and fifty-six cer
MAYFIELD PLANTATION, (formerly T. No. 2, R. 2, B. K. P., E. K. R.), containing twenty-one thousand acres, more or less	Two hundred ninety-nine dollars an
T. NO. 2, R. 3, B. K. P., E. K. R., (Bald Mountain), part of, in common and undivided, being sections 1, 2, 3, 5, 6, 7, 11, 12, 13, 17, 18, 19, 23, 24, 25 and 29, and that part of the Saco Tract, so called, that lies in the southwest corner of said township, according to a survey and plan of said township made by F. H. Colby, in 1902. Said sections are reputed to be owned by Apple- tom & Bradstreet and contain eleven thousand five hundred twenty acres, more or less.	Two hundred forty-one dollars and
T. NO. 2, R. 3, B. K. P., E. K. R., (Bald Mountain), part of, being sections 4, 8, 9, 10, 14, 15, 16 and 22, according to a survey and plan of said township made by F. H. Colby, in 1902. Said sec- tions are reputed to be owned by F. H. Appleton and contain five thousand two hundred eighty acres, more or less	Fifty-five dollars and forty-four cen

.

-

nd seventy-three cents 181 73 141 70 seventy cents_____ 200 69 e cents_____ 34 56 ents_____ and twenty-five cents__ 299 25 d ninety-two cents____ **2**41 92 ٠

55 44 Fifty-five dollars and forty-four cents_____

Снар. 446 1343

-

SOMERSET COUNTY WILD LANDS-Continued.

Townships.	Tax.	
T. NO. 2, R. 3, B. K. P., E. K. R., (Bald Mountain), part of, being sections 20, 21, 26, 27, 28, 30, 31 and 32, according to a sur- vey and plan of said township made by F. H. Colby, in 1902. Said sections are reputed to be owned by F. T. Bradstreet and contain five thousand two hundred eighty acres, more or less	One hundred fifty-eight dollars and forty cents	158 40
THE FORKS PLANTATION, (formerly T. No. 1, R. 4, B. K. P., E. K. R.), containing twenty-two thousand forty acres, more or less		
T. NO. 2, R. 4, B. K. F., E. K. R., (East Moxie), part of, being sec- tions 35, 36, 37, 38, 39, 40, 41, 42, 43 and 44; also the eighty-rod strip south of sections 35, 36, 37, 38 and 39, according to a survey and plan of said township made by F. H. Colby, in 1902. Said sec- tions are reputed to be owned by the American Realty Co., and contain seven thousand nine hundred acres. more or less-	Two hundred sixty-four dollars and forty-eight cents	264 43 94 80
T. NO. 2, R. 4, B. K. P., E. K. R., (East Moxie), part of being sections 2, 3, 4, 7, 8, 9, 11, 12, 13, 14, 15, 16, 17, 18, 19, and that part of sections 1, 5, 6 and 10 not included in the Public Lots, according to a survey and plan of said township made by F. H. Colby, in 1902. Said sections are reputed to be owned by the Great Northern Paper Co., and contain nine thousand seven hundred eighty-four acres, more or less	One hundred seventeen dollars and forty-one cents	34 80 117 41
T. NO. 2, R. 4, B. K. P., E. K. R., (East Moxie), part of, being the John Fisk Strip, of the Mile Strip, so called, with the exception of 960 acres out of the north part of said strip, in common and undivided, according to a plan of said strip recorded in the Somerset County Registry of Deeds plan book. Said strip is reputed to be owned by Thomas W. Baldwin, et als, and con- tains three thousand two hundred thirty-four acres, more or less	Thirty-three dollars and ninety-five cents	33 9 5

T. NO. 2, R. 4, B. K. P., E. K. R., (East Moxie), part of, being a tract of land in the northeast corner of said township, in common and undivided, bounded and described as follows: On the north by the south line of T. No. 2, R. 5, B. K. P., E. K. R.; on the east by the west line of the town of Shirley; on the south by the north line of the "Mile Strip," so called, and by

land said to be owned by the American Realty Co.; on the west by land said to be owned by the American Realty Co. Said land is reputed to be owned by C. C. Hall, et al, and contains nue hundred sixty acres, more or less.....

- T. NO. 2, R. 4, B. K. P., E. K. R., (East Moxie), part of, in common and undivided, being a tract of land in the southeast part of said township, bounded and described as follows: On the north and west by land said to be owned by the Great Northern Paper Co.; on the east by land said to be owned by Thomas W. Baldwin, et als; on the south by the north line of township 2, R. 3, B. K. P., E. K. R. Said tract is reputed to be owned by C. C. Hall, et al, and contains one thousand acres, more or less
- T. NO. 1, R. 5, B. K. P., E. K. R., (Moxie Gore), in common and undivided, according to a survey and plan of said gore made and returned to the Land Office of the State of Maine by Abner Bradbury, et al, in 1845. Said gore is reputed to be owned by the Coburn heirs, et als, and contains, exclusive of Public Lot, twelve thousand two hundred forty acres, more or less______
- T. NO. 2, R. 5, B. K. P., E. K. R., (Squaretown), part of, being lots 73 to 101, inclusive; lots 103 to 113, inclusive; lots 116 to 144, inclusive; also lots 37, 49, 50, 61 and 62, according to a survey and plan of said township made and returned to the Land Office of the State of Maine by John Pierce, in 1838. Said lots are reputed to be owned by Joshua Gray & Sons and contain eleven thousand eight hundred forty acres, more or less_______

Eleven dollars and fifty-two cents	11 52
Seven dollars and fifty cents	7 50
Four hundred forty dollars and sixty-four cents	440 64
One hundred seventy-seven dollars and sixty cents	177 60

STATE TAX.


tr

SOMERSET COUNTY WILD LANDS-Continued.

Townships.	Tax.	
T. NO. 2, R. 5, B. K. P., E. K. R., (Squaretown), part of, in com- mon and undivided, being the south half of said township, with the exception of lots 37, 49, 50, 61 and 62, according to a survey and plan of said township made and returned to the Land Office of the State of Maine by John Pierce, in 1838. Said lots are reputed to be owned by F. H. Appleton, et als, and contain, exclusive of Public Lots, ten thousand two hundred forty acres, more or less	One hundred fifty-three dollars and sixty cents	153 60
C. NO. 1, R. 6, B. K. P., E. K. R., (Indian Stream Town), part of, being the north part of said township, bounded and described as follows: On the north and west by Indian pond; on the east by the west line of township No. 2, R. 6, B. K. P., E. K. R.; on the south by a line run from Jonah S. Longley's upper high landing to the east line of said township by J. Smith Spaulding in 1862. Said tract is reputed to be owned by the heirs of Oliver Moulton and contains one thousand one hundred fifty acres, more or less	Seventeen dollars and twenty-five cents	17 25
F. NO. 1, R. 6, B. K. P., E. K. R., (Indian Stream Town), part of, being the south part of said township, bounded and described as follows: On the north by a line run from Jonah S. Long- ley's upper high landing to the east line of said township by J. Smith Spaulding in 1862; on the east by the west line of township 2, R. 6, B. K. P., E. K. R.; on the south by the north line of township 2, R. 5, B. K. P., E. K. R.; on the west by the Kennebec river. Said land is reputed to be owned by J. Gray & Son and contains, exclusive of Public Lot, nine thonsand one hundred acres, more or less	One hundred twenty-two dollars and eighty-five cents	122 85

.

- T. NO. 1, R. 1, N. B. K. P., (Taunton & Raynham), part of, being lots 1, 2, 3, 4 and 12, in the first range of lots in said township; lot 14, and that part of lot 13 lying east of the western outlet of Moosehead Lake, on the second range of lots in said township; lot 14 and that part of lot 13 not included in the Public lot in the third range of lots in said township; lot 14 and that part of lots in said township; lot 14 and that part of lots in said township; lot 14 and that part of lots in said township; lot 14 and that part of lots in said township; lot 14 and that part of lots in said township; lot 14 and that part of lots in said township; lots 12, 13 and 14 in the fourth range of lots in said township; lots 12, 13 and 14 in the sixth range of lots in said township; also a strip of land lying east of the lots heretofore described and bordering on Moosehead Lake, containing about 360 acres, according to a survey and plan of said township made and returned to the Land Office of the State of Maine by William R. Flint, et als, not including in said description the Lamb farm, the Masterman farm, so called, and the Shaw farm, so called, said farms lying in what is known as the Sand Bar Strip, near Moosehead Lake. Said described land is reputed to be owned by the Coburn heirs and contains in the aggregate two thousand eight hundred thirty acres, more or less...
- T. NO. 1, R. 1, N. B. K. P., (Taunton & Raynham), part of, being lots 1, 2, 3, 4 and the southwest part of lot 5 in the second range of lots in said township; lots 2, 3, 4, 5 and 6 in the third range of lots in said township; lots 4, 5, 6, 7, 8, 9, 10 and that part of lot 11 not included in the Public Lot in the fourth range of lots in said township; lots 6, 9 and 11, in the fifth range of lots in said township; lots 6, 9, 10 and 11 in the sixth range of lots in said township; lots 6, 9, 10 and 11 in the sixth range of lots in said township; lots 6, 9, 10 and 11 in the sixth range of lots in said township; lots 6, 9, 10 and 11 in the Sixth range of lots in said township; also one hundred acres on the extreme point of the peninsula in Moosehead Lake, being a part of the Sand Bar Tract, so called, according to a survey and plan of said township made and returned to the Land Office of the State of Maine by William R. Flint, et als. Said lots are reputed to be owned by the M. G. Shaw Lumber Co., and contain four thousand five hundred forty-four acres, more or less.....



STATE TAX.

SOMERSET COUNTY WILD LANDS-Continued.

Townships.	Tax.
T. NO. 1, R. 1, N. B. K. P., (Taunton & Raynham), part of, being lots 6, 7, 9, 10 and 11 in the first range of lots in said township; lots 9, 10 and 11 in the second range of lots in said township; lots 1, 7, 8, 9 and 10 and that part of lot 11 lying west and north of the western outlet of Moosehead Lake, in the third range of lots in said township; lots 1, 2 and 3 in the fourth range of lots in said township; lots 1, 2, 3, 4 and 5 in the fifth range of lots in said township; lots 1, 2, 3, 4 and 5 in the fifth range of lots in said township, with the exception of 112 acres in lots 1 and 2 in said range deeded to Martin Munster; lots 1, 2, 3, 4 and 5 in the sixth range of lots in said township, according to a sur- vey and plan of said township made and returned to the Land Office of the State of Maine by William K. Flint, et als. Said lots are reputed to be owned by the estate of J. Manchester Haynes and contain four thousand eight hundred thirty-eight acres, more or less	Seventy-two dollars and fifty-seven cents 72 57
T. NO. 1, R. 1, N. B. K. P., (Taunton & Haynham), part of, being lot 8 in the first range; lots 6, 7 and 8 in the second range of lots in said township; lot 7 in the fifth range of lots in said town- ship; lots 7 and 8 in the sixth range of lots in said township, according to a survey and plan of said township made and returned to the Land Office of the State of Maine by William R. Flint, et als. Said lots are reputed to be owned by Boston, Lanigan & Haines and contain one thousand two hundred sixty acres, more or less	Nineteen dollars and fifty cents
T. NO. 1, R. 1, N. B. K. P., (Taunton & Raynham), part of, being lot 12 and that part of lot 13 lying west of the western outlet of Moosehead Lake in the second range of lots in said township, according to a survey and plan of said township made and returned to the Land Office of the State of Maine by William R. Flint, et als. Said lots are reputed to be owned by D. T. Sanders and contain two hundred thirteen acres, more or less	Three dollars and nineteen cents 3 19

- T. NO. 1, R. 1, N. B. K. P., (Taunton & Raynham), part of, being a lot of land in lots 1 and 2 in the fifth range of lots in said township. Said lot is reputed to be owned by Martin Munster and contains one hundred twelve acres, more or less______
- T. NO. I. R. 1, N. B. K. P., part of the Sand Bar Tract, so called, bounded and described as follows: Beginning on the shore of Moosehead Lake on the south line of said Sand Bar Tract; thence west 157 rods to the southeast corner of Taunton & Raynham Tract, so called; thence north along the east line of Taunton & Raynham Tract 101 rods; thence east 157 rods to the shore of Moosehead Lake; thence south along the shore of said lake to the point begun at. Said land is reputed to be owned by E. G. Masterman and contains one hundred acres, more or less
- T. NO. 1, R. 1, N. B. K. P., (Rockwood Strip), part of, being lot 1 in said strip, and lying north of Moose river, according to a survey and plan of said strip made by Lewis Oakes, in 1899, and recorded in Somerset County Registry of Deeds. Said lot is reputed to be owned by E. P. Page and contains one hundred eighty-eight acres, more or less......

STATE TAX.

Снг. 446

1349

STATE TAX.

SOMERSET COUNTY WILD LANDS-Continued.

-40

Townships.	Tax.	
T. NO. 1, R. 1, N. B. K. P., (Rockwood Strip), part of, being a lot of land in said strip lying south of lot 1, north of Moose river and bounded on the north by land said to be owned by E. P. Page; on the east and south by Moose river; on the west by land said to be owned by Octave Claire. Said lot is reputed to be owned by John Raspberry and contains eleven acres, more or less	Seventeen cents	17
T. NO. 1, R. 1, N. B. K. P., (Rockwood Strip), part of, being lot 2, north of Moose river, according to a survey and plan of said strip made by Lewis Oakes, in 1899, and recorded in the Somer- set County Registry of Deeds. Said lot is reputed to be owned by Octave Claire and contains ninety-five acres, more or less	One dollar and forty-two cents	1 42
T. NO. 1, R. 1, N. B. K. P., (Rockwood Strip), part of, being lot 3, north of Moose river, according to a survey and plan of said strip made by Lewis Oakes, in 1899, and recorded in the Somer- set County Registry of Deeds. Said lot is reputed to be owned by Vedal Gilblair and contains two hundred thirty-slx acres, more or less	Three dollars and fifty-four cents	3 54
T. NO. 1, R. 1, N. B. K. P., (Bockwood Strip), part of, being lot 4, north of Moose river, according to a survey and plan of said strip made by Lewis Oakes, in 1899, and recorded in the Somer- set County Registry of Deeds. Said lot is reputed to be owned by Felix Butler and contains one hundred five acres, more or less	One dollar and fifty-seven cents	1 57
T. NO. 1, R. 1, N. B. K. P., (Rockwood Strip), part of, being lot 5, north of Moose river, according to a survey and plan of said strip made by Lewis Oakes, in 1899, and recorded in the Somer- set County Registry of Deeds. Said lot is reputed to be owned by John Baker and contains ninety-seven acres, more or less	One dollar and forty-five cents	1 45

. NO. 1, R. 1, N. B. K. P., (Rockwood Strip), part of, being lot 6, north of Moose river, according to a survey and plan of said strip made by Lewis Oakes, in 1899, and recorded in the Somer- set County Registry of Deeds. Said lot is reputed to be owned by George Richards and contains eighty-three acres, more or less	One dollar and twenty-five cents	1 25
. NO. 1, R. 1, N. B. K. P., (Rockwood Strip), part of, being lot 1, south of Moose river, according to a survey and plan of said strip made by Lewis Oakes, in 1399, and recorded in the Somer- set County Registry of Deeds. Said lot is reputed to be owned by John Calder and contains seventy-three acres, more or less	One dollar and ten cents	1 10
. NO. 1. R. 1, N. B. K. P., (Rockwood Strip), part of, being lot 2, south of Moose river, according to a survey and plan of said strip made by Lewis Oakes, in 1899, and recorded in the Somer- set County Registry of Deeds Said lot is reputed to be owned by S. Gaudet and contains seventy-seven acres, more or less	One dollar and fifteen cents	1 15
NO. 1, R. 1, N. B. K. P., (Rockwood Strip), part of, being lots 3, south of Moose river, according to a survey and plan of said strip made by Lewis Oakes, in 1899, and recorded in the Somer- set County Registry of Deeds. Said lot is reputed to be owned by L. Murray and contains thirty-six acres, more or less	Fifty-four cents	54
NO. 1, R. 1, N. B. K. P., (Rockwood Strip), part of, being lot 4. 5 and 6, south of Moose river, according to a survey and plan of said strip made by Lewis Oakes. in 1899, and recorded in the Somerset County Registry of Deeds. Said lots are reputed to be owned by Alfred Parent and contain one hundred thirty- three acres, more or less	Two dollars	2 00
NO. 1, R. 1, N. B. K. P., (Rockwood Strip), part of, being lot 7. south of Moose river, according to a survey and plan of said strip made by Lewis Oakes, in 1899, and recorded in the Somer- set County Registry of Deeds. Said lot is reputed to be owned by Silas Willer and contains eighty-two acres, more or less	One dollar and twenty-three cents	1 23
NO. 1, R. 1, N. B. K. P., (Rockwood Strip), part of, being lot 8, south of Moose river, according to a survey and plan of said strip made by Lewis Oakes, in 1899, and recorded in the Somer- set County Registry of Deeds. Said lot is reputed to be owned by Henry Willer and contains eighty-two acres, more or less	One dollar and twenty-three cents	1 23

STATE TAX.

Снар. 446

1351

STATE

TAX.

SOMERSET COUNTY WILD LANDS-Continued.

Townships.	Tax.	
2. NO. 1, R. 1, N. B. K. P., (Rockwood Strip), part of, being lot 9, south of Moose river, according to a survey and plan of said strip made by Lewis Oakes, in 1899, and recorded in the Somer- set County Registry of Deeds. Said lot is reputed to be owned by Vedal King and contains eighty acres, more or less	One dollar and twenty cents	1 20
C. NO. 1, R. 1, N. B. K. P., (Rockwood Strip), part of, being lot 10, south and east of Moose river, according to a survey and plan of said strip made by Lewis Oakes, in 1839, and recorded in the Somerset County Registry of Deeds. Said lot is reputed to be owned by E. P. Fage and contains eighty-five acres, more or less	One dollar and twenty-eight cents	1 28
P. NO. 1, R. I, N. B. K. P., (Rockwood Strip), part of, being lot A, south of Moose river and bordering on Moosehead Lake, according to a survey and plan of said strip made by Lewis Oakes, in 1899, and recorded in the Somerset County Registry of Deeds. Said lot is reputed to be owned by Fred Calder and contains fifty acres, more or less	Seventy-fivé cents	75
T. NO. 1, R. 1, N. B. K. P., (Rockwood Strip), part of, being a tract of land in the southeast part of said strip, bounded and de- scribed as follows: Beginning on the shore of Moosehead Lake at the southeast corner of said strip; thence west along the south line of said strip to the south line of the settlers' lots, as surveyed by Lewis Oakes, in 1899; thence easterly and east- erly along the southerly and easterly lines of said settlers' lots numbered 9, 8, 7, 6, 5, 4, 3, and 2 to the west line of lot 1; thence south along the west line of lot to the westerly line of lot A; thence southwesterly, southeasterly and northeasterly along the bounds of lot A to Moosehead Lake; thence along the shore of said lake to the point of beginning. Said described land is re- puted to be owned by the Coburn heirs and contains four hun-		
dred acres, more or less	Six dollars	6 00

Ť. NO. 1, Ř. 1, N. B. K. P., (Řockwood Štrip), part of, being lots 26, 27, 29 and that part of lot 25 lying south of Brassua Lake and east of Moose river, according to a survey and plan of said lots made and returned to the Land Office of the State of Maine by Hiram Rockwood, in 1329. Said lots are reputed to be owned by the Coburn heirs and contain nine hundred fifty acres, more or less	Fourteen dollars and eighty-five cents	14 85	. ·
T. NO. 1, R. 1, N. B. K. P., (Rockwood Strip), part of, being lot 33, in common and undivided, according to a survey and plan of said strip made and returned to the Land Office of the State of Maine by Hiram Rockwood, in 1829. Said lot is reputed to be owned by S. W. Philbrick, et als, and contains two hundred seventy-six acres, more or less	Four dollars and fourteen cents	4 14	
T. NO. 1, R. 1, N. B. K. P., (Rockwood Strip), part of, being lot 34, according to a survey and plan of said strip made and re- turned to the Land Office of the State of Maine by Hiram Rock- wood, in 1529. Said lot is reputed to be owned by E. P. Page and contains one hundred acres, more or less	One dollar and fifty cents	1 50	
T. NO. 1, R. 1, N. B. K. P., (Rockwood Strip), part of, being that part of lot 25 lying southerly of Brassua Lake and westerly of Moose river, according to a survey and plan of said strip made by Hiram Rockwood, in 1829. Said described land is reputed to be owned by N. Totman & Sons and contains twenty acres, more or less	Thirty cents	30	
T. NO. 1, R. 1, N. B. K. P., (Rockwood Strip), part of, being lot 41, according to a survey and plan of said strip made by Hiram Rockwood, in 1829. Said lot is reputed to be owned by the Coburn heirs and contains two hundred five acres, more or less	Three dollars and seven cents	3 07	

STATE TAX

TAX.

SOMERSET COUNTY WILD LANDS--Continued.

Townships.	Tax.	
T. NO. 2, R. 1, N. B. K. P., (Sandwich Academy) Grant), being the entire township, with the exception of one bundred acres in the northeast part of said township, said to be owned by Wil- liam Totman, according to a survey and plan of said township made and returned to the Land Office of the State of Maine by Wm. R. Flint, et als, in 1846. Said township, with the ex- ception noted, is reputed to be owned by the Coburn heirs and contains, exclusive of Public Lot, eleven thousand four hun- dred twenty acres, more or less	Two hundred thirty-nine dollars and eighty-two cents	239 82
I. NO. 2, R. 1, N. B. K. P., (Sandwich Academy Grant), part of, being that part of lots 2 and 3 lying west of Moose river; also that part of lot 4 lying east of Tom Fletcher brook, all in the first range of lots in said township, according to a survey and plan of said township made and returned to the Land Office of the State of Maine by William R. Flint, et als, in 1846. Said described land is reputed to be owned by Willlam H. Totman and contains one hundred acres, more or less	Two dollars and ten cents	2 10
I. NO. 2, R. 1, N. B. K. P., (Rockwood Strip), part of, being all that part of said strip lying west and south of Tom Fletcher brook: also that part of said strip lying east of Moose river, according to a survey and plan of said strip made and returned to the Land Office of the State of Maine by Hiram Rockwood, in 1829. Said described land is reputed to be owned by the Coburn heirs and contains three thousand acres, more or less	One hundred eight dollars	103 00

- T. NO. 3. R. 1, W. B. K. P., (Long Pond Township), part of, being sections 1, 7, 8, 9, 10, 11, 12, 13, 14, 15, 16, 17, 18, 19, 20, 21, 22, 23, 24, 25, 26, and that part of sections 27, 28 and 39, not included in the farm lots, so called; also sections 32, 36, 38, 141, 142, 143, 144, 29, 30 and 34, according to a survey and plan of said township made and returned to the Land Office of the State of Maine by Joseph L. Kelsey, in 1831; the farm lots, so called, in sections 27, 28 and 39 being shown by a survey and plan of said farm lots made by Lewis Oakes, in September, 1992, and recorded in the Somerset County Registry of Deeds plan book. Said sections, with the exceptions noted, are reputed to be owned by Boston, Lanigan & Haines and contain sixteen thousand seven hundred twenty-nine acres, more or less.
- T. NO. 3, R. 1, N. B. K. P., (Long Pond Township), part of, being sections 31, 33, 35, 133, 139 and 140, according to a survey and plan of said township made and returned to the Land Office of the State of Maine by Joseph L. Kelsey, in 1831. Said sections are reputed to be owned by E. P. Page and contain three thousand three hundred fifteen acres, more or less______
- T. NO. 3, R. 1, N. B. K. P., (Long Pond Township), part of, being the farm lot, so called, lying in section 39 in said township, according to a survey and plan of said farm lot made by Lewis Oakes, in September, 1902, and recorded in the Somerset County Registry of Deeds plan book. Said lot contains one hundred acres, more or less --------

Fifty-two dollars and eighty-eight cents	52 88
Two hundred sixty-three dollars and forty-eight cents	263 48
Fifty-five dollars	55 00
One dollar and sixty-five cents	165

SOMERSET COUNTY WILD LANDS-Continued.		
Townships.	Tax.	
T. NO. 3, R. 1, N. B. K. P., (Long Pond Township), part of, being lot 1 of the farm lots, so called, lying in section 27 in said town- ship, according to a survey and plan of said farm lots made by Lewis Oakes, in September, 1902, and recorded in the Somer- set County Registry of Deeds plan book. Said lot contains fifty-five acres, more or less	Ninety-one cents	
T. NO. 3, R. 1, N. B. K. P., (Long Pond Township), part of, being lot 2 of the farm lots, so called, lying in section 27 in said town- ship, according to a survey and plan of said farm lots made by Lewis Oakes, in September, 1902, and recorded in the Somer- set County Registry of Deeds plan book. Said lot contains seventy-eight acres, more or less	One dollar and twenty-nine cents	1 29
T. NO. 3, R. 1, N. B. K. P., (Long Pond Township), part of, being lot 3 of the farm lots, so called, lying in section 27 in said town- ship, according to a survey and plan of said lots made by Lewis Oakes, in September, 1902, and recorded in the Somerset County Registry of Deeds plan book. Said lot contains sev- enty-five acres, more or less	One dollar and twenty-four cents	1 24
T. NO. 3, R. I. N. B. K. P., (Long Pond Township), part of, being lot 4 of the farm lots, so called, lying in section 27 in said town- ship, according to a survey and plan of said farm lots made by Lewis Oakes, in September, 1902, and recorded in the Somer- set County Registry of Deeds plan book. Said lot contains one hundred seven acres, more or less	One dollar and seventy-six cents	1 76
T. NO. 3, R. 1, N. B. K. P., (Long Pond Township), part of, being lot 5 of the farm lots, so called, lying in section 28 in said town- ship, according to a survey and plan of said farm lot made by Lewis Oakes, in September, 1902, and recorded in the Somer- set County Registry of Deeds plan book. Said lot contains one hundred six acres, more or less	One dollar and seventy-five cents	1 75

SOMERSET COUNTY WILD LANDS-Continued.

1356 Снар. 446

11

Π

T. NO. 3, R. 1, N. B. K. P., (Long Pond Township), part of, being lot 6 of the farm lots, so called, lying in section 28 in said town- ship, according to a survey and plan of said farm lots made by Lewis Oakes, in September, 1902, and recorded in the Somer- set County Registry of Deeds plan book. Said lot contains one hundred sixteen acres, more or less	One dollar and ninety-one cents	1 91
F. NO. 3, R. 1, N. B. K. P., (Long Pond Township), part of, being lot 7 of the farm lots, so called, lying in section 23 in said town- ship, according to a survey and plan of said farm lots made by Lewis Oakes, in September, 1902, and recorded in the Somer- set County Registry of Deeds plan book. Said lot contains one hundred three acres, more or less	One dollar and seventy cents	1 70
JACKMAN PLANTATION, (formerly T. No. 4, R. 1, N. B. K. P.), containing twenty-two thousand forty acres, more or less	Four hundred sixty-two dollars and eighty-four cents	462 84
T. NO. 5, R. 1, N. B. K. P., (Attean Pond), according to a survey and plan of said township made and returned to the Land Office of the State of Maine by William R. Flint, et als, in 1846. Said township is reputed to be owned by the Coburn heirs, et als, in common and undivided, and contains, exclusive of Pub- lic Lot, twenty-four thousand seven hundred thirty-one acres, more or less	Five hundred nineteen dollars and thirty-five cents	519 35
T. NO. 6, R. 1, N. B. K. P., (Holeb), part of, being the entire town- ship with the exception of 117 acres said to be owned by the Canadian Pacific Railroad, and Birch Island, said to be owned by C. S. Cook, according to a survey and plan of said township made and returned to the Land Office of the State of Maine by Benjamin Waterhouse, in 1835. Said township is reputed to be owned by the Great Northern Paper Co., and contains, exclu- sive of Public Lot, twenty-three thousand two hundred sev- enty-three acres, more or less	Two hundred forty-four dollars and thirty-seven cents	244 37
T. NO. 6, R. 1, N. B. K. P., part of, being a lot of land said to be owned by the Canadian Pacific Railroad. Said lot contains one hundred seventeen acres, more or less	One dollar and seventy-six cents	1 76
T. NO. 6, R. 1, N. B. K. P., part of, being Birch Island, so called, in Holeb pond. Said island is reputed to be owned by C. S. Cook and contains ten acres, more or less	Fifteen cents	15


\$

1357 Снар. 446

SOMERSET COUNTY WILD LANDS-Continued.

SOMERSET COUNTY WILD LANDS-Continued.		
Townships.	Tax.	
 NO. 1, R. 2, N. B. K. P., (Tomhegan), part of, being a tract of land in the north part of said township, bounded and described as follows: Beginning at the northeast corner of the Public Lot in said township; thence east along the south line of townships No. 2, R. 3, N. B. K. P., No. 1, K. 3, N. B. K. P., and T. "Big W," so called, 9 miles, 103 rods, to the west shore of Moosehead Lake; thence southerly and westerly by the shore of said lake to the northeast corner of land said to be owned by Sarah J. Wiggin; thence west along the north line of land of said Sarah J. Wiggin; thence west along the east line of the Public Lot; thence north along the east line of a survey and plan of said township made by Isaac H. Green, Forrest H. Colby and Louis Oakes. Commissioners appointed by the Supreme Judicial Court for Somerset County in 1905, for the partition of said township, said plan being recorded in the office of the Clerk of Courts for said county. Said described land is reputed to be owned by the Coburn heirs and contains five thousand two hundred six acres, more or less. NO. 1, R. 2, N. B. K. P., (Tomhegan), part of, being a tract of land in the north part of said township, bounded and described as follows: Beginning on the east line of the Public Lot in said township 300 rods south of the north line of said Public Lot in said township alor for said township, thence east along the south line of the north line of said law to the northeast corner of land said to be owned by the Coburn heirs 4 miles, 243 rods, to the west shore of Moosehead Lake; thence southerly along the shore of said Bradley 4 miles, 197 rods, to the east line of the Public Lot in said township alor to subth of the north line of said township, thence east along the south line of said township, thence east long the south line of said township, the soure of said laws to the north line of said township alor of said laws to the coburn heirs 4 miles, 243 rods, to the west shore of Moosehead Lake; thence southerly along the shore of s	Seventy-eight dollars and nine cents	73 09
hundred seventy-two acres, more or less	Eleven dollars and fifty-eight cents	11 58

STATE TAX.



STATE TAX



1359

SOMERSET COUNTY WILD LANDS-Continued.

Townships.	Tax.	
T. NO. 1, R. 2, N. B. K. P., (Tomhegan), part of, being a tract of land in the center and south part of said township, bounded and described as follows: Beginning on the east line of T. No. 2, R. 2, N. B. K. P., 157.35 rods south of the southwest corner of the Public Lot in said township; thence east on the north line of land said to be owned by William B. Bradley 4 miles, 6 rods, to the west shore of Moosehead Lake; thence southerly along the shore of said lake to the north line of the Rockwood Strip, so called; thence west along the north line of said Rockwood Strip 4 miles, 82 rods, to the east shore of Brassna pond; thence northwesterly along the shore of said pond to the east line of T. No. 2, R. 2, N. B. K. P.; thence north along the east line of said T. No. 2, R. 2, N. B. K. P.; 2 miles, 512-5 rods, to the point of beginning, according to a survey and plan of said township made by Isaac H. Green, Forrest H. Colby and Louis Oakes, Commissioners appointed by the Supreme Judicial Court for Somerset County in 1905, for the partition of said township, said plan being recorded in the office of the Clerk of Courts for said county. Said described land is reputed to be owned by Minnie A. Bradley and con- tains eleven thousand one hundred sixty acres, more or less	One hundred sixty-seven dollars and forty cents	167 40
T. NO. 2, R. 2, N. B. K. P., (Brassua), part of, being lots 1 to 31, inclusive, also lots 35, 37, 38, 39, 40, 41, 42, 43, 44, 45, 46, 47, 48, 49, 50, 51, 52, 53, 54, 55, 58, 59, 60, 61, 62, 63 and 64, according to a sur- vey and plan of said township made and returned to the Land Office of the State of Maine by William R. Flint, et als, in 1840. Said lots are reputed to be owned by the estate of J. Manches- ter Haynes and contain twenty thousand eight hundred forty- three acres, more or less	Two hundred fifty dollars and twelve cents	250 12

and 34, a and retu liam R. 1 by E. P	2. 2, N. B. K. P., (Brassua), part of, being lots 32, 33 ccording to a survey and plan of said township made rned to the Land Office of the State of Maine by Wil- Flint, et als, in 1840. Said lots are reputed to be owned . Page and contain one thousand ninety-seven acres, less	Nine dollars and eig
and play Office of Said tow als, in co lic Lot, t	t. 2, N. B. K. P., (Thorndike), according to a survey a of said township made and returned to the Land the State of Maine by John Pierce, et als, in 1845. nship is reputed to be owned by the Coburn heirs, et ommon and undivided, and contains, exclusive of Fub- wenty-two thousand seven hundred sixteen acres, more	Five hundred eleven
K. P.), (VER PLANTATION, (formerly T. No. 4, R. 2, N. B. containing twenty-four thousand four hundred twenty ore or less	Four hundred thirty
K. P.),	WN PLANTATION, (formerly T. No. 5, R. 2, N. B. containing twenty-two thousand forty acres, more or	Three hundred thirt
plan of of the St ship is r and cont	. 2, N. B. K. P., (Forsyth), according to a survey and said township made and returned to the Land Office ate of Maine by John Neal, et al, in 1311-12. Said town- eputed to be owned by the Great Northern Paper Co., tains, exclusive of Public Lot, twenty thousand four six acres, more or less	Two hundred forty-f
that par of sectio to a sur in 1896. the M.	. K. P., part of, being section 9 with the exception of t lying north and east of Carry brook, also that part ns 15 and 21 not included in the Public Lot, according vey and plan of said township made by Lewis Oakes, Said lot and parts of lots are reputed to be owned by G. Shaw Lumber Co., and contain one thousand five forty-six acres, more or less	Twenty-three dollars

rs and eighty-seven cents	9 87
ed eleven dollars and eleven cents	511 11
red thirty-nine dollars and fifty-six cents	439 56
dred thirty dollars and sixty cents	3 30 6 0
red forty-four dollars and eighty-seven cents	244 87
ree dollars and nineteen cents	23 19

98

÷.

1362 Силр. 446

SOMERSET COUNTY WILD LANDS-Continued.

Townships.	Tax.	
"IG W, N. B. K. P., part of, being sections 7, 8, 13, 14, 19, 20, the north half of section 18, north half of section 18, north half of section 12, not including the cottage lots in said section 12; also that part of section 6 not included in the college lots. Said sections are reputed to be owned by the Coburn heirs and contain five thousand two hundred ninety-five acres, more or less	Seventy-nine dollars and forty-five cents	, 79 45
IG W. N. B. K. P., part of, being sections 10, 11, 16, 17, the south half of sections 12 and 18, and that part of section 5 not in- cluded in the cottage lots. Said sections are reputed to be owned by Boston, Lanigan & Haines and contain four thou- sand two hundred forty acres, more or less	Sixty-three dollars and sixty-three cents	63 63
IG W, N. B. K. P., part of, being lot 1 of the cottage lots in said township, according to a survey and plan of said township made by Lewis Oakes, in 1896. Said lot contains seven acres, more or less	Twenty-one cents	21
IG W, N. B. K. P., part of, being lot 2 of the cottage lots, in said township, according to a survey and plan of said township made by Lewis Oakes, in 1896. Said lot contains seven acres, more or less	Twenty-one cents	21
IG W, N. B. K. P., part of, being lot 3 of the cottage lots in said township, according to a survey and plan of said township made by Lewis Oakes, in 1896. Said lot contains seven acres, more or less	Twenty-one cents	21
IG W, N. B. K. P., part of, being lot 4 of the cottage lots in said township, according to a survey and plan of said township made by Lewis Oakes, in 1396. Said lot contains six acres, more or less	Eighteen cents	18
G W, N. B. K. P., part of, being lot 5 of the cottage lots in said township, according to a survey and plan of said township made by Lewis Oakes, in 1396. Said lot contains seven acres, more or less	Twenty-one cents	21

HG W, N. B. K. P., part of, being lot 6 of the cottage lots in said township, according to a survey and plan of said township made by Lewis Oakes, in 1896. Said lot contains six acres, more or less	Eighteen cents	18
IG W, N. B. K. P., part of, being lot 8 of the cottage lots in said township, according to a survey and plan of said township made by Lewis Oakes, in 1896. Said lot contains six acres, more or less	Eighteen cents	18
IG W, N. B. K. P., part of, being lot 23 of the cottage lots in said township, according to a survey and plan of said township made by Lewis Oakes, in 1396. Said lot contains eight acres, more or less	Twenty-four cents	
IG W, N. B. K. P., part of, being lots 7, 9, 11, 13, 15 and 17 of the cottage lots in said township, according to a survey and plan of said township made by Lewis Oakes, in 1896. Said lots are reputed to be owned by E. Milliken and contain forty- two acres, more or less	One dollar and twenty-six cents	1 ² 6
GIG W, N. B. K. P., part of, being lots 19, 21, 25 and 27 of the cottage lots in said township, according to a survey and plan of said township made by Lewis Oakes, in 1896. Said lots are reputed to be owned by the M. G. Shaw Lumber Co., and contain twenty-seven acres, more or less	Eighty-one cents	
GIG W. N. B. K. P., part of, being lots 29, 31, 33, 35, 37, 39, 41 and 43 of the cottage lots in said township, according to a survey and plan of said township m.de by Lewis Oakes, in 1896. Said lots are reputed to be owned by the Coburn heirs, et als, in common and undivided, and contain forty-one acres, more or less		
IG W, N. B. K. P., part of, being a lot of land with buildings thereon in the north part of section 9 in said township, bounded and described as follows: On the west by Carry brook; on the north by the south line of Seboomook, N. B. K. P.; on the east by a cottage lot said to be owned by William Dudley; on the south by Moosehead Lake and Carry brook. Said lot is reputed to be owned by Martin P. Colbath and contains one	One dollar and twenty-six cents	
hundred acres, more or less	Twelve dollars	12 00

Снар, 446

SOMERSET COUNTY WILD LANDS-Continued.

Townships.	Tax.	
BIG W, N. B. K. P., part of, being a cottage lot lying in the extreme northeast part of said Big W, east of and bounded on the west by land said to be owned by Martin P. Colbath and on the east and south by Moosehead Lake. Said lot contains one acre, more or less	Thirty cents	30
LITTLE W, N. B. K. P., in common and undivided, according to a survey and plan of said township made and returned to the Land Office of the State of Maine by Caleb Leavitt, in 1832. Said township is reputed to be owned by E. P. Page, et als, and contains, exclusive of Public Lot, two thousand nine hun- dred twenty acres, more or less	Seventy dollars and eight cents	70 08
T. NO. 1, R. 3, N. B. K. P., (Middlesex Canal Grant), part or, being sections 5, 6, 11, 12, 13, and the north part of section 24 in said township, according to a survey and plan of said township made and returned to the Land Office of the State of Maine by Caleb Leavitt, in 1859. Said sections, known as the Evans Tract, are reputed to be owned, in common and undivided, by Coe & Pingree and contain four thousand one hundred twenty- seven acres, more or less.	Thirty dollars and ninety-five cents	ہ 30 9 5
T. NO. 1, R. 3, N. B. K. P., (Middlesex Canal Grant), part of, being sections 1, 2, 3, 4, 7, 8, that part of section 10 not included in the Public Lot, 13, 14, 15, 16, 17, 19, 20, 21, 22, 23, the south part of section 24, 25, 26, 27, 28, 29, 30, 31, 32, 33, 34, 35 and 36, in said township, according to a survey and plan of said grant made made and returned to the Land Office of the State of Maine by Caleb Leavitt, in 1859. Said sections are reputed to be owned, in common and undivided, by the Sarah J. Bradley estate, et als, and contain seventeen thousand two hundred thirty-six acres. more or less.	One hundred eighty dollars and ninety-eight cents	180 98

T. NO. 2, R. 3, N. B. K. P., (Soldier Town), part of, being lots 1 to 58, inclusive, with the exception of lot 32, a Public Lot, also lots 65, 67, 69, 70, 71, 81 and 93, according to a survey and plan of said township made and returned to the Land Office of the State of Maine by John Webber, in 1833. Said lots are reputed to be owned by Haines & Soper and contain thirteen thousand one hundred fifty-nine acres. more or less	One hundred thirty-eight dollars and seventeen cents	138 17	-
T. NO. 2, R. 3, N. B. K. P., (Soldier Town), part of, being lots 61, 62, 63, 64, 73, 74, 75, 76, 77, 78, 79, 80, 85, 86, 87, 88, 89, 90, 91, 92, 97, 99, 100, 101, 102, 103, 104, 109, 110, 111, 112, 113, 114, 121, 122, 123, 125, 126 and 127, according to a survey and plan of said township made and returned to the Land Office of the State of Maine by John Webber, in 1833. Said lots are reputed to be owned by Haines, Soper & Co., and contain eight thousand four hun- dred three acres, more or less	Eighty-eight dollars and twenty-three cents	8 3 23	
T. NO. 2, R. 3, N. B. K. P., (Soldier Town), part of, being lots 59, 60, 72, 83, 84, 94, 95, 96, 105, 107, 108, 115, 116, 117, 118, 119, 120, 128, 129, 130, 131 and 132, according to a survey and plan of said township made and returned to the Land Office of the State of Maine by John Webber, in 1333, Said lots are reputed to be owned by F. W. Goodwin, et als, and contain four thousand three hundred ninety-three acres, more or less	Forty-six dollars and thirteen cents	46 13	STATE, TAX
T. NO. 2, R. 3, N. B. K. P., (Soldier Town), part of, being lot 82, in common and undivided, according to a survey and plan of said township made and returned to the Land Office of the State of Maine by John Webber, in 1833. Said lot contains two hundred acres, more or less	Two dollars and ten cents	2 10	×
T. NO. 2. R. 3, N. B. K. P., (Soldier Town), part of, being lot 98 in said township, according to a survey and plan of said town- ship made and returned to the Land Office of the State of Maine by John Webber, in 1833. Said lot contains one hundred ninety-three acres, more or less	Two dollars and three cents	2 03	
T. NO. 2. R. 3. N. B. K. P., (Soldier Town), part of, being lot 106, according to a survey and plan of said township made and returned to the Land Office of the State of Maine by John Webber, in 1833. Said lot contains two hundred acres, more or less	Two dollars and ten cents	2 10	

31

H



-34

1366 Снар. 446

SOMERSET COUNTY WILD LANDS-Continued.

Townships.	Tax.	
T. NO. 3. R. 5. N. B. K. P., (Alder Brook), part of, being the east half of said township, in common and undivided, according to a survey and plan of said township made and returned to the Land Office of the State of Maine by D. Barker, in 1844. Said east half is reputed to be owned by John Cassidy, et al, and contains, exclusive of Public Lot, ten thousand nine hundred sixty acres, more or less	One hundred thirty-nine dollars and seventy-four cents	139 74
T. NO. 3, R. 3, N. B. K. P., (Alder Brook), part of, being the west half of said township, in common and undivided, according to a survey and plan of said township made and returned to the Land Office of the State of Maine by D. Barker, in 1844. Said west half is reputed to be owned by John Cassidy, et al, and contains, exclusive of Public Lot, eleven thousand six hundred eighty acres, more or less	One hundred forty-eight dollars and ninety-two cents	148 92
T. NO. 4, R. 3, N. B. K. P., (Bald Mountain), in common and un- divided, according to a survey and plan of said township made and returned to the Land Office of the State of Maine by John Neal, et al, in 1811-12. Said township is reputed to be owned by the H. F. Eaton heirs, et als, and contains, exclusive of Public Lot, twenty-two thousand forty acres, more or less	Two hundred thirty-one dollars and forty-two cents	231 42
T. NO. 5, R. 3. N. B. K. P., (Sandy Bay), being the entire town- ship with the exception of lots 1, range 4; 4, 5 and 6, range 9; 4, 5, 6 and 7, range 10; 4, 5 and 6, range 11; 5 and 6, range 12; also a lot in the extreme northwest corner of said township on the Canada road. Said township, with the exceptions noted, is reputed to be owned by the estate of J. Manchester Haynes and contains, exclusive of Public Lot, fifteen thousand seven hundred twenty-three acres, more or less	Two hundred thirty-five dollars and eighty-four cents	235 84
T. NO. 5, R. 3, N. B. K. P., (Sandy Bay), part of, being lot 1, range 4, in said township. Said lot contains one hundred acres, more or less	One dollar and fifty cents	1 50

T. NO. 5, R. 3, N. B. K. P., (Sandy Bay), part of, being lot 4, range 9, in said township. Said lot contains one hundred acres, more or less	One dollar and fifty cents
T. NO. 5, R. 3, N. B. K. P., (Sandy Bay), part of, being lot 5, range 9, in said township. Said lot contains one hundred acres, more or less	One dollar and fifty cents
T. NO. 5, R. 3, N. B. K. P., (Sandy Bay), part of, being lot 6, range 9, in said township. Said lot contains one hundred acres, more or less	One dollar and fifty cents
T. NO. 5, R. 3, N. B. K. P., (Sandy Bay), part of, being lot 4, range 10, in said township. Said lot contains one hundred acres, more or less	One dollar and fifty cents
T. NO. 5, R. 3, N. B. K. P., (Sandy Bay), part of, being lot 5, range 10, in said township. Said lot contains one hundred acres, more or less	One dollar and fifty cents
T. NO. 5, R. 3, N. B. K. P., (Sandy Bay), part of, being lot 6, range 10, in said township. Said lot contains one hundred acres, more or less	One dollar and fifty cents
T. NO. 5, R. 3, N. B. K. P., (Sandy Bay), part of, being lot 7, range 10, in said township. Said lot contains one hundred acres, more or less	One dollar and fifty cents
T. NO. 5, R. 3, N. B. K. P., (Sandy Bay), part of, being lot 4, range 11, in said township. Said lot contains one hundred acres, more or less	One dollar and fifty cents
T. NO. 5, R. 3, N. B. K. P., (Sandy Bay), part of, being lot 5, range 11, in said township. Said lot contains one hundred acres, more or less	One dollar and fifty cents
T. NO. 5, B. 3, N. B. K. P., (Sandy Bay), part of, being lot 6, range 11, in said township. Said lot contains one hundred acres, more or less	One dollar and fifty cents
T. NO. 5, R. 3, N. B. K. P., (Sandy Bay), part of, being lot 5, range 12, in said township. Said lot contains one hundred acres, more or less	One dollar and fifty cents

.

-

1 50

1 50

1 50

1 50

1 50

1 50

1 50

1 50

1 50

1 50

1 50

1367 Chap. 446

SOMERSET COUNTY WILD LANDS-Continued.

Tax.	
One dollar and fifty cents	1 50
One dollar and thirty-two cents	1 32
One hundred ninety-eight dollars and thirty-five cents	19 8 3 5
Two hundred sixty-four dollars and forty-seven cents	264 47
	330 00
	One dollar and fifty cents One dollar and thirty-two cents One hundred ninety-eight dollars and thirty-five cents

- T. NO. 3, R. 4, N. B. K. P., (Hammond). in common and undivided, according to a survey and plan of said township made and returned to the Land Office of the State of Maine by John Neal, et al. in 1811-12. Said township is reputed to be owned by John Cassidy, et als. and contains, exclusive of Public Lot, twentytwo thousand forty acres, more or less.....
- T. NO. 4, R. 4, N. B. K. P., (Prentiss), according to a survey and plan of said township made and returned to the Land Office of the State of Maine by John Neal, et al. in 1811-12. Said township is reputed to be owned by the Great Northern Paper Co., and contains, exclusive of Public Lot, seventeen thousand six hundred sixty-one acres, more or less......
- T. NO. 5, R. 4, N. B. K. P. Said township is reputed to be owned by Charles W. Mullen and contains three thousand six hundred acres, more or less
- T. NO. 3, R. 5, N. B. K. P., (Dole Brook), in common and undivided, according to a survey and plan of said township made and returned to the Land Office of the State of Maine by John Neal, et al. in 1811-12. Said township is reputed to be owned by the Great Northern Paper Co., et al, and contains, exclusive of Public Lot, twenty-two thousand forty acres, more or less....
- T. NO. 4. R. 5. N. B. K. P., in common and undivided, according to a survey and plan of said township made and returned to the Land Office of the State of Maine by John Neal, et al, in 1811-12. Said township is reputed to be owned by Charles K. Holden, et als, and contains, exclusive of Public Lot, fifteen thousand four hundred ninety-two acres, more or less......

Two hundred ninety-seven dollars and fifty-four cents	297	54
Two hundred eleven dollars and ninety-two cents	211 9	92
Seventy dollars and twenty cents	70 :	20
Two hundred sixty-four dollars and forty-eight cents	264 -	48
Three hundred two dollars and eight cents	302 (8
•		
 One hundred forty-two dollars and four cents	142	04

1370Снар. 446

.

SOMERSET COUNTY WILD LANDS-Continued.

SOMERSET COUNTY WILD LANDS-Continued.		
Townships.	Tax.	
T. NO. 5, R. 16, W. E. L. S., part of, being the east half of said township, in common and undivided, according to a survey and plan of said township made and returned to the Land Office of the State of Maine by Daniel Barker, in 1862. Said east half is reputed to be owned by the Great Northern Paper Co., et als, and contains, exclusive of Public Lot, ten thousand eight hundred thirty-three acres, more or less	One hundred five dollars and sixty-two cents	105 62
T. NO. 5. R. 16, W. E. L. S., part of, being the west half of said township, in common and undivided, according to a survey and plan of said township made and returned to the Land Office of the State of Maine by Daniel Barker, in 1862. Said west half is reputed to be owned by the estate of George and the heirs of I. Stetson and contains, exclusive of Public Lot, ten thousand eight hundred thirty-two acres, more or less	One hundred five dollars and sixty-one cents	105 6 1
T. NO. 6, R. 16, W. E. L. S., part of, being the southeast quarter of said township, in common and undivided, according to a survey and plan of said township made and returned to the Land Office of the State of Maine by Daniel Barker, in 1862. Said quarter is reputed to be owned by Charles W. Mullen, et als, and contains, exclusive of Public Lot, five thousand seven hundred twenty-three acres, more or less	Fifty-one dollars and fifty-one cents	51 51
T. NO. 6, R. 16, W. E. L. S., part of, being the west half and the northeast quarter, in common and undivided, according to a survey and plan of said township made and returned to the Land Office of the State of Maine by Daniel Barker, in 1862. Said west half and northeast quarter are reputed to be owned by the estate of George and heirs of I. Stetson, et als, and contain, exclusive of Public Lot, seventeen thousand one hun- dred seventy acres, more or less	One hundred sixty-seven dollars and forty-one cents	167 41

- T. NO. 7, R. 16, W. E. L. S., in common and undivided, according to a survey and plan of said township made and returned to the Land Office of the State of Maine by William P. Parrott, in 1841. Said township is reputed to be owned by the S. H. Blake estate, et als, and contains, exclusive of Public Lot, twenty-three thousand seven hundred forty-five acres, more or less_______
- T. NO. 9, R. 16, W. E. L. S., according to a survey and plan of said township made and returned to the Land Office of the State of Maine by Isaac S. Small, et al, in 1850. Said township is reputed to be owned by the estate of George and heirs of I. Stetson and contains, exclusive of Public Lot, twenty-three thousand five hundred forty-two acres, more or less______
- T. NO. 10, R. 16, W. E. L. S., in common and undivided, according to a survey and plan of said township made and returned to the Land Office of the State of Maine by Isaac S. Small, et al, in 1850. Said township is reputed to be owned by D. Pingree, et als, and contains exclusive of Public Lot, twenty-two thousand three hundred sixty-six acres, more or less--------
- T. NO. 4, R. 17, W. E. L. S., according to a survey and plan of said township made and returned to the Land Office of the State of Maine by Zebulon Bradley, et al, in 1833. Said township is reputed to be owned by the Great Northern Paper Co., and contains, exclusive of Public Lot, twenty-two thousand four hundred sixty-five acres, more or less______
- T. NO. 5, R. 17, W. E. L. S., in common and undivided, according to a survey and plan of said township made and returned to the Land Office of the State of Maine by Daniel Barker, in 1862. Said township is reputed to be owned by the Great Northern Paper Co., et als, and contains, exclusive of Public Lot, twenty-one thousand fifty-six acres, more or less--------

Two hundred thirteen dollars and seventy-one cents	213 71
Two hundred eight dollars and six cents	208 06
Two hundred eleven dollars and eighty-eight cents	211 88
Two hundred one dollars and twenty-nine cents	201 29
Two hundred sixty-nine dollars and fifty-eight cents	269 58
Two hundred twenty-one dollars and eight cents	221 08

STATE TAX.

1371 Спар. 446

H.

STATE TAX.

SOMERSET COUNTY WILD LANDS-Continued.

Townships.	Tax.	
T. NO. 6, R. 17, W. E. L. S., part of, being the north half of said township, according to a survey and plan of said township made and returned to the Land Office of the State of Maine by Daniel Barker, in 1862. Said north half is reputed to be owned by the Great Northern Paper Co., and contains, exclusive of Public Lot, eleven thousand two hundred forty-one acres, more or less	One hundred one dollars and seventeen cents	101 17
T. NO. 6. R. 17, W. E. L. S., part of, being the south half of said township, in common and undivided, with the exception of a 1,545-acre tract of land lying in the northeast part of said south half, according to a survey and plan of said township made and returned to the Land Office of the State of Maine by Daniel Barker, in 1862. Said south half is reputed to be owned by A. A. & E. C. Burleigh, et als, and contains, exclusive of Public Lot, nine thousand six hundred ninety-six acres, more or less	One hundred one dollars and eighty-one cents	101 51
T. NO. 6. R. 17, W. E. L. S., part of, being a tract of land lying in the northeast part of the south half of said township, accord- ing to a survey and plan of said township made and returned to the Land Office of the State of Maine by Daniel Barker, in 1862. Said tract is reputed to be owned by the Great Northern Paper Co., and contains one thousand five hundred forty-five acres, more or less	Sixteen dollars and twenty-two cents	16 22
T. NO. 7, R. 17, W. E. L. S., in common and undivided, according to a survey and plan of said township made and returned to the Land Office of the State of Maine by Isaac S. Small, et al, in 1850. Said township is reputed to be owned by the H. E. Prentiss estate, et als, and contains, exclusive of Public Lot, twenty-two thousand eight hundred sixty-six acres. more or less	Two hundred seventy-four dollars and forty cents	2 74 4 0

		6
T. NO. 8, R. 17, W. E. L. S., according to a survey and plan of said township made and returned to the Land Office of the State of Maine by Isaac S. Small, et al., in 1850. Said township is re- puted to be owned by the estate of George and beirs of 1. Stet- son and contains, exclusive of Public Lot, twenty-one thousand one hundred sixty-five acres, more or less	One hundred ninety dollars and forty-eight cents	190 48
T. NO. 9, R. 17, W. E. L. S., in common and undivided, according to a survey and plan of said township made and returned to the Land Office of the State of Maine by Isaac S. Small, et al, in 1850. Said township is reputed to be owned by the H. F. Eaton estate, et als, and contains, exclusive of Public Lot, twenty-three thousand two hundred ninety-six acres, more or less	One hundred ninety-two dollars and twenty cents	192 20
T. NO. 10. R. 17, W. E. L. S., (Big 10), part of, being the entire town- ship, with the exception of a tract of land three miles square in the southeast corner of said township, as surveyed and set off from said township by W. D. Dana, in 1863, and recorded in the State of Maine Land Office. Said township, with the exception noted, was surveyed and a plan of same returned to the Land Office of the State of Maine by Isaac S. Small, et al. in 1850, and contains, with the exception noted, and exclusive of Public Lot, twenty-six thousand five hundred ninety-six acres, more or less	Two hundred nineteen dollars and forty-five cents	219 45
T. NO. 10, R. 17, W. E. L. S. (Big 10), part of, being a tract of land known as the Waterville College Grant, three miles square in the southeast corner of said township, according to a survey and plan of said tract made and returned to the Land Office of the State of Maine by W. D. Dana, in 1863. Said tract is reputed to be owned by Rosalie Waterman and contains five thousand seven hundred sixty acres, more or less	Fifty-one dollars and eighty-five cents	51 85
T. NO. 4, R. 18, W. E. L. S., (Comstock), according to a survey and plan of said township made and returned to the Land Office of the State of Maine by Zebulon Bradley, et al, in 1833. Said township is reputed to be owned by the Great Northern Paper Co., and contains, exclusive of Public Lot, twenty-six thousand three hundred seventy-nine acres, more or less	Three hundred sixteen dollars and fifty-five cents	316 5-

STATE TAX.

1373 Снар. 446

1374 Снар. 446

SOMERSET COUNTY WILD LANDS-Concluded.

		1
Townships.	Tax.	
T. NO. 5, R. 13, W. E. L. S., according to a survey and plan of said township made and returned to the Land Office of the State of Maine by Isaac S. Small, et al, in 1850. Said township is re- puted to be owned by the Great Northern Paper Co., and con- tains, exclusive of Public Lot, twenty-one thousand three hun- dred fifty-five acres, more or less	Two hundred eight dollars and twenty-four cents	208 24
T. NO. 6, R. 13, W. E. L. S., in common and undivided, according to a survey and plan of said township made and returned to the Land Office of the State of Maine by Isaac S. Small, et al, in 1850. Said township is reputed to be owned by Charles W. Mullen, et als, and contains, exclusive of Public Lot, twenty- two thousand six hundred ninety-one acres, more or less	Two hundred thirty-eight dollars and thirty cents	238 30
T. NO. 7, R. 18, W. E. L. S., in common and undivided, according to a survey and plan of said township made and returned to the Land Office of the State of Maine by Isaac S. Small, in 1850. Said township is reputed to be owned by James Adams, et als, and contains, exclusive of Public Lot, twenty-three thousand three hundred forty-three acres, more or less	Two hundred twenty-seven dollars and sixty cents	227 60
T. NO. 8, R. 18, W. E. L. S., in common and undivided, according to a survey and plan of said township made and returned to the Land Office of the State of Maine by Isaac S. Small, et al, in 1854. Said township is reputed to be owned by the American Realty Co., et al, and contains, exclusive of Public Lot, twenty- two thousand eight hundred eighty-three acres, more or less	One hundred eighty-eight dollars and seventy-eight cents	188 73
T. NO. 9, R. 18, W. E. L. S., in common and undivided, according to a survey and plan of said township made and returned to the Land Office of the State of Maine by Isaac S. Small, in 1850. Said township is reputed to be owned by the American Realty Co., et als, and contains, exclusive of Public Lot, fourteen thou- said nine hundred fifty-three acres, more or less	One hundred twelve dollars and fifteen cents	112 15

T. NO. 5, R. 19, W. E. L. S., in common and undivided, according to a survey and plan of said township made and returned to the Land Office of the State of Maine by Isaac S. Small, in 1850. Said township is reputed to be owned by the Great Northern Paper Co., et als, and contains, exclusive of Public Lot, fifteen thousand nine hundred seventy-four acres, more or less	One hundred fifty-five dollars and seventy-five cents	155 75
T. NO. 6, R. 19, W. E. L. S., (Big 6), according to a survey and plan of said township made and returned to the Land Office of the State of Maine by Isaac S. Small, et al, in 1850. Said township is reputed to be owned by G. F. Underwood and contains, ex- clusive of Public Lot, twenty-five thousand eight hundred sev- enty-nine acres, more or less	Two hundred thirty-two dollars and ninety-one cents	232 91
T. NO. 7, R. 19, W. E. L. S., according to a survey and plan of said township made and returned to the Land Office of the State of Maine by Isaac S. Small, in 1850. Said township is reputed to be owned by the S. H. Blake estate and contains, exclusive of Public Lot, twenty-three thousand one hundred ninety-five acres, more or less	Two hundred eight dollars and seventy-five cents	208 7 5
T. NO. 3, R. 19, W. E. L. S., in common and undivided, according to a survey and plan of said township made and returned to the Land Office of the State of Maine by Isaac S. Small, et al, in 1850. Said township is reputed to be owned by S. R. Prentiss, et als, and contains, exclusive of Public Lot, ten thousand two hundred ninety-three acres, more or less	Ninety-two dollars and sixty-four cents	92 64
T. NO. 5, R. 20, W. E. L. S., according to a survey and plan of said township made and returned to the Land Office of the State of Maine by Isaac S. Small, in 1850. Said township is reputed to be owned by the Great Northern Paper Co., and contains, ex- clusive of Public Lot, twenty thousand nine hundred sixty acres, more or less	One hundred eighty-eight dollars and sixty-four cents	188 64
Total	Twenty-one thousand five hundred seventy-one dollars and six cents	\$21,571 06

.

I.

Tax. Townships. No. 2, R. 3, B. K. P., E. K. R. Six dollars and ninety cents_____ \$6.90 10 15 No. 2. R. 4. B. K. P., E. K. R. Ten dollars and fifteen cents-----No. 1, R. 5, B. K. P., E. K. R. Sixteen dollars and sixty cents_____ 16 60 Thirteen dollars 13 00 No. 2, R. 5, B. K. P., E. K. R. Six dollars and forty cents_____ 6 40 No. 1, R. 6, B, K. P., E, K. R. No. 2, R. 3, B. K. P., W. K. R. Eight dollars and sixty-seven cents------8 67 No. 1, R. 4, B. K. P., W. K. R. Ten dollars and sixty cents_____ 10 60 No. 2, R. 4, B. K. P., W. K. R. Eight dollars and sixty-six cents_____ 8 66 No. 3, R. 4, B. K. P., W. K. R. Nine dollars and forty-two cents_____ 9 42 No. 2, R. 5, B. K. P., W. K. R. Nine dollars and thirty-six cents_____ 9 36 No. 3, R. 5, B. K. P., W. K. R. Seventeen dollars and twenty-eight cents_____ 17 28No. 4, R. 5, B. K. P., W. K. R. Six dollars and fifty cents_____ 6 50 No. 1, R. 6, B. K. P., W. K. R. Seven dollars and sixty-five cents_____ 7 65 Eleven dollars and fifty-five cents_____ No. 2, R. 6, B. K. P., W. K. R. 11 55 No. 3, R. 6, B. K. P., W. K. R. Twelve dollars and twenty-five cents-----12 25 No. 4, R. 6, B. K. P., W. K. R. Seven dollars and twenty-two cents_____ 7 22 No. 5, R. 6, B. K. P., W. K. R. Ten dollars and twelve cents_____ 10 12 No. 1, R. 7, B. K P., W. K. R. Seven dollars and twenty-two cents_____ 7 22

SOMERSET COUNTY PUBLIC LANDS.

	· · · · · · · · · · · · · · · · · · ·		1
	No. 2, R. 7, B. K. P., W. K. R	Eleven dollars and fifty-seven cents	11 57
	No. 3, R. 7, B. K. P., W. K. R	Thirteen dollars	13 00
	No. 4, R. 7, B. K. P., W. K. R.	Six dollars and sixty-five cents	6 65
8	No. 5, R. 7, B. K. P., W. K. R.	Four dollars and ninety-five cents	4 95
V	No. 6, R. 7, B. K. P., W. K. R.	Eight dollars and sixty-seven cents	8 67
	No. 1, R. 1, N. B. K. P	Seven dollars and eighteen cents	7 18
	No. 1, R. 1, N. B. K. P., Rockwood Strip	Two dollars and seventy-two cents	2 72
	No. 2, R. 1, N. B. K. P., Rockwood Strip	Three dollars and ninety-five cents	395
	No. 2, R. 1, N. B. K. P	Twenty-one dollars and thirty-eight cents	21 38
	No. 3, R. 1, N. B. K. P	Fourteen dollars and twenty-seven cents	14 27
	No. 5, R. 1, N. B. K. P	Eighteen dollars and seventy-five cents	18 75
	No. 6, R. 1, N. B. K. P	Nine dollars	9 00
	No. 1, R. 2, N. B. K. P	Thirteen dollars and fifty-two cents	13 52
	No. 2, R. 2, N. B. K. P	Ten dollars and fifty cents	10 50
	No. 3, R. 2, N. B. K. P	Twenty dollars and eighteen cents	20 18
	No. 6, R. 2, N. B. K. P	Ten dollars and fifty cents	10 50
	Little W, R. 3, N. B. K. P	Three dollars and forty cents	3 40
	Big W, R. 3, N. B. K. P	Six dollars and fifty cents	6 50
	No. 1, R. 3, N. B. K. P	Seven dollars and twenty-one cents	7 21
	No. 2, R. 3, N. B. K. P	Eight dollars and sixty-five cents	865
	No. 3, R. 3, N. B. K. P	Ten dollars and eighty cents	10 80
	No. 4, R. 3, N. B. K. P	Nine dollars	9 0 0

SOMERSET COUNTY PUBLIC LANDS-Concluded.

Townships.	Tax.
No. 5, R. 3, N. B. K. P	Thirteen dollars
Seboomook, R. 4, N. B. K. P	Seven dollars and twenty cents
No. 1, R. 4, N. B. K. P	Ten dollars and ten cents
No. 2, R. 4, N. B. K. P	Ten dollars and ten cents
No. 3, R. 4, N. B. K. P	Eleven dollars and fifty-five cents
No. 4, R. 4, N. B. K. P	Seven dollars and five cents
No. 5, R. 4, N. B. K. P	Two dollars and eighty-two cents
No. 3, R. 5, N. B. K. P	Ten dollars and fifty-two cents
No. 4, R. 5, N. B. K. P	Twelve dollars and sixty-five cents
No. 4, R. 16, W. E. L. S	Six dollars and sixty-seven cents
No. 5, R. 16, W. E. L. S	Eight dollars and twenty-eight cents
No. 6, R. 16, W. E. L. S.	Eight dollars and twenty-eight cents
No. 7, R. 16, W. E. L. S	Seven dollars and fifty-two cents
No. 8, R. 16, W. E. L. S	Seven dollars and fifty-two cents
No. 9, R. 16, W. E. L. S	Seven dollars and fifty-two cents
No. 10, R. 16, W. E. L. S	Seven dollars and fifty-two cents
No. 4, R. 17, W. E. L. S.	Ten dollars and fifty-five cents
No. 5, R. 17, W. E. L. S.	Nine dollars

No. 6, R. 17, W. E. L. S	Eight dollars and twenty-eight cents	8 28
No. 7, R. 17, W. E. L. S	Ten dollars and fifty-two cents	10 52
No. 8, R. 17, W. E. L. S	Seven dollars and fifty-two cents	7 52
No. 9, R. 17, W. E. L. S.	Six dollars and seventy-seven cents	6 77
No. 10, R. 17, W. E. L. S	Six dollars and seventy-seven cents	6 77
No. 4, R. 18, W. E. L. S	Ten dollars and fifty-two cents	10 52
No. 5, R. 18, W. E. L. S	Eight dollars and twenty-five cents	8 25
No. 6, R. 18, W. E. L. S	Nine dollars and two cents	9 02
No. 7, R. 18, W. E. L. S	Eight dollars and twenty-eight cents	8 28
No. 8, R. 18, W. E. L. S.	Six dollars and seventy-eight cents	6 78
No. 9, R. 18, W. E. L. S	Four dollars and eighteen cents	4 18
No. 5, R. 19, W. E. L. S.	Six dollars and ten cents	6 10
No. 6, R. 19, W. E. L. S	Seven dollars and fifty-two cents	7 52
No. 7, R. 19, W. E. L. S	Seven dollars and fifty-two cents	7 52
No. 8, R. 19, W. E. L. S	Three dollars and seventy-seven cents	3 77
No. 5, R. 20, W. E. L. S	Seven dollars and twenty-two cents	7 22
Total	Six hundred seventy-eight dollars and eighty-seven cents	\$678 87
·		

Towns.	Tax.	
BelfastBelmont	Eight thousand three hundred seventy-four dollars and twenty cents	\$8,374 20 307 87
Brooks	Eight hundred fourteen dollars and seventy-seven cnts	814 77
Burnham	Six hundred ninety-six dollars and seventy-one cents	696 71
Frankfort	Eight hundred ninety-five dollars and twenty-four cents	895 24
Freedom	Four hundred ninety-seven dollars and forty-seven cents	497 47
Islesborough	Two thousand seven hundred forty-one dollars and forty-	0.711 10
Jackson	nine cents Four hundred thirty-one dollars and twenty-seven cents	2,741 49 431 27
Knox	Five hundred seventy-three dollars and fifteen cents	573 15
Liberty	Six hundred fifteen dollars and ninety cents	615 90
Lincolnville	Nine hundred twenty-six dollars and seventy-two cents	926 72
Молгое	Eight hundred fifty-seven dollars and eighty cents	857 80
Montville	Nine hundred twenty dollars	920 00
Morrill	Three hundred sixty-nine dollars and ninety-one cents	369 91
Northport	Nine hundred ninety-five dollars and ninety-two cents	995 92
Palermo	Six hundred thirty-three dollars and six cents	633 06
Prospect	Five hundred twenty dollars and forty-eight cents	520 48
Searsport	Two thousand ninety-two dollars and fifty-three cents	2,092 53

WALDO COUNTY.

.

٠

Searsmont
Stockton Springs
Swanville
Thorndike
Troy
Unity
Waldo
Winterport

Nine hundred ninety dollars and eighty-seven cents	990 87
One thousand four hundred thirty-four dollars and sev- enty-one cents	1,434 71 457 02
Six hundred forty-three dollars and forty-two cents	643 4 2
Eight hundred fifteen dollars and thirty-three cents	815 33
One thousand nine dollars and seventy-six cents	1,009 78
Four hundred thirty-four dollars and fifty cents	434 50
One thousand six hundred ninety-six dollars and ninety- nine cents	1,696 99
Thirty thousand seven hundred forty-seven dollars and nine cents	\$30,747 09

.

WASHINGTON COUNTY.

Towns.	Tax.	
Addison	Five hundred eighty-one dollars and thirteen cents	\$581 13
lexander	One hundred seventy-seven dollars and fifty-seven cents	177 57
Baileyville	Seven hundred one dollars and twenty-four cents	701 24
Baring	Three hundred fifteen dollars and thirty-nine cents	315 39
Beddington	Ninety-three dollars and fourteen cents	93 14
Brookton	One hundred ninety-two dollars and thirty-three cents	192 33
Calais	Seven thousand nine hundred eight dollars and forty-nine	7,908 49
enterville	Cents One hundred sixty dollars and eighty cents	160 8
Charlotte	Two hundred forty-two dollars and ninety-nine cents	242 9.
Cherryfleld	One thousand three hundred eighty-six dollars and thirty	1 000 0
Columbia	nine cents Three hundred nineteen dollars and twenty-four cents	1,386 39 319 24
Columbia Falls	Four hundred fifteen dollars and five cents	415 08
Cooper	One hundred sixty-two dollars and five cents	162 0
Crawford	One hundred two dollars and thirty-two cents	102 32
Cutler	Two hundred sixty-six dollars and thirty cents	266 30
Danforth	Seven hundred twenty-five_dollars and sixty-one cents	725 6
Deblois	Sixty-five dollars and thirty-nine cents	65 3
Dennysville	Four hundred forty-nine dollars and forty-six cents	449 4

East Machias	One thousand two hundred forty-nine dollars and one	1.249 01
Eastport	cent Four thousand nine hundred eighty-seven dollars and	
Edmunds	seven cents Two bundred eighty dollars and thirty-one cents	4,987 07 280 31
Forest City	Thirty-seven dollars and twenty cents	37 20
Harrington	Seven hundred five dollars and fifteen cents	70 5 15
Jonesborough	Three hundred twenty-three dollars and twenty-one cents	32 3 2 1
Jonesport	One thousand four hundred seventy-one dollars and nine	1,471 09
Lubec	Two thousand six hundred seventy-six dollars and eighty-	_,
Machias	three cents Two thousand five hundred forty-eight dollars and twen-	2,676 83
Machiasport	ty-nine cents Five hundred fifty-one dollars and thirty-five cents	2,548 29 551 35
Marion	One hundred eleven dollars and six cents	111 06
Marshfield	One hundred eighty-four dollars and forty-nine cents	184 49
Meddy bemps	Eighty-nine dollars and sixty-eight cents	89 63
Milbridge	One thousand three hundred twenty-seven dollars and	1 000 00
Northfield	eighty-eight cents One hundred twenty-nine dollars and fifty-four cents	1,327 83 129 54
Pembroke	One thousand twenty-five dollars and fifty-eight cents	1,025 58
Perry	Five hundred forty-nine dollars and ninety cents	549 90
Princeton	Seven hundred seventy-seven dollars and fifty-three cents	77 7 53
Robbinston	Four hundred forty-seven dollars and ninety-one cents	447 91
Roque Bluffs	Ninety-three dollars and twenty cents	93 20
Steuben	Five hundred forty-two dollars and forty-four cents	542 44
Talmadge	One hundred seventy-seven dollars and forty-one cents	177 41

WASHINGTON COUNTY-Concluded.

Towns.	Tax.	
Topsfield	Two hundred eighty-eight dollars and thirty cents	288 30
Trescott	One hundred seventy-nine dollars and thirty-one cents	179 31
Vanceboro	Four hundred eighty-four dollars and sixty-five cents	48 4 65
Waite	Seventy-four dollars and sixty-two cents	74 62
Wesley	One hundred thirty-nine dollars and forty-six cents	139 46
Whiting	Three hundred three dollars and forty-six cents	303 46
Whitneyville	One hundred sixty-six dollars and four cents	1 66 0 4
Total	Thirty-six thousand one hundred eighty-six dollars and eighty-six cents	\$36, 186 8 6

WASHINGTON COUNTY WILD LANDS.		
Townships.	Tax.	
T. NO. 13, EAST DIVISION, part of, being the entire township with the exception of lots 120 and 122, according to a survey and plan of said township made by James Peters, in 1799, and recorded in the Washington County Registry of Deeds. Said township, with the exceptions noted, is reputed to be owned by J. T. Giles and contains, exclusive of Public Lot, twenty- one thousand seven hundred sixty acres, more or less	One hundred fourteen dollars and twenty-four cents	\$114 24
C. NO. 15, EAST DIVISION, part of, being lot 120, according to a survey and plan of said township made by H. R. Taylor. Said lot is reputed to be owned by the Fred Ellsmore estate and contains one hundred sixty acres, more or less	Eighty-four cents	84
C. NO. 18, EAST DIVISION, part of, being lot 122, according to a survey and plan of said township made by H. R. Taylor. Said lot is reputed to be owned by F. O. Ellsmore and contains one hundred sixty acres, more or less	Eighty-four cents	84
NO. 19, EAST DIVISION, in common and undivided, according to a survey and plan of said township made and returned to the Land Office of the Commonwealth of Massachusetts by Rufus Putnam, in 1786. Said township is reputed to be owned by George E. Burrall, et als, and contains, exclusive of Public Lot, twenty-two thousand eighty acres, more or less	One hundred forty-nine dollars and four cents	149 04
C. NO. 26, EAST DIVISION, in common and undivided, according to a survey and plan of said township made by H. K. Taylor. Said township is reputed to be owned by E. J. Murch, et als, and contains, exclusive of Public Lot, twenty-one thousand seven hundred sixty acres, more or less	One hundred ninety-five dollars and eighty-four cents	195 8 4

STATE TAX.

1385 Снар. 446

WASHINGTON COUNTY WILD LANDS-Continued.

Townships.	Tax.	
T. NO. 27, EAST DIVISION, part of, in common and undivided, being lots 1, 2, 3, 4, 5, 6, 7, 8, 9, 10, 11, 12, 13, 14, 15, 16, 17, 18, 19, 20, 21, 22, 23, 24, 25, 26, 27, 28, 29, 30, 31, 32, 33, 34, 35, 36, 42, 43, 44 and 45, in the south part of said township, according to a sur- vey and plan of said township made by John Gardner and Addison Dodge, in 1835. Said lots are reputed to be owned by Mrs. E. B. Talbot, et al, and contain six thousand four hun- dred acres, more or less	Sixty-seven dollars and twenty cents	67 2 0
T. NO. 27, EAST DIVISION, part of, being lots 37, 38, 39, 40, 41, 46, 47, 48, 49, 50, 51, 52, 53, 54, 55, 56, 57, 58, 61, 62, 63, 64, 65, 66, 67, 68, 69, 70, 71, 72, 73, 74, 75, 76, 77, 78, 79, 80, 81, 82, 83, 89, 90, and all the land lying between the north line of lots 89 and 90 and the shore of Big Lake; also lot 1 in the tier of lots lying west of Big Lake, in the northwest part of said township, according to a survey and plan of said township made by John Gardner and Addison Dodge, in 1835. Said lots are reputed to be owned by H. F. Eaton & Sons and contain eight thousand four hundred forty acres, more or less	Eighty-eight dollars and sixty-two cents	88 62
T. NO. 27, EAST DIVISION, part of, being lots 2, 3, 4, 5 and 6, in the north part of said township and lying west of Big Lake, according to a survey and plan of said township made by John Gardner and Addison Dodge, in 1835. Said lots are reputed to be owned by Edward L. Pickard and contain three thousand eight hundred acres, more or less	Thirty-nine dollars and ninety cents	3 9 90
T. NO. 18, MIDDLE DIVISION, according to a survey and plan of said township made and returned to the Land Office of the Commonwealth of Massachusetts by Rufus Putnam, in 1786. Said township is reputed to be owned by Joseph A. Coffin and contains, exclusive of Public Lot, twenty-two thousand eighty acres, more or less	Ninety-nine dollars and thirty-six cents	

. .

T. NO. 19, MIDDLE DIVISION, part of, being a strip of land in the southeast quarter of said township, bounded and described as follows: On the east by the west line of the town of Center- ville; on the north, west and south by land said to be owned by E. P. Grimes. Said strip is reputed to be owned by W. P. Magee and contains two hundred thirty-three acres, more or less	One dollar and fifty-seven cents	1 67
T. NO. 19, MIDDLE DIVISION, part of, being a tract of land in the southeast quarter of said township, bounded and described as follows: On the north by land said to be owned by A, & R. Loggie: on the east by the west line of the towns of Northfield and Centerville and by land said to be owned by W. P. Magee: on the south by the north line of Columbia Falls; on the west by land said to be owned by E. W. Bailey; by land said to be owned by Frank L. Robinson; and by land said to be owned by Bailey & Curtis. Said tract is reputed to be owned by E. P. Grimes and contains nine hundred twenty-seven acres, more or less	Six dollars and twenty-six cents	6 26
T. NO. 19, MIDDLE DIVISION, part of, being a tract of land in the southeast quarter of said township, bounded and described as follows: On the north, east and south by land said to be owned by E. P. Grimes; on the west by land said to be owned by Frank L. Robinson. Said tract is reputed to be owned by Bailey & Curtis and contains one hundred ninety acres, more or less	One dollar and twenty-eight cents	1 23

STATE TAX.

11

٢

1387 Снар. 446

STATE TAX.

WASHINGTON COUNTY WILD LANDS-Continued.

 Townships.
 Tax.

 7. NO. 19, MIDDLE DIVISION, part of, being a tract of land in the southeast part of said township, bounded and described as follows: Beginning on the north line of Columbia Falls on, the cast line of land said to be owned by A. L. Stewart & Son; thence north along said Stewart's line to the south line of land said to be owned by A. L. Stewart & Son; thence east along shid contribution to the east line of said Crandon; thence east along shid conth line to the west line, south line of crandon to the east line of said Crandon; thence east along shid point be worked by A. K. Stewart & Son; the west there east along shid couth line to the west line, so the north line of land said to be owned by A. K. Stewart & Son; the west shine of said E. P. Grimes, Balley, & Curtis and B. P. Grimes, to the north line of said balley and along the north line of land said to be owned by F. W. Balley; thence west along the solutian falls; thence west along said contains, exclusive of Public Lot, two thousand seven hundred thirty-two acres, more of less.
 Sixteen dollars and seventy-six cents.
 16 76

 T. NO. 19, MIDDLE DIVISION, part of, being a lot in the southest of the cast did to be owned by Fank L. Roblinson; on the cast by land said to be owned by Fank L. Roblinson; on the south by the north line of the town of Columbia falls; thence week by Fank L. Roblinson; on the south by the north line of the town of Columbia falls to be owned by F. P. Grimes; on the south by the north line of the town of Columbia falls; thence week by A. W. Tablet and contains one hundred to be owned by F. W. Balley and contains one hundred to be owned by F. W. Balley and contains one hundred to be owned by F. W. Balley and contains one hundred to be owned by F. W. Balley and contains one hundred to be owned by F. W. Balley and contains one hundred to be owned by F. W. Balley and contains one hundred s

- T. NO. 19, MIDDLE DIVISION, part of, being a lot near the center of said townsnip, bounded and described as follows: On nen north by land said to be owned by A. L. Stewart & Son and by land said to be owned by A. & R. Loggie: on the east by land said to be owned by A. & R. Loggie and by land said to be owned by Frank L. Robinson; on the south by land said to be owned by Frank L. Robinson and by land said to be owned by A. L. Stewart & Son; on the west by land said to be owned by A. L. Stewart & Son. Said lot is reputed to be owned by John H. Crandon and contains one hundred sixty acres, more or less ------
- T. NO. 19, MIDDLE DIVISION, part of, being a tract of land in the west part of said township, bounded and described as foilows: Beginning at the southeast corner of township No. 18, M. D.; thence north along the east line of said T. No. 18, M. D., to the south line of land said to be owned by John Magee, et als; thence east along said south line, one mile, more or less; thence north along the east line of said Magee one mile, more or less; thence west along the north line of said Magee one mile, more or less, to the east line of T. No. 18, M. D.; thence north along said east line of T. No. 18, M. D.; thence north along said east line of T. No. 18, M. D.; thence north along said east line of Ta No. 19, M. D.; thence north along said east line of Ta No. 19, M. D.; thence northeasterly to the north line of said to be conter line of said south line of Tabbutt one mile, more or less; thence northeasterly to the north line of said T. No. 19, M. D.; thence east along said north line of the township to the center line of the township; thence south along the center line of said township; to the north line of the Public Lot; thence south along the west line of said Public Lot; thence south along the west line of said Public Lot; thence south along the west line of said rownship; thence south along said center line to the north line of aland said to be owned by John Crandon; thence by way of the north, west and south lines of said Crandon land to the west line of land said to be owned by John Crandon; thence hy way of the north, west and south lines of columbia Falls and Columbia, to the point begun at. Said described tract is reputed to be owned by A. L. Stewart & Son and contains four thousand six hundred sixty-seven acres, more or less

 One dollar and eight cents
 1 08

 Twenty-one dollars
 21 00

TAX.

STATE

1389 Снар. 446

WASHINGTON COUNTY WILD LANDS-Continued.

Townships.	Tax.	
F. NO. 19, MIDDLE DIVISION, part of, being a section of land about one mile square in the southwest quarter of said town ship, bounded and described as follows: On the north, east and south by land said to be owned by A. L. Stewart & Son; on the west by the east line of T. No. 18, Middle Division. Said described land is reputed to be owned by John Magee and con tains six hundred forty acres, more or less	Two dollars and eighty-eight cents	2 88
T. NO. 19, MIDDLE DIVISION, part of, being a tract of land in the northwest quarter of said township, bounded and described as follows: On the north by the south line of T. No. 25, Middle Division; on the east and south by land said to be owned by A. L. Stewart & Son; on the west by the east line of T. No. 18 Middle Division. Said land is reputed to be owned by Frank P. Tabbutt and contains sixteen hundred acres, more or less	Seven dollars and twenty cents	7 20
T. NO. 19, MIDDLE DIVISION, part of, being a tract of land in the northeast part of said township, bounded and described as follows: Beginning at the southeast corner of T. No. 25, M. D.: thence south along the west line of the town of Northfield to the north line of land said to be owned by E. P. Grimes: thence west along the north line of land said to be owned by Frank L. Robinson to the east line of land said to be owned by John H. Crandon; thence north along the east line of said Crandon to the north line of said Crandon; thence west along the north line of said Crandon; thence west along the north line of said Crandon; thence west along the north line of the Public Lot that lies in the north half of said township; thence by way of the south, east and north line of the Public Lot to the center line of said township; thence north along the center line of said township to the south line of T. No. 25. M. D.: thence east along said south line to the point begun at. Said described land is reputed to be owned by A. & R. Loggie and contains six thousand seven hundred sixty acres, more or less	Thirty dollars and forty-two cents	ч 30 42

A. NO. 24, MIDDLE DIVISION, with the exception of section 26, the northwest quarters of sections 23 and 29 and the northeast and southwest quarters of section 9, according to a survey and plan of said township made by H. R. Taylor. Said township, with the exceptions noted, is reputed to be owned by A. & R. Loggie and contains, exclusive of Public Lot, twenty thousand eight hundred acres, more or less	One hundred twenty-four dollars and eighty cents	124 80
T. NO. 24, MIDDLE DIVISION, part of, being section 26 in said township, the northwest quarters of sections 23 and 29 and the northeast quarter of section 9 in said township, according to a survey and plan of said township made by H. R. Taylor. Zaid described lots are reputed to be owned by E. I. White and contain one thousand one hundred twenty acres, more or less	Six dollars and seventy-two cents	6 7 2
T. NO. 24, MIDDLE DIVISION, part of, being the southwest quar- ter of section 9 in said township, according to a survey and plan of said township made by H. R. Taylor. Said lot is re- puted to be owned by the W. F. Jackson estate and contains one hundred sixty acres, more or less	Ninety-six cents	96
T. NO. 25, MIDDLE DIVISION, in common and undivided, according to a survey and plan of said township made by H. R. Taylor. Said township is reputed to be owned by Charles E. Oak, et als, and contains, exclusive of Public Lot, twenty thousand eight hundred acres, more or less	One hundred forty dollars and forty cents	140 40
T. NO. 29, MIDDLE DIVISION, (Devereaux), in common and un- divided, according to a survey and plan of said township made and returned to the Land Office of the Commonwealth of Mas- sachusetts by Rufus Putnam, in 1786. Said township is reputed to be owned by G. R. Campbell & Co., et als, and contains, exclusive of Public Lot, twenty-two thousand eighty acres, more or less	One hundred eighty-two dollars and sixteen cents	182 16
T. NO. 30, MIDDLE DIVISION, part of, being sections 1, 2, 3, 4, 7, 8, 9, 10, 11, 12, 13, 14, south half of 15, south half of 16, 17, 18, 20, 21, north half of 22, 23, 24, 27, 28, 29, 30, 33, 34, 35 and 36, accord- ing to a survey and plan of said township made by H. R. Tay- lor. Said sections are reputed to be owned by the Machias Lumber Co., and contain seventeen thousand six hundred acres, more or less	One hundred forty-five dollars and twenty cents	145 20

.

WASHINGTON COUNTY WILD LANDS-Continued.

Townships.	Tax.	
T. NO. 30, MIDDLE DIVISION, part of, being sections 5 and 6 in said township, according to a survey and plan of said town- ship made by H. R. Taylor. Said sections are reputed to be owned by W. C. Holway and contain one thousand two hun- dred eighty acres, more or less	Eight dollars and sixty-four cents	8 6 1
T. NO. 30, MIDDLE DIVISION, part of, in common and undivided, being sections 19 and 26, in said township, according to a sur- vey and plan of said township made by H. R. Taylor. Said sections are reputed to be owned by S. M. Holway, et al, and contain one thousand two hundred eighty acres, more or less	Ten dollars and fifty-six cents	10 56
T. NO. 30, MIDDLE DIVISION, part of, being sections 25, 31 and 32, according to a survey and plan of said township made by H. R. Taylor. Said sections are reputed to be owned by the lgnatius Sargent heirs and contain one thousand nine hundred twenty acres, more or less	Fifteen dollars and eighty-four cents	15 84
T. NO. 31, MIDDLE DIVISION, part of, being the west half and the northeast quarter of said township, with the exception of the Day Block, so called, and the Bacon Block, so called, accord- ing to a survey and plan of said township made by H. R. Tay- lor. Said described land is reputed to be owned by the Machias Lumber Co., and contains, exclusive of Public Lot, sixteen thousand one hundred seventy-five acres, more or less	One hundred sixty-nine dollars and eighty-four cents	169 84
T. NO. 31, MIDDLE DIVISION, part of, being the Day Block, so called, the same being a ticket lot in the Slocum Block, so called, bounded and described as follows: On the north, east and west sides by land said to be owned by the Machias Lum- ber Co.; on the south by the north line of the Read Block, so called, according to a survey and plan of said township made by H. R. Taylor. Said lot is reputed to be owned by Mrs. Elias Day and contains one hundred sixty acres, more or less	One dollar and sixty-eight cents	1 63

STATE TAX.

.

 T. NO. 31, MIDDLE DIVISION, part of, being the Bacon lot, so called, lying on both sides of Black's road, in the southwest quarter of said township, and bounded and described as follows: On the north, east and south by land said to be owned by the Machias Lumber Co.; on the west by the east line of T. No. 30, Middle Division, according to a survey and plan of said township made by H. R. Taylor. Said lot is reputed to be owned by W. C. Holway, et als, and contains three hundred five acres, more or less. 	Three dollars and twenty cents	3 20
 T. NO. 31, MIDDLE DIVISION, part of, being the southeast quarter of said township, with the exception of the Lyman Block, so called, according to a survey and plan of said township made by H. R. Taylor. Said described land is reputed to be owned, in common and undivided, by E. B. & D. A. Curtis and contains five thousand one hundred twenty acres, more or less 	Thirty-eight dollars and forty cents	38 40 ⁻
T. NO. 31. MIDDLE DIVISION, part of, being the Lyman Block, so called, according to a survey and plan of said township made by H. R. Taylor. Said described block is reputed to be owned by Bailey & Curtis, in common and undivided, and contains three hundred twenty acres, more or less	Two dollars and forty cents	2 40
T. NO. 36, MIDDLE DIVISION, in common and undivided, according to a survey and plan of said township made and returned to the Land Office of the Commonwealth of Massachusetts by Rufus Putnam, in 1786. Said township is reputed to be owned by the Machias Lumber Co., et al, and contains, exclusive of Public Lot, twenty-two thousand eighty acres, more or less	Two hundred ninety-eight dollars and eight cents	293 08
T. NO. 37, MIDDLE DIVISION, in common and undivided, accord- ing to a survey and plan of said township made and returned to the Land Office of the Commonwealth of Massachusetts in 1786. Said township is reputed to be owned by the Machias Lumber Co., and contains, exclusive of Public Lot, twenty-two thousand eighty acres, more or less	Two hundred thirty-one dollars and eighty-four cents	231 84

STATE TAX.

1393 Снар. 446

н

WASHINGTON COUNTY WILD LANDS-Continued.

Townships.	Tax.	
F. NO. 42, MIDDLE DIVISION, according to a survey and plan of said township made and returned to the Land Office of the Commonwealth of Massachusetts, in 1786. Said township is reputed to be owned by Cornelius Sullivan, et als, and con- tains, exclusive of Public Lot, twenty-two thousand eighty acres, more or less	Three hundred thirty-one dollars and twenty cents	331 20
C. NO. 43, MIDDLE DIVISION, part of, being the east half of said township, according to a survey and plan of said township made by H. R. Taylor. Said east half is reputed to be owned by H. F. Eaton & Sons and contains, exclusive of Public Lot, ten thousand eight hundred eighty acres, more or less	One hundred thirty dollars and fifty-six cents	130 56
C. NO. 43, MIDDLE DIVISION, part of, being the west half of said township, according to a survey and plan of said township made by H. R. Taylor. Said west half is reputed to be owned by the Machias Lumber Co., and contains, exclusive of Public Lot, eleven thousand two hundred acres, more or less	One hundred seventeen dollars and sixty cents	117 60
C. NO. 5, NORTH DIVISION, part of, being sections 13, 14, 15, 16, 17, 18, 19, 20, 21, 22, 23, 24, 25, 26, south half of 27, south half of 28, 29 and 30 in the north half of said township, according to a survey and plan of said township made by H. F. Eaton & Sons and contain seven thousand acres, more or less.	Sixty-eight dollars and twenty-five cents	68 25
2. NO. 5, NORTH DIVISION, part of, being sections 1, 2, 3, north half of section 4, 5, 6, 7, 8, 9, 10, 11, 12, 13, 14, 15, 16, 17 and 18, in the south halfof said township, according to a survey and plan of said township made by H. R. Taylor. Said sections are reputed to be owned by the St. Croix Paper Co., and contain eleven thousand twenty acres, more or less	One hundred seven dollars and forty-five cents	107 45

.

T. NO. 6, NORTH DIVISION, part of, being the entire township with the exception of lots 43, 44, 47, 57, 58, 59, 60, 65, 65, 67 and 63, according to a survey and plan of said township made by H. R. Taylor. Said township, with the exceptions noted, is reputed to be owned by H. F. Eaton & Sons and contains, ex- clusive of Public Lot, sixteen thousand four hundred twenty- nine acres, more or less.	One hundred seventy-two dollars and fifty-one cents	172 51
T. NO. 6, NORTH DIVISION, part of, being lots 43, 44, 47, 57, 58, 59, 60, 64, 65, 66, 67 and 68, according to a survey and plan of said township made by H. R. Taylor. Said lots are reputed to be owned by James Murchie Sons Co., and contain three thou- sand eight hundred forty acres, more or less	Forty dollars and thirty-two cents	40 32
STRIP NORTH OF T. NO. 6, NORTH DIVISION, part of, in common and undivided, being that part of said strip lying northerly and easterly of Grand Lake, according to a survey and plan of said strip made by H. B. Taylor. Said described land is reputed to be owned by J. P. & Charles P. Webber and contains two thousand five hundred forty acres, more or less	Twenty-six dollars and sixty-seven cents	26 67
STRIP NORTH OF T. NO. 6, NORTH DIVISION, part of, being that part of said strip lying west of Grand Lake, according to a survey and plan of said township made by H. R. Taylor. Said described land is reputed to be owned by James Murchie Sons Co., and contains two thousand five hundred acres, more or less	Twenty-six dollars and twenty-five cents	26 25
STRIP NORTH OF T. NO. 5, NORTH DIVISION, part of, being sections 5, 6, 11, 12 and the east half of sections 4 and 10 in said strip, according to a survey and plan of said strip made by H. R. Taylor. Said sections are reputed to be owned by James Murchie & Sons Co., and contain one thousand eight hundred nine acres, more or less	Seventeen dollars and sixty-four cents	17 64

.

-

CHAP. 1396 446

TAX.

Townships. Tax. STRIP NORTH OF T. NO. 5, NORTH DIVISION, part of, being sections 1, 2, 3, 7, 8, 9, and the west half of sections 4 and 10, according to a survey and plan of said township made by H. R. Taylor. Said sections are reputed to be owned by H. F. Eaton & Sons and contain two thousand six hundred twenty-six acres, more or less Twenty-five dollars and sixty-one cents_____ 25 61 T. NO. 1, R. 1, TITCOMB'S SURVEY. (Fowler), part of, being sections 2, 3, 4, 5, 6, 7, and that part of section 1 not included in the Public Lot, in the seventh range of lots in said township; sections 2, 3, 5, 6 and 7 in the sixth range of lots in said township; also section 4 in said sixth range of lots in said town ship, excepting therefrom 178 acres in the southwest part of said section, said to be owned by Benj. Young estate and W. said section, said to be owned by Benj. Young estate and W. H. McAllister: sections 1, 2, 5 and 6 in the fifth range of lots in said township; sections 1, 2, 3, 4 and 5 in the fourth range of lots in said township; sections 1, 2, 3 and 4 in the third range of lots in said township, according to a survey and plan of said township made by R. V. Hayden, in 1835, and recorded in the Washington County Registry of Deeds. Said lots are reputed to be owned by the St. Croix Paper Co., and contain thirteen thousand eight hundred twenty-six acres, more or less Eighty-two dollars and ninety-six cents_____ 82 96 T. NO. 1, R. 1, TITCOMB'S SURVEY, (Fowler), part of, in common and undivided, being sections 1 and 2 in the first range of lots in said township; lots 1, 2 and 3 in the second range of lots in said township; section 3 in the fifth range of lots in said township; section 3 in the fifth range of lots in said township; part of section 4 in the sixth range of lots in said township, being 173 acres in the southwest part of said section, according to a survey and plan of said township made by R. V. Hayden, in 1335, and recorded in the Washington County Registry of Deeds. Said lots are reputed to be owned by the Benjamin Young estate, et al, and contain two thousand three hundred six acres, more or less Thirteen dollars and eighty-four cents_____ 13 34

WASHINGTON COUNTY WILD LANDS-Continued.

STATE

T. NO. 1, R. 1, TITCOMB'S SURVEY, (Fowler), part of, being sec- tion 4 in the fifth range of lots in said township, according to a survey and plan of said township made by R. V. Hayden, in 1835, and recorded in the Washington County Registry of Deeds. Said section contains six hundred forty acres, more or less	Three dollars and eighty-four cents	3 84
GRAND LAKE STREAM PLANTATION, (formerly T. No. 3, R. 1, Titcomb's Survey). Said plantation contains twenty-nine thou- sand seven hundred seventy acres, more or less	Three hundred twelve dollars and fifty-nine cents	312 59
T. NC. 1, R. 2, TITCOMB'S SURVEY, (Dyer), in common and un- divided, according to a survey and plan of said township made by R. V. Hayden and recorded in the Washington County Registry of Deeds. Said township is reputed to be owned by the James Murchie Sons' Co., et als, and contains, exclusive of Public Lot, twenty-two thousand forty acres, more or less	One hundred thirty-two dollars and twenty-four cents	132 24
LAMBERT LAKE PLANTATION, (formerly T. No. 1, R. 3, Tit- comb's Survey). Said plantation contains twenty-three thou- sand two hundred twenty-two acres, more or less	Two hundred forty-three dollars and eighty-three cents	243 83
T. NO. 6, R. 1, N. B. P. P., according to a survey and plan of said township made by R. V. Hayden in 1330 and recorded in the Washington County Registry of Deeds. Said township is re- puted to be owned by H. F. Eaton & Sons and contains, ex- clusive of Public Lot, twenty-two thousand sixty acres, more or less	Two hundred sixty-four dollars and seventy-two cents	264 72
T. NO. 7, R. 2, N. B. P. P., (Kossuth), according to a survey and plan of said township made and returned to the Land Office of the State of Maine by Hiram Rockwood, in 1830. Said town- ship contains, exclusive of Public Lot, twenty-eight thousand seven hundred sixty acres, more or less	Two hundred fifty-eight dollars and eighty-four cents	258 84
T. NO. 8. R. 3, N. B. P. P., in common and undivided, according to a survey and plan of said township made by Silas Holman, et al. in 1822. Said township is reputed to be owned by the Thomas W. Baldwin estate, et als, and contains, exclusive of Public Lot, twenty-one thousand four hundred four acres, more or less	Two hundred forty dollars and eighty cents	240 80

STATE TAX.

4

1397 Снар. 446

•


WASHINGTON COUNTY WILD LANDS-Continued.

-

•

Townships.	lax.	
T. NO. 10, R. 3. N. B. P. P., (Forest), part of, being a tract of land lying in the southerly and easterly part of said township, bounded and described as follows: Beginning at a point on the north line of T. No. 9, R. 2, N. B. P. P. about 175 rods east of the northwest corner of said T. No. 9, R. 2; thence running northerly 320 rods, more or less; thence easterly 1,265 rods, more or less; thence northwesterly 644 rods; thence northerly 364 rods to the south line of the town of Danforth; thence easterly along the south line of the towns of Danforth and Forest City to the west line of T. No. 11, R. 3, N. B. P. P.; thence by the west line of T. No. 11, R. 3, N. B. P. P.; thence of T. No. 9, R. 2, N. B. P. P.; thence along the north R. 3, N. B. P. P.; thence of T. No. 9, R. 2, N. B. P. P.; thence along the north line of T. No. 9, R. 2, N. B. P. P.; thence to the northest croner of T. No. 11, R. 3, T. S., to the north line of T. No. 9, R. 2, N. B. P. P.; thence along the north line of T. No. 9, R. 2, N. B. P. P.; thence along the north line of T. No. 9, R. 2, N. B. P. P.; thence along the north line of T. No. 9, R. 2, N. B. P. P.; thence along the north line of T. No. 9, R. 2, N. B. P. P.; thence hy H. F. Eaton & Sons and contains, exclusive of Public Lots, eleven thousand six hundred nine acres, more or less	Seventy-eight dollars and thirty-six cents	78 36
F. NO. 10. R. 3. N. B. P. P., part of, being a tract of land lying northeasterly of the Maine Central Railroad, bounded and de- scribed as follows: Beginning at the northeast corner of the town of Brookton; thence south along the east line of Brook- ton to the Maine Central Railroad; thence southeasterly along the line of the said railroad about six miles to the west line of land sai dto be owned by H. F. Eaton & Sons, near Tomah Station, on said railroad; thence north 300 rolds, more or less; thence northwesterly 644 rods; thence north 364 rods to the south line of the town of Danforth; thence west along the south line of said town of Danforth; thence west along the south me Forest City road. Said described land is reputed to be owned by C. H. Eaton and contains, exclusive of the Public Lots, six thousand seven hundred forty acres, more or less	Forty-five dollars and fifty cents	45 50

- T. NO. 10, Ř. 3, N. B. P. P., part of, being a tract of land lying southwesterly of the Maine Central railroad, bounded and described as follows: Beginning at the northwest corner of T. No. 9, R. 2, N. B. P. P., thence east along the north line of said town 175 rods, more or less; thence north 320 rods; thence easterly 1.265 rods, more or less; thence north 10 rods, more or less, to the line of the Maine Central railroad; thence north westerly along the line of said railroad about six miles to the east line of the town of Brookton; thence south along the east line of said Brookton, to the point begun at. Said described land is reputed to be owned by L. O. Dudley and contains, exclusive of the Public Lot, six thousand five hundred thirtyseven acres, more or less.
- T. NO. 10. R. 3. N. B. P. P., part of, being a farm lying on the southeasterly side of the Forest City road, in said township, and southwest of and near the east branch of Tomah stream. Said farm is reputed to be owned by E. S. Henderson and contains fifty acres, more or less.....
- T. NO. 11, R. 3, N. B. P. P., part of, bounded and described as follows: Beginning at the northwest corner of T. No. 1, R. 3, T. S.; thence north along the east line of T. No. 10, R. 3, N. B. P. P., to the boundary line between the State of Maine and the Province of New Brunswick: thence southeasterly along the said boundary line to the northwest line of the town of Vanceboro: thence southwesterly along the northwest line of said vanceboro to the north line of T. 1, R. 3, T. S.; thence westerly along said north line of T. No. 1, R. 3, T. S.; thence westerly along said north line of T. No. 1, R. 3, T. S.; thence for begun at, excepting four lots of land in the southeast part of said township said to be owned by the St. Croix Paper Co. (two tracts); Andrew Grass and Charles F. Keefe. Said described land is reputed to be owned by Irwing K. Todd and contains, exclusive of Public Lot, seven thousand four hundred fifty acres, more or less.
- T. NO. 11, R. 3, N. B. P. P., part of, being a lot of land in the south part of said township, bounded and described as follows: On the south by the north line of T. No. 1, R. 3, T. S.; on the west and north by land of Irving R. Todd; on the east by Lambert Lake. Said lot is reputed to be owned by the St. Croix Paper Co., and contains two hundred acres, more or less______



11

STATE TAX.

WASHINGTON COUNTY WILD LANDS-Continued.

Townships.	Tax.	
T. NO. 11, R. 3, N. B. P. P., part of, being a lot of land in the southeast part of said township, bounded and described as fol- lows: On the north, east and south by land said to be owned by Irving R. Todd; on the west by the shore of Lambert Lake. Said lot is reputed to be owned by Andrew Grass and contains one hundred acres, more or less	Sixty-eight cents	6S
T. NO. 11, R. 3, N. B. P. P., part of, being a lot of land in the southeast part of said township, lying northeast and adjacent to a lot said to be owned by Andrew Grass, bounded and de- scribed as follows: On the north, east, south and west by land said to be owned by Irving R. Todd. Said lot is reputed to be owned by the St. Croix Paper Co., and contains one hundred acres, more or less	Sixty-eight cents	68
NO. 11, R. 3, N. B. P. P., part of, being a lot of land in the southeast part of said township, lying east of a lot of land said to be owned by Andrew Grass and bounded and described as follows: On the north, east, south and west by land said to be owned by Irving R. Todd. Said lot is réputed to be owned by Charles F. Keefe and contains one hundred fifty acres, more or less	One dollar	1 00
C. NO. S. R. 4. N. B. P. P., in common and undivided, according to a survey and plan of said township made and returned to the Land Office of the State of Maine by Silas Holman, et al, in 1822. Said township is reputed to be owned by the estate of George and heirs of I. Stetson, et als, and contains. exclusive of Public Lot, fourteen thousand six hundred sixty-seven acres, more or less	One hundred ten dollars	110 00

Thirty-three dollars and sixty cents	33 60
One dollar and twenty-four cents	1 24
One dollar and sixty-eight cents	1 6S
One dollar and forty-six cents	1 46 .
One dollar and ninety-five cents	195
One dollar and forty-eight cents	1 48
	One dollar and twenty-four cents One dollar and sixty-eight cents One dollar and forty-six cents One dollar and ninety-five cents

1401

.

STATE TAX.

WASHINGTON COUNTY WILD LANDS-Concluded.

Townships.	Tax.	
INDIAN TOWNSHIP, part of, being lot 30 of the settlers' lots in said township, according to a survey and plan of said lots made and returned to the Land Office of the State of Maine by W. D. Dana, in 1836. Said lot contains one hundred forty- two acres, more or less	One dollar and forty-eight cents	1 48
INDIAN TOWNSHIP, part of, being lot 32 of the settlers' lots in said township, according to a survey and plan of said lots made and returned to the Land Office of the State of Maine by W. D. Dana, in 1336. Said lot contains one hundred thirty- nine acres, more or less	One dollar and forty-six cents	1 46
INDIAN TOWNSHIP, part of, being lot 34 of the settlers' lots in said township, according to a survey and plan of said lots made and returned to the Land Office of the State of Maine by W. D. Dana, in 1336. Said lot contains one hundred thirty- one acres, more or less	One dollar and thirty-eight cents	1 38
INDIAN TOWNSHIP, part of, being lot 36 of the settlers' lots in said township, according to a survey and plan of said lots made and returned to the Land Office of the State of Maine by W. D. Dana, in 1836. Said lot contains one hundred thirty- five acres, more or less	One dollar and forty-two cents	1 42
INDIAN TOWNSHIP, part of, being lot 39 of the settlers' lots in said township, according to a survey and plan of said lots made and returned to the Land Office of the State of Maine by W. D. Dana, in 1836. Said lot contains one hundred eighty- five acres, more or less	One dollar and ninety-four cents	1 94
INDIAN TOWNSHIP, part of, being lot 41 of the settlers' lots in said township, according to a survey and plan of said lots made and returned to the Land Office of the State of Maine by W. D. Dana, in 1836. Said lot contains one hundred ninety- four acres, more or less	Two dollars and four cents	204

INDIAN TOWNSHIP, part of, being lot 53 of the settlers' lots in said township, according to a survey and plan of said lots made and returned to the Land Office of the State of Maine by W. D. Dana, in 1836. Said lot contains one hundred sixty acres, more or less	One dollar and sixty-eight cents	168
CODIVILLE PLANTATION, (formerly T. No. 9, R. 2, N. B. P. P.), containing twenty-eight thousand two hundred twenty acres, more or less	Two hundred eleven dollars and sixty-five cents	211 65
NO. 14 PLANTATION. (formerly T. No. 14, East Division), con- taining twenty-two thousand eighty acres, more or less	One hundred sixty-five dollars and sixty cents	165 6 0
NO. 21 PLANTATION, (formerly T. No. 21, East Division), con- taining twenty-two thousand eighty acres, more or less	One hundred sixty-five dollars and sixty cents	165 60
Total	Five thousand seven hundred seventy-one dollars and eighty-two cents	\$5,771 82

WASHINGTON COUNTY PUBLIC LANDS.			
Townships.	Tax.		
No. 19, East Division	Five dollars and four cents	\$5 04	
No. 26, East Division	Seven dollars and twenty cents	7 20	
No. 5, North Division	Seven dollars and ninety-two cents	792	
No. 18, Middle Division	Two dollars and eighty-eight cents	2 8S	
No. 19, Middle Division	Four dollars and thirty-two cents	4 32	
No. 24, Middle Division	Four dollars and thirty-two cents	4 32	
No. 25, Middle Division	Five dollars and four cents	5 04	
No. 29, Middle Division	Six dollars and forty-eight cents	6 4S	
No. 30, Middle Division	Six dollars and forty-eight centsi	6 43	
No. 31, Middle Division	Seven dollars and ninety-two cents	7 92	
No. 1, R. 1, Titcomb Survey	Four dollars and thirty-two cents	4 32	
No. 1, R. 2, Titcomb Survey	Four dollars and fifty cents	4 50	
No. 6, R. 1, N. B. P. P	Ten dollars and twenty-nine cents	10 29	
No. 8, R. 3, N. B. P. P	Nine dollars and thirty-six cents	9 36	
No. 8, R. 4, N. B. P. P	Five dollars and seventy-six cents	5 76	
No. 10, R. 3, N. B. P. P.	Five dollars and four cents	5 04	
No. 11, R. 3, N. B. P. P.	One dollar and sixty-nine cents	169	
No. 19, East Division	Two dollars and fifty-five cents	2 55	
No. 36, Middle Division	Eleven dollars and fifty-two cents	11 52	
No. 37, Middle Division	Eight dollars and sixty-four cents	8 6 4	
No. 42, Middle Division	Twelve dollars and ninety-six cents	12 96	
Nc 43, Middle Division	Nine dollars and thirty-six cents	9 36	
Totai	One hundred forty-three dollars and fifty-nine cents	\$143 59	

Tax.	
Eight hundred eight dollars and forty cents	\$808 40
Nine hundred ninety-nine dollars and seventy cents	999 70
Two thousand nine hundred seventy-five dollars and for- ty-four cents	2,975 14 24,147 23
ninety-nine cents One thousand one hundred seven dollars and seven cents	2,328 99 1,107 07
Six hundred fifty-four dollars and seventy-three cents	654 73
One thousand six hundred sixty-seven dollars and five cents One thousand two hundred eighty-six dollars and fifty- three cents Two thousand five hundred eighty-nine dollars and eighty cents Six thousand eight hundred twenty-six dollars and fifty-	1,667 05 1,286 53 2,589 80
Four thousand four hundred eighty-six dollars and thir-	6,826 52
ty-eight cents	4,486 38 1,192 42 995 75
One thousand three hundred sixty-three dollars and forty cents One thousand fifty dollars and seventy cents Six hundred seventy dollars and sixty-six cents	1,363 40 1,050 70 670 66
	Eight hundred eight dollars and forty cents Nine hundred ninety-nine dollars and seventy cents Two thousand nine hundred seventy-five dollars and for- ty-four cents Twenty-tour thousand one hundred forty-seven dollars and twenty-three cents Two thousand three hundred twenty-eight dollars and ninety-nine cents One thousand one hundred seven dollars and seven cents Six hundred fifty-four dollars and seventy-three cents One thousand six hundred sixty-seven dollars and fifty- three cents Two thousand five hundred eighty-six dollars and fifty- three cents Two thousand five hundred eighty-nine dollars and fifty- three cents Two thousand five hundred twenty-six dollars and fifty- two cents Four thousand four hundred twenty-six dollars and fifty- two cents One thousand one hundred ninety-two dollars and forty- two cents One thousand one hundred ninety-two dollars and forty- two cents

YORK COUNTY.

STATE TAX.

1405 Снар. 446

Towns.	Tax.
North Berwick	Two thousand two hundred thirty-nine dollars and fif-
Old Orchard	teen cents 2,239 15 Three thousand two hundred fifty-seven dollars and sev-
Parsonsfield	enty-five cents 3,257 75 One thousand three hundred fifty-two dollars and twenty
Saco	cents 1,352 20 Twelve thousand one hundred eighteen dollars and sev _enty-three cents 12,113 73
Sanford	Ten thousand one hundred seventy-three dollars and fifty-eight cents 10,173 58
Shapleigh	Seven hundred twenty-nine dollars and sixty-nine cents729 69
South Berwick	Three thousand seven hundred seventy-six dollars and thirty-six cents 3.776 36
Waterboro	One thousand ninety-eight dollars and seventy-six cents 1,098 76
Wells	Two thousand eight hundred fifty-six dollars and forty- five cents 2.856 45
York	Seven thousand four hundred ninety-nine dollars and twenty-one cents 7,499 21
Total	One hundred thousand two hundred fifty-two dollars and sixty-five cents \$100,252 65

YORK COUNTY-Concluded.

SUMMARY.

Counties.	Tax.	
Androscoggin	Ninety-two thousand three hundred seven dollars and	
	seventeen cents Eighty-five thousand one hundred fifty-four dollars and	\$92,307 17
Aroostook	ninety-four cents	85,154 94
Cumberland	Two hundred fifty thousand four hundred eighty-seven	
	dollars and nineteen cents	250,487 19
Franklin	Thirty-four thousand five hundred fifty-one dollars and eighty-two cents	34,551 82
Hancock	Fifty-nine thousand three hundred twenty-five dollars	04,001 05
	and sixty cents	59,325 60
Kennebec	Ninety-seven thousand four hundred twenty-one dollars	07 407 07
ζnox	and thirty-one cents	97,421 31
xnox	ty-one cents	45,211 61
Lincoln	ty-one cents Twenty-three thousand seven dollars and forty-nine	
Dxford	cents	23,007 49
JX10F(1	one cent	53.146 01
Penobscot	One hundred twenty-three thousand forty-five dollars	
	and ninety-three cents Forty-six thousand eight hundred ninety-one dollars and	123,045 93
Piscataquis	Forty-six thousand eight hundred hinety-one dollars and	46.891 92
agadahoc	ninety-two cents Thirty-five thousand one hundred nineteen dollars and	40,091 92
	seventy cents	35,119 70
omerset	Sixty-seven thousand four hundred eight dollars and	67 400 00
Valdo	thirty-three cents Thirty thousand seven hundred forty-seven dollars and	67,408 33
	nine cents	30.747 09
Vashington	Forty-two thousand one hundred two dollars and twen-	
lork	ty-seven cents One hundred thousand two hundred fifty-two dollars and	42,102 27
	sixty-five cents	100,252 65
Total	One million one hundred eighty-six thousand one hun- dred eighty-one dollar sand three cents	1,186,181 03

STATE TAX.

1407 Снар. 446

Sect. 2. The treasurer of this state shall, in the month of April, in the year of our Lord one thousand nine hundred and eight, send his warrant with a copy of this tax act, directed to the mayor and aldermen, selectmen or assessors of each city, town or plantation, taxed as aforesaid, requiring them respectively to assess, in dollars and cents, the sum so charged, according to the provisions of the law for the assessment of taxes and to add the amount of such tax to the amount of county and town taxes, to be by them assessed in each city, town and plantation or other place, respectively.

Sect. 3. The treasurer of state in his said warrant, shall require the said mayor and aldermen, selectmen or assessors, respectively, to pay or to issue their several warrant or warrants requiring the collectors of their several cities, towns and plantations, to collect and pay in to the treasurer of their respective cities, towns and plantations, the sum against said cities, towns and plantations, respectively, in this act contained, which said respective treasurer shall pay to the state treasurer on or before the first day of January, one thousand nine hundred and nine, and said mayor, selectmen and assessors, respectively, shall return a certificate of the names of such collectors, with the sums which each collector may be required to collect, to said state treasurer, sometime before the first day of December, in the year of our Lord one thousand nine hundred and eight.

Sect. 4. When the time for the payment of a state tax to the treasurer of state has expired, and it is unpaid, the treasurer of state shall give notice thereof to the municipal officers of any delinquent town, and unless such tax shall be paid within sixty days, the treasurer of state may issue his warrant to the sheriff of the county, requiring him to levy, by distress and sale, upon the real and personal property of any of the inhabitants of the town; and the sheriff or his deputy shall execute such warrants, observing the regulations provided for satisfying warrants against deficient collectors, as prescribed by chapter ten of the revised statutes.

Sect. 5. When any state tax assessed upon any city or town remains unpaid, such city or town is precluded from drawing from the state treasurer the school funds set apart for such city or town, so long as such tax remains unpaid.

Sect. 6. This act shall take effect when approved.

Approved March 28, 1907.