

ACTS AND RESOLVES

OF THE

SEVENTY-THIRD LEGISLATURE

OF THE

STATE OF MAINE

1907.

Published by the Secretary of State, agreeably to Resolves of June 28, 1820, February 18, 1840, and March 16, 1842.

AUGUSTA KENNEBEC JOURNAL PRINT 1907

PRIVATE AND SPECIAL LAWS

OF THE

STATE OF MAINE.

1907.

14

[DUE TO ITS SIZE, THIS LAW HAS BEEN DIVIDED INTO TWO ELECTRONIC FILES. THIS IS THE SECOND FILE.]

- T. NO. 7, R. 6, W. E. L. S., in common and undivided, according to a survey and plan of said township made and returned to the Land Office of the State of Maine by Joseph L. Kelsey, et al, in 1832. Said township is reputed to be owned by F. A. Powers, et als, and contains, exclusive of Public Lot, twenty-two thousand one hundred fifteen acres, more or less______
- T. NO. 8, R. 6, W. E. L. S., part of, being the north half of said township, according to a survey and plan made and returned to the Land Office of the State of Maine by Joseph C. Norris, in 1826. Said north half is said to be owned by the E. G. Dunn estate, et als, in common and undivided, and contains, exclusive of Public Lot, eleven thousand forty acres, more or less______
- T. NO. 8, R. 6, W. E. L. S., part of, being the south half of said township. according to a survey and plan of said township made and returned to the Land Office of the State of Maine by Joseph C. Norris, in 1326. Said south half is reputed to be owned by Dr. T. U. Coe, et als, in common and undivided, and contains, exclusive of Public Lot, eleven thousand forty acres, more or less _______

Two hundred thirty-two dollars and twenty-one cents	232 21
One hundred forty dollars and seventy-six cents	140 76
One hundred forty dollars and seventy-six cents	140 76

STATE TAX.

Townships. Tax. T. A. R. 7, W. E. L. S., part of, being a tract of land in the east half of said township bounded and described as follows: Commencing at the northeast corner of said township at a cedar post, thence running north 71 degrees west on the north line of said township two miles, 195 rods, to a cedar post; thence south 18 degrees west seven miles. 115 rods, to a cedar post on the south line of said township; thence on said south line 84 degrees east to the southeast corner of said township, at a birch post; thence on the east line of said township north 19 degrees, 30 minutes east, six miles, 256 rods, more or less, to the northeast corner of said township, the place of beginning, excepting therefrom the Fiske lot, so called, in the northeast quarter of said township; also excepting all the land (containing 50 acres, more or less), lying east of the east branch of the Penobscot river; also excepting all of lot 9. excepting that part of said lot deeded by James F. Kimball to Garrett Schenck, et als, recorded in Penobscot Registry of Deeds, volume 758, page 205; also excepting a Public Lot in the south part of said town-ship; also excepting a Public Lot in the northeast part of said township, according to a division of said township made by John C. Hutchinson and Joseph Lobley, in 1900. Said described tract, with the exceptions noted, is reputed to be owned by the Great Northern Paper Co., and contains nine thousand six hundred sixty-four acres, more or less_____ Six hundred dollars 600 00 T. A. R. 7. W. E. L. S., part of, being part of lot 9 in the east part of said township as described in the deed of James F. Kimbali to Freeman W. Powers, et als, and recorded in the Penobscot County Registry of Deeds, volume 758, page 237, said lot being delineated on a plan of said township made from a survey by John C. Hutchinson and Joseph Lobley, in 1900. Said part of lot 9 here described is reputed to be owned by Freeman W. Powers, et als, and contains five hundred ninety acres, more or less Ten dollars and thirty-two cents_____ 10 32

PENOBSCOT COUNTY WILD LANDS-Continued.

954 Снар.

STATE


ΤA

2

445

T. A. R. 7. W. E. L. S., part of, being the Fiske lot, so called, bounded and described as follows: Beginning at the northeast corner of the Public Lot in the northeast quarter of said township and on the east line of same; thence north 71 degrees west, along the north line of the Public Lot, 160 rods; thence north 19 degrees east 104 rods; thence south 71 degrees west 160 rods to the east line of said township; thence south along the town line to the point of beginning, said lot being shown on a plan of said township made from a survey by John C. Hutchinson and Joseph Lobley, in 1900. Said lot is reputed to be owned by Melvin A. Fiske and contains one hundred four acres, more or less

T. A. R. 7. W. E. L. S., part of, being all of that part of said township lying east of the East Branch of the Penobscot river in said township, according to the division of said township by John C. Hutchinson and Joseph Lobley, in 1900. Said lot is reputed to be owned by Eugenia A. Powers and contains fifty acres, more or less



.

PENOBSCOT COUNTY WILD LANDS-Continued.

Townships.	Tax.	
I. A. R. 7. W. E. L. S., part of, being a tract of land in the west part of said township bounded and described as follows: Beginning at a cedar stake on the north line of said township two miles 195 rods from the northeast corner of said township; thence along the north line of said township north 71 degrees west 1.094 rods to the northwest corner of said township; thence south 4 degrees west, 1313 rods along the line between said township A. R. 7, and T. No. 3, Indian Purchase; thence south 86 degrees east, 531 rods along the line between said township A. R. 7, and Hopkins Academy Grant; thence south 18 degrees, 30 minutes west, three miles, 153 rods along the line between said township A. R. 7, and Hopkins Academy Grant; thence north 86 degrees west, 159 rods to the southwest corner of said township 4. R. 7, and Hopkins Academy Grant; thence south 9 degrees west, 159 rods to the southwest corner of said township A. R. 7, and Hopkins Academy Grant; thence south 19 degrees west, 159 rods to the southwest corner of said township A. R. 7, and Hopkins Academy Grant; thence south 19 degrees west, 159 rods to the southwest corner of said township A. R. 7, to the division line as run between the east and west part of said township by John C. Hutchinson and Joseph Lobley, in 1900; thence along said division line north 18 degrees east, 7 miles, 115 rods to the Point of beginning, excepting from said description the Kice farm, so called, of 70 acres, on the west branch of the Penobscot river, and the Eugenia Powers lot, so called, of 100 acres. Said described tract is according to a division of said township made by John C. Hutchinson and Joseph Lobley, in 1900, and, with the exceptions noted, is reputed to be owned by Charles P. Webber, et als, in common and undivided, and contains ten thousand ninety-nine acres, more or less.	One bundred fifty-one dollars and forty-nine cents	151 49

- T. A. R. 7, W. E. L. S., part of, being a lot of land in the west part of said township, formerly owned by Eugenia Powers, bounded and described as follows: Beginning at the mouth of Schoodic stream; thence running north 50 degrees west 100 rods along the west branch of the Penobscot river; thence northerly 165 rods; thence north 45 degrees east 70 rods to the bank of Schoodic stream; thence south 6 degrees west along the bank of Schoodic stream; thence south 6 degrees west along the bank of Schoodic stream; thence south 6 degrees west along the bank of said Schoodic stream to the point begun at. Said lot is reputed to be owned by the Great Northern Paper Co., and contains one hundred acres, more or less.
- T. A. R. 7. W. E. L. S., part of, being a lot of land in the west part of said township, bounded and described as follows: Commencing on the north shore of the west branch of the Penobscot river; thence north 19 degrees east 150 rods; thence north 71 degrees west 70 rods; thence south 19 degrees west 186 rods to the west branch of the Penobscot river; thence down the north shore of the west branch of the Penobscot river to the point begun at, according to a survey of said township made by John C. Hutchinson and Joseph Lobley, in 1900. Said described land, known as the Rice farm, is reputed to be owned by the Great Northern Paper Co., and contains seventy acres, more or less.-

.

STATE TAX

Снар. 445

957

Н

.

PENOBSCOT COUNTY WILD LANDS-Continued.

Townships.	Tax.	
T. NO. 2. R. 7, W. E. L. S., (Soldiertown), part of, being lots 1, 3, 6, 3, 9, 10, 13, 14, 15, 17, 20, 21, 22, 23, 24, 26, 27, 28, 29, 30, 31, 33, 34, 38, 40, 41, 42, 43, 44, 45, 46, 47, 50, 52, 53, 54, 55, 56, 57, 58, 59, 60, 62, 63, 64, 65, 66, 67, 68, 69, 70, 71, 72, 74, 75, 76, 77, 78, 79, 80, 82, 84, 87, 88, 89, 91, 92, 93, 94, 96, 98, 99, 100, 101, 102, 103, 104, 108, 109, 112, 113, 114, 117 and 118, according to a survey and plan of said township made and returned to the Land Office of the State of Maine by Joseph L. Kelsey, in 1829. Said lots are reputed to be owned by Herbert J. Banton, et als, in common and undivided, and contain sixteen thousand eight hundred twenty-five acres, more or less	Two hundred fifty-two dollars and thirty-eight cents	252 33
T. NO. 2, R. 7, W. E. L. S., (Soldiertown), part of, being lots 36, 48, and gore in the north part of lot 60. Said land is reputed to be owned by J. W. Cassidy and contains five hundred eighty- three acres, more or less	Eight dollars and seventy-five cents	8 75
T. NO. 2, R. 7, W. E. L. S., (Soldiertown), part of, being lot 105, in said township, according to a survey and plan of said town- ship made and returned to the Land Office of the State of Maine by Joseph L. Kelsey, in 1829. Said lot is reputed to be owned by P. T. Dugan, et al, in common and undivided, and contains two hundred acres, more or less	fhree dollars	3 00
T. NO. 2, R. 7, W. E. L. S., (Soldiertown), part of, being lot 2 in said township, according to a survey and plan of said town- ship made and returned to the Land Office of the State of Maine by Joseph L. Kelsey, in 1829. Said lot is reputed to be owned by Chas. P. Hazelton, et als, in common and undivided, and contains two hundred acres, more or less	Three dollars	3 00

T. NO. 2, R. 7, W. E. L. S., (Soldiertown), part of, being lots 106, 116 and 120, in said township, according to a survey and plan of said township made and returned to the Land Office of the State of Maine by Joseph L. Kelsey, in 1820. Said lots are reputed to be owned by S. C. Leslie, Jr., and contain five hundred ninety- three acres, more or less	Eight dollars and ninety cents	8 90
I. NO. 2, R. 7, W. E. L. S., (Soldiertown), part of, being lots 73, 95, 107 and 115, according to a survey and plan of said township made and returned to the Land Office of the State of Maine by Joseph L. Kelsey, in 1829. Said lots are reputed to be owned by Leslie & Fisher and contain seven hundred eighty-nine acres, more or less	Eleven dollars and eighty-three cents	11 83
C. NO. 2, R. 7, W. E. L. S., (Soldiertown), part of, being lot 33, in said township, according to a survey and plan of said township made and returned to the Land Office of the State of Maine by Joseph L. Kelsey, in 1829. Said lot is reputed to be owned by the estate of Job Lord and contains two hundred acres, more or less	Three dollars	- 3 00
C. NO. 2, R. 7, W. E. L. S., (Soldiertown), part of, being lot 32 in said township, according to a survey and plan of said township made and returned to the Land Office of the State of Maine by Joseph L. Kelsey, in 1829. Said lot is reputed to be owned by M. C. Pierce and contains two hundred acres, more or less	Three dollars	- 3 00
f. NO. 2, R. 7, W. E. L. S., (Soldiertown), part of, being lot 35, in said township, according to a survey and plan of said township made and returned to the Land Office of the State of Maine by Joseph L. Kelsey, in 1829. Said lot is reputed to be owned by Alvin J. Saunders, et al, in common and undivided, and con- tains two hundred acres, more or less.	Three dollars	- 3 00
2. NO. 2, R. 7, W. E. L. S., (Soldiertown), part of, being lots 11, 12, 85, 90 and 97, in said township, according to a survey and plan of said township made and returned to the Land Office of the State of Maine by Joseph L. Kelsey, in 1839. Said lots are reputed to be owned by Charles P. Webber and contain one thousand eighty-two acres, more or less	Sixteen dollars and twenty-three cents	- 16 23

.

STATE TAX.

959 Снар. 445

PENOBSCOT COUNTY WILD LANDS-Continued.

Townships.	Tax.	
T. NO. 2, R. 7, W. E. L. S., (Soldiertown), part of, being lots 4, 5, 16, 18, 19, 37, 39, 49, 51, 61, 81 and 86, in said township, according to a survey and plan of said township made and returned to the Land Office of the State of Maine by Joseph L. Kelsey, in 1839. Said lots are reputed to be owned by the estates of Wilson Crosby and T. N. Egery, in common and undivided, and contain two thousand four hundred forty-five acres, more or less	Thirty-six dollars and sixty-seven cents	36 67
T. NO. 3, R. 7, W. E. L. S., part of, being the north part of said township bounded and described as follows: On the north by the south line of township No. 4, R. 7, W. E. L. S.; on the east by the west line of Stacyville Plantation; on the south by the Ware Strip, so called, said to be owned by Simon B. Gates; on the west by the east line of T. No. 3, R. 8, W. E. L. S., accord- ing to a survey and plan of said township made by Noah Barker, in 1863. Said tract is reputed to be owned by James Adams, et als, in common and undivided, and contains ten thousand one hundred forty-seven acres, more or less	One hundred six dollars and fifty-four cents	106 54
T. NO. 3, R. 7, W. E. L. S., part of, being a tract of land near the center part of said township, bounded and described as follows: Beginning on the east line of T. No. 3, R. 8, W. E. L. S.; thence south along said line three-quarters of a mile, more or less, to the north line of land said to be owned by W. G. Crosby heirs; thence east along said north line 1,040 rods, more or less; thence south 368 rods, more or less; thence east 220 rods, more or less; thence north 296 rods, more or less, to the north line of land said to be owned by the Crosby heirs; thence east along said north line 300 rods, more or less, to the north line of land said to be owned by the Crosby heirs; thence east along said north line 800 rods, more or less, to the west line of Stacyville one mile, more or less, to the south line of land said to be owned by James Adams, et als; thence west along said south line to the point begun at. Said land is reputed to be owned by Simon B. Gates, and contains three thousand nine nundred one acres, more or less.	Forty dollars and ninety-six cents	40 96

STATE TAX.

- T. NO. 3, R. 7, W. E. L. S., part of, being a tract of land in the south part of said township, bounded and described as follows: Beginning at the southwest corner of Stacyville Plantation; thence north along the west line of said plantation, to the south line of land said to be owned by S. B. Gates; thence west along said south line 800 rods, more or less; thence south 296 rods, more or less; thence west 200 rods, more or less; thence west more have a south 100 for the ware for the south line of the ware or less; to called; thence west along said south line 1040 rods, more or less; to the cast line of T. No. 3, R. 8, W. E. L. S.; thence south along said east line to the north line to the point begun at. Said described land is reputed to be owned by the W. G. Crosby heirs and contains, exclusive of Public Lot, seven thousand eight hundred ninety two acres, more or less.
- T. NO. 4, R. 7, W. E. L. S., part of, being the northeast quarter of said township, according to a survey and plan of said township made and returned to the Land Office of the State of Maine by Isaac S. Small, in 1836. Said quarter is reputed to be owned by the American Realty Co., and contains, exclusive of Public lot, five thousand seven hundred ninety-eight acres, more or less
- T. NO. 4, R. 7, W. E. L. S., part of, being the northwest quarter of said township, according to a survey and plan of said township made and returned to the Land Office of the State of Maine by Isaac S. Small, in 1836. Said northwest quarter is reputed to be owned by J. P. & C. P. Webber and contains, exclusive of Public Lot, five thousand seven hundred ninety-nine acres, more or less.
- T. NO. 4. R. 7. W. E. L. S., part of, being the south half of said township, according to a surrey and plan of said south half made and returned to the Land Office of the State of Maine by Isaac S. Small, in 1836. Said south half is reputed to be owned by D. Pingree, et als, and contains, exclusive of Public Lot, eleven thousand five hundred ninety-seven acres, more or less...

961 Chap. 445

PENOBSCOT COUNTY WILD LANDS-Continued.

Townships.	Tax.
T. NO. 5, R. 7, W. E. L. S., part of, being the northeast quarter of said township, according to a survey and plan of said township made by J. & J. C. Norris, in 1826. Said quarter is reputed to be owned by J. P. & C. P. Webber and contains, exclusive of Public Lot, five thousand five hundred ten acres, more or less	Forty-nine dollars and fifty-nine cents 49 59
T. NO. 5, R. 7, W. E. L. S., part of, being the northwest quarter of said township, according to a survey and plan of said quarter township made and returned to the Land Office of the State of Maine by William Dwelley, Jr., in 1848. Said quarter is reputed to be owned by the Maine Timberland Co., et als, and con- tains, exclusive of Public Lot, five thousand five hundred twen- ty-eight acres, more or less	Forty-nine dollars and seventy-five cents 49 75
T. NO. 5, R. 7, W. E. L. S., part of, being the south half of said township, according to a survey and plan of said township made and returned to the Land Office of the State of Maine by J. & J. C. Norris, in 1826. Said south half is reputed to be owned by J. P. & C. P. Webber and contains, exclusive of Pub- lic Lot, eleven thousand fifty-two acres, more or less	Ninety-nine dollars and eighteen cents 99 18
T. NO. 6, R. 7, W. E. L. S., part of, being the entire township, in common and undivided, with the following exceptions: A lot of land lying in the northeast part of said township containing 720 acres and said to be owned by N. M. Jones, et als; also a lot of land lying in the northwest part of said township, known as "Seboeis Farm," containing 320 acres, and said to be owned by the Palmer Co.; also a lot of land in the southeast corner of said township of 160 acres and said to be owned by Ted Crom- mett; according to a survey and plan of said township made by Fred. Fisk. Said township, with the exceptions noted, is reputed to be owned by the Caleb Holyoke estate, et als, and contains, exclusive of Public Lot, twenty thousand eight hun- dred forty acres, more or less.	One hundred eighty-seven dollars and fifty-six cents 137 56

T. NO. 6, R. 7, W. E. L. S., part of, being a lot of land in the north- east part of said township, in common and undivided, according to a survey and plan of said township made by Fred. Fisk. Said lot is reputed to be owned by N. M. Jones, et als, and con- tains seven hundred twenty acres, more or less	Six dollars and forty-eight cents	6 4 3	
T. NO. 6, R. 7, W. E. L. S., part of, being a lot of land in the north- west part of said township, known as "Seboeis Farm," accord- ing to a survey and plan of said township made by Fred. Fisk. Said lot is reputed to be owned by the Palmer Co., and con- tains three hundred twenty acres, more or less	Two dollars and eighty-eight cents	2 83	
T. NO. 6, R. 7, W. E. L. S., part of, being a lot of land in the south- east corner of said township, bounded and described as follows: Beginning at the southwest corner of T. No. 6, R. 6, W. E. L. S.; thence north along the west line of T. No. 6, R. 6, W. E. L. S., 160 rods, more or less; thence west 160 rods; thence south 160 rods to the north line of T. No. 5, R. 7, W. E. L. S.; thence east along the said north line 160 rods to the point begun at. Said lot is reputed to be owned by Ted Crommett and contains one hundred sixty acres, more or less.	One dollar and forty-four cents	1 44	STATE
T. NO. 7, R. 7, W. E. L. S., part of, being sections 3, 4, 5, 6, 7, 8, 9, 10, 11, 16, 17, 18, 19 and 20, and the west half of section 21; also sections 29, 30 and 31; also the east part of section 2, being that part that was set off to Richard Davis, as shown by plan re- corded in the Penobscot County Registry of Deeds, volume 334, page 32. The foregoing description is according to a survey and plan of said township made and returned to the Land Office of the State of Maine by David Haynes, et als, in 1846. Said land is reputed to be owned by F. H. & K. Holyoke, et als, in common and undivided, and contains eleven thousand one hundred twenty acres, more or less	One hundred eight dollars and forty-two cents	108 42	TAX,
T. NO. 7, R. 7, W. E. L. S., part of, being sections 1, 12, 32, 33, and the west part of section 2, in said township, according to a survey and plan of said township made and returned to the Land Office of the State of Maine by David Haynes, et als, in 1846. Said land is reputed to be owned, in common and un- divided, by the J. H. & St. John Smith heirs and contains three thousand six hundred acres, more or less	Thirty-five dollars and ten cents	35 10	

-

11



STATE TAX.

PENOBSCOT COUNTY WILD LANDS-Continued.

Townships.	Tax.	
T. NO. 7, R. 7, W. E. L. S., part of, being sections 13, 14, 15, 23, 26, 28, 34, and the east half of section 21, in said township, according to a survey and plan of said township made and returned to the Land Office of the State of Maine by David Haynes, et als. in 1846. Said land is reputed to be owned by the Harriet S. Griswold estate and contains four thousand four hundred eighty acres, more or less.	Forty-three dollars and sixty-eight cents	43 68
T. NO. 7, R. 7, W. E. L. S., part of, being that part of section 22 that lies west of the outlet of Grand Lake and north of Snow- shoe Lake, according to a survey and plan of said township made and returned to the Land Office of the State of Maine by David Haynes, et als, in 1846. Said part of said section con- tains four hundred twenty acres, more or less	Four dollars and ten cents	4 10
T. NO. 7, R. 7, W. E. L. S., part of, being sections 27, 35 and 36, and that part of section 22 that lies east of the outlet of Grand Lake and east of Snowshoe Lake, according to a survey and plan of said township made and returned to the Land Oflice of the State of Maine by David Haynes, et als, in 1846. Said land is reputed to be owned by L. A. Buzzell, et als, in common and undivided, and contains two thousand four hundred sixty acres, more or less	Twenty-three dollars and ninety-nine cents	23 99
T. NO. 8, R. 7, W. E. L. S., part of, being the north half of said township, with the exception of the north half of section 9, according to a survey and plan of said township made and returned to the Land Office of the State of Maine by Joseph L. Kelsey, in 1832. Said north half, with the exception noted, is reputed to be owned by D. Pingree, et als, in common and un- divided, and contains ten thousand seven hundred twenty-two acres, more or less	One hundred four dollars and fifty-four cents	104 54

T. NO. 8, R. 7, W. E. L. S., part of, being the north half of section 9, in said township, according to a survey and plan of said township made and returned to the Land Office of the State of Maine by Joseph L. Kelsey, in 1332. Said half section is reputed to be owned by the estate of Harriet S. Griswold and contains three hundred acres, more or less	Two dollars and ninety-two cents
T. NO. 8, R. 7, W. E. L. S., part of, being the southeast quarter of said township, according to a survey and plan of said township made and returned to the Land Office of the State of Maine by Joseph L. Kelsey, in 1832. Said southeast quarter is reputed to be owned by James Adams, et als, in common and undivided, and contains five thousand eight hundred eighty acres, more or less	Fifty-seven dollars and thirty-three cents
T. NO. S. R. 7, W. E. L. S., part of, being the southwest quarter of said township, according to a survey and plan of said township made and returned to the Land Office of the State of Maine by Joseph L. Kelsey, in 1832. Said southwest quarter is reputed to be owned by Lester Dwinel estate, et als, in common and un- divided, and contains, exclusive of Public Lot, four thousand eight hundred eighty acres, more or less	Thirty-six dollars and sixty cents
EAST PART HOPKINS ACADEMY GRANT, in common and un- divided, according to a survey and plan of said grant made and returned to the Land Office of the State of Maine by David Haynes, in 1346. Said east part is reputed to be owned by the Eastern Land Co., and contains, exclusive of Public Lot, six thousand five hundred acres, more or less	Fifty-eight dollars and fifty cents
WEST PART HOPKINS ACADEMY GRANT, in common and un- divided, according to a survey and plan of said grant made and returned to the Land Office of the State of Maine by David Harnes. in 1846. Said west part is reputed to be owned by T. U. Coe, et al. and contains, exclusive of Public Lot, five thou- sand nine hundred twenty acres, more or less	Sixty-two dollars and sixteen cents

.

STATE TAX.

2 92

57 33

36 60

58 50

62 16

965 Снар. 445

.

11

STATE TAX.

PENOBSCOT COUNTY WILD LANDS-Continued.

Townships.	Tax.	
T. NO. S. R. S. W. E. L. S., in common and undivided, according to a survey and plan of said township made and returned to the Land Office of the State of Maine by David Haynes, in 1846. Said township is reputed to be owned by the S. F. Hersey estate, et als, and contains twenty-one thousand eighty acres, more or less	Two hundred fifty-two dollars and ninety-six cents	252 9 6
C. A. RANGES 8 AND 9, W. E. L. S., ("Long A"), according to a survey and plan made and returned to the Land Office of the State of Maine by Joseph Norris, in 1837. Said township is reputed to be owned by Coffin & Pierce, in common and un- divided, and contains seventeen thousand fifty-five acres, more or less	One hundred fifty-three dollars and fifty cents	153 50
VEAZIE GORE, so called, according to a survey and plan of said gore made and returned to the Land Office of the State of Maine by Joseph Norris, in 1827. Said gore is reputed to be owned by Coffin & Pierce and contains one thousand acres, more or less	Nine dollars	9 00
T. NO. 3, INDIAN PURCHASE, part of, being lots 4, 5, 6, 8, 11, 14, 15, 16, 13, 21, 25, 29, 31, 32, 33, 34, 35, 37, 38, 39, 40, 41, 47, 54, 55, 57, 66 and 74, according to a survey and plan of said township made and returned to the Land Office of the State of Maine by Isaac S. Small. in 1326. Said lots are reputed to be owned by the Indian Township Syndicate, in common and undivided, and contain five thousand six hundred acres, more or less	Fifty dollars and forty cents	50 40
I. NO. 3, INDIAN PURCHASE, part of, being lots 12, 27, 28, 36 and 46, in said township, according to a survey and plan of said township made and returned to the Land Office of the State of Maine by Isaac S. Small, in 1836. Said lots are reputed to be owned, in common and undivided, by the Indian Township Syndicate, et als, and contain one thousand acres, more or less	Nine dollars	9 00

T. NO. 3. INDIAN PURCHASE, part of, being lots 1, 2, 13, 43, 58 and 65, according to a survey and plan of said township made and returned to the Land Office of the State of Maine by Isaac S. Small, in 1836. Said lots are reputed to be owned by the Indian Township Syndicate, et als, in common and undivided, and contain one thousand two hundred acres, nore or less.....

T. NO. 3, INDIAN PURCHASE, part of, being lots 3, 9, 19, 20, 22, 23, 24, 26, 30, 44, 56, 64 and 68, according to a survey and plan of said township made and returned to the Land Office of the State of Maine by Isaac S. Small, in 1836. Said lots are reputed to be owned by H. E. Prentiss, et als, in common and undivided, and contain two thousand six hundred acres, more or less.....

T. NO. 3, INDIAN PURCHASE, part of, being lots 93, 94, 95, 96, 97, 98, 99, 100, 101, 102, 103, 104, 105, 106, 107, 108, 109, 110, 111, 112, 113, 114, 115, 116, 117, 118, 119, 120, 121, 122, 123, 124, 125, 126, 127 and 128; according to a survey and plan of said township made and returned to the Land Office of the State of Maine by Isaac S. Small, in 1836. Said lots are reputed to be owned by the Appleton estate, et als and contain seven thousand two hundred acress more or less.

T. NO. 3, INDIAN PURCHASE, part of, being lots 7, 17, 45 and 67, according to a survey and plan of said township made and returned to the Land Office of the State of Maine by Isaac S. Small, in 1836. Said lots are reputed to be owned by H. E. Prentiss and contain eight hundred acres, more or less-------

T. NO. 3. INDIAN PURCHASE, part of, being lot 42, according to a survey and plan of said township made and returned to the Land Office of the State of Maine by Isaac S. Small, in 1836. Said lot contains two hundred acres, more or less......

 Ten dollars and eighty cents
 10 80

 Twenty-three dollars and forty cents
 23 40

 Sixty-four dollars and eighty cents
 64 50

 Seven dollars and twenty cents
 7 20

 One dollar and eighty cents
 1 80

 One dollar and eighty cents
 1 80

STATE TAX.

967 Снар. 445

Спар. 445 896

Townships.	Tax.	
F. NO. 4, INDIAN PURCHASE, part of, being lots 5, 27, 28, 29, 37, 43, 44, 46, 51, 52, 53, 55, 56, 57, 59, 60, 64, 66, 73, 74, 82, 99, 100 and 101, according to a survey and plan of said township made and returned to the Land Office of the State of Maine by Isaac S. Small, Jr., in 1836. Said lots are reputed to be owned by the Indian Township Syndicate, in common and undivided, and contain four thousand eight hundred acres, more or less	Fifty dollars and forty cents	50 40
C. NO. 4, INDIAN PURCHASE, part of, being lots 1, 2, 3, 4, 6, 7, 8, 9, 10, 11, 12, 13, 14, 15, 16, 17, 18, 19, 20, 21, 22, 23, 24, 25, 26, 35, 38, 49, 50, 54, 55, 61, 62, 63, 65, 67, 68, 60, 75, 76, 77, 78, 79, 80, 83, 84, 86, 87, 88, 89, 90, 91, 92, 93, 94, 95, 96, 97, 98, 102, 104, 105, 107, 108, 110, 111, 112 and 113. Said lots are according to a survey and plan of said township made and returned to the Land Office of the State of Maine by Isnac S. Small, Jr., in 1836. Said lots are reputed to be owned by the H. E. Prentiss heirs and contain thirteen thousand six hundred acres, more or less.	One hundred forty-two dollars and eighty cents	142 50
C. NO. 4. INDIAN PURCHASE, part of, being lot 32, according to a survey and plan of said township made and returned to the Land Office of the State of Maine by Isaac S. Small, Jr., in 1836. Said lot contains two hundred acres, more or less	Two dollars and ten cents	2 10
C. NO. 4. INDIAN PURCHASE, part of, being lot 33, according to a survey and plan of said township made and returned to the Land Office of the State of Maine by Isaac S. Small, Jr., in 1836. Said lot contains two hundred acres, more or less	Two dollars and ten cents	2 10
C. NO. 4, INDIAN PURCHASE, part of, being lot 45, according to a survey and plan of said township made and returned to the Land Office of the State of Maine by Isaac S. Small, Jr., in 1836. Said lot contains two hundred acres, more or less	Two dollars and ten cents	2 16

STATE TAX.

.

. NO. 4, INDIAN PURCHASE, part of, being lot 70, according to a survey and plan of said township made and returned to the Land Office of the State of Maine by Isaac S. Small, Jr., in 1836. Said lot contains two hundred acres, more or less	Two dollars and ten cents	2 10
NO. 4, INDIAN PURCHASE, part of, being lot 106, according to a survey and plan of said township made and returned to the Land Office of the State of Maine by Isaac S. Small, Jr., in 1836. Said lot contains two hundred acres, more or less	Two dollars and ten cents	2 10
NO. 4, INDIAN PURCHASE, part of, being lot 109, according to a survey and plan of said township made and returned to the Land Office of the State of Maine by Isaac S. Small, Jr., in 1836. Said lot contains two hundred acres, more or less	Two dollars and ten cents	2 10
. NO. 4. INDIAN PURCHASE, part of, being lot 36, according to a survey and plan of said township made and returned to the Land Office of the State of Maine by Isaac S. Small. Jr., in 1836. Said lot is reputed to be owned by the heirs of H. Niles and contains two hundred acres, more or less	Two dollars and ten cents	2 10
. NO. 4, INDIAN PURCHASE, part of, being lot 31, according to a survey and plan of said township made and returned to the Land Office of the State of Maine by Isaac S. Small, Jr., in 1836. Said lot is reputed to be owned by Hathaway & Whittier and contains two hundred acres, more or less	Two dollars and ten cents	2 10
. NO. 4, INDIAN PURCHASE, part of, being lot 35, according to a survey and plan of said township made and returned to the Land Office of the State of Maine by Isaac S. Small, Jr., in 1836. Said lot is reputed to be owned by the George Dillingham estate and contains two hundred acres, more or less	Two dollars and ten cents	2 10
NO. 4, INDIAN PURCHASE, part of, being lot 39. according to a survey and plan of said township made and returned to the Land Office of the State of Maine by Isaac S. Small, Jr., in 1836. Said lot contains two hundred acres, more or less	Two dollars and ten cents	2 10
. NO. 4. INDIAN PURCHASE, part of, being lot 42, according to a survey and plan of said township made and returned to the Land Office of the State of Maine by Isaac S. Small, Jr., in 1836. Said lot contains two hundred acres, more or less	Two dollars and ten cents	2 10

696

•

STATE TAX.

PENOBSCOT COUNTY WILD LANDS-Continued.

Townships.	Tax.	
T. NO. 4, INDIAN PURCHASE, part of, being lot 30, according to a survey and plan of said township made and returned to the Land Office of the State of Maine by Isaac S. Small, Jr., in 1836. Said lot contains two hundred acres, more or less	Two dollars and ten cents	2 10
T. NO. 1, R. 8. W. E. L. S., part of, being that part of said township that lies easterly of Millinocket Lake and Millinocket stream and southerly of Big Smith brook, not including the Public Lots, numbered 1, 2 and 3. Said tract is reputed to be owned by E. J. Murch and contains seven thousand six hundred acres, more or less	Forty-five dollars and sixty cents	45 6 0
T. NO. 1. R. 8, W. E. L. S., part of, being a tract of land, in common and undivided, in the west and south part of said township, bounded and described as follows: On the north by Millinocket lake; on the east by Millinocket stream; on the south by Big Smith brook and by the north line of T. No. 3. Indian Purchase; on the west by the east line of T. No. 1, R. 9, W. E. L. S., excepting a lot on the shore of Millinocket Lake, containing 75 acres, and formerly known as the Stevens Farm. Said described tract is reputed to be owned by J. P. Bass, et als, and contains three thousand three hundred forty-five acres, more or less	Thirty-five dollars and twelve cents	35 12
T. NO. 1, R. 8, W. E. L. S., part of, being a lot of land on the shore of Millinocket Lake, about 21-2 miles from the carry, formerly known as the Stevens Farm. Said lot is reputed to be owned by Louis P. Church and contains seventy-five acres, more or less	Two dollars and twenty-five cents	2 25

 T. NO. 2, R. 8, W. E. L. S., part of, being the north half of said township, in common and undivided, according to a survey and plan of said township made and returned to the Land Office of the State of Maine by David Haynes, et als, in 1846. Said north half is reputed to be owned by the Harriet S. Griswold estate, et al, and contains, exclusive of Public Lot, eleven thousand twenty acres, more or less One hundred fifteen dollars and seventy-one cents 	115 71
 T. NO. 2, R. S, W. E. L. S., part of, being the south half of said township, in common and undivided, according to a survey and plan of said township made and returned to the Land Office of the State of Maine by David Haynes, et als, in 1846. Said south half is reputed to be owned by John Cassidy, et als, and contains, exclusive of Public Lot, eleven thousand twenty acres, more or less	82 65
T. NO. 3, R. 8, W. E. L. S., part of, being the east half of said township, in common and undivided, according to a survey and plan of said east half made and returned to the Land Office of the State of Maine by Charles K. Eddy, et als, in 1846. Said east half is reputed to be owned by the estate of Caleb Holyoke, et al. and contains eleven thousand twenty acres, more or less One hundred seven dollars and forty-five cents	107 45
T. NO. 3, R. 8, W. E. L. S., part of, being the west half of said township, in common and undivided, according to a survey and plan of said township made and returned to the Land Office of the State of Maine by Joseph L. Kelsey, in 1835. Said west half is reputed to be owned by the estate of Geo. and heirs of I. Stetson and contains eleven thousand twenty acres, more or less One hundred seven dollars and forty-four cents	107 44
 T. NO. 4, R. 8, W. E. L. S., part of, being sections 4, 5, 6, 7, 8, 9, 16, 17, 18, 25, 26, 27, 28, 29, 30, 31, 32, 33, 34, 35 and 36, in common and undivided, according to a survey and plan of said township made and returned to the Land Office of the State of Maine by Peter Moulton, in 1336. Said sections are reputed to be owned by the American Realty Co., et als, and contain thirteen thom-sand seven hundred thirty-three acres, more or less	51 50

STATE TAX.

• 11

971 Снар. 445

PENOBSCOT COUNTY WILD LANDS-Contir	nuea.	
------------------------------------	-------	--

Townships.	Tax.	
T. NO. 4, R. 8, W. E. L. S., part of, being sections 1, 2, 3, 10, 11, 12, 13, 14, 15, 19, 20, 21, 24, and the east part of section 23, in common and undivided, according to a survey and plan of said town-ship made and returned to the Land Office of the State of Maine by Peter Moulton, in 1836. Said sections are reputed to be owned by the American Realty Co., ct als, and contain eight thousand seven hundred eighty-eight acres, more or less	Thirty-nine dollars and fifty-five cents	3 9 55
T. NO. 5, R. 8, W. E. L. S., in common and undivided, according to a survey and plan of said township made and returned to the Land Office of the State of Maine by John Webber, et als, in 1832. Said township is reputed to be owned by the Caleb Holyoke estate, et als, and contains, exclusive of Public Lot, twenty-two thousand five hundred twenty acres, more or less.	• Eighty-four dollars and forty-five cents	84 45
T. NO. 6, R. 8, W. E. L. S., part of, being the northeast quarter of said township, according to a surrey and plan of said town- ship made and returned to the Land Office of the State of Maine by Ira D. Eastman, in 1899. Said quarter is reputed to be owned by the Moses Giddings estate and contains, exclusive of Public Lot, five thousand five hundred ten acres, more or less	Fifty-seven dollars and eighty-five cents	57 S5
T. NO. 6. R. 8, W. E. L. S., part of, being the southeast quarter of said township, according to a survey and plan of said township made and returned to the Land Office of the State of Maine by Ira D. Eastman, in 1899. Said quarter is reputed to be owned by Tabor D. Bailey and contains, exclusive of Public Lot, five thousand five hundred ten acres, more or less	Thirty-seven dollars and nineteen cents	37 19

- T. NO. 6, R. 3, \mathbf{W} , E. L. S., part of, being the west half of said township, in common and undivided, according to a survey and plan of said township made and returned to the Land Office of the State of Maine by Ira D. Eastman, in 1899. Said west half is reputed to be owned by D. Pingree, et al, and contains, exclusive of Public Lot, eleven thousand twenty acres, more or less ______
- T. NO. 7, R. 8, W. E. L. S., part of, being the north half of said township, in common and undivided, according to a survey and plan of said township made and returned to the Land Office of the State of Maine by Noah Barker, in 1849. Said north half is reputed to be owned by the Lester Dwinel estate, et als, and contains, exclusive of Public Lot, ten thousand seven hundred twenty acres, more or less______
- T. NO. 7, R. 8, W. E. L. S., part of, being the south half of said township, in common and undivided, according to a survey and plan of said township made and returned to the Land Office of the State of Maine by Noah Barker, in 1349. Said south half is reputed to be owned by the H. F. Eaton heirs, et als, and contains, exclusive of a Public Lot of 250 acres, in the southwest quarter, ten thousand nine hundred seventy acres, more or less

Eighty-two dollars and sixty-five cents	82 65
One hundred twenty dollars and sixty cents	120 6 0
One hundred thirty-one dollars and sixty-four cents	131 64

STATE TAX.

Снар. 445

973

Townships. Tax. T. NO. 1. NORTH DIVISION, (formerly Summit Plantation), part of, being a tract of land in the north and southwest part of said township, bounded and described as follows: Beginning at the southeast corner of the town of Lowell; thence west at the southeast corner of the town of Lowen; thence west along the south line of Lowell six miles, more or less, to the east line of the town of Greenbush; thence south along the east line of the town of Greenfield; thence east along the north line of the town of Greenfield three miles and 80 rods. more or less; thence north 160 rods; thence west 80 rods; thence north 481 rods, more or less; thence east 320 rods, more or less; thence north 320 rods, more or less; thence east two miles, more or less, to the west line of T. No. 2, North Division, (Grand Falls Plantation); thence north along said west line three miles, more or less, to the point of beginning, excepting from said description 128 acres, said to be owned by Mrs. L. Myrick; 50 acres, said to be owned by E. C. Lord; 100 acres, said to be owned by W. H. Lord; 50 acres, said to be owned by Alfred Lord; 50 acres, said to be owned by H. C. Arthur; also excepting the Public Lots in said township. Said described land is reputed to be owned by the B. B. Thatcher estate, et als, in common and undivided, and contains sixteen thousand six hundred sixty-two acres, more or less One hundred thirty-seven dollars and forty-six cents 137 46 T. NO. 1, NORTH DIVISION, (formerly Summit Plantation), part of, being a lot of land in the northeast part of said township, bounded and described as follows: Beginning on the north line of said township one mile west from the northeast corner of said township; thence south 100 rods, more or less; thence west of rods; thence north 100 rods; thence east along the north line of said township to the point of beginning. Said lot is reputed to be owned by E. C. Lord and contains fifty acres, more or less Forty-one cents 41


PENOBSCOT COUNTY WILD LANDS-Continued.

CHAP. 974

445

STATE TAX.

- T. NO. 1, NORTH DIVISION, (formerly Summit Plantation), part of, being a lot of land in the northeast part of said township, bounded and described as follows: Beginning on the east line of said township 300 rods from the northeast corner of the township; thence west 160 rods, more or less; thence south 100 rods, more or less; thence east 160 rods, more or less, to the east line of said township; thence north along said east line to the point of beginning. Said lot is reputed to be owned by Mrs. L. Myrick and contains one hundred acres, more or less
- T. NO. 1, NORTH DIVISION, (formerly Summit Plantation), part of, being a lot of land in the northwest corner of the southeast guarter of said township. Said lot is reputed to be owned by W. H. Lord and contains one hundred acres, more or less.....



STATE TAX



45 75

 $11 \ 74$

PENOBSCOT COUNTY WILD LANDS-Continued. Townships. Tax. STATE TAX. Nineteen dollars and forty-five cents 19 45

العناسية الم

Eleven dollars and seventy-four cents_____

T. NO. 1, NORTH DIVISION, (formerly Summit Plantation), part of, being a tract of land in the southeast part of said township. bounded and described as follows: Beginning at a point on the east line of said township three miles from the northeast corner of said township; thence west two miles, more or less; thence south one mile, more or less; thence west one mile, more or less; thence south 481 rods, more or less; thence east 160 rods, more or less; thence north 160 rods, more or less; thence east 277 rods, more or less; thence north 159 rods, more or less; thence east 43 rods, more or less: thence north 162 rods, more or less; thence east 386 rods, more or less, to the east line of said township; thence north along said east line 322 rods, to the point of beginning. Said described land is reputed to be owned by the Lester Dwinel estate, et als, in common and undivided, and contains two thousand three hundred fifty-seven acres. more or less

T. NO. 1. NORTH DIVISION. (formerly Summit Plantation), part of, being a tract of land in the southeast part of said township, bounded and described as follows: Beginning at the southeast corner of said township; thence north along the west line of Grand Falls Plantation, 480 rods, more or less; thence east 320 rods, more or less: thence south 320 rods, more or less; thence west 320 rods, more or less; thence south 108 rods, more or less; thence west 67 rods, more or less; thence north 108 rods, more or less; thence west 74 rods, more or less; thence south 108 rods, more or less; thence west 77 rods, more or less; thence south 52 rods, more or less, to the north line of the town of Greenfield; thence east along the north line of the town of Greenfield 850 rods, more or less, to the point of beginning. Said described land is reputed to be owned by the Lester Dwinel estate, et als, and contains one thousand four hundred twenty-three acres, more or less

Townships.	Tax.	
T. NO. 1. NORTH DIVISION, (formerly Summit Plantation), part of, being a tract of land in the southeast part of said township, bounded and described as follows: Beginning on the east line of said township 480 rods from the southeast corner of said township; thence west 320 rods, more or less; thence south 235 rods; thence northwest 150 rods, more or less; thence west 136 rods, more or less; thence north 100 rods, more or less; thence east 43 rods, more or less; thence north 162 rods, more or less; thence east 386 rods, more or less, to the east line of said town- ship; thence south 150 rods, to the point of beginning. Said described land is reputed to be owned by Stanley P. Dennett, et als, and contains six hundred twenty-eight acres, more or less	Five dollars and eighteen cents	5 18
T. NO. 1. NORTH DIVISION, (formerly Summit Plantation), part of, beginning at a point on the east line of land said to be owned by B. B. Thatcher, et als, and 52 rods north of the south line of said township; thence north along said east line 108 rods, more or less; thence east 77 rods, more or less; thence north 160 rods, more or less; thence east 277 rods, more or less; thence south 34 rods, more or less; thence southeast 119 rods, more or less; thence west 215 rods, more or less; thence north 108 rods, more or less; thence west 74 rods, more or less; thence south 36 rods; thence west 77 rods, more or less; thence north 108 rods, more or less; thence west 74 rods, more or less; thence south 108 rods; thence west 77 rods, more or less, to the point begun at. Said described land is reputed to be owned by Stanley P. Dennett, et als, and contains three hundred ninet-five acres, more or less	Three dollars and twenty-six cents	3 26

.

DENORGOD COTNER BUT D. LANDS Continued

STATE TAX.

977 Снар. 445

STATE TAX.

PENOBSCOT COUNTY WILD LANDS-Concluded.

Townships.	Tax.	
T. NO. 1, NORTH DIVISION, (formerly Summit Plantation), part of, being a lot of land in the southeast part of said township, bounded and described as follows: Beginning at a point one mile west of the east line and one-half mile north of the south line of said township; thence north 94 rods, more or less; thence northwesterly 150 rods, more or less; thence west 136 rods, more or less; thence south 143 rods, more or less; thence southeast 119 rods, more or less; thence east 107 rods, more or less, to the point of beginning. Said described land is reputed to be owned by C. A. Gray and contains two hundred thirty- seven acres, more or less.	One dollar and ninety-six cents	1 96
GRAND FALLS PLANTATION, (formerly township No. 2, North Division), containing twenty-two thousand eighty acres, more or less	One hundred ninety-eight dollars and seventy-two cents	198 72
Total	Nine thousand two hundred sixty-three dollars and twenty-seven cents	\$9,263 27

Townships.	Tax.	
No. 1, R. 6, W. E. L. S	Six dollars and seventy-five cents	\$6 75
No. 2, R. 6, W. E. L. S	Sixteen dollars and fifty cents	16 50
No. 6, R. 6, W. E. L. S	Five dollars and forty-eight cents	548
No. 7, R. 6, W. E. L. S	Nine dollars	9 00
No. 8, R. 6, W. E. L. S	Ten dollars and eighty cents	10 80
A, R. 7, W. E. L. S., in northeast part	Four dollars and ninety-seven cents	4 97
A, R. 7, W. E. L. S., in south part	Nine dollars and sixty cents	9 60
No. 1, R. 7, W. E. L. S	Thirteen dollars and fifty cents	13 50
No. 2, R. 7, W. E. L. S	Twelve dollars and ninety-six cents	12 96
No. 3, R. 7, W. E. L. S	Nine dollars	9 00
No. 4, R. 7, W. E. L. S	Seven dollars and fifty cents	7 50
No. 5, R. 7, W. E. L. S	Seven dollars and twelve cents	7 12
No. 6, R. 7, W. E. L. S	Seven dollars and fifty cents	7 50
No. 7, R. 7, W. E. L. S	Seven dollars and ninety-two cents	792
No. 8, R. 7, W. E. L. S	Seven dollars and fifty cents	7 50
A, R. 8 and 9, W. E. L. S	Five dollars and forty cents	5 40
Io. 1, R. 8, W. E. L. S	Three dollars and twenty-four cents	3 24
Jo. 2, R. 8, W. E. L. S	Seven dollars and twenty cents	720

PENOBSCOT COUNTY PUBLIC LANDS.

STATE TAX.

979 Chap. 445

۰ 		
Townships.	Tax.	
No. 3, R. 8, W. E. L. S	Eight dollars and nine cents	8 09
No. 4, R. 8, W. E. L. S	Three dollars	3 00
No. 5, R. 8, W. E. L. S.	Three dollars	3 00
No. 6, R. 8, W. E. L. S.	Six dollars	6 00
No. 7, R. 8, W. E. L. S	Seven dollars and eighty-seven cents	7 87
No. 8, R. 8, W. E. L. S.	Ten dollars and fifty cents	10 50
No. 4, Indian Purchase, W. E. L. S	Nine dollars	9 00
No. 3, R. 1, N. B. P. P.	Seven dollars and fifty cents	7 50
No. 5, R. 1, N. B. P. P.	Two dollars and seventy cents	2 70
No. 2, R. 8, N. W. P	Twelve dollars and ninety-six cents	12 96
No. 2, R. 9, N. W. P	Seven dollars and twenty cents	7 20
No. 3, R. 9, N. W. P	Seven dollars and twenty cents	7 20
Hopkins Academy Grant	Three dollars and thirty cents	3 30
Total	Two hundred forty dollars and twenty-six cents	\$240 26

PENOBSCOT COUNTY PUBLIC LANDS-Concluded.

PISCATAQUIS COUNTI.		
Towns.	Tax.	
Abbot	Five hundred nineteen dollars and fifty-four cents	\$519 54
Atkinson	Four hundred sixty-five dollars and thirty-two cents	465 32
Blanchard	Two hundred forty-one dollars and twenty-three cents	241 23
Brownville	One thousand five hundred ninety-eight dollars and twelve cents	1,598 12 3,012 75
Foxcroft Greenville Guilford	Two thousand four hundred thirty-six dollars and eighty- three cents One thousand four hundred seventy-one dollars and seven cents Two thousand forty-two dollars and sixty cents	2,436 83 1,471 07 2,042 60
Medford	Two hundred seventy-eight dollars and fifteen cents	278 15
Milo Monsor Orneville	Two thousand nine hundred seventy-seven dollars and forty-three cents Seven hundred seventy-three dollars and eighty-seven cents Three hundred twenty-six dollars and thirteen cents	2,977 43 773 87 326 13
Parkman	Seven hundred dollars and fifty-five cents	700 55
Sangerville Sebec Shirley	One thousand six hundred and twenty dollars and nine- ty-five cents	1,620 95 526 15 262 15

PISCATAQUIS COUNTY.

||

.

PISCATAQUIS COUNTY-Concluded.

Towns.	Tax.	
Wellington	Three hundred seventy-seven dollars and eleven cents	377 11
Williamsburg	One hundred fifty-five dollars and thirty-seven cents	155 37
Willimantic	Two hundred forty-six dollars and six cents	246 06
Total	Twenty thousand thirty-one dollars and thirty-eight cents	\$20,031 38

-

Townships.	Tax.	
AKEVIEW PLANTATION, (formerly T. No. 4, R. 8, N. W. P.), containing twenty-six thousand two hundred seventy acres, more or less	Four hundred seventy-two dollars and eighty-six cents	\$472 86
3ARNARD PLANTATION, (formerly T. No. 6, R. 8, N. W. P.), containing fourteen thousand five hundred eighty-four acres, more or less	Ohe hundred thirty-one dollars and twenty-five cents	131 25
30WERBANK PLANTATION, (formerly T. No. 7, R. 8, N. W. P.), containing twenty-two thousand forty acres, more or less	Four hundred twenty-nine dollars and seventy-eight cents	429 78
F. NO. 4, R. 9, N. W. P., in common and undivided, according to a survey and plan of said township made and returned to the Land Office of the State of Maine by Silas Holman, et al, in 1822. Said township is reputed to be owned by the Charles Stetson estate, et als, and contains twenty-two thousand eighty acres, more or less	Two hundred ninety-eight dollars and eight cents	298 08
F. NO. 5, R. 9, N. W. P., part of, being the east part of said town- ship, bounded and described as follows: Beginning at the northeast corner of the town of Brownville, thence west along the north line of the town of Brownville 962 rods; thence north 450 rods, more or less, to the south line of the Public Lots; thence east along the south line of said Public Lots 450 rods; thence north along the east line of said Public Lots 450 rods; thence west along the north line of the Public Lots 160 rods; thence north 972 rods, more or less, to the south line of T. B, R. 10, W. E. L. S.; thence east along said south line 962 rods to the west line 1,332 rods to the point of beginning. Said described land contains eleven thousand one hundred thirty-six acres, more or less.	One hundred fifty dollars and thirty-three cents	150 33

.

.

.

STATE TAX.

-

983 Снар. 445

PISCATAQUIS COUNTY WILD LANDS-Continued.

Townships. Tax. T. NO. 5, R. 9, N. W. P., part of, being the west part of said township, bounded and described as follows: Beginning at the northwest corner of the town of Brownville; thence east along the north line of Brownville 800 rods, more or less; thence north 480 rods, more or less, to the south line of the Public Lot; thence west along said south line 160 rods; thence north along the west line of said Public Lots, 480 rods; thence east along the north line of said Public Lots 160 rods; thence north 972 rods, more or less, to the south line of T. B. R. 10, W. E. L. S.; tnence west along the south lines of B. R. 10, and B. R. 11, W. E. L. S., S00 rods, more or less, to the east line of T. No. 6, R. 9, N. W. P.; thence south along the said east line of 1, 180, 6, more or less, to the point of beginning; excepting from said description the Snow Lot, so called, now said to be owned by A. F. Arbo. Said described land is reputed to be owned by the Piscataguis Iron Works and contains, with the exception noted. pine thousand eighty acres, more or less One hundred twenty-two dollars and fifty-eight cents----122 58 T. NO. 5, R. 9, N. W. P., part of, being the Snow lot, so called, in the southwest part of said township, bounded and described as follows: Beginning on the south line of said township at the road leading to Katahdin Iron Works; thence east-erly on the town line 150 rods; thence northerly at right angles with the south line of said town 60 rods; thence westerly and parallel to the south line 150 rods to the aforesaid road; thence north 24 degrees west 70.5 rods by said road; thence south 86 degrees west 9 rods by said road; thence north 41 degrees west 23 rods by said road; thence south 17 degrees west 139 rods to the south line of said township; thence south 85 degrees east 94 rods on said town line to the point of beginning. Said lot is reputed to be owned by A. F. Arbo and contains one hundred ten acres, more or less 1 48 One dollar and forty-eight cents-----

T. NO. 6, R. 9, N. W. P., part of, being the entire township with the exception of the Mixer Tract, so called, in the southeast part of said township. Said described part of said township is reputed to be owned by the Piscataquis Iron Works and contains, exclusive of Public Lots, twenty-one thousand six hundred ninety-seven acres, more or less.	Two hundred ninety-two dollars and ninety-one cents	. 292 91
T. N. 6, R. 9, N. W. P., part of, being the Mixer Tract, so called, in the southeast part of said township, bounded and described as follows: Beginning at the southwest corner of T. No. 5, R. 9, N. W. P.; thence north along the west line of said T. No. 5, R. 9, N. W. P., 430 rods, more or less; thence west 1.050 rods, more or less; thence south 450 rods, more or less, to the south line of said township; thence east along said south line 1.080 rods, more or less, to the point begun at. Said tract contains, exclusive of Public Lot, three thousand forty acres, more or less	Forty-one dollars and four cents	41 04
T. NO. 7, R. 9, N. W. P., in common and undivided, according to a survey and plan of said township made and returned to the Land Office of the State of Maine by Silas Holman, in 1822. Said township is reputed to be owned by the H. F. Eaton estate and contains twenty thousand six hundred fifty acres, more or less	Two hundred seventy-eight dollars and seventy-seven	278 77
ELLIOTTSVILLE PLANTATION, (formerly T. No. 8, R. 9, N. W. P.), containing thirty-one thousand six hundred fifty acres, more or less	cents	356 06

-

.

٠

•

٠

STATE TAX.

986Спар. 445


STATE TAX.

PISCATAQUIS COUNTY WILD LANDS-Continued.

ų.

PISCATAQUIS COUNTY	WILD LANDS-Continued.
Townships.	. Tax.
T. NO. 3, R. 5, B. K. P., E. K. R., (Little Squaw), part of, being a tract of land in the northeast part of said township bounded and described as follows: Beginning at the northeast corner of said township; thence south along the west line of the town of Greenville four miles, more or less; thence west two miles and a half, more or less, to the east line of land said to be owned by F. H. Appleton, et als; thence north one and a half miles, more or less, along the east line of land said to be owned by J. S. & F. T. Bradstreet; thence north along said east line two and a half miles, more or less, to the east line of the south line of T. No. 2, R. 6, B. K. P., E. K. R.; thence east along said south line three miles, more or less, to the point of beginning, according to a survey and plan of said township made by Calvin S. Doughty, et als, in 1849, and recorded in the Piscataquis County Registry of Deeds plan book, page 53. Said tract is reputed to be owned eight hundred thirty-five acres, more or less.	One hundred seventeen dollars and fifty-two cents 117 52
T. NO. 3, R. 5, B. K. P., E. K. R., (Little Squaw), part of, being a tract of land, in common and undivided, lying in the southeast part of said township, bounded and described as follows: Beginning at the southeast corner of said township; thence west along the south line of said township 480 rods, more or less, to the east line of the Public Lot; thence north along the east line of the Public Lot 280 rods, more or less; thence west along the Public Lot 120 rods, more or less; thence north along the Public Lot 120 rods, more or less; thence north along the Public Lot 120 rods, more or less; thence north along the Public Lot 280 rods, more or less, to the northeast corner of the Public Lot and to the east line of land said to be owned by F. H. Appleton, et als; thence north along said east line 220 rods, more or less, to the south line of land said to be owned by the Great Northern Paper Co.; thence east along said south line two and a half miles, more or less, to the west line of the towns of Greenville and Shirley two miles to the point of beginning, according to a survey and plan of said township made by Calvin S. Doughty and recorded in the Piscataquis County Registry of Deeds, plan book, page 53. Said tract is reputed to be owned by Dr. C. C. Hall, et als, and contains two thousand five hundred acres, more or less.	Eighteen dollars and seventy-five cents 13 75

- T. NO. 3, R. 5, B. K. P. E. K. R., (Little Squaw), part of, being a tract of land in the northwest part of said township, bounded and described as follows: On the north by the south line of township No. 2, R. 6, B. K. P., E. K. R.; on the east by land said to be owned by the Great Northern Paper Co.; on the south by land said to be owned by F. H. Appleton, et als; on the west by the east line of township No. 2, R. 5, B. K. P., E. K. R., according to a survey and plan of said township made by Calvin S. Doughty in 1849 and recorded in Piscataquis County Registry of Deeds, plan book, page 53. Said tract is reputed to be owned by J. S. & F. T. Bradstreet and contains four thousand acres, more or less_____
- T. NO. 3, R. 5, B. K. P., E. K. R., (Little Squaw), part of, being a tract of land in the southwest part of said township, bounded and described as follows: On the north by land said to be owned by J. S. & F. T. Bradstreet and by land said to be owned by the Great Northern Paper Co.; on the east by land said to be owned by the Great Northern Paper Co., by land said to be owned by Dr. C. C. Hall, et als, and by the west line of the Public Lot; on the south by the north line of the town of Shirley; on the west by the east line of T. No. 2, K. 5, B. K. P., E. K. R., according to a survey and plan of said township made by Calvin S. Doughty in 1849 and recorded in Piscataquis County Registry of Deeds, plan book, page 53. Said tract is reputed to be owned by F. H. Appleton, et als, in common and undivided, and contains seven thousand seven hundred acres, more or less
- T. NO. 2, R. 6, B. K. P., E. K. R., (Big Squaw). Said township is reputed to be owned by the M. G. Shaw Lumber Co., and contains, exclusive of Public Lot, nineteen thousand four hundred twenty-five acres, more or less_____
- I'. NO. 1. R. 9. W. E. L. S., in common and undivided, according to a survey and plan of said township made and returned to the Land Office of the State of Maine by Joseph Norris, in 1827. Said township is reputed to be owned by the S. F. Hersey estate, et al, and contains, exclusive of Public Lot, twenty-two thousand forty acres, more or less_____



CHAP. 44586

-1

Townships. Tax. T. NO. 2. R. 9, W. E. L. S., in common and undivided, according to a survey and plan of said township made and returned to the Land Office of the State of Maine by Joseph L. Kelsey, et al. in 1832. Said township is reputed to be owned by the S. F. Hersev estate, et als, and contains, exclusive of Public Lot, twenty-two thousand forty acres, more or less Two hundred fourteen dollars and eighty-nine cents 214 89 T. NO. 3, R. 9, W. E. L. S., (Mt. Katahdin), in common and un-divided, according to a survey and plan of said township made and returned to the Land Office of the State of Maine by Joseph Norris, in 1827. Said township is reputed to be owned by the S. H. Blake estate, et als, and contains, exclusive of Public Lot, twenty-two thousand forty acres, more or less_____ One hundred sixty-five dollars and thirty cents-----165 30 T. NO. 4. R. 9. W. E. L. S., according to a survey and plan of said township made and returned to the Land Office of the State of Maine by Zebulon Bradley, in 1833. Said township is reputed to be owned by the Katahdin Pulp & Paper Co., and contains, exclusive of Public Lot, twenty-two thousand forty acres, more 181 88 or less One hundred eighty-one dollars and eighty-three cents__ T. NO. 5, R. 9, W. E. L. S., in common and undivided, according to a survey and plan of said township made and returned to the Land Office of the State of Maine by John Webber, et al, in 1832. Said township is reputed to be owned by P. A. Strickland, et als, and contains, exclusive of Public Lot, twenty-two thousand seventeen acres, more or less_____ One hundred thirty-two dollars and ten cents_____ 132 10

- T. NO. 6, R. 9, W. E. L. S., (Trout Brook Town), part of, being sections 1 to 12, inclusive; also the north part of sections 13 and 14, and sections 15, 16, 17, 18, 21, 22, 23, 24, 27, 28, 29, 30, 33, 34, 35 and 36, or five-sixths part of said township, according to a survey and plan of said township made and returned to the Land Office of the State of Maine by Isaac S. Small, et als, in 1834. Said five-sixths part described is reputed to be owned by the Katahdin Pulp & Paper Co., and contains nineteen thousand six hundred ninety-one acres, more or less......
- T. NO. 6, R. 9, W. E. L. S., (Trout Brook Town), part of, being the south part of sections 13 and 14, and that part of section 19 not included in the Public Lot, 20, 26, 31 and 32, in said township, or one-sixth of said township, according to a survey and plan of said township made and returned to the Land Office of the State of Maine by Isaac S. Small, et als, in 1834. Said one-sixth part described is reputed to be owned by the Umbagog Paper Co., and contains three thousand nine hundred thirty-eight acres, more or less______
- T. NO. 7, R. 9, W. E. L. S., part of, being the east half of said township, in common and undivided, according to a survey and plan of said township made and returned to the Land Office of the State of Maine by David Haynes, in 1849. Said east half is reputed to be owned by the Thomas W. Baldwin estate, et als, and contains, exclusive of Public Lot, ten thousand nine hundred ninety-eight acres, more or less.....
- T. NO. 7, R. 9, W. E. L. S., part of, being the southwest quarter of said township, in common and undivided, according to a survey and plan of said township made and returned to the Land Office of the State of Maine by David Haynes, in 1849. Said southwest quarter is reputed to be owned by the estate of Arad Thompson, et als, and contains five thousand seven hundred forty-nine acres, more or less.

Two hundred fifty-one dollars and six cents	251 06
Thirty-five dollars and forty-four cents	35 44
One hundred sixty-four dollars and ninety-seven cents	164 97
Sixty-eight dollars and ninety-nine cents	68 9 9

Townships.	Tax.	
T. NO. 7, R. 9, W E. L. S., part of, being the northwest quarter of said township, according to a survey and plan of said township made and returned to the Land Office of the State of Maine by David Haynes, in 1849. Said northwest quarter is reputed to be owned by Tabor D. Bailey and contains, exclusive of Public Lot, five thousand two hundred forty-nine acres, more or less	Sixty-two dollars and ninety-nine cents	62 99
T. NO. S, R. 9, W. E. L. S., in common and undivided, according to a survey and plan of said township made and returned to the Land Office of the State of Maine by John Webber, et al, in 1832. Said township is reputed to be owned by the Boynton Land Co., et als, and contains, exclusive of Public Lot, twenty- one thousand nine hundred ninety-eight acres, more or less	Two hundred sixty-three dollars and ninety-seven cents	263 97
T. NO. 9. R. 9, W. E. L. S., in common and undivided, according to a survey and plan of said township made and returned to the Land Office of the State of Maine by Isaac S. Small, et al, in 1848. Said township is reputed to be owned by D. Pingree, et als, and contains, exclusive of Public Lot, twenty-one thou- sand nine hundred sixty-nine acres, more or less	Two hundred forty-seven dollars and fifteen cents	24 7 15
T. NO. 10, R. 9, W. E. L. S., in common and undivided, according to a survey and plan of said township made and returned to the Land Office of the State of Maine by Isaac S. Small, in 1848. Said township is reputed to be owned by D. Pingree, et als, and contains, exclusive of Public Lot, twenty-three thousand forty-eight acres, more or less	Two hundred forty-two dollars	242 00
T. A. R. 10, W. E. L. S., in common and undivided, according to a survey and plan of said township made and returned to the Land Office of the State of Maine by Caleb Leavitt, in 1834. Said township is reputed to be owned by John Cassidy, et al, and contains, exclusive of Public Lot, twenty-two thousand forty acres, more or less	One hundred eighty-one dollars and eighty-three cents	131 83

- T. B, R. 10, W. E. L. S., in common and undivided, according to a survey and plan of said township made and returned to the Land Office of the State of Maine by Joseph Norris, in 1327, not including in said description the Philbrook farm, so called, in said township, containing 238 acres. Said township, with the exception noted, contains, exclusive of Public Lot, sixteen thousand one hundred thirty-six acres, more or less.....
- T. B. R. 10, W. E. L. S., part of, being the Philbrook Farm, so called, in said township. Said farm is reputed to be owned by F. H. Drummond and contains two hundred eighty-eight acres, more or less.....
- T. NO. 1, R. 10, W. E. L. S., in common and undivided, according to a survey and plan of said township made and returned to the Land Office of the State of Maine by Joseph Norris, in 1837. Said township is reputed to be owned by James Adams, et als, and contans, exclusive of Public Lot, twenty-two thousand forty acres, more or less
- T. NO. 2, R. 10, W. E. L. S., in common and undivided, according to a survey and plan of said township made and returned to the Land Office of the State of Maine by Joseph Norris, in 1827. Said township is reputed to be owned by the Great Northern Paper Co., et als, and contains, exclusive of Public Lot, twentytwo thousand forty acres, more or less
- T. NO. 3, R. 10, W. E. L. S., in common and undivided, according to a survey and plan of said township made and returned to the Land Office of the State of Maine by Joseph Norris, in 1327. Said township is reputed to be owned by D. Pingree, et als, and contains, exclusive of Public Lot, twenty-two thousand forty acres, more or less.
- T. NO. 4, R. 10, W. E. L. S., part of, being the north half of said township, in common and undivided, according to a survey and plan of said township made and returned to the Land Office of the State of Maine by John Webber, et al, in 1832. Said north half is reputed to be owned by the Charles V. Lord estate and contains. exclusive of Public Lot, ten thousand five hundred eighty-five acres, more or less.

One hundred thirty-three dollars and twelve cents	133 12
Two dollars and fifty-nine cents	2 59
Two hundred thirty-one dollars and forty-two cents	231 42
Two hundred forty-seven dollars and ninety-five cents	247 95
Two hundred forty-seven dollars and ninety-five cents	247 95
One hundred nineteen dollars and eight cents	119 08

STATE TAX.

Townships.	Tax.	
T. NO. 4, R. 10, W. E. L. S., part of, being the south half of said township, according to a survey and plan of said township made and returned to the Land Office of the State of Maine by John Webber, et al, in 1832. Said half township is reputed to be owned by J. P. Bass, et als, and contains, exclusive of Public Lot, eleven thousand six hundred fifty-five acres, more or less	One hundred thirty-one dollars and twelve cents	131 12
T. NO. 5, R. 10, W. E. L. S., part of, being the east half of said township, according to a survey and plan of said township made and returned to the Land Office of the State of Maine by E. Stewart, in 1839. Said east half is reputed to be owned by the estate of S. P. Strickland and contains, exclusive of Public Lot, eleven thousand forty-three acres, more or less	One hundred forty dollars and eighty cents	140 80
T. NO. 5, R. 10, W. E. L. S., part of, being the southwest quarter of said township, according to a survey and plan of said town- ship made and returned to the Land Office of the State of Maine by E. Stewart, in 1839. Said southwest quarter is re- puted to be owned by the Katahdin Pulp & Paper Co., and contains, exclusive of Public Lot, five thousand five hundred ten acres, more or less	Forty-nine dollars and fifty-nine cents	49 59
T. NO. 5, R. 10, W. E. L. S., part of, being the northwest quarter of said township, in common and undivided, according to a survey and plan of said township made and returned to the Land Office of the State of Maine by E. Stewart, in 1839. Said northwest quarter is reputed to be owned by J. P. & C. P. Webber, et als, and contains, exclusive of Public Lot, five thousand seven hundred thirty-two acres, more or less	Seventy-three dollars and eight cents	73 08

رد	T. NO. 6, R. 10, W. E. L. S., in common and undivided, according to a survey and plan of said township made and returned to the Land Office of the State of Maine by Zebulon Bradley, in 1833. Said township is reputed to be owned by the Moses Gid- dings estate, et als, and contains, exclusive of Public Lot, twenty-two thousand seven hundred twenty-nine acres, more or less	Two hundred seventy-two dollars and seventy-five cents	* 272 75
т	. NO. 7, R. 10, W. E. L. S., in common and undivided, according to a survey and plan of said township made and returned to the Land Office of the State of Maine by Zebulon Bradley, et al, in 1839. Said township is reputed to be owned by the East- ern Land Co., et als, and contains, exclusive of Public Lot, twenty-three thousand four hundred eighty-nine acres, more or less	One hundred ninety-three dollars and seventy-eight cents	193 78
т	. NO. 8, R. 10, W. E. L. S., in common and undivided, according to a survey and plan of said township made and returned to the Land Office of the State of Maine by Zebulon Bradley, et al, in 1833. Said township is reputed to be owned by D. Pin- gree, et als, and contans, exclusive of Public Lot, twenty-two thousand seven hundred sixty acres, more or less	Two hundred seventy-three dollars and twelve cents	273 12
т	NO. 9, R. 10, W. E. L. S., in common and undivided, according to a survey and plan of said township made and returned to the Land Office of the State of Maine by Isaac S. Small, in 1848. Said township is reputed to be owned by D. Pingree, et als, and contains, exclusive of Public Lot, twenty-two thousand nine hundred eighty-seven acres, more or less	Two hundred forty-one dollars and thirty-seven cents	241 37
т	NO. 10, R. 10, W. E. L. S., in common and undivided, according to a survey and plan of said township made and returned to the Land Office of the State or Maine by Isaac S. Small, et al, in 1848. Said township is reputed to be owned by D. Pingree, et als, and contains, exclusive of Public Lot, twenty-four thou- sand three hundred ninety-three acres, more or less	Two hundred ninety-two dollars and seventy-two cents.	292 72
т	A, R. 11, W. E. L. S., in common and undivided, according to a survey and plan of said township made and returned to the Land Office of the State of Maine by Joseph Norris, in 1827. Said township is reputed to be owned by John Cassidy, et als, and contains, exclusive of Public Lot, twenty-three thousand one hundred six acres, more or less	Two hundred seventy-seven dollars and twenty-seven cents	277 27

63

• • • •

STATE TAX.

PISCATAQUIS COUNTY WILD LANDS-Continued.

Townships.	Tax.	
T. B, R. 11, W. E. L. S., part of, being sections 1, 2, 3, 4, 5, 9, 10, 11, 14, 16, 17, 18, 19 and lot 21, and that part of 20 not included in the Public Lot, according to a survey and plan of said town- ship made and returned to the Land Office of the State of Maine by D. Parker. Said sections are reputed to be owned by the Harriet S. Griswold estate, et als, and contain eight thousand five hundred seventy-seven acres, more or less.	One hundred twenty-eight dollars and sixty-six cents	128 6 6
I. B, R. 11, W. E. L. S., part of, being section 7 in said township, in common and undivided, according to a survey and plan of said township made and returned to the Land Office of the State of Maine by D. Parker. Said section is reputed to be owned by F. H. Drummond, et als, and contains six hundred forty acres, more or less	Nine dollars and sixty cents	9 60
F. B, R. 11, W. E. L. S., part of, being sections 13, 15, 24, 25, 31, and the north half of section 8, in common and undivided, according to a survey and plan of said township made and returned to the Land Office of the State of Maine by D. Parker. Said sec- tions are reputed to be owned by J. H. Smith, et als. and con- tain three thousand three hundred thirty acres, more or less	Forty-nine dollars and ninety-five cents	49 9 5
T. B, R. 11, W. E. L. S., part of, being sections 22, west half of 23, 26, 27, 28, 29, 30, 32, 33, 34, 35 and 36, A, B, C, D, E and F, in common and undivided, according to a survey and plan of said township made and returned to the Land Office of the State of Maine, by D. Parker. Said sections are reputed to be owned by the estate of Harriet S. Griswold, et als, and contain thirteen thousand one hundred eighty-three acres, more or less	One hundred ninety-seven dollars and seventy-five cents	197 75
F. NO. 1, R. 11, W. E. L. S., in common and undivided, according to a survey and plan of said township made and returned to the Land Office of the State of Maine by Joseph Norris, in 1827. Said township is reputed to be owned by J. P. Bass, et als, and contains, exclusive of Public Lot, twenty-two thousand forty acres, more or less	Two hundred forty-seven dollars and ninety-five cents	247 95

STATE TAX.

- T. NO. 2. R. 11, W. E. L. S., (Rainbow Town), part of, being sections 1, 2, 3, 7, 9, 10, 11, 13, 14, 15, 16, 19, 20, 21, 22, 25, 26, 27, 28, 29, 30, 31, 32, 33, 34, 35 and 36, in common and undivided, according to a survey and plan of said township made and returned to the Land Office of the State of Maine by Zebulon Bradley, in 1842. Said sections are reputed to be owned by A. W. Benson, et als, and contain seventeen thousand four hundred thirtythree acres, more or less
- T. NO. 2, R. 11, W. E. L. S., (Rainbow Town), part of, being sections 4, 5, 6, 12, 17, 23 and 24, in common and undivided, according to a survey and plan of said township made and returned to the Land Office of the State of Maine by Zebulon Bradley, in 1842. Said sections are reputed to be owned by the heirs of C. G. Sterns and contain four thousand six hundred seven acres, more or less.......
- T. NO. 4, R. 11, W. E. L. S., part of, being the west and northeast parts of said township, bounded and described as follows: Beginning at the northwest corner of T. No. 3, R. 11, W. E. L. S.; thence east along the north line of said township three miles, 48 rods; thence north three miles, 264 rods to the south line of T. No. 5, R. 11, W. E. L. S.; thence morth along said west line three miles, 264 rods to the south line six miles and 48 rods, to the east line of T. No. 4, R. 12, W. E. L. S.; thence south along said south line six miles and 48 rods, to the east line of T. No. 4, R. 12, W. E. L. S.; thence south along said tract is reputed to be owned by J. Hopkins Smith, et als, and contains, exclusive of Public Lot, twenty thousand one hundred three acres, more or less
- STATE TAX.

996 CHAP. 445

STATE TAX.

Townships.	Tax.	
T. NO. 4, R. 11, W. E. L. S., part of, being a tract of land in the southeast part of said township, bounded and described as follows: Beginning at the southeast corner of said township; thence west along the south line of said township three miles; thence north 336 rods; thence east one mile; thence south 80 rods; thence east two miles, to the east line of said township; thence south along the east line of said township to the point of beginning. Said tract is reputed to be owned by Rosalie Waterman and contains one thousand six hundred ninety-six acres, more or less	Twenty-two dollars and ninety cents	3 5 90
T. NO. 4, R. 11, W. E. L. S., part of, being a tract of land in the southeast part of said township, bounded and described as follows: Beginning on the east line of said township 256 rods from the southeast corner thereof and on the north line of land said to be owned by Rosalie Waterman; thence west along said north line two miles; thence north 80 rods; thence west one mile to the east line of land said to be owned by J. Hop- kins Smith, et als; thence north along the east line of said Smith, et als, 447 rods; thence east three miles to the east line of said township; thence south along said east line 527 rods to the point of beginning. Said tract is reputed to be owned by Engel & McNulty, in common and undivided, and contains three thousand two acres, more or less	Forty dollars and fifty-three cents	40 53
T. NO. 4, R. 11, W. E. L. S., part of, being a tract of land in the southeast part of said township, bounded and described as follows: Beginning at a pont on the east line of said township 783 rods from the southeast corner of said township and on the north line of land said to be owned by Engel & McNulty; thence west along said north line three miles; thence north 177 rods; thence east three miles to the east line of said township; thence south along said east line 177 rods, to the point of beginning. Said tract is reputed to be owned by Laura A. McNulty and contains one thousand sixty-two acres, more or less	Fourteen dollars and thirty-four cents	14-34

T. NO. 5, R. 11, W. E. L. S., in common and undivided, according to a survey and plan of said township made and returned to the Land Office of the State of Maine by William F. Parrott, et als, in 1840. Said township is reputed to be owned by the Boynton Land Co., et als, and contains, exclusive of Fublic Lot, twenty-two thousand three hundred eighty-three acres, more or less	Three hundred two dollars and seventeen cents	302 17	
T. NO. 6, R. 11, W. E. L. S., in common and undivided, according to a survey and plan of said township made and returned to the Land Office of the State of Maine by William P. Parrott, et al, in 1840. Said township is reputed to be owned by the Prentiss estate and contains, exclusive of Public Lot, twenty- two thousand forty acres, more or less	Two hundred sixty-four dollars and forty-eight cents	264 48	-
T. NO 1, R. 11, W. E. L. S., in common and undivided, according to a survey and plan of said township made and returned to the Land Office of the State of Maine by William P. Parrott, et al, in 1840. Said township is reputed to be owned by the S. H. Blake estate, et als, and contains, exclusive of Public Lot, twenty-two thousand eight hundred three acres, more or less	Two hundred seventy-three dollars and sixty-four cents	273 64	STATE (
⁷⁷ . NO. 8, R. 11, W. E. L. S., part of, being a tract of land in the north part of said township, bounded and described as follows: Beginning at the northwest corner of T. No. 8, R. 10, W. E. L. S.; thence south along the west line of said T. No. 8, K. 10, to the north line of land said to be owned by D. Pingree, et als; thence west along said north line to the east line of section number 7 in said township No. 8, R. 11, W. E. L. S.; thence north along the east line of said township the same direction 252 rods, more or less; thence west 480 rods, more or less, to the west line of said township; thence east along said north line of said township; thence east along said north line to the point of beginning. Said tract is reputed to be owned by Engle & Lumbert, in common and undivided, and contains five thousand seven hundred ninety-			TAX.
nine acres, more or less	Sixty dollars and eighty-nine cents	60 89	

.

||

STATE TAX.

11

PISCATAQUIS COUNTY WILD LANDS-Continued.

PISCATAQUIS COUNTY WILD LANDS—Continued.		
Townships.	Tax.	
T. NO. 8, R. 11, W. E. L. S., part of, being the south three-quarters of said township, bounded and described as follows: Begin- ning at the southwest corner of T. No. 8, R. 10, W. E. L. S.; thence north along the west line of said township No. 8, K. 10, W. E. L. S., to the south line of land said to be owned by Engel & Lumbert; thence west along the said south line to the east line of section 7; thence north along the east line of section 7 to the north line of said section; thence north in the same direction 252 rods, more or less; thence west 480 rods, more or less, to the west line of said township; thence south along said west line to the north line of T. No. 7, R. 11, W. E. L. S.; thence east along said north line to the point of beginning. Said tract is reputed to be owned by D. Pingree, et als, and contains, exclusive of Public Lot, sixteen thousand three hundred ninety- five acres, more or less.	One hundred ninety-six dollars and seventy-four cents	196 74
C. NO. 9. R. 11, W. E. L. S., part of, being the north half of said townsbip, in common and undivided, according to a survey and plan of said township made and returned to the Land Office of the State of Maine by Noah Barker, in 1848. Said half town- ship is reputed to be owned by the Fish River Lumber Co., and contains, exclusive of Public Lot, eleven thousand one hundred acres, more or less	One hundred thirty-three dollars and twenty cents	133 20
F. NO. 9, R. 11, W. E. L. S., part of, being the south half of said township, in common and undivided, according to a survey and plan of said township made and returned to the Land Office of the State of Maine by Noah Barker, in 1848. Said half town- ship is reputed to be owned by D. Pingree, et als, and contains, exclusive of Public Lot, eleven thousand one hundred acres, more or less	One hundred thirty-three dollars and twenty cents	133 20

6

- T. NO. 10, R. 11, W. E. L. S., according to a survey and plan of said township made and returned to the Land Office of the State of Maine by Noah Barker, in 1848. Said township is reputed to be owned by the American Realty Co., et al, and contains twenty-two thousand seven hundred sixty acres, more or less

- T. NO. S. R. 10, N. W. P., (Bowdoin College West), part of, being the east three-eighths part of said township, in common and undivided, according to a survey and plan of said township made by Louis Oakes, et als, a committee appointed by the Supreme Judicial Court for Piscataquis County for the partition of said township. Said east part is reputed to be owned by the Hinckley heirs, et als, and contains eight thousand six
 - hundred forty acres, more or less_____

Two hundred thirty-eight dollars and ninety-eight cents	238 98
One hundred ninety-four dollars and forty cents	194 40
One hundred three dollars and sixty-eight cents	103 68
One hundred twenty-nine dollars and sixty cents	129 60

STATE TAX.

PISCATAQUIS COUNTY WILD LANDS-Continued.

ν.

Townshlps.	Tax.	
T. NO. 8. R. 10, N. W. P., (Bowdoin College West), part of, being the west five-eighths part of said township, according to a sur- vey and plan of said township made by Louis Oakes, et als, a committee appointed by the Supreme Judicial Court for Pis- cataquis County for the partition of said township. Said west part is reputed to be owned by the Moosehead Investment Co., and contains, exclusive of Public Lot, thirteen thousand four hundred forty acres, more or less	Two hundred one dollars and sixty cents	201 60
T. A. R. 12, W. E. L. S., part of, being the north part of said town- ship, being that part set off to Wesleyan Academy, according to a survey and plan of said tract made and returned to the Land Office of the State of Maine by Hiram Rockwood, in 1831. Said tract is reputed to be owned by J. S. & F. T. Bradstreet and contains, exclusive of Public Lot, eleven thousand forty acres, more or less		
T. A. R. 12, W. E. L. S., part of, being the south part of said town- ship, in common and undivided, according to a survey and plan of said south part made and returned to the Land Office of the State of Maine by Joseph Norris, in 1827. Said south part is reputed to be owned by the estate of Harriet S. Griswold, et als, and contains, exclusive of Public Lot, thirteen thousand seven hundred seventy-five acres, more or less	One hundred forty-nine dollars and four cents	149 04
T. NO. 1, R. 12, W. E. L. S., part of, being the north two-thirds part of said township, in common and undivided, according to a surrey and plan of said township made and returned to the Land Office of the State of Maine by Joseph Norris, in 1827. Said two-thirds is reputed to be owned by the Great Northern Paper Co., et als, and contains, exclusive of Public Lot, four- teen thousand seven hundred twenty acres, more or less	One hundred seventy-six dollars and sixty-four cents	176 6 4

- T. NO. 1, R. 12, W. E. L. S., part of, being the south one-third part of said township, according to a survey and plan of said township made and returned to the Land Office of the State of Maine by Zebulon Bradley, et als, in 1943. Said one-third is reputed to be owned by J. S. & F. T. Bradstreet and contains, exclusive of Public Lot, seven thousand three hundred sixty acres, more or less
- T. NO. 2, R. 12, W. E. L. S., part of, being sections 1, 2, that part of section 7 lying west of Black brook, sections 28, 29, 30, 31, 36 and the west half of section 34, known as the "Neally Lots," according to a survey and plan of said township made by Edwin and Thomas Rose. Said sections are reputed to be owned by John Cassidy and contain five thousand one hundred fifty-six acres, more or less______
- T. NO. 2, R. 12, W. E. L. S., part of, being sections 3, that part of section 7 lying east of Black brook, sections 8, 9, 13, 14, 15, 16, 17, 18, 19, 20, 21, 22, 23, 24, 25, 26, 27, 32 and 33, in common and undivided, known as the "Clark Lots," according to a survey and plan of said township made by Edwin and Thomas Rose. Said sections are reputed to be owned by John Cassidy, et als, and contain thirteen thousand sixty-eight acres, more or less.....
- T. NO. 3, R. 12, W. E. L. S., part of, being the east half of said township, according to a survey and plan of said township made and returned to the Land Office of the State of Maine by Edwin Rose, in 1834. Said half is reputed to be owned by J. P. & C. P. Webber and contains, exclusive of Public Lot, eleven thousand twenty acres, more or less______

Ninety-three dollars and eighty-four cents	93 84
Sixty-nine dollars and sixty-one cents	69 61
Fifty-one dollars and fifty-two cents	51 62
One hundred seventy-six dollars and forty-two cents	176 42
One hundred twenty-three dollars and ninety-seven cents	123 97

Townships.	Tax.	
T. NO. 3, R. 12, W. E. L. S., part of, being the west half of said township, according to a survey and plan of said township made and returned to the Land Office of the State of Maine by Edwin Rose, in 1834. Said half is reputed to be owned by F. H. Appleton, et al, and contains, exclusive of Public Lot, eleven thousand twenty acres, more or less	One hundred fifteen dollars and seventy-one cents	J15 71
T. NO. 4, R. 12, W. E. L. S., part of, being sections 4, 5, 6, 10, 11, 12, 16, 17, 18, 21, 22, 23, 26, 27, 28, 31, 32 and 33, according to a survey and plan of said township made and returned to the Land Office of the State of Maine by Caleb Leavitt, et als, in 1835. Said sections are reputed to be owned by Abbie P. Godfrey. et als, and contain, in common and undivided, exclusive of Public Lot, eleven thousand seventy-two acres, more or less	One hundred sixteen dollars and twenty-six cents	116 2 6
T. NO. 4, R. 12, W. E. L. S., part of, being sections 2, 3, 7, 8, 9, 13, 14, 15, 19, 20, 24, 25, 29, 30, 34, 35, 36, 37 and 38, and that part of section 1 not included in the Public Lot. Said sections are reputed to be owned by the Great Northern Paper Co., and contain ten thousand eight hundred fifty-two acres, more or less	One hundred sixty-two dollars and seventy-eight cents	162 78
T. NO. 5, R. 12, W. E. L. S., in common and undivided, according to a survey and plan of said township made and returned to the Land Office of the State of Maine by William P. Parrott, et al, in 1840. Said township is reputed to be owned by the Hinckley heirs, et als, and contains, exclusive of Public Lot, twenty-three thousand three hundred thirty-seven acres, more or less	Three hundred fifteen dollars and five cents	315 05

- T. NO. 6. R. 12, W. E. L. S., in common and undivided, according to a survey and plan of said township made and returned to the Land Office of the State of Maine by William P. Parrott, et al. in 1840. Said township is reputed to be owned by John Cassidy, et als. and contains, exclusive of Public Lot, twentytwo thousand five hundred fifty-four acres, more or less......
- T. NO. 7, R. 12, W. E. L. S., part of, being the entire township with the exception of two lots of 500 acres and 200 acres respectively. in common and undivided, according to a survey and plan of said township made by Daniel Barker, in 1850. Said township, with the exceptions noted, is reputed to be owned by the Boynton Land Co., et als, and contains, exclusive of Public Lot, twenty-two thousand five hundred four acres, more or less.....
- T. NO. 7, R. 12, W. E. L. S., part of, being a lot in the southwest quarter of said township, according to a survey and plan of said township made by Daniel Barker, in 1850. Said lot, known as Chamberlain Farm, contains five hundred acres, more or less
- T. NO. 7. R. 12. W. E. L. S., part of, being a lot in the northwest quarter of said township, according to a survey and plan of said township made by Daniel Barker, in 1850. Said lot contains two hundred acres, more or less--------

- Two hundred seventy dollars and sixty-five cents 270 65 Two hundred seventy dollars and five cents------270 05 Six dollars 6 00 Two dollars and forty cents 2 40 Three hundred ninety-eight dollars and twenty-three cents 893 23 One hundred four dollars and twenty-five cents. 104 25
- STATE TAX

Снар, 445

Townships.	Tax.	
T. NO. 9, R. 12, W. E. L. S., part of, being the south half of said township, in common and undivided, according to a survey and plan of said township made and returned to the Land Office of the State of Maine by R. B. Tarbox, et als, in 1849. Said south half is reputed to be owned by D. Pingree, et als, and contains ten thousand six hundred ninety-two acres, more or less	One hundred twenty-eight dollars and thirty cents	128 30
T. NO. 10, R. 12, W. E. L. S., in common and undivided, according to a survey and plan of said township made and returned to the Land Office of the State of Maine by Noab Barker. in 1847, not including the Heron Lake Dam Lot, so called. Said town- ship is reputed to be owned by the S. F. Hersey estate, et als, and contains, exclusive of Public Lot, twenty-one thousand two hundred seventy-six acres, more or less	Two hundred twenty-three dollars and forty cents	. 223 40
T. NO. 10, R. 12, W. E. L. S., part of, being a tract of land situated in the southeast corner of the west one-half of said township and on the Allegash river. Said lot, known as the Heron Lake Dam Lot, contains seven hundred fourteen acres, more or less	Seven dollars and fifty cents	7 50
T. A, R. 13, W. E. L. S., with the exception of the Sawyer Farm, so called, according to a survey and plan of said township made by William P. Oakes, in 1399. Said township is reputed to be owned by the Hollingsworth & Whitney Co., and contains, exclusive of Public Lot, twenty-one thousand seven hundred twenty acres, more or less	Four hundred seven dollars and twenty-five cents	407 25

T. A, R. 13, W. E. L. S., part of, being a farm and the buildings thereon, situated in the northwest corner of said township, bounded and described as follows: Beginning at the northwest corner of said township; thence east along the north line of said township 320 rods; thence south 160 rods; thence west 320 rods to the west line of said township; thence north along said west line 160 rods, to the point of beginning. Said described tract is reputed to be owned by C. L. Sawyer and contains three hundred twenty acres, more or less	Twenty-eight dollars and eighty cents	28 80	
T. A 2, RANGES 13 AND 14, W. E. L. S., part of, in common and undivided, being a tract of land lying in the east part of said township, known as the Baker Mountain Tract, and bounded and described as follows: On the north by the south line of township A, R. 13, W. E. L. S.; on the east by the west line of the Public Lots; on the south by the north line of townships 7, R. 10, and 8, R. 10, N. W. P.; on the west by land said to be owned by J. P. & C. P. Webber, et als, and contains two thousand six hundred ninety-five acres, more or less	Thirty-seven dollars and thirty-six cents	37 36	STATE
T. A 2, RANGES 13 AND 14, W. E. L. S., part of, in common and undivided, bounded and described as follows: On the north by the south line of townships A, R. 13, and A, R. 14, W. E. L. S.; on the east by land said to be owned by J. P. & C. P. Webber, et als; on the south by the north line of township 8, R. 10, N. W. P., and the town of Greenville; on the west by Moosehead Lake, not including in said description two shore lots on Moosehead Lake of 100 acres and 82 acres, respectively. Said tract is reputed to be owned by S. R. Prentiss, et als, and contains fourteen thousand two hundred seventy acres, more or less	One hundred ninety-two dollars and sixty-four cents	192 64	TAX.
T. A 2, RANGES 13 AND 14, W. E. L. S., part of, being a shore lot on Moosehead Lake, in the southwest part of said township. Said lot is reputed to be owned by the Burnt Jacket Camp Club and contains one hundred acres, more or less	One dollar and fifty cents	1 50	

.

[

•

	- und :		
•	One dollar and twenty-three cents	1 23	
	Two hundred forty-five dollars and eighty-five cents	245 85	
	Fifty-one dollars and sixty-eight cents	51 68	
	Thirty dollars and fifty-six cents	30 56	

Tax.

PISCATAQUIS COUNTY WILD LANDS-Continued.

contains eighty-two acres, more or less
T. NO. 1, R. 13, W. E. L. S., part of, being sections 1, 2, 3, 7, 8, 9, 13, 14, 19, 20, 21, 22, 23, 24, 25, 26, 27, 29, 30, 31, 32, 33, 34, 35 and 36, in common and undivided, according to a survey and plan of said township made and returned to the Land Office of the State of Maine by Isaac S. Small in 1842. Said sections are reputed to be owned by the H. W. & Eliza A. Bradbury estate and con-

Townships.

T. A 2, RANGES 13 AND 14, W. E. L. S., part of, being a shore lot on Moosehead Lake at the end of the point north of Beaver Cove. Said lot is reputed to be owned by Charles B, Dunn and

T. NO. 1, R. 13, W. E. L. S., part of, being sections 4, 5, 10, 11, 16 and 17, in said township, according to a survey and plan of said township made and returned to the Land Office of the State of Maine by Isaac S. Small, in 1842. Said sections are reputed to be owned by C. F. Woodard and contain three thousand eight hundred twenty-eight acres, more or less......

tain fourteen thousand nine hundred acres, more or less_____

T. NO. 1, R. 13, W. E. L. S., part of, being sections 6, 12 and 18, in common and undivided, according to a survey and plan of said township made and returned to the Land Office of the State of Maine by Isaac S. Small, in 1842. Said sections are reputed to be owned by the Bradley Land & Lumber Co., et al, and comtain one thousand eight hundred fifty-two acres, more or less... STATE TAX.

- T. NO. 2, R. 13, W. E. L. S., part of, being that part of said township that lies westerly and southerly of Ragged Lake and Ragged stream, according to a survey and plan of said township made and returned to the Land Office of the State of Maine by Joseph L. Kelsey, in 1831. Said described land is reputed to be owned by the Great Northern Paper Co., and contains thirteen thousand eight hundred forty acres, more or less......
- T. NO. 2, R. 13, W. E. L. S., part of, being that part of said township that lies easterly and northerly of Ragged Lake and stream, according to a survey and plan of said township made and returned to the Land Office of the State of Maine by Joseph L. Kelsey, in 1831. Said described land is reputed to be owned by T. U. Coe and contains five thousand one hundred eighty-one acres, more or less
- T. NO. 2, R. 13, W. E. L. S., part of, being the large island in Ragged Lake, in common and undivided, according to a survey and plan of said township made and returned to the Land Office of the State of Maine by Joseph L. Kelsey, in 1831. Said island is reputed to be owned by the Great Northern Paper Co., et al, and contains ninety-five acres, more or less......
- T. NO. 4, R. 13, W. E. L. S., in common and undivided, according to a survey and plan of said township made and returned to the Land Office of the State of Maine by Caleb Leavitt, et al, in 1835. Said township is reputed to be owned by the Great Northern Paper Co., et als, and contains, exclusive of Public Lot, twenty-one thousand five hundred ninety-two acres, more or less

One hundred eighty-six dollars and eighty-four cents	186 84
Sixty-nine dollars and ninety-four cents	69 9 1
One dollar and forty-two cents	1 42
Two hundred eighty-one dollars and one cent	281 01
Two hundred ninety-one dollars and fifty-six cents	291 5 6

Townships.	Tax.	
T. NO. 5, R. 13, W. E. L. S., (Chesuncook), part of, being the tract of land conveyed by the State of Maine to the Maine Female Seminary, in common and undivided, according to a survey and plan of said township made and returned to the Land Office of the State of Maine by Mark Barker. Said tract is reputed to be owned by D. Pingree, et al, and contains three thousand nine hundred ninety-three acres, more or less	Fifty-three dollars and ninety-one cents	53 91
T. NO. 5, R. 13, W. E. L. S., (Chesuncook), part of, being the entire township, in common and undivided, not including the Maine Female Seminary Grant and the settlers' lots at the head of Chesuncook Lake, according to a survey and plan of said town- ship made and returned to the Land Office of the State of Maine by D. Barker, in 1859. Said township, with the exceptions noted, is reputed to be owned by John Cassidy, et als, and contains fourteen thousand four hundred nineteen acres, more or less	One hundred seventy-three dollars and three cents	173 03
T. NO. 5, R. 13, W. E. L. S., (Chesuncook), part of, being lot A of the settlers' lots, so called, according to a survey and plan of said township made and returned to the Land Office of the State of Maine by D. Barker, in 1859. Said lot contains one hundred fifty-four acres, more or less	Two dollars and thirty-one cents	2 31
T. NO. 5, R. 13, W. E. L. S., (Chesuncook), part of, being lot B of the settlers' lots, so called, according to a survey and plan of said township made and returned to the Land Office of the State of Maine by D. Barker, in 1859. Said lot contains one hundred fifty-one acres, more or less	Two dollars and twenty-six cents	2 26
T. NO. 5, R. 13, W. E. L. S., (Chesuncook), part of, being lot C of the settlers' lots, so called, according to a survey and plan of said township made and returned to the Land Office of the State of Maine by D. Barker, in 1859. Said lot contains one hundred nlnety-two acres, more or less	Two dollars and eighty-eight cents	0.92
	I "O domais and eighty eight cents	2 88

T. NO. 5, R. 13, W. E. L. S., (Chesuncook), part of, being lot D of the settlers' lots, so called, according to a survey and plan of said township made and returned to the Land Office of the State of Maine by D. Barker, in 1859. Said lot contains one hundred seventy-four acres, more or less	
T. NO. 5, R. 13, W. E. L. S., (Chesuncook), part of, being lot K of the settlers' lots, so called, according to a survey and plan of said township made and returned to the Land Office of the State of Maine by D. Barker, in 1859. Said lot contains one hundred	Two dollars and sixty-one cents
forty-seven acres, more or less T. NO. 5, R. 13, W. E. L. S., (Chesuncook), part of, being lot G of the settlers' lots, so called, according to a survey and plan of said township made and returned to the Land Office of the State of Maine by D. Barker, in 1859. Said lot contains one hundred	Two dollars and twenty-one cents 2 21
fifty-one acres, more or less T. NO. 5, R. 13, W.E. L. S., (Chesuncook), part of, being lot H of the settlers' lots, so called, according to a survey and plan of said township made and returned to the Land Office of the State	Two dollars and twenty-seven cents 2 27
 of Maine by D. Barker, in 1359. Said lot contains one hundred sixty-four acres, more or less	Two dollars and forty-six cents 2 46
Barker, in 1859. Said lot contains one hundred acres, more or less	One dollar and fifty cents 1 50
lots, so called, according to a survey and plan of said lot made by D. Barker, in 1859. Said lot contains one hundred fifty-five acres, more or less	Two dollars and thirty-three cents 2 33
T. NO. 6. R. 13, W. E. L. S., in common and undivided, according to a survey and plan of said township made and returned to the Land Office of the State of Maine by William P. Parrott, et al, in 1840. Said township is reputed to be owned by John Cassidy, and contains, exclusive of Public Lot, twenty-one thousand nine hundred eighty-three acres, more or less	• Two hundred ninety-six dollars and seventy-eight cents 296 73

×

Townships.	· Tax.	
NO. 7, R. 13, W. E. L. S., in common and undivlded, according to a survey and plan of said township made and returned to the Land Office of the State of Maine by William P. Parrott, et al, in 1840. Said township is reputed to be owned by D. Pingree, et als, and contains, exclusive of Public Lot, twenty- three thousand two hundred seventy-two acres, more or less	• Two hundred ninety-six dollars and seventy-three cents	296 73
NO. 8, R. 13, W. E. L. S., (Eagle Lake), in common and un- divided, according to a survey and plan of said township made and returned to the Land Office of the State of Maine by Wil- liam P. Parrott, et al, in 1840. Said township is reputed to be owned by D. Pingree, et als, and contains, exclusive of Fublic Lot, twenty-two thousand eight hundred thirty-five acres, more or less	Two hundred ninety-one dollars and fifteen cents	291 15
NO. 9, R. 13, W. E. L. S., in common and undivided, according to a survey and plan of said township made and returned to the Land Offices of the State of Maine by Noah Barker, in 1847. Said township is reputed to be owned by D. Pingree, et als, and contains, exclusive of Public Lot, twenty-two thousand three hundred eighty-three acres, more or less.	• Two hundred sixty-eight dollars and sixty cents	263 60
NO. 10, R. 13, W. E. L. S., part of, being the south half and the northeast quarter, in common and undivided, according to a survey and plan of said township made and returned to the Land Office of the State of Maine by Noah Barker, in 1347. Said described land is reputed to be owned by the American Realty Co., et als, and contains, exclusive of Public Lot, sixteen thou- sand six hundred eighty-nine acres, more or less	One hundred seventy-five dollars and twenty-four cents	175 24
NO. 10, R. 13, W. E. L. S., part of, being the northwest quarter of said township, in common and undivided, according to a survey and plan of said township made by Noah Barker, in 1847. Said described land is reputed to be owned by the estate of George and heirs of I. Stetson, et al, and contains, exclusive of Public Lot, five thousand five hundred sixty-three acres, more or less	Fifty-eight dollars and forty-one cents	58 41

DISCAMA OTHE COTTINE THE R A STOC ~ . . -

.

.

Снар. 445 1010

STATE TAX.

- T. A. R. 14, W. E. L. S., (Lily Bay), with the exception of lot 1, according to a survey and plan of said township made by Robert Scammon, in 1837. Said township is reputed to be owned by the Hollingsworth & Whitney Co., and contains, exclusive of Public Lot, eighteen thousand four acres, more or less-------
- T. A. R. 14, W. E. L. S., part of, being lot 1, in the northeast corner of said township, according to a survey and plan of said township made by Robert Scammon, in 1837. Said lot is reputed to be owned by C. L. Sawyer and contains one hundred sixty acres, more or less -------
- T. NO. 1, R. 14, W. E. L. S., (Spencer Bay), part of, being the north part of said township, in common and undivided, bounded and described as follows: Beginning on the east shore of Spencer Bay in Moosehead Lake at the north line of A, R. 14, W. E. L. S.; thence east along the north line of A, R. 14, W. E. L. S.; thence east along the north line of A, R. 14, W. E. John S. S.; thence the of T. No. 1, R. 13, W. E. L. S.; thence north along said west line of T. No. 1, R. 13, W. E. L. S.; thence north along said west dine to the south line of land said to be owned by the Bradbury estate; thence west along the south line of said Bradbury to the shore of Spencer Bay; thence south along the shore of said Spencer Bay to the point of beginning. Said described land is reputed to be owned by William Stanford Stevens, et als, and contains eleven thousand three hundred live acres, more or less

T. NO. 1, R. 14, W. E. L. S., (Blake Town), part of, being the south part of said township, in common and undivided, bounded and described as follows: Beginning on Moosehead Lake at the south line of Day's Academy Grant; thence easterly along the south line of Day's Academy Grant; thence north along said east line of said Day's Academy Grant; thence north along said east line two miles, 296 rods, to the south line of Middlesex Canal, W. E. L. S.; thence east along said south line of T. No. 1, R. 13, W. E. L. S.; thence south along said west line to the north line of land's and west line of T. No. 1, R. 13, W. E. L. S.; thence weekerly along said north line to the shore of Spencer Bay; thence along the shore of Spencer Bay and Moosehead Lake to the Bradbury estate, et als, and contains, exclusive of Public Lot, eleven thousand three hundred five acres, more or less.......

- Four hundred thirty-two dollars and ten cents-----432 10 Three dollars and eighty-four cents 3 84 169 53 One hundred eighteen dollars and seventy cents..... 118 70
- STATE TAX

Townships.	Tax.	
X, R. 14, W. E. L. S., according to a survey and plan of said town- ship made and returned to the Land Office of the State of Maine by Joseph L. Kelsey, in 1831. Said tract is reputed to be owned by John Cassidy and contains, exclusive of Public Lot, five thousand seven hundred fifty-four acres, more or less	Eighty-six dollars and thirty-one cents	S6 31
T. NO. 3, RANGES 14 AND 15, W. E. L. S., part of, being the cast part of said township, in common and undivided, according to a survey and plan of said township made and returned to the Land Office of the State of Maine by Josiah Spaulding, et als, in 1245. Said east part is reputed to be owned by Abbie P. God- frey. et als, and contains, exclusive of Public Lot, seventeen thousand nine hundred twenty-eight acres, more or less	Two hundred forty-two dollars and three cents	242 U3
T. NO. 3. RANGES 14 AND 15, W. E. L. S., part of, being a tract of land lying in the northeast part of the west part of said town- ship, in common and undivided, bounded and described as fol- lows: On the north by the south line of township 4, R. 14, W. E. L. S.; on the east, south and west by land said to be owned by F. H. and M. S. Appleton. Said tract is reputed to be owned by John Ross, et als, and contains one thousand eight hundred fifty-six acres, more or less	Twenty-seven dollars and eighty-four cents	27 84
T. NO: 3. RANGES 14 AND 15. W. E. L. S., part of, being a tract of land lying in the southeast part of the west part of said town- ship, in common and undivided, bounded and described as fol- lows: On the north by the Public Lot; on the east by the west line of the east part of said township; on the south and west by land said to be owned by F. H. and M. S. Appleton. Said tract is reputed to be owned by John Ross, et als, and contains two thousand seven hundred twenty-five acres, more or less	Forty dollars and eighty-eight cents	40 88

- T. NO. 3, RANGES 14 AND 15, W. E. L. S., part of, being a tract of land lying in the northwest part of the west part of said township, in common and undivided, bounded and described as follows: On the north, east and south by land said to be owned by F. H. and M. S. Appleton; on the west by the east line of township known as Schoomook. Said tract is reputed to be owned by John Ross, et als, and contains one thousand three hundred ninety-two acres, more or less______
- T. NO. 3, RANGES 14 AND 15, W. E. L. S., part of, being the entire west part of the township, in common and undivided, with the exception of three tracts described as follows: A tract lying in the northeast part of the said west part and containing 1.854 acres; a tract lying in the southeast part of said west part and containing 2.725 acres; and a tract lying in the northwest part of said township, with the exceptions noted, is reputed to be owned by John Ross, et als, and contains, exclusive of Public Lot, seventeen thousand two hundred sixteen acres. more or less...
- Y. NO. 4. R. 14. W. E. L. S., part of, being the southeast quarter of said township. in common and undivided, according to a survey and plan of said township made and returned to the Land Office of the State of Maine by Zebulon Bradley, et al. in 1833. Said southeast quarter is reputed to be owned by John Cassidy, et als, and contains, exclusive of Public Lot, six thousand two hundred fourteen acres, more or less_______

Twenty dollars and eighty-eight cents	20 88	
Two hundred fifty-eight dollars and twenty-four cents	258 24	
Eighty-three dollars and eighty-nine cents	83 89	
Two hundred fifty-one dollars and sixty-six cents	251 66	

Townships.	Tax.	
T. NO. 5, R. 14, W. E. L. S., in common and undivided, according to a survey and plan of said township made by Josiah Spauld- ing, et als, in 1845. Said township is reputed to be owned by P. A. Strickland and contains, exclusive of Public Lot, twenty- one thousand seven hundred seventy-three acres, more or less	Two hundred ninety-three dollars and ninety-four cents	293 94
T. NO. 6. R. 14, W. E. L. S., part of, being the north half of said township, in common and undivided, according to a survey and plan of said township made and returned to the Land Office of the State of Maine by R. B. Tarbox, et als, in 1849. Said north half is reputed to be owned by John Cassidy, and contains, exclusive of Public Lot, eleven thousand three hundred eighty- nine acres, more or less	One hundred forty-five dollars and twenty-one cents	145 21
T. NO. 6, R. 14, W. E. L. S., part of, being the south half of said township, in common and undivided, according to a survey and plan of said township made and returned to the Land Office of the State of Maine by R. B. Tarbox, et als, in 1849. Said south half is reputed to be owned by Chas. P. Stetson, et als, and con- tains, exclusive of Public Lot, eleven thousand three hundred eighty-nine acres, more or less	One hundred forty-five dollars and twenty-one cents	145 2 1
T. NO. 7, R. 14, W. E. L. S., part of, being the west half and the northeast quarter of said township, in common and undivided, according to a survey and plan of said township made and returned to the Land Office of the State of Maine by William P. Parrott, in 1841. Said three-quarters is reputed to be owned by D. Pingree, et als, and contains, exclusive of Public Lot, seventeen thousand nine hundred eighty-four acres, more or less	Two hundred forty-two dollars and seventy-eight cents	242 78

- T. NO. 7, R. 14, W. E. L. S., part of, being the southeast quarter of said township, in common and undivided, according to a survey and plan of said township made and returned to the Land Office of the State of Maine by William P. Parrott, in 1841. Said quarter is reputed to be owned by D. Pingree, et als, and contains, exclusive of Public Lot, five thousand nine hundred ninety-five acres, more or less.
- T. NO. S. R. 14. W. E. L. S., in common and undivided, according to a survey and plan of said township made and returned to the Land Office of the State of Maine by William P. Parrott, in 1841. Said township is reputed to be owned by D. Pingree, et als, and contains, exclusive of Public Lot, twenty-two thousand eight hundred twenty acres, more or less......
- T. NO. 9, R. 14, W. E. L. S., in common and undivided, according to a survey and plan of said township made and returned to the Land Office of the State of Maine by Isaac S. Small, et als, in 1848. Said township is reputed to be owned by the Bradley Land Co., et als, and contains, exclusive of Public Lot, twentytwo thousand five hundred fifty-eight acres, more or less......
- T. NO. 10, R. 14, W. E. L. S., in common and undivided, according to a survey and plan of said township made and returned to the Land Office of the State of Maine by Isaac S. Small, et als, in 1348. Said township is reputed to be owned by the estate of George and heirs of I. Stetson, et als, and contains, exclusive of Public Lot, twenty-three thousand one hundred twenty-three acres, more or less______
- SUGAR ISLAND, situated in Moosehead Lake, according to a survey and plan of said island made and returned to the Land Office of the State of Maine by Joseph Norris, in 1827. Said island contains five thousand four hundred thirty-two acres, more or less ------
- DEER ISLAND, situated in Moosehead Lake. according to a survey and plan of said island made and returned to the Land Office of the State of Maine by Joseph Norris, in 1827. Said island contains two thousand two hundred forty-two acres, more or less
- Seventy-six dollars and forty-four cents_____ 76 44 Two hundred seventy-three dollars and eighty-four cents 273 84 Two hundred seventy dollars and seventy cents_____ 270 70 Two hundred forty-two dollars and seventy-nine cents ... 242 79 One hundred ninety-five dollars and fifty-five cents..... 195 55 Eighty dollars and seventy-one cents 80 71
- STATE TAX.

Townships.	Tax.	
UDDLESEX CANAL, so called, being one of the two townships of land conveyed by deed of the Land Agent of the Common- wealth of Massachusetts to the proprietors of the Middlesex Canal and lying east of Moosehead Lake, according to the sur- vey and plan of said township made by Andrew Strong and Eben Greenleaf, in September, 1816, said deed being recorded in the Land Office of the State of Maine, volume 5, page 99. Said township is reputed to be owned by the estate of George and heirs of I. Stetson, and contains, exclusive of Public Lot, twenty-two thousand eighty acres, more or less	Three hundred sixty-four dollars and thirty-two cents	364 3 3
AY'S ACADEMY, so called, part of, being the tract of land con- veyed by the deed of the Land Agent of the Commonwealth of Massachusetts to Day's Academy, December 14, 1316, and re- corded in the Land Office of the State of Maine, volume 4, page 139, excepting a lot of 50 acres near the south line of said town- ship said to be owned by the Hajoalmean Club; also a lot of 89 acres situated on Moosehead Lake in the northwest part of said township; also a lot of land of 380 acres situated on Kineo Bay and Moosehead Lake in the western part of said township, said to be owned by the Kineo Co. Said tract, with the excep- tions noted, is reputed to be owned by the Hollingsworth & Whitney Co., and contains, exclusive of Public Lot, fourteen thousand seven hundred fifty-two acres, more or less	Three hundred nine dollars and seventy-nine cents	309 79
$\Lambda \Sigma^{2S}$ ACADEMY, so called, part of, being a lot in the south part of said township, bounded and described as follows: On the north and east by land of the Hollingsworth & Whitney Co.; on the south by the south line of said Day's Academy Grant; on the west by land of Hollingsworth & Whitney Co. Said lot is reputed to be owned by the Hajoalmean Club and contains fifty acres, more or less	One dollar and five cents	1 05
AX'S ACADEMY, so called, part of, being a lot in the northwest part of said township, on the shore of Moosehead Lake. Said lot is reputed to be owned by Frank Smith and Levi Folsom and contains eighty-nine acres, more or less	One dollar and eighty-seven cents	1 87

·

.

- DAY'S ACADEMY, so called, part of, being a lot in the west part of said township on the shore of Moosehead Lake, bounded and described as follows: Beginning on the east shore of Kineo Bay: thence north 44 degrees east 385 rods; thence north 46 degrees west 201 rods to the shore of Moosehead Lake; thence south along said shore of Moosehead Lake to the point of beginning, according to a survey and plan of said lot made by William F. Oakes, in 1393. Said described lot is reputed to be owned by the Kineo Co., and contains 380 acres, more or less.-
- T. NO. 5, R. 15, W. E. L. S., part of, being the south half and the northeast quarter of said township, in common and undivided, according to a survey and plan of said township made and returned to the Land Office of the State of Maine by Zebulon Bradley, in 1843. Said south half and northeast quarter is reputed to be owned by the Harriet S. Griswold estate, et als, and contains, exclusive of Public Lot, sixteen thousand three hundred eighty-nine acres, more or less______
- T. NO. 5, R. 15, W. E. L. S., part of, being the northwest quarter of said township, in common and undivided, according to a survey and plan of said township made and returned to the Land Office of the State of Maine by Zebulon Bradley, in 1843. Said northwest quarter is reputed to be owned by D. Pingree, et als, and contains, exclusive of Public Lot, five thousand four hundred sixty-three acres, more or less......

3-	
Seven dollars and ninety-eight cents	7 95
Two hundred seventy-six dollars and twenty-eight cents	276 28
One hundred seventy-two dollars and nine cents	172 09
Fifty-seven dollars and thirty-six cents	57 36
Two hundred eighty-eight dollars and four cents	255 04

PISCATAQUIS COUNTY WILD LANDS-Concluded.

Townships.	Tax.	
T. NO. 7, R. 15, W. E. L. S., part of, being the east part of said township, in common and undivided, according to a survey and plan of said township made and returned to the Land Office of the State of Maine by William Dwelley, Jr., in 1851. Said east part is reputed to be owned by James H. Smith, et als, and contains, exclusive of Public Lot, eleven thousand seven hundred eighty-eight acres, more or less	One hundred fifty-nine dollars and fourteen cents	159 14
T. NO. 7, R. 15, W. E. L. S., part of, being the west part of said township, in common and undivided, according to a survey and plan of said township made and returned to the Land Office of the State of Maine by William Dwelley, Jr., in 1851. Said west part is reputed to be owned by the estate of George and heirs of I. Stetson, et als, and contains, exclusive of Public Lot, eleven thousand three hundred sixty-eight acres, more or less	One hundred thirty-six dollars and forty-two cents	136 42
I. NO. 8, R. 15, W. E. L. S., in common and undivided, according to a survey and plan of said township made and returned to the Land Office of the State of Maine by William P. Parrott, in 1851. Said township is reputed to be owned by the estate of George and heirs of I. Stetson, et als, and contains, exclusive of Public Lot, twenty-two thousand seven hundred twenty-two acres, more or less	Two hundred fifty-five dollars and sixty-two cents	2 55 62
T. NO. 9, R. 15, W. E. L. S., in common and undivided, according to a survey and plan of said township made and returned to the Land Office of the State of Maine by Isaac S. Small, et al, in 1848. Said township is reputed to be owned by the estate of George and heirs of I. Stetson, et als, and contains, exclusive of Public Lot, twenty-two thousand nlne hundred fifty acres, more or less	Two hundred fifty-eight dollars and eighteen cents	258 18

.

T. NO. 10, R. 15, W. E. L. S., in common and undivided, according to a survey and plan of said township made and returned to the Land Office of the State of Maine by Isaac S. Small, in 1848. Said township is reputed to be owned by D. Pingree, et als, and contains, exclusive of Public Lot, twenty-two thousand two hundred ninety acres, more or less	Two hundred thirty-four dollars and four cents	234 04
MOOSE ISLAND, situated in Moosehead Lake, according to a sur- vey and plan of said island made and returned to the Land Office of the State of Maine by Joseph Norris, in 1827. Said island contains three hundred acres, more or less	Nine dollars	9 00
KINEO, so called, being the peninsula extending into Moosehead Lake from the east side of said lake and lying immediately westerly and contiguous to Day's Academy Grant, according to a survey and plan of said Kineo made and returned to the Land Office of the State of Maine by Joseph Norris, in 1827. Said Kineo contains one thousand one hundred fifty acres, more or less	Four hundred fifty dollars	450 00
FARM ISLAND, situated in Moosehead Lake, according to a sur- vey and plan of said island made and returned to the Land Office of the State of Maine by Joseph Norris, in 1827. Said island contains five hundred acres, more or less	Fifteen dlolars	15 00
KINGSBURY PLANTATION, (formerly township No. 3, R. 2, B. K. P., E. K. R.), containing twenty-four thousand acres, more or less	Two hundred eighty-eight dollars	285 00
_ Total	Twenty-five thousand nine hundred sixty dollars and ninety cents	\$25,960 90

•2

\$5 76 15 84

6 48

8 25

6 00

6 75

4 50

6 00

12 00

10 50

9 75

9 00

6 48

 $5\ 10$

S 64

9 36

9.06

9 75

10 50

10 50

PISCATAQUIS COUNTY PUBLIC LANDS.

Tax.

Five dollars and seventy-six cents_____

Fifteen dollars and eighty-four cents_____

Six dollars and forty-eight cents______

Six dollars

Six dollars and seventy-five cents_____

Four dollars and fifty cents-----

Six dollars

Twelve dollars _____

Ten dollars and fifty cents_____

Nine dollars and seventy-five cents------

Nine dollars

Six dollars and forty-eight cents_____

Five dollars and ten cents_____

Eight dollars and sixty-four cents_____

Nine dollars and thirty-six cents_____

Nine dollars and thirty-six cents_____

Nine dollars and seventy-five cents

Ten dollars and fifty cents_____

Ten dollars and fifty cents_____

No. 3, R. 5, B. P. E. K. R.
No. 2, R. 6, B. P. E. K. R.
No. 1, R. 9, W. E. L. S
No. 2, R. 9, W. E. L. S
No. 3, R. 9, W. E. L. S
No. 4, R. 9, W. E. L. S
No. 5, R. 9, W. E. L. S
No. 6, R. 9, W. E. L. S
No. 7, R. 9, W. E. L. S.
No. 8, R. 9, W. E. L. S
No. 9, R. 9, W. E. L. S
No. 10, R. 9, W. E. L. S.
A, R. 10, W. E. L. S
B. R. 10, W. E. L. S
No. 1, R. 10, W. E. L. S.
No. 2, R. 10, W. E. L. S.
No. 3, R. 10, W. E. L. S.
No. 4. R. 10, W. E. L. S.
No. 5, R. 10, W. E. L. S.
No. 6, R. 10, W. E. L. S.

Townships.

No. 7, R. 10, W. E. L. S.	Six dollars and seventy-five cents
No. S, R. 10, W. E. L. S	Ten dollars and fifty cents
No. 9, R. 10, W. E. L. S	Nine dollars
No. 10, R. 10, W. E. L. S	Ten dollars and fifty cents
A, R. 11, W. E. L. S	Ten dollars and fifty cents
B, R. 11, W. E. L. S	Thirteen dollars and fifty cents
No. 1, R. 11, W. E. L. S.	Nine dollars and seventy-five cents
No. 2, R. 11, W. E. L. S	Twelve dollars and ninety-six cents
No. 3, R. 11, W. E. L. S	Nine dollars and seventy-five cents
No. 4, R. 11, W. E. L. S	Twelve dollars
No. 5, R. 11, W. E. L. S	Twelve dollars
No. 6, R. 11, W. E. L. S	Ten dollars and fifty cents
No. 7, R. 11, W. E. L. S	Ten dollars and fifty cents
No. S, R. 11, W. E. L. S	Ten dollars and fifty cents
No. 9, R. 11, W. E. L. S	Ten dollars and fifty cents
No. 10, R. 11, W. E. L. S	Nine dollars
A, R. 12, W. E. L. S	Eleven dollars and fifty-two cents
No. 1, R. 12, W. E. L. S	Ten dollars and eight cents
No. 2, R. 12, W. E. L. S	Eleven dollars and fifty-two cents
No. 3, R. 12, W. E. L. S	Eight dollars and sixty-four cents
No. 4, R. 12, W. E. L. S	Eleven dollars and twenty-five cents
No. 5, R. 12, W. E. L. S	Twelve dollars
No. 6. R. 12, W. E. L. S	Ten dollars and fifty cents

.

STATE TAX.

6 75

10 50

9 00

10 50

10 50

13 50

9 75

12 96

9 75

12 00

 $12 \ 00$

10 50

10 50

10 50

10 50

9 00

11 52

10 08

11 52

8 64

11 25

12 00

10 50

Townships. Tax. No. 7, R. 12, W. E. L. S. 10 50 Ten dollars and fifty cents_____ No. 8, R. 12, W. E. L. S. Sixteen dollars and fifty cents_____ 16 50 No. 9. R. 12. W. E. L. S. Nine dollars 9 00 No. 10, R. 12, W. E. L. S______ Nine dollars 9 00 A, R. 13, W. E. L. S. Eighteen dollars 18 00 A 2, R. 13 and 14, W. E. L. S. Eight dollars and seventy-five cents-----8 75 Thirteen dollars and fifty cents_____ No. 1, R. 13, W. E. L. S______ 13 50 Twelve dollars No. 2, R. 13, W. E. L. S. 12 00 No. 3. R. 13. W. E. L. S. Eleven dollars and twenty-five cents..... 11 25 No. 4, R. 13, W. E. L. S. Twelve dollars 12 00 No. 5, R. 13, W. E. L. S_____ Ten dollars and fifty cents 10 50 No. 6, R. 13, W. E. L. S. Twelve dollars 12 00 No. 7, R. 13, W. E. L. S_____ Eleven dollars and twenty-five cents 11 25 No. 8, R. 13, W. E. L. S. Eleven dollars and twenty-five cents..... 11 25No. 9, R. 13, W. E. L. S. Ten dollars and fifty cents_____ 10 50 No. 10, R. 13, W. E. L. S. Nine dollars 9 00 A, R. 14, W. E. L. S. Twenty-two dollars and fifty cents_____ 22 58 No. 1, R. 14, W. E. L. S_____ Ten dollars and eighty cents_____ 10 80 Middlesex Canal, W. E. L. S. Fourteen dollars and forty cents..... 14 40 No. 3, R. 14 and 15, W. E. L. S., east half Ten dollars and thirty-one cents..... 10 31

PISCATAQUIS COUNTY PUBLIC LANDS-Continued

	1	
No. 3, R. 14 and 15, W. E. L. S., west half	Twelve dollars and ninety-six cents	12 96
No. 4, R. 14, W. E. L. S	Twelve dollars	12 00
No. 5, R. 14, W. E. L. S	Twelve dollars	12 00
No. 6, R. 14, W. E. L. S	Twelve dollars	12 00
No. 7, R. 14, W. E. L. S	Twelve dollars	12 00
No. 8, R. 14, W. E. L. S	Ten dollars and fifty cents	10 50
No. 9, R. 14, W. E. L. S	Ten dollars and fifty cents	10 50
No. 10, R. 14, W. E. L. S	Nine dollars	9 00
X, R. 14, W. E. L. S	Three dollars and thirty-eight cents	3 38
Day's Academy, R. 15, W. E. L. S	Nine dollars and thirty-six cents	936
No. 4, R. 15, W. E. L. S	Twelve dollars	12 00
No. 5, R. 15, W. E. L. S	Nine dollars	9 00
No. 6, R. 15, W. E. L. S	Eleven dollars and twenty-five cents	11 25
No. 7, R. 15, W. E. L. S	Ten dollars and fifty cents	10 50
No. 8, R. 15, W. E. L. S	. Nine dollars and seventy-five cents	9 7 5
No. 9, R. 15, W. E. L. S	Nine dollars and seventy-five cents	975
Vo. 10, R. 15, W. E. L. S	Nine dollars	9 00
Io. 4, R. 9, N. W. P	Eleven dollars and seventy-six cents	11 76
10. 5, R. 9, N. W. P	Seven dollars and sixty-eight cents	7 68
Vo. 6, R. 9, N. W. P	Eleven dollars and fifty-two cents	11 53

STATE TAX.

PISCATAQUIS COUNTY PUBLIC LANDS-Concluded.

.

.

Townships.	Tax.	
No. 7, R. 9, N. W. P	Twelve dollars	12 00
No. 7. R. 10, Bowdoin College East, N. W. P	Eleven dollars and fifty-two cents	11 53
No. S. R. 10, Bowdoin College West, N. W. P	Twelve dollars and ninety-six cents	12 96
Total	Eight hundred ninety-nine dollars and sixty-four cents	\$899 64

Towns. Tax. 6 Arrowsic ------One hundred ninety-four dollars and sixty-three cents \$194 63 Bath Twenty-two thousand fifty-one dollars and three cents ... 22.051 03 Bowdoin _____ Nine hundred twenty-two dollars and thirteen cents-----922 13 Bowdoinham One thousand six hundred forty-eight dollars and two 1,648 03 cents _____ Eight hundred one dollars and fifty-eight cents_____ 801 58 Georgetown Perkins One hundred twenty-four dollars and forty-eight cents 124 48 Phippsburg One thousand two hundred sixty dollars and eighty-three cents 1.260 83 Richmond Two thousand nine hundred ninety-five dollars and eighty-one cents Three thousand six hundred one dollars and thirty cents 2,995 81 Topsham _____ 3,601 30 Four hundred ninety-one dollars and fifty-nine cents..... West Bath 491 59 One thousand twenty-eight dollars and thirty cents_____ Woolwich 1.028 30 Thirty-five thousand one hundred nineteen dollars and \$35,119 70 seventy cents Total

SAGADAHOC COUNTY.

1026 Снар. 445

SOMERSET COUNTY.

Towns.	Tax.	
Anson	Two thousand two hundred forty-three dollars and sixty-	\$2,243 67
Athens	seven cents	927 40
Bingham	Eight hundred fifty-nine dollars and ninety-eight cents	859 98
Cambridge	Three hundred eighty-six dollars and ninety-two cents	386 92
Canaan	Nine hundred four dollars and sixty-five cents	9 04 65
Concord	Two hundred forty-seven dollar and seventy-one cents	247 71
Cornville	Nine hundred sixty dollars and ninety-nine cents	9 60-99
Detroit	Four hundred seventy-two dollars and sixty-five cents	472 65 -
Embden	Seven hundred ninety-seven dollars and eighty-five cents	797 85
Fallfield	Four thousand nine hundred ninety dollars and two	4,990 02
Harmony	cents Six hundred ninety-nine dollars and ninety-six cents	4,990 02 699 96
Hartland	One thousand four hundred forty-six dollars and seven-	1.446 76
Madison	ty-six cents Five thousand four hundred ninety-five dollars and	1,440 70 5,495 1 8
Mercer	eighteen cents Five hundred nine dollars and seventy-six cents	5,495 18 509 76
Moscow	Three hundred eighty-one dollars and seventy-seven cents	381 77
New Portland	Eight hundred seventeen dollars and fifty-six cents	817 56
Norridgewock	One thousand seven hundred fifty-six dollars and nine- teen cents	1,756 19

Palmyra	One thousand forty-one dollars and ninety-five cents	1,041 95
Pittsfield	Four thousand five hundred forty-nine dollars and fifty-	4,549 56
Ripley	six cents Four hundred twenty-nine dollars and sixty-two cents	4,549 56
St. Albans	One thousand two hundred twenty-two dollars and	1 202 00
Skowhegan	eighty cents Eleven thousand one hundred ninety-eight dollars and	1,222 80
Smithfield	thirty-three cents Four hundred sixty dollars and eighty-two cents	11,198 33 460 82
Solon	One thousand one hundred forty-five dollars and seventy-	
Starks	eight cents Seven hundred two dollars and three cents	$1,145 78 \\ 702 03$
Brighton Pl.	Two hundred fifteen dollars and eighty-one cents	215 81
Carratunk Pl.	Two hundred ninety-two dollars and sixty-eight cents	292 68
Total	Forty-five thousand one hundred fifty-eight dollars and forty cents	\$45,158 40

N

SOMERSET COUNTY WILD LANDS.

Townships.	Tax.	
LEXINGTON PLANTATION, (formerly T. No. 2, R. 1, B. K. P., W. K. R.), containing twenty-two thousand forty acres, more or less	Two hundred forty-seven dollars and ninety-five cents	\$247 95
PLEASANT RIDGE PLANTATION, (formerly T. No. 1, R. 2, B. K. P., W. K. R.), containing thirteen thousand four hundred thirty-six acres, more or less	One hundred eighty-one dollars and forty cents	181 40
HIGHLAND PLANTATION, (formerly T. No. 2, R. 2, B. K. P., W. K. R.), containing twenty-two thousand forty acres, more or less	Two hundred fourteen dollars and ninety cents	214 90
CARRYING PLACE PLANTATION, (formerly T. No. 1, R. 3, B. K. P., W. K. R.), containing eight thousand eight hundred eighty-three acres. more or less	One hundred six dollars and fifty-seven cents	106 57
P. NO. 2, R. 3, B. K. P., W. K. R., (Carrying Place Town), part of, being sections 1, 2, 3, 4, 6, 7, 8, 9, 10 and 15, according to a survey and plan of said township made by A. D. Murray, in 1880. Said sections are reputed to be owned by Boston, Lanigan & Haines and contain six thousand four hundred acres, more or less	Sixty-seven dollars and twenty-one cents	67 21
F. NO. 2, R. 3, B. K. P., W. K. R., (Carrying Place Town), part of, being sections 11, 12, 13, 14, 16, 17, 19, 21, and sections 3 and 4, Range 5, according to a survey and plan of said township made by A. D. Murray, in 1880. Said sections are reputed to be owned by the Berlin Mills Co., and contain six thousand four hundred acres, more or less.	Ninety-six dollars	96 00
INO. 2, R. 3, B. K. P., W. K. R., (Carrying Place Town), part of, being sections 5, 20 and 22, and sections 1, 2, 5 and 6, Kange 5, in said township, according to a survey and plan of said town- ship made by A. D. Murray, in 1880. Said sections are reputed to be owned by Viles & Goodwin, et al, in common and un- divided, and contain four thousand two hundred seventy-two acres, more or less	Forty-four dollars and eighty-six cents	96 00 44 86

STATE TAX.

. NO. 2, R. 3, B. K. P., W. K. R., (Carrying Place Town), part of,		
being section 18 in said township, according to a survey and plan of said township made by A. D. Murray, in 1880. Said section is reputed to be owned by G. B. Fairgrieve and con- tains six hundred forty acres, more or less	Six dollars and seventy-two cents	6 72
. NO. 2, R. 3, B. K. P., W. K. R., (Carrying Place Town), part of, being lots 23 and 24, in said township, according to a survey and plan of said township made by A. D. Murray, in 1880. Said lots are reputed to be owned by Boston, Lanigan & Haines and contain seven hundred sixty-eight acres, more or less	Eight dollars and seven cents	8 07
NO. 2, R. 3, B. K. P., W. K. R., (Carrying Place Town), part of, being a tract of land in the southeast corner of said township, bounded and described as follows: On the north by lots 23 and 24; on the east by the east line of said township; on the south by the south line of said township; on the west by the stream that is the outlet of Middle Carry pond, according to a survey and plan of said township made by A. D. Murray, in 1880.		
Said iract is reputed to be owned by the heirs of Oliver Moul- ton and contains four hundred acres, more or less	Four dollars and twenty cents	4 20
pond; on the south by the south line of said township; on the west by section 21. Said tract is reputed to be owned by Bartlett & Plummer and contains nine hundred forty-two acres, more or less	Nine dollars and ninety cents	9 90
NO. 2, R. 3, B. K. P., W. K. R., (Carrying Place Town), part of, being the mile and a half strip, so called, in the west part of said township, bounded and described as follows: On the north by the Public Lot; on the east by the west lines of sections 2, 3, 4, 5 and 6, range 5; on the south by the north line of T. No. 2, R. 2, B. K. P., W. K. R.; on the west by the east line of T. No. 3, R. 3, B. K. P., W. K. R., according to a survey and plan of said township made by A. D. Murray, in 1880. Said described land is reputed to be owned by the Franklin & Somerset Land & Lumber Co., and contains five thonsand six-		
teen acres, more or less	Fifty-two dollars and sixty-seven cents	52 61

٠

STATE TAX.

1030 Снар. 445

STATE TAX.

SOMERSET COUNTY WILD LANDS-Continued.

Townships.	Tax.	
DEAD RIVER PLANTATION, (formerly T. No. 3, R. 3, B. K. P., W. K. R.), containing twenty-two thousand forty acres, more or less	Two hundred forty-seven dollars and ninety-five cents	247 95
31GELOW PLANTATION, (formerly T. No. 4, R. 3, B. K. P., W. K. R., north part), containing eleven thousand one hundred forty-four acres, more or less	Two hundred seventeen dollars and thirty-one cents	217 31
C. NO. 1, R. 4, B. K. P., W. K. R., (Bowtown), in common and undivided, according to a survey and plan of said township made and returned to the Land Office of the State of Maine by Harris Garcelon, et als, in 1849. Said township is reputed to be owned by J. Gruy & Sons, et al, and contains, exclusive of Public Lot, seventeen thousand twenty acres, more or less	Two hundred fifty-five dollars and thirty cents	255 30
. NO. 2, R. 4, B. K. P., W. K. R., (Pierce Ponds), part of, being the east half of said township, according to a survey and plan of said township made by Lewis Oakes, in 1901. Said east half is reputed to be owned by the Great Northern Paper Co., and contains, exclusive of Public Lot, twelve thousand two hun- dred fifty-eight acres, more or less	One hundred ten dollars and thirty-two cents	110 32
2. NO. 2, R. 4, B. K. P., W. K. R., (Pierce Ponds), part of, being the southwest part of said township, in common and undivided, according to a survey and plan of said township made and returned to the Land Office of the State of Maine by Harris Garcelon, et als, in 1849. Said southwest part, known as the Black Brook Tract, is reputed to be owned by the Franklin & Somerset Land & Lumber Co., et al, and contains five thou- sand seven hundred sixty acres, more or less.	Eighty-six dollars and forty cents	S6 4 0

T. NO. 2, R. 4, B. K. P., W. K. R., (Pierce Ponds), part of, being the northwest part of said township, according to a sur- vey and plan of said township made and returned to the Land Office of the State of Maine by Harris Garcelon, et als, in 1849. Said northwest part, known as the Basin Tract, is reputed to be owned by the Franklin & Somerset Land & Lumber Co., and contains, exclusive of Public Lot, six thousand four hun- dred ninety-seven acres, more or less	Seventy-three dollars and nine cents	73 09
T. NO. 3, R. 4, B. K. P., W. K. R., part of, being the north part of said township, in common and undivided, according to a sur- vey and plan of said township made and returned to the Land Office of the State of Maine by John Pierce, et als, in 1847. Said north part is reputed to be owned by E. P. Page, et als, and contains, exclusive of Public Lot, eleven thousand six kun- dred sixty acres, more or less	One hundred forty-eight dollars and sixty-seven cents	148 67
T. NO. 3, R. 4, B. K. P., W. K. R., part of, being the south part of said township, with the exception of a section of one square mile in the southwest corner of said township, according to a survey and plan of said township made and returned to the Land Office of the State of Maine by John Pierce, et als, in 1847. Said south part, with the exception noted, and with the exception of the Public Lot, is reputed to be owned by the Franklin & Somerset Land & Lumber Co., and contains, exclu- sive of Public Lot, eleven thousand seven hundred forty acres, more or less	One hundred fourteen dollars and forty-six cents	114 46
T. NO. 3. R. 4, B. K. P., W. K. R., part of, being a section of one square mile in the southwest corner of said township, in com- mon and undivided, according to a survey and plan of said township made and returned to the Land Office of the State of Maine by John Pierce, et als, in 1347. Said section is reputed to be owned by E. P. Viles, et als, and contains six hundred forty acres, more or less	Six dollars and twenty-four cents	6 24
FLAGSTAFF PLANTATION, (formerly township No. 4, R. 4, B. K. P., W. K. R.), containing twenty thousand acres, more or less	Two hundred fifty-five dollars ຢີພາ ຮ	255 00

•

STATE TAX.

SOMERSET COUNTY WILD LANDS-Continued.

	Tax.	Townships.
	Two hundred ninety-two dollars and one cent	vEST FORKS PLANTATION, (formerly T. No. 1, R. 5, B. K. P., W. K. R.), containing twenty-nine thousand nine hundred fifty acres, more or less
48.06	Forty-eight dollars and six cents	NO. 2, R. 5, B. K. P., W. K. R., (Lower Enchanted Tract), part of, being the east two-thirds part of the east half of said town- ship. Said part of said tract is reputed to be owned by the estate of William B. Snow and contains seven thousand one hundred twenty acres, more or less
	Two hundred thirteen dollars and sixty cents	C. NO. 2, R. 5, B. K. P., W. K. R., part of, being the west half of said township, known as the Stony Brook Tract; also the west one-third part of the east half of said township. Said parts of said township are reputed to be owned by the J. Manchester Haynes estate and contain, exclusive of Public Lot, fourteen thousand two hundred forty acres, more or less
		F. NO. 3, R. 5, B. K. P., W. K. R., part of, being that part of said township that lies east of Big Spencer pond, Little Spencer stream, and easterly and northerly of Big Spencer stream and Dead river, and known as the 8,000-acre tract, according to a survey and plan of said township made and returned to the Land Office of the State of Maine by S. F. Webster, et als, in 1850. Said tract is reputed to be owned by the J. Manchester Haynes estate and contains eight thousand thirty acres, more
66 2	Sixty-six dollars and twenty-five cents	or less

- T. NO. 3, R. 5, B. K. P., W. K. R., part of, being lots 4, 8, 9, 13, 14, 16, 17, 18, 19, 21, 22, 23, 24, 26, 27, 28, 29, 31, 32, 33, 34, 36, 37, 38 and 41; also all the land lying between the east line of lots 37 and 38 and Little Spencer stream; also the south half of lots 5, 10, 15 and 20, situated in that part of said township known as the l'ratt Tract, according to a survey and plan of said Pratt Tract made by J. R. Viles, et als, Commissioners appointed by the Supreme Judicial Court for Somerset County, in 1897. Said lots are reputed to be owned by the Coburn heirs and contain eight thousand four hundred sixty acres, more or less.
- T. NO. 3. R. 5. B. K. P., W. K. R., part of, being lots 25 and 30, situated in that part of said township known as the Pratt Tract, according to a survey and plan of said Pratt Tract made by J. R. Viles, et als, Commissioners appointed by the Supreme Judicial Court for Somerset County, in 1897. Said lots are reputed to be owned by Hammond V. Hayes and contain six hundred seventeen acres, more or less.
- T. NO. 3, R. 5, B. K. P., W. K. R., part of, being that part of said township lying south of Big Spencer stream and known as the Pray Tract, in common and undivided, according to a survey and plan of said township made and returned to the Land Office of the State of Maine by S. F. Webster, et als, in 1850. Said Pray Tract is reputed to be owned by Lawrence Brothers, et als, and contains, exclusive of Public Lot, three thousand six hundred forty acres, more or less.

Forty-three dollars and ninety-four cents	43 94
Two hundred fifty-three dollars and eighty cents	253 80
Eighteen dollars and fifty-one cents	18 51
Fifty-four dollars and sixty cents	54 60

STATE TAX.

1034 Снар. 445

SOMERSET COUNTY WILD LANDS-Continued.

Townships.	. Tax.	-
T. NO. 4, R. 5, B. K. P., W. K. R., part of, (King & Bartlett), being a tract of land in the northeast part of said township, bounded and described as follows: Beginning at the northeast corner of said township, thence south along the east line of said township to the north line of the Public Lot in the north part of said township; thence west along the north line of said l'ublic Lot 320 rods, more or less, to the west line of the Pub- lic Lot; thence south along said west line 160 rods, more or less, to the southwest corner of said Fublic Lot; thence west 140 rods, more or less, to the west line of land said to be owned by Boston, Lanigan & Haines; thence south along said west line to Big Spencer stream; thence northerly along Big Spencer stream to the south line of T. No. 5, R. 6, B. K. P., W. K. R.; thence east along said south line to the point of beginning. Said described land is reputed to be owned by the Coburn heirs and contains four thousand five hundred sixty-eight acres, more or less.	Forty-seven dollars and ninety-nine cents	47 90
T. NO. 4, R. 5, B. K. P., W. K. R., part of, being a tract of land in the east part of said township, bounded and described as follows: Beginning on the east line of said township at the southeast corner of the Public Lot; thence west along the south line of the Public Lot 320 rods; thence in the same direction 140 rods to the east line of land said to be owned by the Coburn heirs; thence south along said east line to Big Spencer stream; thence southeasterly along said Big Spencer stream to the cast line of said township; thence north along the east line of said township 43 rods, more or less, to the south line of land said to be owned by the Coburn heirs; thence westerly along said south line 320 rods, to the west line of raid Coburn land; thence north along said township; thence northerly along said east line 30 rods, more or less, to the point begun at. Said described land is reputed to be owned by Boston, Lanigan & Haines, in common and undivided, and contains one thousand one hundred	Twelve dollars and twenty-eight cents	12 25

STATE TAX.

- T. NO. 4, R. 5, B. K. P., W. K. R., part of, being a tract of land in the east part of said township, bounded and described as follows: Beginning on the east line of said township 30 rods, more or less, south of the southeast corner of the Fublic Lot that lies in the north part of said township; thence west 320 rods; thence south 340 rods; thence east 320 rods, to the east line of said township; thence north along said east line to the point begun at. Said described tract is reputed to be owned by the Coburn heirs and contains six hundred eighty-eight acres, more or less incommendation.
- T. NO. 4, R. 5, B. K. P., W. K. R., part of, (Number 10), being a tract of land in the southeast part of said township, bounded and described as follows: Beginning on the east line of said township at the northeast corner of the Public Lot that lies in the southeast corner of said township; thence west along the north line of said Public Lot 160 rods; thence south along the west line of said Public Lot 320 rods to the south line of said function of the Big Spencer stream; thence south along said township; thence south along the morth along said center line to the Big Spencer stream; thence south east of township; thence south along the east line of said township; thence south along the east line of said township; thence south along the east line of said township to the point begun at. Said described tract is reputed to be owned by the Coburn heirs, et als, in common and undivided, and contains four thousand five hundred fifty-two acres.
- T. NO. 4, R. 5, B. K. P., W. K. R., part of, being the west part of said township, in common and undivided, bounded and described as follows: On the east by Big Spencer stream and the center line of said township; on the south by the north line of township No. 4, R. 4, B. K. P., W. K. R.; on the west by the east line of townships No. 1, R. 5, W. B. K. P., and T. 1, R. 6, W. B. K. P.; on the north by the south line of township No. 5, R. 6, B. K. P., W. K. R. Said west part is reputed to be owned by Forrest Goodwin, et als, and contains, exclusive of Public Lot, twelve thousand five hundred ten acres, more or less

 Seven dollars and twenty-two cents______
 7 22

 Forty-seven dollars and seventy-eight cents______
 47 75

 Seventy-five dollars and six cents______
 75 06

STATE TAX.

SOMERSET COUNTY WILD LANDS-Continued.

ø

Townships.	Tax.	
C. NO. 1, R. 6, B. K. P., W. K. R., part of, being the east part of said township, known as the Chase Stream Tract, in common and undivided, according to a survey and plan of said tract made and returned to the Land Office of the State of Maine by John Pierce, in 1838. Said east part is reputed to be owned by S. W. Philbrick, et als, and contains, exclusive of Public Lot, twelve thousand seven hundred twenty-two acres, more or less	One hundred fourteen dollars and fifty cents	114 50
2. NO. 1, R. 6, B. K. P., W. K. R., part of, being the west part of said township, known as the 10,000-acre tract, in common and undivided, according to a survey and plan of said township made and returned to the Land Office of the State of Maine by Abner Bradbury, et als, in 1845. Said tract is reputed to be owned by the Coburn heirs, et al, and contains, exclusive of Public Lot, ten thousand seven hundred fifty-eight acres, more or less	Ninety-six dollars and eighty-two cents	96 82
. NO. 2, R. 6, B. K. P., W. K. R., part of, known as the Cold Stream Tract, in common and undivided, and being that part of said township that lies east of the Canada Road, according to a survey and plan of said township made and returned to the Land Office of the State of Maine by David White, et als, in 1844. Said east part is reputed to be owned by the Augusta Lumber Co., et als, and contains, exclusive of Public Lot, thir- teen thousand forty acres, more or less	One hundred seventeen dollars and thirty-six cents	117 36
. NO. 2, R. 6, B. K. P., W. K. R., part of, known as the Johnson Mountain Tract, and being the part of said township lying west of the Canada Road, according to a survey and plan of said township made and returned to the Land Office of the State of Maine by David White, et als, in 1844. Said west part is re- puted to be owned by the J. Manchester Haynes estate and contains, exclusive of Public Lot, ten thousand acres, more or less	One lundred ninety-five dollars	195 00

STATE TAX.

		4
T. NO. 3, R. 6, B. K. P., W. K. R., (Upper Enchanted Township), part of, being the south half of said township, according to a survey and plan of said township made and returned to the Land Office of the State of Maine by S. F. Weston, et als, in 1850. Said south half is reputed to be owned by Lawrence Bros. & Co., and contains, exclusive of Public Lot, eleven thousand twenty acres, more or less	Two hundred fourteen dollars and eighty-nine cents	214 89
T. NO. 3, R. 6, B. K. P., W. K. R., (Upper Enchanted Township), part of, being the north half of said township, according to a survey and plan of said township made and returned to the Land Office of the State of Maine by S. F. Weston, et als, in 1850. Said north half is reputed to be owned by the Coburn heirs and contains, exclusive of Public Lot, eleven thousand twenty acres, more or less	One hundred seven dollars and forty-four cents	107 44
T. NO. 4, R. 6, B. K. P., W. K. R., (Hobbstown), in common and undivided, according to a survey and plan of said township made and returned to the Land Office of the State of Maine by William R. Flint, et als, in 1840. Said township is reputed to be owned by the United Box Board & Paper Co., et als, and contains, exclusive of Public Lot, twenty-two thousand forty acres, more or less	One hundred ninety-eight dollars and thirty-six cents	195 36
T. NO. 5, R. 6, B. K. P., W. K. R., according to a survey and plan of said township made and returned to the Land Office of the State of Maine by S. F. Weston, et als, in 1850. Said township is reputed to be owned by the J. Manchester Haynes estate and contains, exclusive of Public Lot, twenty-two thousand forty acres, more or less	Two hundred sixty-four dollars and forty-eight cents	264 43
T. NO. 1, R. 7, B. K. P., W. K. R., (Sapling Township), part of, being lots 1, 2, 4, 5, 7, 12, 15, 16, 18, 23, 24, 26, 28, 30, 37, 40, 45, 46, 48, 50, 52, 53, 54, 55, 56, 57, 58, 59, 60, 61, 62, 64, 66, 67, 69, 75 and 77, and that part of lot 27 lying west of Bog stream, according to a survey and plan of said township made and returned to the Land Office of the State of Maine by William R. Flint, et als, in 1845. Said lots are reputed to be owned by the G. H. New- hall estate and contain eight thousand two hundred fourteen		
acres, more or less	Ninety-eight dollars and fifty-seven cents	98 57

1038 Снар. 4

STATE TAX.

284 70

Townships. Tax. T. NO. 1, R. 7, B. K. P., W. K. R., (Sapling Township), part of, being lots 3, 6, 8, 9, 10, 11, 13, 14, 17, 19, 20, 21, 22, 25, 29, 31, 32, 33, 34, that part of lot 35 not included in the Public Lot, 36, 38, 41, 42, 43, 44, 47, 49, 51, 63, 65, 65, 74, 76, and that part of lot 27 lying east of Bog stream, according to a survey and plan of said township made and returned to the Land Office of the State of Maine by William R. Flint, et als, in 1845. Said lots are reputed to be owned by V. R. Connor and contain six thousand nine hundred fifty-nine acres, more or less-----Eighty-three dollars and fifty-one cents 83 51 T. NO. 1, R. 7, B. K. P., W. K. R., (Sapling Township), part of, being lot 70, in said township, according to a survey and plan of said township made and returned to the Land Office of the State of Maine by William R. Flint, et als, in 1845. Said lot is reputed to be owned by Michael Marr and contains five hundred forty acres, more or less_____ Six dollars and forty-eight cents 6 48 T. NO. 2, R. 7, B. K. P., W. K. R., (Misery Town), according to a survey and plan of said township made and returned to the Land Office of the State of Maine by John Pierce, et als, in 1847. Said township is reputed to be owned by the Hollingsworth & Whitney Co., and contains, exclusive of Public Lot, twenty-one thousand nine hundred sixty-three acres, more or less Two hundred ninety-six dollars and fifty cents-----**29**6 50

Two hundred eighty-four dollars and seventy cents......

T. NO. 3, R. 7, B. K. P., W. K. R., (Parlin Pond), according to a survey and plan of said township made and returned to the Land Office of the State of Maine by John Pierce, et als, in 1847. Said township is reputed to be owned by the J. Manchester Haynes estate and contains, exclusive of Public Lot, fourteen thousand six hundred acres, more or less______

SOMERSET COUNTY WILD LANDS-Continued.

(AP, 445

T. NO. 4, R. 7, B. K. P., W. K. R., according to a survey and plan of said township made and returned to the Land Office of the State of Maine by John Pierce, et als, in 1847. Said township is reputed to be owned by J. S. & F. T. Bradstreet and contains, exclusive of Public Lot, fifteen thousand one hundred forty-four acres, more or less_____ One hundred eighty-one dollars and seventy-three cents T. NO. 5, R. 7, B. K. P., W. K. R., according to a survey and plan of said township made and returned to the Land Office of the State of Maine by John Pierce, et als, in 1847. Said township is reputed to be owned by Lawrence Bros., and contains, exclusive of Public Lot, fifteen thousand seven hundred fortyfour acres. more or less_____ One hundred forty-one dollars and seventy cents-T. NO. 6, R. 7, B. K. P., W. K. R., (Appleton), in common and undivided, according to a survey and plan of said township made and returned to the Land Office of the State of Maine by S. F. Weston, et al. in 1850. Said township is reputed to be owned by F. H. Appleton, et al. and contains, exclusive of Public Lot. Two hundred dollars and sixty-nine cents_____ fourteen thousand eight hundred sixty-six acres, more or less GORE NORTH OF T. NOS. 1, 2 AND 3, RANGE 7, B. K. P., W. K. R., according to a survey and plan of said gore made and returned to the Land Office of the State of Maine by Eleazar Coburn, in 1834. Said gore is reputed to be owned by the J. Mancnester Haynes estate and contains two thousand eight hundred eighty acres, more or less Thirty-four dollars and fifty-six cents------MAYFIELD PLANTATION, (formerly T. No. 2, R. 2, B. K. P., E. K. R.). containing twenty-one thousand acres, more or less Two hundred ninety-nine dollars and twenty-five cents_. T. NO. 2, R. 3, B. K. P., E. K. R., (Bald Mountain), part of, in common and undivided, being sections 1, 2, 3, 5, 6, 7, 11, 12, 13, 17, 18, 19, 23, 24, 25 and 29, and that part of the Saco Tract, so called, that lies in the southwest corner of said township, according to a survey and plan of said township made by F. H. Colby. in 1902. Said sections are reputed to be owned by Appleton & Bradstreet and contain eleven thousand five hundred twenty acres, more or less_____ Two hundred forty-one dollars and ninety-two cents----T. NO. 2, R. 3, B. K. P., E. K. R., (Bald Mountain), part of, being sections 4, 8, 9, 10, 14, 15, 16 and 22, according to a survey and plan of said township made by F. H. Colby, in 1902. Said sections are reputed to be owned by F. H. Appleton and contain five thousand two hundred eighty acres, more or less Fifty-five dollars and forty-four cents_____

181 73

141 70

200 69

34 56

299 25

241 92

55 44

CHAP. 445

039

SOMERSET COUNTY WILD LANDS-Continued.

Townships.	Tax.	•
T. NO. 2, R. 3, B. K. P., E. K. R., (Bald Mountain), part of, being sections 20, 21, 26, 27, 28, 30, 31 and 32, according to a sur- vey and plan of said township made by F. H. Colby, in 1902. Said sections are reputed to be owned by F. T. Bradstreet and contain five thousand two hundred eighty acres, more or less	One hundred fif(y-eight dollars and forty cents	158 40
THE FORKS PLANTATION, (formerly T. No. 1, R. 4, B. K. P., E. K. R.), containing twenty-two thousand forty acres, more or less		
T. NO. 2, R. 4, B. K. P., E. K. R., (East Moxie), part of, being sec- tions 35, 36, 37, 38, 39, 40, 41, 42, 43 and 44; also the eighty-rod strip south of sections 35, 36, 37, 38 and 39, according to a survey and plan of said township made by F. H. Colby, in 1902. Said sec- tions are reputed to be owned by the American Realty Co., and contain seven thousand nine hundred acres, more or less	Two hundred sixty-four dollars and forty-eight cents Ninety-four dollars and eighty cents	264 43 94 80
T. NO. 2, R. 4, B. K. P., E. K. R., (East Moxie), part of, being sections 2, 3, 4, 7, 8, 9, 11, 12, 13, 14, 15, 16, 17, 18, 19, and that part of sections 1, 5, 6 and 10 not included in the Public Lots, according to a survey and plan of said township made by F. H. Colby, in 1902. Said sections are reputed to be owned by the Great Northern Paper Co., and contain nine thousand seven hundred eighty-four acres, more or less	One hundred seventeen dollars and forty-one cents	117 41
T. NO. 2, R. 4, B. K. P., E. K. R., (East Moxie), part of, being the John Fisk Strip, of the Mile Strip, so called, with the exception of 960 acres out of the north part of said strip, in common and undivided, according to a plan of said strip recorded in the Somerset County Registry of Deeds plan book. Said strip is reputed to be owned by Thomas W. Baldwin, et als, and con- tains three thousand two hundred thirty-four acres, more or less	Thirty-three dollars and ninety-five cents	33 9 5

- T. NO. 2, R. 4, B. K. P., E. K. R., (East Moxie), part of, being a tract of land in the northeast corner of said township, in common and undivided, bounded and described as follows: On the north by the south line of T. No. 2, R. 5, B. K. P., E. K. R.; on the east by the west line of the town of Shirley; on the south by the north line of the "Mile Strip," so called, and by land said to be owned by the American Realty Co.; on the west by land said to be owned by the American Realty Co. Said land is reputed to be owned by C. C. Hall, et al, and contains nine hundred sixty acres, more or less
- T. NO. 2, R. 4, B. K. P., E. K. R., (East Moxie), part of, in common and undivided, being a tract of land in the southeast part of said township, bounded and described as follows: On the north and west by land said to be owned by the Great Northern Paper Co.; on the east by land said to be owned by Thomas W. Baldwin, et als: on the south by the north line of township 2, R. 3, B. K. P., E. K. R. Said tract is reputed to be owned by C. C. Hall, et al. and contains one thousand acres, more or less
- T. NO. 1, R. 5, B. K. P., E. K. R., (Moxie Gore), in common and undivided, according to a survey and plan of said gore made and returned to the Land Office of the State of Maine by Abner Bradbury, et al, in 1845. Said gore is reputed to be owned by the Coburn heirs, et als, and contains, exclusive of Public Lot, twelve thousand two hundred forty acres, more or less
- T. NO. 2, R. 5, B. K. P., E. K. R., (Squaretown), part of, being lots 73 to 101, inclusive: lots 103 to 113, inclusive; lots 116 to 144, inclusive; also lots 37, 49, 50, 61 and 62, according to a survey and plan of said township made and returned to the Land Office of the State of Maine by John Pierce, in 1838. Said lots are reputed to be owned by Joshua Gray & Sons and contain eleven thousand eight hundred forty acres, more or less_____

Eleven dollars and fifty-two cents_____ 11 52 Seven dollars and fifty cents_____ 7 50 Four hundred forty dollars and sixty-four cents_____ 440 64 One hundred seventy-seven dollars and sixty cents_____ 177 60

STATE

CHAP.445041


9

SOMERSET COUNTY WILD LANDS-Continued.

.

Townships.	Tax.	
NO. 2, R. 5, B. K. P., E. K. R., (Squaretown), part of, in com- mon and undivided, being the south half of said township, with the exception of lots 37, 49, 50, 61 and 62, according to a survey and plan of said township made and returned to the Land Office of the State of Maine by John Pierce, in 1838. Said lots are reputed to be owned by F. H. Appleton, et als, and contain, exclusive of Public Lots, ten thousand two hundred forty acres, more or less	One hundred fifty-three dollars and sixty cents	153 60
. NO. 1, R. 6, B. K. P., E. K. R., (Indian Stream Town), part of, being the north part of said township, bounded and described as follows: On the north and west by Indian pond; on the east by the west line of township No. 2, R. 6, B. K. P., E. K. R.; on the south by a line run from Jonah S. Longley's upper high landing to the east line of said township by J. Smith Spaulding in 1862. Said tract is reputed to be owned by the heirs of Oliver Moulton and contains one thousand one hundred fifty acres, more or less	Seventeen dollars and twenty-five cents	17 25
NO. 1, R. 6, B. K. P., E. K. R., (Indian Stream Town), part of, being the south part of said township, bounded and described as follows: On the north by a line run from Jonah S. Long-ley's upper high landing to the east line of said township by J. Smith Spaulding in 1862: on the east by the west line of township 2, R. 6, B. K. P., E. K. R.; on the south by the north line of township 2, R. 5, B. K. P., E. K. R.; on the west by the Kennebec river. Said land is reputed to be owned by J. Gray & Son and contains, exclusive of Public Lot, nine thousand one hundred acres, more or less.	One hundred twenty-two dollars and eighty-five cents	122 85

- T. NO. 1, R. 1, N. B. K. P. (Taunton & Raynham), part of, being lots 1, 2, 3, 4 and 12, in the first range of lots in said township; lot 14, and that part of lot 13 lying east of the western outlet of Moosehead Lake, on the second range of lots in said township; lot 14 and that part of lot 13 not included in the Fublic lot in the third range of lots in said township; lot 14 and that part of lots 12 and 13 not included in the Fublic Lot in the fourth range of lots in said township; lots 12, 13 and 14 in the fifth range of lots in said township; lots 12, 13 and 14 in the sixth range of lots in said township; lots 12, 13 and 14 in the fifth range of lots in said township; lots 12, 13 and 14 in the sixth range of lots in said township; lots 10, and 14 in east of the lots heretofore described and bordering on Moosehead Lake, containing about 360 acres, according to a survey and plan of said township william R. Flint, et als, not including in said description the Lamb farm, the Masterman farm, so called, and the Sand Bar Strip, near Moosehead Lake. Said described land is reputed to be owned by the Coburn heirs and contains in the aggregate two thousand eight hundred thirty acres, more or less.




STATE TAX.

П

SOMERSET COUNTY WILD LANDS-Continued.

Townships.	Tax.	
I. NO. I, R. I, N. B. K. P., (Taunton & Raynham), part of, being lots 6, 7, 9, 10 and 11 in the first range of lots in said township; lots 9, 10 and 11 in the second range of lots in said township; lots 9, 10 and 11 in the second range of lots in said township; lots 1, 7, 8, 9 and 10 and that part of lot 11 lying west and north of the western outlet of Moosehead Lake, in the third range of lots in said township; lots 1, 2, and 3 in the fourth range of lots in said township; lots 1, 2, 3, 4 and 5 in the fifth range of lots in said township, with the exception of 112 acres in lots 1 and 2 in said range deeded to Martin Munster; lots 1, 2, 3, 4 and 5 in the sixth range of lots in said township, according to a survey and plan of said township made and returned to the Land Office of the State of Maine by William R. Flint, et als. Said lots are reputed to be owned by the estate of J. Manchester Haynes and contain four thousand eight hundred thirty-eight acres, more or less	Seventy-two dollars and fifty-seven cents	72 57
C. NO. I. R. I. N. B. K. P., (Taunton & Raynham), part of, being lot 8 in the first range; lots 6, 7 and 8 in the second range of lots in said township; lot 7 in the fifth range of lots in said township; according to a survey and plan of said township made and returned to the Land Office of the State of Maine by William R. Flint, et als. Said lots are reputed to be owned by Boston, Lanigan & Haines and contain one thousand two hundred sixty accres, more or less	Nineteen dollars and fifty cents	19 50
F. NO. 1, R. 1, N. B. K. P., (Taunton & Raynham), part of, being lot 12 and that part of lot 13 lying west of the western outlet of Moosehead Lake in the second range of lots in said township, according to a survey and plan of said township made and returned to the Land Office of the State of Maine by William R. Flint, et als. Said lots are reputed to be owned by D. T. Sanders and contain two hundred thirteen acres, more or less	Three dollars and nineteen cents	3 19

- T. NO. 1, R. 1, N. B. K. P., (Taunton & Raynham), part of, being a lot of land in lots 1 and 2 in the fifth range of lots in said township. Said lot is reputed to be owned by Martin Munster and contains one hundred twelve acres, more or less______
- T. NO. 1, R. 1, N. B. K. P., part of the Sand Bar Tract, so called, bounded and described as follows: Beginning on the shore of Moosehead Lake on the south line of said Sand Bar Tract; thence west 157 rods to the southeast corner of Taunton & Raynham Tract, so called; thence north along the east line of Taunton & Raynham Tract 101 rods; thence east 157 rods to the shore of Moosehead Lake; thence south along the shore of said lake to the point begun at. Said land is reputed to be owned by E. G. Masterman and contains one hundred acrees, more or less
- T. NO. 1, R. 1, N. B. K. P., (Rockwood Strip), part of, being lot 1 in said strip, and lying north of Moose river, according to a survey and plan of said strip made by Lewis Oakes, in 1899, and recorded in Somerset County Registry of Deeds. Said lot is reputed to be owned by E. P. Page and contains one bundred eighty-eight acres, more or less______



STATE

TAX,

1045 Сн р. 445

SOMERSET COUNTY WI	LD LANDS-Continued.	
Townships.	Ταχ.	
NO. 1, R. 1, N. B. K. P. (Rockwood Strip), part of, being a lot of land in said strip lying south of lot 1, north of Moose river and bounded on the north by land said to be owned by E. P. Page: on the east and south by Moose river; on the west by land said to be owned by Octave Claire. Said lot is reputed to be owned by John Raspberry and contains eleven acres, more or less	Seventeen cents	17
NO. 1, R. 1, N. B. K. P., (Rockwood Strip), part of, being lot 2, north of Moose river, according to a survey and plan of said strip made by Lewis Oakes, in 1899, and recorded in the Somer- set County Registry of Deeds. Said lot is reputed to be owned by Octave Claire and contains ninety-five acres, more or less	One dollar and forty-two cents	1 42
NO. 1, R. 1, N. B. K. P., (Rockwood Strip), part of, being lot 3. north of Moose river, according to a survey and plan of said strip made by Lewis Oakes, in 1899, and recorded in the Somer- set County Registry of Deeds. Said lot is reputed to be owned by Vedal Gilblair and contains two hundred thirty-slx acres, more or less	Three dollars and fifty-four cents	S 54
NO. 1, R. 1, N. B. K. P., (Rockwood Strip), part of, being lot 4, north of Moose river, according to a survey and plan of said strip made by Lewis Oakes, in 1899, and recorded in the Somer- set County Registry of Deeds. Said lot is reputed to be owned by Felix Butler and contains one hundred five acres, more or less	One dollar and fifty-seven cents	1 57
NO. 1, R. 1, N. B. K. P., (Rockwood Strip), part of, being lot 5, north of Moose river, according to a survey and plan of said strip made by Lewis Oakes, in 1899, and recorded in the Somer- set County Registry of Deeds. Said lot is reputed to be owned by John Baker and contains ninety-seven acres, more or less	One dollar and forty-five cents	1 45

F. NO. 1, R. 1, N. B. K. P., (Rockwood Strip), part of, being lot 6, north of Moose river, according to a survey and plan of said strip made by Lewis Oakes, in 1899, and recorded in the Somer- set County Registry of Deeds. Said lot is reputed to be owned by George Ricnards and contains eighty-three acres, more or less	One dollar and twenty-five cents
T. NO. 1, R. 1. N. B. K. P., (Rockwood Strip), part of, being lot 1, south of Moose river, according to a survey and plan of said strip made by Lewis Oakes, in 1899, and recorded in the Somer- set County Registry of Deeds. Said lot is reputed to be owned by John Calder and contains seventy-three acres, more or less	One dollar and ten cents
T. NO. 1. R. 1. N. B. K. P., (Rockwood Strip), part of, being lot 2, south of Moose river, according to a survey and plan of said strip made by Lewis Oakes, in 1899, and recorded in the Somer- set County Registry of Deeds Said lot is reputed to be owned by S. Gaudet and contains seventy-seven acres, more or less	One dollar and fifteen cents
T. NO. 1, R. 1, N. B. K. P., (Rockwood Strip), part of, being lots 3, south of Moose river, according to a survey and plan of said strip made by Lewis Oakes, in 1899, and recorded in the Somer- set County Registry of Deeds. Said lot is reputed to be owned by L. Murray and contains thirty-six acres, more or less	Fifty-four cents
T. NO. 1, R. 1, N. B. K. P., (Rockwood Strip), part of, being lot 4, 5 and 6, south of Moose river, according to a survey and plan of said strip made by Lewis Oakes, in 1899, and recorded in the Somerset County Registry of Deeds. Said lots are reputed to be owned by Alfred Parent and contain one hundred thirty- three acres, more or less	Two dollars
T. NO. 1. R. 1, N. B. K. P., (Rockwood Strip), part of, being lot 7, south of Moose river, according to a survey and plan of said strip made by Lewis Oakes, in 1899, and recorded in the Somer- set County Registry of Deeds. Said lot is reputed to be owned by Silas Willer and contains eighty-two acres, more or less	One dollar and twenty-three cents
T. NO. 1, R. 1, N. B. K. P., (Rockwood Strip), part of, being lot s, south of Moose river, according to a survey and plan of said strip made by Lewis Oakes, in 1899, and recorded in the Somer- set County Registry of Deeds. Said lot is reputed to be owned by Henry Willer and contains eighty-two acres, more or less	One dollar and twenty-three cents

STATE TAX.

1 25

1 10

1 **1**5

54

2 00

1 23

1 23

STATE TAX.

SOMERSET COUNTY WILD LANDS-Continued.

Townships.	Tax.	
T. NO. 1, R. 1, N. B. K. P., (Rockwood Strip), part of, being lot 9, south of Moose river, according to a survey and plan of said strip made by Lewis Oakes, in 1899, and recorded in the Somer- set County Registry of Deeds. Said lot is reputed to be owned by Vedal King and contains eighty acres, more or less	One dollar and twenty cents	1 20
T. NO. 1, R. 1, N. B. K. P., (Rockwood Strip), part of, being lot 10, south and east of Moose river, according to a survey and plan of said strip made by Lewis Oakes, in 1899, and recorded in the Somerset County Registry of Deeds. Said lot is reputed to be owned by E. P. Page and contains eighty-five acres, more or less	One dollar and twenty-eight cents	1 28
T. NO. 1, R. 1, N. B. K. P., (Rockwood Strip), part of, being lot A, south of Moose river and bordering on Moosehead Lake, according to a survey and plan of said strip made by Lewis Oakes, in 1899, and recorded in the Somerset County Registry of Deeds. Said lot is reputed to be owned by Fred Calder and contains fifty acres, more or less	Seventy-five cents	75
T. NO. 1, R. 1, N. B. K. P., (Rockwood Strip), part of, being a tract of land in the southeast part of said strip, bounded and de- scribed as follows: Beginning on the shore of Moosehead Lake at the southeast corner of said strip; thence west along the south line of said strip to the south line of the settlers' lots, as surveyed by Lewis Oakes, in 1899; thence easterly and east- erly along the southerly and easterly lines of said settlers' lots numbered 9, 8, 7, 6, 5, 4, 3, and 2 to the west line of lot 1; thence south along the west line of lot to the westerly land of lot A; thence southwesterly, southeasterly and northeasterly along the bounds of lot A to Moosehead Lake; thence along the shore of said lake to the point of beginning. Said described land is re- puted to be owned by the Coburn heirs and contains four hun-		
dred acres, more or less	Six dollars	6 00

T. NO. 1, R. 1, N. B. K. P., (Rockwood Strip), part of, being lots 26, 27, 29 and that part of lot 25 lying south of Brassua Lake and east of Moose river, according to a survey and plan of said lots made and returned to the Land Office of the State of Maine by Hiram Rockwood, in 1829. Said lots are reputed to be owned by the Coburn heirs and contain nine hundred fifty acres, more or less	Fourteen dollars and eighty-five cents	14 85	
T. NO. 1, R. 1, N. B. K. P., (Rockwood Strip), part of, being lot 33, in common and undivided, according to a survey and plan of said strip made and returned to the Land Office of the State of Maine by Hiram Rockwood, in 1829. Said lot is reputed to be owned by S. W. Philbrick, et als, and contains two hundred seventy-six acres, more or less	Four dollars and fourteen cents	4 14	
T. NO. 1, R. 1, N. B. K. P., (Rockwood Strip), part of, being lot 34, according to a survey and plan of said strip made and re- turned to the Land Office of the State of Maine by Hiram Rock- wood, in 1820. Said lot is reputed to be owned by E. P. Page and contains one hundred acres, more or less	One dollar and fifty cents	1 50	
T. NO. 1, R. 1, N. B. K. P., (Rockwood Strip), part of, being that part of lot 25 lying southerly of Brassua Lake and westerly of Moose river, according to a survey and plan of said strip made by Hiram Rockwood, in 1329. Said described land is reputed to be owned by N. Totman & Sons and contains twenty acces, more or less	Thirty cents	30	
T. NO. 1, R. 1, N. B. K. P., (Rockwood Strip), part of, being lot 41, according to a survey and plan of said strip made by Hiram Rockwood, in 1829. Said lot is reputed to be owned by the Coburn heirs and contains two hundred five acres, more or less	Three dollars and seven cents	3 07	

•

STATE TAX.

|

SOMERSET COUNTY WILD LANDS--Continued.

Townships.	Tax.	
T. NO. 2. R. 1, N. B. K. P., (Sandwich Academy) Grant), being the entire township, with the exception of one hundred acres in the northeast part of said township, said to be owned by Wil- liam Totman, according to a survey and plan of said township made and returned to the Land Office of the State of Maine by Wm. R. Flint, et als, in 1846. Said township, with the ex- ception noted, is reputed to be owned by the Coburn heirs and contains, exclusive of Public Lot, eleven thousand four hun- dred twenty acres, more or less	Two hundred thirty-nine dollars and eighty-two cents	2 3 9 8 2
T. NO. 2, R. 1, N. B. K. P., (Sandwich Academy Grant), part of, being that part of lots 2 and 3 lying west of Moose river; also that part of lot 4 lying east of Tom Fletcher brook, all in the first range of lots in said township, according to a survey and plan of said township made and returned to the Land Office of the State of Maine by William R. Flint, et als, in 1846. Said described land is reputed to be owned by William H. Totman and contains one hundred acres, more or less	Two dollars and ten cents	2 10
1. NO. 2, R. 1, N. B. K. P., (Rockwood Strip), part of, being all that part of said strip lying west and south of Tom Fletcher brook; also that part of said strip lying east of Moose river, according to a survey and plan of said strip made and returned to the Land Office of the State of Maine by Hiram Rockwood, in 1829. Said described land is reputed to be owned by the Colum heirs and contains three thousand acres, more or less	One hundred eight dollars	105 00

STATE TAX.

- T. NO. 2, R. 1, N. B. K. P., (Rockwood Strip), part of, being all that part of said strip lying between Tom Fletcher brook on the west and Brassua pond and Moose river on the east, according to a survey and plan of said strip made and returned to the Land Office of the State of Maine by Hiram Rockwood, In 1829. Said described land is reputed to be owned by N. Totman & Sons and contains one thousand four hundred sixty-nine acres, more or less
- T. NO. 3. R. 1, W. B. K. P., (Long Pond Township), part of, being sections 1, 7, 8, 9, 10, 11, 12, 13, 14, 15, 16, 17, 18, 19, 20, 21, 22, 32, 24, 25, 26, and that part of sections 27, 28 and 39, not included in the farm lots, so called; also sections 23, 36, 38, 141, 142, 143, 144, 29, 30 and 34, according to a survey and plan of said township made and returned to the Land Office of the State of Maine by Joseph L. Kelsey, in 1831; the farm lots, so called, in sections 27, 28 and 39 being shown by a survey and plan of said farm lots made by Lewis Oakes, in September, 1902, and recorded in the Somerset County Registry of Deeds plan book. Said sections, with the exceptions noted, are reputed to be owned by Boston. Lanigan & Haines and contain sixteen thousand seven hundred twenty-nine acres, more or less.
- T. NO. 3, R. 1, N. B. K. P., (Long Pond Township), part of, being sections 31, 33, 35, 133 and 140, according to a survey and plan of said township made and returned to the Land Office of the State of Maine by Joseph L. Kelsey, in 1831. Said sections are reputed to be owned by E. P. Page and contain three thousand three hundred fifteen acres, more or less______
- T. NO. 3, R. 1, N. B. K. P., (Long Pond Township), part of, being the farm lot, so called, lying in section 39 in said township, according to a survey and plan of said farm lot made by Lewis Oakes, in September, 1902, and recorded in the Somerset County Registry of Deeds plan book. Said lot contains one hundred acres, more or less ________

1052 Снар. 445

SOMERSET COUNTY WILD LANDS-Continued.

Townships.	Tax.	
T. NO. 3, R. 1, N. B. K. P., (Long Pond Township), part of, being lot 1 of the farm lots, so called, lying in section 27 in said town- ship, according to a survey and plan of said farm lots made by Lewis Oakes, in September, 1902, and recorded in the Somer- set County Registry of Deeds plan book. Said lot contains fifty-five acres, more or less	Ninety-one cents	91
T. NO. 3, R. 1, N. B. K. P., (Long Pond Township), part of, being lot 2 of the farm lots, so called, lying in section 27 in said town- ship, according to a survey and plan of said farm lots made by Lewis Oakes, in September, 1902, and recorded in the Somer- set County Registry of Deeds plan book. Said lot contains seventy-eight acres, more or less	One dollar and twenty-nine cents	1 29
T. NO. 3, R. 1, N. B. K. P., (Long Pond Township), part of, being lot 3 of the farm lots, so called, lying in section 27 in said town- ship, according to a survey and plan of said lots made by Lewis Oakes, in September, 1902, and recorded in the Somerset County Registry of Deeds plan book. Said lot contains sev- enty-five acres, more or less	One dollar and twenty-four cents	1 24
T. NO. 3, R. 1, N. B. K. P., (Long Pond Township), part of, being lot 4 of the farm lots, so called, lying in section 27 in said town- ship. according to a survey and plan of said farm lots made by Lewis Oakes, in September, 1902, and recorded in the Somer- set County Registry of Deeds plan book. Said lot contains one hundred seven acres, more or less	One dollar and seventy-six cents	1 76
T. NO. 3, R. 1, N. B. K. P., (Long Pond Township), part of, being lot 5 of the farm lots, so called, lying in section 28 in said town- ship, according to a survey and plan of said farm lot made by Lewis Oakes, in September, 1902, and recorded in the Somer- set County Registry of Deeds plan book. Said lot contains one hundred six acres, more or less	One dollar and seventy-five cents	1 75

STATE TAX.

One dollar and ninety-one cents	1 91	
One dollar and seventy cents	1 70	
Four hundred sixty-two dollars and eighty-four cents	462 84	
Five hundred nineteen dollars and thirty-five cents	519 35	STATE TAX
* Two hundred forty-four dollars and thirty-seven cents	244 \$7	X.
One dollar and seventy-six cents	1 76	
Fifteen cents	15	
	One dollar and seventy cents Four hundred sixty-two dollars and eighty-four cents Five hundred nineteen dollars and thirty-five cents Two hundred forty-four dollars and thirty-seven cents One dollar and seventy-six cents	One dollar and seventy cents


.

U.



SOMERSET COUNTY WILD LANDS-Continued.

Townships. Tax. T. NO. 1, R. 2, N. B. K. P., (Tomhegan), part of, being a tract of land in the north part of said township, bounded and described as follows: Beginning at the northeast corner of the Public Lot in said township; thence east along the south line of town-ships No. 2, R. 3, N. B. K. P., No. 1, R. 3, N. B. K. P., and T. "Big W." so called, 9 miles, 103 rods, to the west shore of Moosehead Lake; thence southerly and westerly by the shore of said lake to the northeast corner of land said to be owned or said lake to the northeast corner of land said to be owned by Sarah J. Wiggin; thence west along the north line of land of said Sarah J. Wiggin 4 miles, 243 rods, to the east line of the Public Lot; thence north along the east line of said Public Lot 300 rods, to the point of beginning, according to a survey and plan of said township made by Isaac H. Green, Forrest H. Colby and Louis Oakes. Commissioners appointed by the Su-preme Judicial Court for Somerset County in 1905, for the partition of said township, said plan being recorded in the office of the Clerk of Courts for said county. Said described land is reputed to be owned by the Coburn heirs and contains five thousand two hundred six acres, more or less Seventy-eight dollars and nine cents------78 09 T. NO. 1, R. 2, N. B. K. P., (Tomhegan), part of, being a tract of land in the north part of said township, bounded and described as follows: Beginning on the east line of the Public Lot in said township 300 rods south of the north line of said Public Lot, which line is also the north line of said township: thence east along the south line of land said to be owned by the Coburn heirs 4 miles, 243 rods, to the west shore of Moosehead Lake; thence southerly along the shore of said lake to the northeast corner of land said to be owned by George P. Bradley; thence west along the north line of said Bradley 4 miles, 197 rods, to the east line of the Public Lot; thence north 80 3-5 rods to the point of beginning, according to a survey and plan of said township made by Isaac H. Green, Forrest H. Colby and Louis Oakes, Commissioners appointed by the Supreme Judicial Court for Somerset County in 1905, for the partition of said township, said plan being recorded in the office of the Clerk of Courts for said county. Said described land is re-puted to be owned by Sarah J. Wiggin and contains seven hundred seventy-two acres, more or less Eleven dollars and fifty-eight cents-----11 58



T. NO. 1, R. 2, N. B. K. P., (Tomhegan), part of, being a tract of land in the north half of said township, bounded and described as follows: Beginning on the east line of the Public Lot in said township 470 2-5 rods, more or less, south of the north line of said Public Lot, which north line is also the north line of said township; thence east along the south line of land said to be owned by George P. Bradley 4 miles, 186 rods, to the west shore of Moosehead Lake; thence southerly and westerly along the shore of said lake to the northeast corner of land said to be owned by Minnie A. Bradley: thence west along the north line of xild Minnie A. Bradley, thence west along the lott line of xild Minnie A. Bradley land 4 miles, 6 rods, to the east line of T. No. 2, R. 2, N. B. K. P., thence north along the east line of T. No. 2, R. 2, N. B. K. P., 157 3-5 rods to the south line of the Public Lot; thence east ont he south line of the Public Lot 250 rods, more or less, to the southeast corner of said Public Lot; thence north on the east line of said Public Lot 1783-5 rods, to the point of beginning, according to a survey and plan of said township made by Isaac H. Green, Forrest H. Colby and Louis Oakes, Commissioners appointed by the Supreme Judicial Court for Somerset County in 1905, for the partition of said township, said plan being recorded in the office of the Clerk of Courts for said county. Said described land is re-puted to be owned by William B. Bradley and contains two thousand eight hundred sixty-one acres, more or less_____ Twelve dollars and thirty-nine cents_____ 12 39

STATE TAX

1056 Снар. 445

STATE TAX.

SOMERSET COUNTY WILD LANDS-Continued.

۵

Townships.	Tax.	<u> </u>
T. NO. 1, R. 2, N. B. K. P., (Tomhegan), part of, being a tract of land in the center and south part of said township, bounded and described as follows: Beginning on the east line of T. No. 2, R. 2, N. B. K. P., 157.3-5 rods south of the southwest corner of the Public Lot in said township; thence east on the north line of land said to be owned by William B. Bradley 4 miles, 6 rods, to the west shore of Moosehead Lake; thence southerly along the shore of said lake to the north line of the Rockwood Strip, so called; thence west along the north line of said Rockwood Strip 4 miles, 32 rods, to the east shore of Brassua pond; thence northwesterly along the shore of said pond to the east line of T. No. 2, R. 2, N. B. K. P.; thence north along the east line of said T. No. 2, R. 2, N. B. K. P., 2 miles, 512-5 rods, to the point of beginning, according to a survey and plan of said township made by Isaac H. Green, Forrest H. Colby and Louis Oakes, Commissioners appointed by the Supreme Judicial Court for Somerset County in 1905, for the partition of said township, said plan being recorded in the office of the Clerk of Courts for said county. Said described land is reputed to be owned by Minie A. Bradley and con- tains eleven thousand one hundred sixty acres, more or less	One hundred sixty-seven dollars and forty cents	167 40
T. NO. 2, R. 2, N. B. K. P., (Brassua), part of, being lots 1 to 31, inclusive, also lots 35, 37, 38, 39, 40, 41, 42, 43, 44, 45, 46, 47, 48, 49, 50, 51, 52, 53, 54, 55, 56, 50, 60, 61, 62, 63 and 64, according to a survey and plan of said township made and returned to the Land Office of the State of Maine by William R. Flint, et als, in 1840. Said lots are reputed to be owned by the estate of J. Manchester Haynes and contain twenty thousand eight hundred forty-three acres, more or less	Two hundred fifty dollars and twelve cents	250 12

T. NO. ź, R. 2, N. B. K. P., (Brassua), part of, being lots 32, 33 and 34, according to a survey and plan of said township made and returned to the Land Office of the State of Maine by Wil- liam R. Flint, et als, in 1840. Said lots are reputed to be owned by E. P. Page and contain one thousand ninety-seven acres, more or less	Nine dollars and eighty-seven cents	9 87
T. NO. 3, R. 2, N. B. K. P., (Thorndike), according to a survey and plan of said township made and returned to the Land Office of the State of Maine by John Pierce, et als, in 1845. Said township is reputed to be owned by the Coburn heirs, et als, in common and undivided, and contains, exclusive of Pub- lic Lot, twenty-two thousand seven hundred sixteen acres, more or less	Five hundred cleven dollars and eleven cents	511 11
MOOSE RIVER PLANTATION, (formerly T. No. 4, R. 2, N. B. K. P.), containing twenty-four thousand four hundred twenty acres, more or less	Four hundred thirty-nine dollars and fifty-six cents	439 56
DENNISTOWN PLANTATION, (formerly T. No. 5, R. 2, N. B. K. P.), containing twenty-two thousand forty acres, more or less	Three hundred thirty dollars and sixty cents	3 30 6 0
T. NO. 6, R. 2, N. B. K. P., (Forsyth), according to a survey and plan of said township made and returned to the Land Office of the State of Maine by John Neal, et al, in 1811-12. Said town- ship is reputed to be owned by the Great Northern Paper Co., and contains, exclusive of Public Lot, twenty thousand four hundred six acres, more or less	Two hundred forty-four dollars and eighty-seven cents	2 11 87
B. W. N. B. K. P., part of, being section 9 with the exception of that part lying north and east of Carry brook, also that part of sections 15 and 21 not included in the Public Lot, according to a survey and plan of said township made by Lewis Oakes, in 1896. Said lot and parts of lots are reputed to be owned by the M. G. Shaw Lumber Co., and contain one thousand five hundred forty-six acres, more or less	Twenty-three dollars and nineteen cents	23 19

Ϋ́,

67

[[

SOMERSET COUNTY WILD LANDS-Continued.

Townships.	Tax.	
BIG W, N. B. K. P., part of, being sections 7, 8, 13, 14, 19, 20, the north half of section 18, north half of section 18, north half of section 12, not including the cottage lots in said section 12; also that part of section 6 not included in the college lots. Said sections are reputed to be owned by the Coburn heirs and contain five thousand two hundred ninety-five acres, more or less	Seventy-nine dollars and forty-five cents	79 45
SIG W. N. B. K. P., part of, being sections 10, 11, 16, 17, the south half of sections 12 and 18, and that part of section 5 not in- cluded in the cottage lots. Said sections are reputed to be owned by Boston, Lanigan & Haines and contain four thou- sand two hundred forty acres, more or less	Sixty-three dollars and sixty-three cents	6 3 63
[°] BIG W, N. B. K. P., part of, being lot 1 of the cottage lots in said township, according to a survey and plan of said township made by Lewis Oakes, in 1896. Said lot contains seven acres, more or less	Twenty-one cents	21
BIG W, N. B. K. P., part of, being lot 2 of the cottage lots, in said township, according to a survey and plan of said township made by Lewis Oakes, in 1896. Said lot contains seven acres, more or less	Twenty-one cents	21
GG W, N. B. K. P., part of, being lot 3 of the cottage lots in said township, according to a survey and plan of said township made by Lewis Oakes, in 1896. Said lot contains seven acres, more or less	Twenty-one cents	21
BIG W, N. B. K. P., part of, being lot 4 of the cottage lots in said township, according to a survey and plan of said township made by Lewis Oakes, in 1896. Said lot contains six acres, more or less	Eighteen cents	18
IG W, N. B. K. P., part of, being lot 5 of the cottage lots in said township, according to a survey and plan of said township made by Lewis Oakes, in 1896. Said lot contains seven acres, more or less	Twenty-one cents	21

BIG W, N. B. K. P. , part of, being lot 6 of the cottage lots in said township, according to a survey and plan of said township made by Lewis Oakes, in 1896. Said lot contains six acres, more or less	Eighteen cents	18	
BIG W, N. B. K. P., part of, being lot 8 of the cottage lots in said township, according to a survey and plan of said township made by Lewis Oakes, in 1896. Said lot contains six acres, more or less	Eighteen cents	18	
BIG W, N. B. K. P., part of, being lot 23 of the cottage lots in said township, according to a survey and plan of said township made by Lewis Oakes, in 1396. Said lot contains eight acres, more or less	Twenty-four cents	24	
BIG W, N. B. K. P., part of, being lots 7, 9, 11, 13, 15 and 17 of the cottage lots in said township, according to a survey and plan of said township made by Lewis Oakes, in 1896. Said lots are reputed to be owned by E. Milliken and contain forty- two acres, more or less	One dollar and twenty-six cents	1 26	
BIG W, N. B. K. P., part of, being lots 19, 21, 25 and 27 of the cottage lots in said township, according to a survey and plan of said township made by Lewis Oakes, in 1896. Said lots are reputed to be owned by the M. G. Shaw Lumber Co., and contain twenty-seven acres, more or less	Eighty-one cents	81	
BIG W. N. B. K. P., part of, being lots 29, 31, 33, 35, 37, 39, 41 and 43 of the cottage lots in said township, according to a survey and plan of said township m. de by Lewis Oakes, in 1896. Said lots are reputed to be owned by the Coburn heirs, et als, in common and undivided, and contain forty-one acres, more or			
less	One dollar and twenty-six cents	126	
hundred acres, more or less	Twelve dollars	12 00	

SOMERSET COUNTY WILD LANDS-Continued.

Townships.	Tax.	
BIG W, N. B. K. P., part of, being a cottage lot lying in the extreme northeast part of said Big W, east of and bounded on the west by land said to be owned by Martin P. Colbath and on the east and south by Moosehead Lake. Said lot contains one acre, more or less	Thirty cents	`
LITTLE W. N. B. K. P., in common and undivided, according to a survey and plan of said township made and returned to the Land Office of the State of Maine by Caleb Leavitt, in 1832. Said township is reputed to be owned by E. P. Page, et als, and contains, exclusive of Public Lot, two thousand nine hun- dred twenty acres, more or less	Seventy dollars and eight cents	70 0 S
T. NO. 1, R. 3, N. B. K. P., (Middlesex Canal Grant), part of, being sections 5, 6, 11, 12, 18, and the north part of section 24 in said township, according to a survey and plan of said township made and returned to the Land Office of the State of Maine by Caleb Leavitt, in 1859. Said sections, known as the Evans Tract, are reputed to be owned, in common and undivided, by Coe & Pingree and contain four thousand one hundred twenty- seven acres, more or less	Thirty dollars and ninety-five cents	3 0 9 5
T. NO. 1, R. 3, N. B. K. P., (Middlesex Canal Grant), part of, being sections 1, 2, 3, 4, 7, 8, that part of section 10 not included in the Public Lot, 13, 14, 15, 16, 17, 19, 20, 21, 22, 23, the south part of section 24, 25, 26, 27, 28, 29, 30, 31, 32, 33, 34, 35 and 36, in said township, according to a survey and plan of said grant made. made and returned to the Land Office of the State of Maine by Caleb Leavitt, in 1859. Said sections are reputed to be owned, in common and undivided, by the Sarah J. Bradley estate, et als, and contain seventeen thousand two hundred thirty-six acres. more or less.	One hundred eighty dollars and ninety-eight cents	180.95

- T. NO. 2, R. 3, N. B. K. P., (Soldier Town), part of, being lots 1 to 58, inclusive, with the exception of lot 32, a Public Lot, also lots 65, 67, 69, 70, 71, S1 and 93, according to a survey and plan of said township made and returned to the Land Office of the State of Maine by John Webber, in 1833. Said lots are reputed to be owned by Haines & Soper and contain thirteen thousand one hundred fifty-nine acres. more or less.......
- T. NO. 2, R. 3, N. B. K. P.; (Soldier Town), part of, being lots 59, 60, 72, 83, 84, 94, 95, 96, 105, 107, 108, 115, 116, 117, 118, 119, 120, 128, 129, 130, 131 and 132, according to a survey and plan of said township made and returned to the Land Office of the State of Maine by John Webber, in 1833. Said lots are reputed to be owned by F. W. Goodwin, et als, and contain four thousand three hundred ninety-three acres, more or less-------

- One hundred thirty-eight dollars and seventeen cents----138 17 Eighty-eight dollars and twenty-three cents 83 23 -384 46 13 Forty-six dollars and thirteen cents_____ 2 10 Two dollars and ten cents Two dollars and three cents_____ 2 03 2 10 Two dollars and ten cents_____

砌

SOMERSET COUNTY WILD LANDS-Continued.

Townships.	Tax.	
T. NO. 3, R. 3, N. B. K. I'., (Alder Brook), part of, being the east half of said township, in common and undivided, according to a survey and plan of said township made and returned to the Land Office of the State of Maine by D. Barker, in 1844. Said east half is reputed to be owned by John Cassidy, et al, and contains, exclusive of Public Lot, ten thousand nine hundred sixty acres, more or less	One hundred thirty-nine dollars and seventy-four cents	139 74
T. NO. 3, R. 3, N. B. K. P., (Alder Brook), part of, being the west half of said township, in common and undivided, according to a survey and plan of said township made and returned to the Land Office of the State of Maine by D. Barker, in 1844. Said west half is reputed to be owned by John Cassidy, et al, and contains, exclusive of Public Lot, eleven thousand six hundred eighty acres, more or less	One hundred forty-eight dollars and ninety-two cents	148 92
T. NO. 4, R. 3, N. B. K. P., (Bald Mountain), in common and un- divided, according to a survey and plan of said township made and returned to the Land Office of the State of Maine by John Neal, et al, in 1811-12. Said township is reputed to be owned by the H. F. Eaton heirs, et als. and contains, exclusive of Public Lot, twenty-two thousand forty acres, more or less	w Two hundred thirty-one dollars and forty-two cents	231 42
T. NO. 5, R. 3. N. B. K. P., (Sandy Bay), being the entire town- ship with the exception of lots 1, range 4; 4, 5 and 6, range 9; 4, 5, 6 and 7, range 10; 4, 5 and 6, range 11; 5 and 6, range 12; also a lot in the extreme northwest corner of sald township on the Canada road. Said township, with the exceptions noted, is reputed to be owned by the estate of J. Manchester Haynes and contains, exclusive of Public Lot, fifteen thousand seven hundred twenty-three acres, more or less	Two hundred thirty-five dollars and eighty-four cents	235 84
T. NO. 5, R. 3, N. B. K. P., (Sandy Bay), part of, being lot 1, range 4, in said township. Said lot contains one hundred acres, more or less	One dollar and fifty cents	1 50

œ

T. NO. 5, R. 3, N. B. K. P., (Sandy Bay), part of, being lot 4, range 9, in said township. Said lot contains one hundred acres, more or less
T. NO. 5, R. 3, N. B. K. P., (Sandy Bay), part of, being lot 5, range 9, in said township. Said lot contains one hundred acres, more or less
T. NO. 5, R. 3, N. B. K. P., (Sandy Bay), part of, being lot 6, range 9, in said township. Said lot contains one hundred acres, more or less
T. NO. 5, R. 3, N. B. K. P., (Sandy Bay), part of, being lot 4, range 10, in said township. Said lot contains one hundred acres, more or less
T. NO. 5, R. 3, N. B. K. P., (Sandy Bay), part of, being lot 5, range 10, in said township. Said lot contains one hundred acres, more or less
T. NO. 5, R. 3, N. B. K. P., (Sandy Bay), part of, being lot 6, range 10, in said township. Said lot contains one hundred acres, more or less
T. NO. 5, R. 3, N. B. K. P., (Sandy Bay), part of, being lot 7, range 10, in said township. Said lot contains one hundred acres, more or less
T. NO. 5, R. 3, N. B. K. P., (Sandy Bay), part of, being lot 4, range 11, in said township. Said lot contains one hundred acres, more or less
T. NO. 5, R. 3, N. B. K. P., (Sandy Bay), part of, being lot 5, range 11, in said township. Said lot contains one hundred acres, more or less
T. NO. 5, R. 3, N. B. K. P., (Sandy Bay), part of, being lot 6, range 11, in said township. Said lot contains one hundred acres, more or less
T. NO. 5, R. 3, N. B. K. P., (Sandy Bay), part of, being lot 5, range 12, in said township. Said lot contains one hundred acres, more or less

One dollar and fifty cents	1 50
One dollar and fifty cents	1 50
One dollar and fifty cents	1 50
One dollar and fifty cents	1 50
One dollar and fifty cents	1 50
One dollar and fifty cents	1 50
One dollar and fifty cents	1 50
One dollar and fifty cents	1 50
One dollar and fifty cents	1 50
One dollar and fifty cents	1 50
One dollar and fifty cents	1 50

SOMERSET COUNTY WILD LANDS-Continued.

.

Townships.	Tax.	
NO. 5, R. 3, N. B. K. P., (Sandy Bay), part of, being lot 6, range 12, in said township. Said lot contains one hundred acres, more or less	One dollar and fifty cents	1 50
. NO. 5, R. 3, N. B. K. P., (Sandy Bay), part of, being a lot in the extreme northwest corner of said township, on the Canada road. Said lot contains eighty-eight acres, more or less		1 32
EBOOMOOK, so called, in the fourth range, N. B. K. P., accord- ing to a survey and plan of said township made and returned to the Land Office of the State of Maine by Charles Hayden, in 1815. Said township is reputed to be owned by the Great northern Paper Co., and contains, exclusive of Public Lot,	One dollar and thirty-two cents	1.52
twenty-two thousand forty acres, more or less	One hundred ninety-eight dollars and thirty-five cents	
two thousand forty acres, more or less	Two hundred sixty-four dollars and forty-seven cents	264 47
acres, more or less	Three hundred thirty dollars	3 3 0 0 0

- T. NO. 3, R. 4, N. B. K. P., (Hammond), in common and undivided, according to a survey and plan of said township made and returned to the Land Office of the State of Maine by John Neal, et al. in 1811-12. Said township is reputed to be owned by John Cassidy, et als, and contains, exclusive of Public Lot, twentytwo thousand forty acres, more or less.....
- T. NO. 4, R. 4, N. B. K. P., (Prentiss), according to a survey and plan of said township made and returned to the Land Office of the State of Maine by John Neal, et al, in 1811-12. Said township is reputed to be owned by the Great Northern Paper Co., and contains, exclusive of Public Lot, seventeen thousand six hundred sixty-one acres, more or less......
- T. NO. 5, R. 4, N. B. K. P. Said township is reputed to be owned by Charles W. Mullen and contains three thousand six hundred acres, more or less
- T. NO. 3, R. 5, N. B. K. P., (Dole Brook), in common and undivided, according to a survey and plan of said township made and returned to the Land Office of the State of Maine by John Neal, et al. in ISII-12. Said township is reputed to be owned by the Great Northern Paper Co., et al. and contains, exclusive of Public Lot, twenty-two thousand forty acres, more or less.....
- T. NO. 4. R. 5. N. B. K. P., in common and undivided, according to a survey and plan of said township made and returned to the Land Office of the State of Maine by Jobn Neal, et al, in ISII-12. Said township is reputed to be owned by Charles R. Holden, et als, and contains, exclusive of Public Lot, fifteen thousand four hundred ninety-two acres, more or less......
- T. NO. 4, R. 16, W. E. L. S., (Elm Stream), in common and undivided, according to a survey and plan of said township made and returned to the Land Office of the State of Maine by Zeblon Bradley, et al, in 1933. Said township is reputed to be owned by John Cassidy, et als, and contains, exclusive of Public Lot, seventeen thousand two hundred nineteen acres, more or less ______

STATE TAX.

Т

SOMERSET COUNTY WILD LANDS-Continued.

Townships.	Tax.	
T. NO. 5, R. 16, W. E. L. S., part of, being the east half of said township, in common and undivided, according to a survey and plan of said township made and returned to the Land Office of the State of Maine by Daniel Barker, in 1862. Said east half is reputed to be owned by the Great Northern Paper Co., et als, and contains, exclusive of Public Lot, ten thousand eight hundred thirty-three acres, more or less	One hundred five dollars and sixty-two cents	105 62
T. NO. 5, R. 16, W. E. L. S., part of, being the west half of said township, in common and undivided, according to a survey and plan of said township made and returned to the Land Office of the State of Maine by Daniel Barker, in 1862. Said west half is reputed to be owned by the estate of George and the heirs of I. Stetson and contains, exclusive of Public Lot, ten thousand eight hundred thirty-two acres, more or less	One hundred five dollars and sixty-one cents	105 6 1
T. NO. 6, R. 16, W. E. L. S., part of, being the southeast quarter of said township, in common and undivided, according to a survey and plan of said township made and returned to the Land Office of the State of Maine by Daniel Barker, in 1862. Said quarter is reputed to be owned by Charles W. Mullen, et als, and contains, exclusive of Public Lot, five thousand seven hundred twenty-three acres, more or less	Fifty-one dollars and fifty-one cents	51 51
T. NO. 6, R. 16, W. E. L. S., part of, being the west half and the northeast quarter, in common and undivided, according to a survey and plan of said township made and neturned to the Land Office of the State of Maine by Daniel Barker, in 1862. Said west half and northeast quarter are reputed to be owned by the estate of George and heirs of I. Stetson, et als, and contain, exclusive of Public Lot, seventeen thousand one hun- dred seventy acres, more or less	One hundred sixty-seven dollars and forty-one cents	167 41

T. NO. 7, R. 16, W. E. L. S., in common and undivided, according to a survey and plan of said township made and returned to the Land Office of the State of Maine by William P. Parrott, in 1841. Said township is reputed to be owned by the S. H. Blake estate, et als, and contains, exclusive of Public Lot, twenty-three thousand seven hundred forty-five acres, more or less	Two hundred thirteen dollars and seventy-one cents	213 71
T. NO. 8, R. 16, W. E. L. S., according to a survey and plan of said township made and returned to the Land Office of the State of Maine by William P. Parrott, in 1841. Said township is reputed to be owned by the S. H. Blake estate and contains, exclusive of Public Lot, twenty-three thousand one hundred eighteen acres, more or less	Two hundred eight dollars and six cents	205 06
T. NO. 9, R. 16, W. E. L. S., according to a survey and plan of said township made and returned to the Land Office of the State of Maine by Isaac S. Small, et al, in 1850. Said township is re- puted to be owned by the estate of George and heirs of I. Stet- son and contains, exclusive of Public Lot, twenty-three thou- sand five hundred forty-two acres, more or less	Two hundred eleven dollars and eighty-eight cents	211 88
T. NO. 10, R. 16, W. E. L. S., in common and undivided, according to a survey and plan of said township made and returned to the Land Office of the State of Maine by Isaac S. Small, et al, in 1850. Said township is reputed to be owned by D. Pingree, et als, and contains exclusive of Public Lot, twenty-two thou- sand three hundred sixty-six acres, more or less	Two hundred one dollars and twenty-nine cents	201 29
T. NO. 4, R. 17, W. E. L. S., according to a survey and plan of said township made and returned to the Land Office of the State of Maine by Zebulon Bradley, et al, in 1933. Said township is reputed to be owned by the Great Northern Paper Co., and contains, exclusive of Public Lot, twenty-two thousand four hundred sixty-five acres, more or less	Two hundred sixty-nine dollars and fifty-eight cents	269 58
T. NO. 5, R. 17, W. E. L. S., in common and undivided, according to a survey and plan of said township made and returned to the Land Office of the State of Maine by Daniel Barker, in 1862. Said township is reputed to be owned by the Great North- ern Paper Co., et als, and contains, exclusive of Public Lot, twenty-one thousand fifty-six acres, more or less	Two hundred twenty-one dollars and eight cents	221 08

٠

1067 Chap. 445

SOMERSET COUNTY WILD LANDS-Continued.

4

Townships.	Tax.	
T. NO. 6, R. 17, W. E. L. S., part of, being the north half of said township, according to a survey and plan of said township made and returned to the Land Office of the State of Maine by Daniel Barker, in 1982. Said north half is reputed to be owned by the Great Northern Paper Co., and contains, exclusive of Public Lot, eleven thousand two hundred forty-one acres, more or less	One hundred one dollars and seventeen cents	101 17
T. NO. 6. R. 17. W. E. L. S., part of, being the south half of said township, in common and undivided, with the exception of a 1.545-acre tract of land lying in the northeast part of said south half, according to a survey and plan of said township made and returned to the Land Office of the State of Maine by Daniel Barker, in 1862. Said south half is reputed to be owned by A. A. & E. C. Burleigh, et als, and contains, exclusive of Fublic Lot, nine thousand six hundred ninety-six acres, more or less	One hundred one dollars and eighty-one cents	101 51
T. NO. 6. R. 17. W. E. L. S., part of, being a tract of land lying in the northeast part of the south half of said township, accord- ing to a survey and plan of said township made and returned to the Land Office of the State of Maine by Daniel Barker, in 1862. Said tract is reputed to be owned by the Great Northern Paper Co., and contains one thousand five hundred forty-five acres, more or less	Sixteen dollars and twenty-two cents	16 22
T. NO. 7, R. 17, W. E. L. S., in common and undivided, according to a survey and plan of said township made and returned to the Land Office of the State of Maine by Isaac S. Small, et al, in 1850. Said township is reputed to be owned by the H. E. Prentiss estate, et als, and contains, exclusive of Public Lot, twenty-two thousand eight hundred sixty-six acres, more or less	Two hundred seventy-four dollars and forty cents	274 40

		1,
T. NO. S, R. 17, W. E. L. S., according to a survey and plan of said township made and returned to the Land Office of the State of Maine by Isaac S. Small, et al, in 1850. Said township is re- puted to be owned by the estate of George and heirs of 1. Stet- son and contains, exclusive of Public Lot, twenty-one thousand one hundred sixty-five acres, more or less-	One hundred ninety dollars and forty-eight cents	190 48
T. NO. 9, R. 17, W. E. L. S., in common and undivided, according to a survey and plan of said township made and returned to the Land Office of the State of Maine by Isaac S. Small, et al, in 1850. Said township is reputed to be owned by the H. F. Eaton estate, et als, and contains, exclusive of Public Lot, twenty-three thousand two hundred ninety-six acres, more or less	One hundred ninety-two dollars and twenty cents	192 20
T. NO. 10, R. 17, W. E. L. S., (Big 10), part of, being the entire town- ship, with the exception of a tract of land three miles square in the southeast corner of said township, as surveyed and set off from said township by W. D. Dana, in 1863, and recorded in the State of Maine Land Office. Said township, with the exception noted, was surveyed and a plan of same returned to the Land Office of the State of Maine by Isaac S. Small, et al. in 1850, and contains, with the exception noted, and exclusive of Public Lot, twenty-six thousand five hundred ninety-six acres, more or less	Two hundred nineteen dollars and forty-five cents	219 45
T. NO. 10, R. 17, W. E. L. S. (Big 10), part of, being a tract of land known as the Waterville College Grant, three miles square in the southeast corner of said township, according to a survey and plan of said tract made and returned to the Land Office of the State of Maine by W. D. Dana, in 1863. Said tract is reputed to be owned by Rosalie Waterman and contains five thousand seven hundred sixty acres, more or less	i Fifty-one dollars and eighty-five cents	51 85
T. NO. 4, R. 15, W. E. L. S., (Comstock), according to a survey and plan of said township made and returned to the Land Office of the State of Maine by Zebulon Bradley, et al, in 1833. Said township is reputed to be owned by the Great Northern Paper Co., and contains, exclusive of Public Lot, twenty-six thousand three hundred seventy-nine acres, more or less	Three hundred sixteen dollars and fifty-five cents	316 5-

.

.

SOMERSET COUNTY WILD LANDS-Concluded.

Townships.	Tax.	
T. NO. 5, R. 18, W. E. L. S., according to a survey and plan of said township made and returned to the Land Office of the State of Maine by Isaac S. Small, et al. in 1850. Said township is re- puted to be owned by the Great Northern Paper Co., and con- tains, exclusive of Public Lot, twenty-one thousand three hun- dred fifty-five acres, more or less	Two hundred eight dollars and twenty-four cents	208 24
T. NO. 6, R. 18, W. E. L. S., in common and undivided, according to a survey and plan of said township made and returned to the Land Office of the State of Maine by Isaac S. Small, et al, in 1850. Said township is reputed to be owned by Charles W. Mullen, et als, and contains, exclusive of Public Lot, twenty- two thousand six hundred ninety-one acres, more or less	Two hundred thirty-eight dollars and thirty cents	238 30
T. NO. 7, R. 13, W. E. L. S., in common and undivided, according to a survey and plan of said township made and returned to the Land Office of the State of Maine by Isaac S. Small, in 1850. Said township is reputed to be owned by James Adams, et als, and contains, exclusive of Public Lot, twenty-three thousand three hundred forty-three acres, more or less	Two hundred twenty-seven dollars and sixty cents	227 60
T. NO. 8, R. 18, W. E. L. S., in common and undivided, according to a survey and plan of said township made and returned to the Land Office of the State of Maine by Isaac S. Small, et al, in 1854. Said township is reputed to be owned by the American Realty Co., et al, and contains, exclusive of Public Lot, twenty- two thousand eight hundred eighty-three acres, more or less	One hundred eighty-eight dollars and seventy-eight cents	188 78
I. NO. 9, R. 13, W. E. L. S., in common and undivided, according to a survey and plan of said township made and returned to the Land Office of the State of Maine by Isaac S. Small, in 1850. Said township is reputed to be owned by the American Realty Co., et als, and contains, exclusive of Public Lot, fourteen thou- said nine hundred fifty-three acres, more or less	One hundred twelve dollars and fifteen cents	112 15

T. NO. 5, R. 19, W. E. L. S., in common and undivided, according to a survey and plan of said township made and returned to the Land Office of the State of Maine by Isaac S. Small, in 1350. Said township is reputed to be owned by the Great Northern Paper Co., et als, and contains, exclusive of Public Lot, fifteen thousand nine hundred seventy-four acres, more or less	One hundred fifty-five dollars and seventy-five cents	155 75
T. NO. 6, R. 19, W. E. L. S., (Big 6), according to a survey and plan of said township made and returned to the Land Office of the State of Maine by Isaac S. Small, et al, in 1850. Said township is reputed to be owned by G. F. Underwood and contains, ex- clusive of Public Lot, twenty-five thousand eight hundred sev- enty-nine acres, more or less	Two hundred thirty-two dollars and ninety-one cents	232 91
T. NO. 7, R. 19, W. E. L. S., according to a survey and plan of said township made and returned to the Land Office of the State of Maine by Isaac S. Small, in 1850. Said township is reputed to be owned by the S. H. Blake estate and contains, exclusive of Public Lot, twenty-three thousand one hundred ninety-five acres, more or less	Two hundred eight dollars and seventy-five cents	208 7 5
T. NO. 3, R. 19, W. E. L. S., in common and undivided, according to a survey and plan of said township made and returned to the Land Office of the State of Maine by Isaac S. Small, et al, in 1850. Said township is reputed to be owned by S. R. Prentiss, et als, and contains, exclusive of Public Lot, ten thousand two hundred ninety-three acres, more or less	Ninety-two dollars and sixty-four cents	9 2 64
T. NO. 5, R. 20, W. E. L. S., according to a survey and plan of said township made and returned to the Land Office of the State of Maine by Isaac S. Small, in 1850. Said township is reputed to be owned by the Great Northern Paper Co., and contains, ex- clusive of Public Lot, twenty thousand nine hundred sixty acres, more or less	One hundred eighty-eight dollars and sixty-four cents	188 64
Total	Twenty-one thousand five hundred seventy-one dollars and six cents	\$21,571 06

.

.

•

STATE TAX.

tj.

.

9

12

STATE TAX.

Townships.	Tax.	ð
No. 2, R. 3, B. K. P., E. K. R.	Six dollars and ninety cents	\$6 90
No. 2, R. 4, B. K. P., E. K. R.	Ten dollars and fifteen cents	10 15
No. 1, R. 5, B. K. P., E. K. R.	Sixteen dollars and sixty cents	16 60
No. 2, R. 5, B. K. P., E. K. R.	Thirteen dollars	13 00
No. 1, R. 6, B. K. P., E. K. R	Six dollars and forty cents	6 40
No. 2, R. 3, B. K. P., W. K. R.	Eight dollars and sixty-seven cents	8 67
No. 1, R. 4, B. K. P., W. K. R.	Ten dollars and sixty cents	10 GC
No. 2, R. 4, B. K. P., W. K. R.	Eight dollars and sixty-six cents	8 63
No. 3, R. 4, B. K. P., W. K. R.	Nine dollars and forty-two cents	9 42
No. 2, R. 5, B, K. P., W. K. R.	Nine dollars and thirty-six cents	936
No. 3, R. 5, B. K. P., W. K. R.	Seventeen dollars and twenty-eight cents	17 28
No. 4, R. 5, B. K. P., W. K. R.	Six dollars and fifty cents	6 50
No. 1, R. 6, B. K. P., W. K. R.	Seven dollars and sixty-five cents	7 65
No. 2, R. 6, B. K. P., W. K. R.	Eleven dollars and fifty-five cents	11 55
No. 3, R. 6, B. K. P., W. K. R.	Twelve dollars and twenty-five cents	12 25
No. 4, R. 6, B. K. P., W. K. R.	Seven dollars and twenty-two cents	7 22
No. 5, R. 6, B. K. P., W. K. R.	Ten dollars and twelve cents	10 12
No. 1, R. 7, B. K P., W. K. R.	Seven dollars and twenty-two cents	7 22

SOMERSET COUNTY PUBLIC LANDS.

No. 2, R. 7, B. K. P., W. K. R	Eleven dollars and fifty-seven cents	11 57
No. 3, R. 7, B. K. P., W. K. R.	Thirteen dollars	13 00
No. 4, R. 7, B. K. P., W. K. R	Six dollars and sixty-five cents	6 65
No. 5, R. 7, B. K. P., W. K. R	Four dollars and ninety-five cents	4 95
No. 6, R. 7, B. K. P., W. K. R.	Eight dollars and sixty-seven cents	8 67
No. 1, R. 1, N. B. K. P	Seven dollars and eighteen cents	7 18
No. 1, R. 1, N. B. K. P., Rockwood Strip	Two dollars and seventy-two cents	272
No. 2, R. 1, N. B. K. P., Rockwood Strip	Three dollars and ninety-five cents	3 95
No. 2, R. 1, N. B. K. P	Twenty-one dollars and thirty-eight cents	21 38
No. 3, R. 1, N. B. K. P	Fourteen dollars and twenty-seven cents	14 27
No. 5, R. 1, N. B. K. P	Eighteen dollars and seventy-five cents	18 75
No. 6, R. 1, N. B. K. P	Nine dollars	9 00
No. 1, R. 2, N. B. K. P	Thirteen dollars and fifty-two cents	13 52
No. 2, R. 2, N. B. K. P	Ten dollars and fifty cents	10 50
No. 3, R. 2, N. B. K. P	'Twenty dollars and eighteen cents	20 18
No. 6, R. 2, N. B. K. P	Ten dollars and fifty cents	10 50
Little W, R. 3, N. B. K. P	Three dollars and forty cents	3 40
Big W, R. 3, N. B. K. P	Six dollars and fifty cents	6 50
No. 1, R. 3, N. B. K. P	. Seven dollars and twenty-one cents	7 21
No. 2, R. 3, N. B. K. P	Eight dollars and sixty-five cents	865
No. 3, R. 3, N. B. K. P	Ten dollars and eighty cents	10 80
No. 4, R. 3, N. B. K. P	Nine dollars	9 00

*

Ø

STATE TAX.

-

Townships.	Tax.
No. 5, R. 3, N. B. K. P	Thirteen dollars
Seboomook, R. 4, N. B. K. P	Seven dollars and twenty cents
No. 1, R. 4, N. B. K. P	Ten dollars and ten cents
No. 2, R. 4, N. B. K. P	. Ten dollars and ten cents
No. 3, R. 4, N. B. K. P	Eleven dollars and fifty-five cents
No. 4, R. 4, N. B. K. P	Seven dollars and five cents
No. 5, R. 4, N. B. K. P	Two dollars and eighty-two cents
No. 3, R. 5, N. B. K. P	Ten dollars and fifty-two cents
No. 4, R. 5, N. B. K. P	Twelve dollars and sixty-five cents
No. 4, R. 16, W. E. L. S.	Six dollars and sixty-seven cents
No. 5, R. 16, W. E. L. S	Eight dollars and twenty-eight cents
No. 6, R. 16, W. E. L. S.	Eight dollars and twenty-eight cents
No. 7, R. 16, W. E. L. S	Seven dollars and fifty-two cents
No. 8, R. 16, W. E. L. S	Seven dollars and fifty-two cents
No. 9, R. 16, W. E. L. S	Seven dollars and fifty-two cents
No. 10, R. 16, W. E. L. S	Seven dollars and fifty-two cents
No. 4, R. 17, W. E. L. S	Ten dollars and fifty-five cents
No. 5, R. 17, W. E. L. S.	Nine dollars

Ø

SOMERSET COUNTY PUBLIC LANDS-Concluded.

.

STATE TAX.

1074 Снар. 445

-

13 00

7 20

10 10

10 10

11 55

7 05

2 82

10 52

12 65

6 67

8 23

8 23

7 52

7 52

7 52

752

10 55

9 00

	1	
No. 6, R. 17, W. E. L. S	Eight dollars and twenty-eight cents	8 28
No. 7, R. 17, W. E. L. S	Ten dollars and fifty-two cents	10 52
No. 8, R. 17, W. E. L. S.	Seven dollars and fifty-two cents	7 52
No. 9, R. 17, W. E. L. S	Six dollars and seventy-seven cents	6 77
No. 10, R. 17, W. E. L. S	Six dollars and seventy-seven cents	6 77
No. 4, R. 18, W. E. L. S	Ten dollars and fifty-two cents	10 52
No. 5, R. 18, W. E. L. S	Eight dollars and twenty-five cents	8 25
No. 6, R. 18, W. E. L. S	Nine dollars and two cents	9 02
No. 7, R. 18, W. E. L. S	Eight dollars and twenty-eight cents	8 28
No. 8, R. 18, W. E. L. S	Six dollars and seventy-eight cents	6 78
No. 9, R. 18, W. E. L. S.	Four dollars and eighteen cents	4 18
No. 5, R. 19, W. E. L. S	Six dollars and ten cents	6 10
No. 6, R. 19, W. E. L. S	Seven dollars and fifty-two cents	7 52
No. 7, R. 19, W. E. L. S	Seven dollars and fifty-two cents	7 52
No. 8, R. 19, W. E. L. S	Three dollars and seventy-seven cents	3 77
No. 5, R. 20, W. E. L. S.	Seven dollars and twenty-two cents	7 22
Total	Six hundred seventy-eight dollars and eighty-seven cents	\$678 87

-

.

STATE TAX. .

.

. .

STATE TAX.

Towns.	Τаπ.	
Belfast Belmont	Eight thousand three hundred seventy-four dollars and twenty cents Three hundred seven dollars and eighty-seven cents	\$8,374 20 307 87
Brooks	Eight hundred fourteen dollars and seventy-seven cnts	814 77
Burnham	Six hundred ninety-six dollars and seventy-one cents	696 71
Frankfort	Eight hundred ninety-five dollars and twenty-four cents	895 24
Freedom	Four hundred ninety-seven dollars and forty-seven cents	497 47
Islesborough Jackson	Two thousand seven hundred forty-one dollars and forty- nine cents	2,741 49 431 27
Knox	Five hundred seventy-three dollars and fifteen cents	573 15
Liberty	Six hundred fifteen dollars and ninety cents	615 90
Lincolnville	Nine hundred twenty-six dollars and seventy-two cents	926 72
Monroe	Eight hundred fifty-seven dollars and eighty cents	857 80
Montville	Nine hundred twenty dollars	920 00
Morrill	Three hundred sixty-nine dollars and ninety-one cents	369 91
Northport	Nine hundred ninety-five dollars and ninety-two cents	995 92
Palermo	Six hundred thirty-three dollars and six cents	633 06
Prospect	Five hundred twenty dollars and forty-eight cents	520 4S
Searsport	Two thousand ninety-two dollars and fifty-three cents	2,092 53

WALDO COUNTY.

Searsmont
Stockton Springs
Swanville
Thorndike
Troy
Unity
Waldo
Winterport
Total

.

•

Nine hundred ninety dollars and eighty-seven cents	990 87
One thousand four hundred thirty-four dollars and sev- enty-one cents Four hundred fifty-seven dollars and two cents	1,434 71 457 02
Six hundred forty-three dollars and forty-two cents	643 42
Eight hundred fifteen dollars and thirty-three cents	815 33
One thousand nine dollars and seventy-six cents	1,009 76
Four hundred thirty-four dollars and fifty cents	434 50
One thousand six hundred ninety-six dollars and ninety- nine cents	1,696 99
Thirty thousand seven hundred forty-seven dollars and nine cents	\$30,747 09

.

CHAP. 1078 44

Ċ.

Towns. Tax. Addison Five hundred eighty-one dollars and thirteen cents_____ \$581 13 Alexander One hundred seventy-seven dollars and fifty-seven cents ... 177 57 Baileyville Seven hundred one dollars and twenty-four cents_____ 701 24 Baring Three hundred fifteen dollars and thirty-nine cents_____ 315 39 Beddington Ninety-three dollars and fourteen cents_____ 93 14 Brookton _____ 192 33 One hundred ninety-two dollars and thirty-three cents_-Seven thousand nine hundred eight dollars and forty-nine Calais 7,908 49 cents One hundred sixty dollars and eighty cents_____ 160 80 Centerville 242 9 Charlotte Two hundred forty-two dollars and ninety-nine cents____ Cherryfield _____ One thousand three hundred eighty-six dollars and thirty 1,386 39 nine cents _____ Columbia Three hundred nineteen dollars and twenty-four cents 319 24 Columbia Falls Four hundred fifteen dollars and five cents_____ 415 05 Cooper One hundred sixty-two dollars and five cents_____ 162 04: Crawford _____ One hundred two dollars and thirty-two cents_____ 102 32 Cutler Two hundred sixty-six dollars and thirty cents_____ 266 30 Danforth Seven hundred twenty-five dollars and sixty-one cents ... 725 61 Deblois Sixty-five dollars and thirty-nine cents Dennysville Four hundred forty-nine dollars and forty-six cents 449 46

WASHINGTON COUNTY.

STATE

TAX.

65 39

East Machias	One thousand two hundred forty-nine dollars and one cent	1 840 01
Eastport	Four thousand nine hundred eighty-seven dollars and	1,249 01
Edmunds	seven cents Two hundred eighty dollars and thirty-one cents	4,987 07 280 31
Forest City	Thirty-seven dollars and twenty cents	37 20
Harrington	Seven hundred five dollars and fifteen cents	705 15
Jonesborough	Three hundred twenty-three dollars and twenty-one cents	32 3 2 1
Jonesport	One thousand four hundred seventy-one dollars and nine	1 171 00
Lubec	cents Two thousand six hundred seventy-six dollars and eighty-	1,471 09
Machias	three cents Two thousand five hundred forty-eight dollars and twen-	2,676 S3
Machiasport	ty-nine cents Five hundred fifty-one dollars and thirty-five cents	2,548 29 551 35
Marion	One hundred eleven dollars and six cents	111 06
Marshfield	One hundred eighty-four dollars and forty-nine cents	184 49
Meddybemps	Eighty-nine dollars and sixty-eight cents	89 6 8
Milbridge	One thousand three hundred twenty-seven dollars and	
Northfield	eighty-eight cents One hundred twenty-nine dollars and fifty-four cents	1,327 88 129 54
Pembroke	One thousand twenty-five dollars and fifty-eight cents	1,025 58
Perry	Five hundred forty-nine dollars and ninety cents	549 90
Princeton	Seven hundred seventy-seven dollars and fifty-three cents	777 53
Robbinston	Four hundred forty-seven dollars and ninety-one cents	447 91
Roque Bluffs	Nincty-three dollars and twenty cents	93 20
Steuben	Five hundred forty-two dollars and forty-four cents	542 44
Talmadge	One hundred seventy-seven dollars and forty-one cents	177 41

.

•

÷

STATE TAX.

WASHINGTON COUNTY-Concluded.

Towns.	Tax.	
Topsfield	Two hundred eighty-eight dollars and thirty cents	288 30
Trescott	One hundred seventy-nine dollars and thirty-one cents	179 31
Vanceboro	Four hundred eighty-four dollars and sixty-five cents	484 6
Waite	Seventy-four dollars and sixty-two cents	74 6
Wesley	One hundred thirty-nine dollars and forty-six cents	189-46
Whiting	Three hundred three dollars and forty-six cents	303 46
Whitneyville	One hundred sixty-six dollars and four cents	166 0 ;
Total	Thirty-six thousand one hundred eighty-six dollars and eighty-six cents	\$36, 186 8 6

Townships.	Tax.	
C. NO. 18, EAST DIVISION, part of, being the entire township with the exception of lots 120 and 122, according to a survey and plan of said township made by James Peters, in 1799, and recorded in the Washington County Registry of Deeds. Said township, with the exceptions noted, is reputed to be owned by J. T. Giles and contains, exclusive of Public Lot, twenty- one thousand seven hundred sixty acres, more or less	One hundred fourteen dollars and twenty-four cents	° \$114 24
C. NO. 18, EAST DIVISION, part of, being lot 120, according to a survey and plan of said township made by H. K. Taylor. Said lot is reputed to be owned by the Fred Ellsmore estate and contains one hundred sixty acres, more or less	Eighty-four cents	84
F. NO. 18, EAST DIVISION, part of, being lot 122, according to a survey and plan of said township made by H. K. Taylor. Said lot is reputed to be owned by F. O. Ellsmore and contains one hundred sixty acres, more or less	Eighty-four cents	84
P. NO. 19, EAST DIVISION, in common and undivided, according to a survey and plan of said township made and returned to the Land Office of the Commonwealth of Massachusetts by Rufus Putnam, in 1786. Said township is reputed to be owned by George E. Burrall, et als, and contains, exclusive of Public Lot, twenty-two thousand eighty acres, more or less	One hundred forty-nine dollars and four cents	149 04
F. NO. 26, EAST DIVISION, in common and undivided, according to a survey and plan of said township made by H. K. Taylor. Said township is reputed to be owned by E. J. Murch, et als, and contains, exclusive of Public Lot, twenty-one thousand seven hundred sixty acres, more or less	One hundred ninety-five dollars and eighty-four cents	195 8 4

WASHINGTON COUNTY WILD LANDS.

STATE TAX.

||


WASHINGTON COUNTY WILD LANDS-Continued.

.

Townships.	Tax.	
T. NO. 27, EAST DIVISION, part of, in common and undivided, being lots 1, 2, 3, 4, 5, 6, 7, 8, 9, 10, 11, 12, 13, 14, 15, 16, 17, 18, 19, 20, 21, 22, 23, 24, 25, 26, 27, 28, 29, 30, 31, 32, 33, 34, 35, 36, 42, 43, 44 and 45, in the south part of said township, according to a sur- vey and plan of said township made by John Gardner and Addison Dodge, in 1835. Said lots are reputed to be owned by Mrs. E. B. Talbot, et al, and contain six thousand four hun- dred acres, more or less.	Sixty-seven dollars and twenty cents	67 20
T. NO. 27, EAST DIVISION, part of, being lots 37, 33, 39, 40, 41, 46, 47, 48, 49, 50, 51, 52, 53, 54, 55, 56, 57, 58, 61, 62, 63, 64, 65, 66, 67, 68, 69, 70, 71, 72, 73, 74, 75, 76, 77, 78, 79, 80, 81, 82, 83, 88, 89, 90, and all the land lying between the north line of lots 89 and 90 and the shore of Big Lake; also lot 1 in the tier of lots lying west of Big Lake, in the northwest part of said township, according to a survey and plan of said township made by John Gardner and Addison Dodge, in 1835. Said lots are reputed to be owned by H. F. Eaton & Sons and contain eight thousand four hundred forty acres, more or less	Eighty-eight dollars and sixty-two cents	88 62
T. NO 27. EAST DIVISION, part of, being lots 2, 3, 4, 5 and 6, in the north part of said township and lying west of Big Lake, according to a survey and plan of said township made by John Gardner and Addison Dodge, in 1835. Said lots are reputed to be owned by Edward L. Pickard and contain three thousand eight hundred acres, more or less	Thirty-nine dollars and ninety cents	39 90
T. NO. 18, MIDDLE DIVISION, according to a survey and plan of said township made and returned to the Land Office of the Commonwealth of Massachusetts by Rufus Putnam, in 1786. Said township is reputed to be owned by Joseph A. Coffin and contains, exclusive of Public Lot, twenty-two thousand eighty acres, more or less	Ninety-nine dollars and thirty-six cents	99 36

т.	NO. 19, MIDDLE DIVISION, part of, being a strip of land in
	the southeast guarter of said township, bounded and described
	as follows: On the east by the west line of the town of Center-
	ville; on the north, west and south by land said to be owned
	by E. P. Grimes. Said strip is reputed to be owned by W. P.
	Magee and contains two hundred thirty-three acres, more or
	less

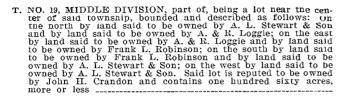
- T. NO. 19, MIDDLE DIVISION, part of, being a tract of land in the southeast guarter of said township, bounded and described as follows: On the north, east and south by land said to be owned by E. P. Grimes; on the west by land said to be owned by Frank L. Robinson. Said tract is reputed to be owned by Bailey & Curtis and contains one hundred ninety acres, more or less




STATE
TAX

WASHINGTON COUNTY WILD LANDS-Continued.

Tax. Townships. T. NO. 19, MIDDLE DIVISION, part of, being a tract of land in the southeast part of said township, bounded and described as follows: Beginning on the north line of Columbia Falls on the east line of land said to be owned by A. L. Stewart & Son; thence north along said Stewart's line to the south line of land said to be owned by John H. Crandon; thence east along the south line of Crandon to the east line of said Crandon; thence north along said east line to the Commissioner's line, so called, north along said east line to the Commissioner's line, So called, said line being the south line of land said to be owned by A. & R. Loggie; thence east along said south line to the west line of land said to be owned by E. P. Grimes; thence south along the west line of said E. P. Grimes, Balley & Curtis and E. P. Grimes, to the north line of land said to be owned by E. W. Bailey; thence west along the north line of said Bailey and along the north line of A. W. Tabbutt to the east line of the town of Columbia Falls; thence north along the said east line to the north line of Columbia Falls; thence west along said north line to the point begun at. Said described tract is re-puted to be owned by Frank L. Robinson and contains, exclusive of Public Lot, two thousand seven hundred thirty-two acres, more or less Sixteen dollars and seventy-six cents_____ 16 76 T. NO. 19, MIDDLE DIVISION, part of, being a lot in the south-east quarter of said township, bounded and described as fol-lows: On the north by land said to be owned by Frank L. Robinson; on the east by land said to be owned by Link h. Grimes; on the south by the north line of the town of Colum-bia Falls; on the west by land said to be owned by A. W. Tabbutt. Said land is reputed to be owned by E. W. Bailey and contains one hundred sixty acres, more or less..... One dollar and eight cents_____ 1 08



T. NO. 19, MIDDLE DIVISION, part of, being a tract of land in the west part of said township, bounded and described as follows: Beginning at the southeast corner of township No. 18, M. D.; thence north along the east line of said T. No. 18, M. D. to the south line of land said to be owned by John Magee. et als: thence east along said south line, one mile, more or less; thence north along the east line of said Magee one mile, more or less: thence west along the north line of said Magee one or less, there west along the north line of said mige one mile, more or less, to the east line of T. No. 18, M. D.; thence north along said east line of T. No. 18, M. D., to the south line of land said to be owned by Frank Tabbutt; thence east along said south line of Tabbutt one mile, more or less; thence north said south line of Tabbutt one mile, more or less; thence horth along the east line of Tabbutt one mile, more or less; thence northeasterly to the north line of said T. No. 19, M. D.; thence east along said north line of the township to the center line of the township; thence south along the center line of said town-ship to the north line of the Public Lot in the north half of said township; thence west along the north line of said Public Lot to the west line of said Public Lot; thence south along the west line of said Public Lot to the south line of said Public Lot; thence east along said south line of said Public Lot to the center line of said township; thence south along said center line to the north line of land said to be owned by John Crandon: thence by way of the north, west and south lines of said Crandon land to the west line of land said to be owned by Frank L. Robinson; thence south along said Robinson's line to the north line of the town of Columbia Falls; thence along the lines between said T. No. 19, M. D., and the towns of Columbia Falls and Columbia, to the point begun at. Said described tract is reputed to be owned by A. L. Stewart & Son and contains four thousand six hundred sixty-seven acres, more or less



STATE TAX.

11

.

Townships.	Tax.	
F. NO. 19, MIDDLE DIVISION, part of, being a section of land about one mile square in the southwest quarter of said town ship, bounded and described as follows: On the north, east and south by land said to be owned by A. L. Stewart & Son; on the west by the east line of T. No. 18, Middle Division. Said described land is reputed to be owned by John Magee and con tains six hundred forty acres, more or less	Two dollars and eighty-eight cents	2 88
T. NO. 19, MIDDLE DIVISION, part of, being a tract of land in the northwest quarter of said township, bounded and described as follows: On the north by the south line of T. No. 25, Middle Division; on the east and south by land said to be owned by A. L. Stewart & Son; on the west by the east line of T. No. 18 Middle Division. Said land is reputed to be owned by Frank P. Tabbutt and contains sixteen hundred acres, more or less	Seven dollars and twenty cents	7 20
T. NO. 19. MIDDLE DIVISION, part of, being a tract of land in the northeast part of said township, bounded and described as follows: Beginning at the southeast corner of T. No. 25, M. D.: thence south along the west line of the town of Northfield to the north line of land said to be owned by E. P. Grimes; thence west along the north line of land said to be owned by said Grimes, and along the north line of land said to be owned by Frank L. Robinson to the east line of land said to be owned by John H. Crandon; thence north along the east line of said Crandon to the orth line of said Crandon; thence west along the north line of said Crandon to the center line of said town- ship; thence north along the center line of said town- ship; thence the Public Lot that lies in the north line of the South line of the Public Lot that lies in the north line of the Buth Lot to the center line of said township; thence north along the center line of said township; thence north along the center line of said township; thence of the South line of said township to the south line of T. No. 25, M. D.: thence east along said south line to the point begun at. Said described land is reputed to be owned		
by A. & R. Loggie and contains six thousand seven hundred sixty acres, more or less	Thirty dollars and forty-two cents	30 42

WASHINGTON COUNTY WILD LANDS-Continued.

1. NO. 24, MIDDLE DIVISION, with the exception of section 26, the northwest quarters of sections 23 and 29 and the northeast and southwest quarters of section 9, according to a survey and plan of said township made by H. R. Taylor. Said township, with the exceptions noted, is reputed to be owned by A. & R. Loggie and contains, exclusive of Public Lot, twenty thousand eight hundred acres, more or less	One hundred twenty-four dollars and eighty cents	124 80
T. NO. 24, MIDDLE DIVISION, part of, being section 26 in said township, the northwest quarters of sections 23 and 29 and the northeast quarter of section 9 in said township, according to a survey and plan of said township made by H. R. Taylor. Said described lots are reputed to be owned by E. I. White and contain one thousand one hundred twenty acres, more or less	Six dollars and seventy-two cents	6 72
T. NO. 24, MIDDLE DIVISION, part of, being the southwest qua- ter of section 9 in said township, according to a survey and plan of said township made by H. R. Taylor. Said lot is re- puted to be owned by the W. F. Jackson estate and contains one hundred sixty acres, more or less	Ninety-six cents	96
T. NO. 25, MIDDLE DIVISION, in common and undivided, accord- ing to a survey and plan of said township made by H. R. Tay- lor. Said township is reputed to be owned by Charles E. Oak, et als, and contains, exclusive of Public Lot, twenty thousand eight hundred acres, more or less	One hundred forty dollars and forty cents	140 40
T. NO. 29, MIDDLE DIVISION, (Devereaux), in common and un- divided, according to a survey and plan of said township made and returned to the Land Office of the Commonwealth of Mas- sachusetts by Rufus Putnam, in 1786. Said township is reputed to be owned by G. R. Campbell & Co., et als, and contains, exclusive of Public Lot, twenty-two thousand eighty acres, more or less	One hundred eighty-two dollars and sixteen cents	18 2 1 6
T. NO. 30, MIDDLE DIVISION, part of, being sections 1, 2, 3, 4, 7, 8, 9, 10, 11, 12, 13, 14, south half of 15, south half of 16, 17, 18, 20, 21, north half of 22, 23, 24, 27, 28, 29, 30, 33, 34, 35 and 36, according to a survey and plan of said township made by H. R. Taylor. Said sections are reputed to be owned by the Machias Lunber Co., and contain seventeen thousand six hundred acres.		
more or less	One hundred forty-five dollars and twenty cents	145 20

~~

Townships.	Tax.	
2. NO. 30, MIDDLE DIVISION, part of, being sections 5 and 6 in said township, according to a survey and plan of said town- ship made by H. R. Taylor. Said sections are reputed to be owned by W. C. Holway and contain one thousand two hun- dred eighty acres, more or less	Eight dollars and sixty-four cents	8 64
NO. 30, MIDDLE DIVISION, part of, in common and undivided, being sections 19 and 26, in said township, according to a sur- vey and plan of said township made by H. R. Taylor. Said sections are reputed to be owned by S. M. Holway, et al, and contain one thousand two hundred eighty acres, more or less	Ten dollars and fifty-six cents	10 56
NO. 30, MIDDLE DIVISION, part of, being sections 25, 31 and 32, according to a survey and plan of said township made by H. R. Taylor. Said sections are reputed to be owned by the lgnatius Sargent heirs and contain one thousand nine hundred twenty acres, more or less	Fifteen dollars and eighty-four cents	15 84
NO. 31, MIDDLE DIVISION, part of, being the west half and the northeast guarter of said township, with the exception of the Day Block, so called, and the Bacon Block, so called, accord- ing to a survey and plan of said township made by H. R. Tay- lor. Said described land is reputed to be owned by the Machias Lumber Co., and contains, exclusive of Public Lot, sixteen thousand one hundred seventy-five acres, more or less	One hundred sixty-nine dollars and eighty-four cents	169 84
2. NO. 31, MIDDLE DIVISION, part of, being the Day Block, so called, the same being a ticket lot in the Slocum Block, so called, bounded and described as follows: On the north, east and west sides by land said to be owned by the Machias Lumber Co.; on the south by the north line of the Read Block, so called, according to a survey and plan of said township made by H. R. Taylor. Said lot is reputed to be owned by Mrs. Blias Day and contains one hundred sixty acres, more or less	One dollar and sixty-eight cents	1 63

×.,

			1	
62	T. NO. 31, MIDDLE DIVISION, part of, being the Bacon lot, so called, lying on both sides of Black's road, in the southwest quarter of said township, and bounded and described as fol- lows: On the north, east and south by land said to be owned by the Machias Lumber Co.; on the west by the east line of T. No. 30, Middle Division, according to a survey and plan of said township made by H. R. Taylor. Said lot is reputed to be owned by W. C. Holway, et als, and contains three hundred five acres, more or less	Three dollars and twenty cents	3 20	
	T. NO. 31, MIDDLE DIVISION, part of, being the southeast quar- ter of said township, with the exception of the Lyman Block, so called, according to a survey and plan of said township made by H. R. Taylor. Said described land is reputed to be owned, in common and undivided, by E. B. & D. A. Curtis and contains five thousand one hundred twenty acres, more or less	Thirty-eight dollars and forty cents	38 40	
	T. NO. 31. MIDDLE DIVISION, part of, being the Lyman Block, so called, according to a survey and plan of said township made by H. R. Taylor. Said described block is reputed to be owned by Balley & Curtis, in common and undivided, and contains three hundred twenty acres, more or less	Two dollars and forty cents	2 40	
	T. NO. 36, MIDDLE DIVISION, in common and undivided, accord- ing to a survey and plan of said township made and returned to the Land Office of the Commonwealth of Massachusetts by Rufus Putnam, in 1786. Said township is reputed to be owned by the Machias Lumber Co., et al. and contains, exclusive of Public Lot, twenty-two thousand eighty acres, more or less	Two hundred ninety-eight dollars and eight cents	295 08	
	T. NO. 37, MIDDLE DIVISION, in common and undivided, accord- ing to a survey and plan of said township made and returned to the Land Office of the Commonwealth of Massachusetts in 1786. Said township is reputed to be owned by the Machias Lumber Co., and contains, exclusive of Public Lot, twenty-two thousand eighty acres, more or less	Two hundred thirty-one dollars and eighty-four cents	231 84	

6g

STATE TAX.

- T. NO. 43, MIDDLE DIVISION, part of, being the west half of said township, according to a survey and plan of said township made by H. R. Taylor. Said west half is reputed to be owned by the Machias Lumber Co., and contains, exclusive of Public Lot, eleven thousand two hundred acres, more or less------

WASHINGTON COUNTY WILD LANDS-Continued.

•		
T. NO. 6, NORTH DIVISION, part of, being the entire township with the exception of lots 43, 44, 47, 57, 58, 59, 50, 64, 65, 66, 67 and 68, according to a survey and plan of said township made by H. R. Taylor. Said township, with the exceptions noted, is reputed to be owned by H. F. Eaton & Sons and contains, ex- clusive of Public Lot, sixteen thousand four hundred twenty- nine acres, more or less	One hundred seventy-two dollars and fifty-one cents	172 51
T. NO. 6, NORTH DIVISION, part of, being lots 43, 44, 47, 57, 58, 59, 60, 64, 65, 66, 67 and 68, according to a survey and plan of said township made by H. R. Taylor. Said lots are reputed to be owned by James Murchie Sons Co., and contain three thou- sand eight hundred forty acres, more or less	Forty dollars and thirty-two cents	40 32
STRIP NORTH OF T. NO. 6, NORTH DIVISION, part of, in common and undivided, being that part of said strip lying northerly and easterly of Grand Lake, according to a survey and plan of said strip made by H. R. Taylor. Said described land is reputed to be owned by J. P. & Charles P. Webber and contains two thousand five hundred forty acres, more or less	Twenty-six dollars and sixty-seven cents	26 67
STRIP NORTH OF T. NO. 6, NORTH DIVISION, part of, being that part of said strip lying west of Grand Lake, according to a survey and plan of said township made by H. R. Taylor. Said described land is reputed to be owned by James Murchie Sons Co., and contains two thousand five hundred acres, more or less	, , , , , , , , , , , , , , , , , , ,	26 25
STRIP NORTH OF T. NO. 5, NORTH DIVISION, part of, being sections 5, 6, 11, 12 and the east half of sections 4 and 10 in said strip, according to a survey and plan of said strip made by H. R. Taylor. Said sections are reputed to be owned by James Murchie & Sons Co., and contain one thousand eight hundred nine acres, more or less	Seventeen dollars and sixty-four cents	17 64
 STRIP NORTH OF T. NO. 6, NORTH DIVISION, part of, being that part of said strip lying west of Grand Lake, according to a survey and plan of said township made by H. R. Taylor. Said described land is reputed to be owned by James Murchie Sons Co., and contains two thousand five hundred acres, more or less	Twenty-six dollars and twenty-five cents	26 25

.

STATE TAX.

1091 Chap. 445

445

STATE TAX.

Townships. Tax. STRIP NORTH OF T. NO. 5, NORTH DIVISION, part of, being sections 1, 2, 3, 7, 8, 9, and the west half of sections 4 and 10, according to a survey and plan of said township made by H. R. Taylor. Said sections are reputed to be owned by H. F. Eaton & Sons and contain two thousand six hundred twenty-six acres, more or less 25 61 Twenty-five dollars and sixty-one cents-----T. NO. 1, R. 1, TITCOMB'S SURVEY. (Fowler), part of, being sections 2, 3, 4.5, 6, 7, and that part of section 1 not included in the Public Lot. in the seventh range of lots in said township; sections 2, 3, 5, 6 and 7 in the sixth range of lots in said townsections 2, 3, 5, 6 and 7 in the sixth range of lots in said town-ship; alco section 4 in said sixth range of lots in said town-ship, excepting therefrom 178 acres in the southwest part of said section, said to be owned by Benj. Young estate and W. H. McAllister: sections 1, 2, 5 and 6 in the fifth range of lots in said township; sections 1, 2, 3, 4 and 5 in the fourth range of lots in said township; sections 1, 2, 3 and 4 in the third range of lots in said township, according to a survey and plan of said township made by R. V. Hayden, in 1835, and recorded in the Washington County Begistry of Deeds. Said lots are reputed to be owned by the St. Croix Paper Co., and contain - thirteen thousand eight hundred twenty-six acres, more or less Eighty-two dollars and ninety-six cents_____ 82.96 T. NO. 1, R. 1, TITCOMB'S SURVEY, (Fowler), part of, in common NO. 1, R. 1, TITCOMBYS SURVEY, (Fowler), part of, in common and undivided, being sections 1 and 2 in the first range of lots in said township; lots 1, 2 and 3 in the second range of lots in said township; section 3 in the fifth range of lots in said township; ship; section 3 in the fifth range of lots in said township; part of section 4 in the sixth range of lots in said township; part of section 4 in the sixth range of lots in said township, being 178 acres in the southwest part of said section, according to a survey and plan of said township made by R. V. Hayden, in 1885, and recorded in the Washington County Registry of Deeds. Said lots are reputed to be owned by the Benigmin Young Said lots are reputed to be owned by the Benjamin Young estate, et al. and contain two thousand three hundred six acres, more or less Thirteen dollars and eighty-four cents_____ 13 84

WASHINGTON COUNTY WILD LANDS-Continued.

T. NO. 1, R. 1, TITCOMB'S SURVEY, (Fowler), part of, being section 4 in the fifth range of lots in said township, according to a survey and plan of said township made by R. V. Hayden, in 1335, and recorded in the Washington County Registry of Deeds. Said section contains six hundred forty acres, more or less	Three dollars and eighty-four cents	3 84
GRAND LAKE STREAM PLANTATION, (formerly T. No. 3, R. 1, Titcomb's Survey). Said plantation contains twenty-nine thou- sand seven hundred seventy acres, more or less	Three hundred twelve dollars and fifty-nine cents	312 59
T. NO. 1, R. 2, TITCOMB'S SURVEY, (Dyer), in common and un- divided, according to a survey and plan of said township made by R. V. Hayden and recorded in the Washington County Registry of Deeds. Said township is reputed to be owned by the James Murchie Sons' Co., et als, and contains, exclusive of Public Lot, twenty-two thousand forty acres, more or less	One hundred thirty-two dollars and twenty-four cents	132 24
LAMBERT LAKE PLANTATION, (formerly T. No. 1. R. 3. Tit- comb's Survey). Said plantation contains twenty-three thou- sand two hundred twenty-two acres, more or less	Two hundred forty-three dollars and eighty-three cents	243 83
T. NO. 6, R. 1, N. B. P. P., according to a survey and plan of said township made by R. V. Hayden in 1530 and recorded in the Washington County Registry of Deeds. Said*township is re- puted to be owned by H. F. Eaton & Sons and contains, ex- clusive of Public Lot, twenty-two thousand sixty acres, more or less	Two hundred sixty-four dollars and seventy-two cents	264 72
T. NO. 7, R. 2. N. B. P. P., (Kossuth), according to a survey and plan of said township made and returned to the Land Office of the State of Maine by Hiram Rockwood, in 1830. Said town- ship contains, exclusive of Public Lot, twenty-eight thousand seven hundred sixty acres, more or less	Two hundred fifty-eight dollars and eighty-four cents	258 84
T. NO. 8, R. 3, N. B. P. P., in common and undivided, according to a survey and plan of said township made by Silas Holman, et al. in 1822. Said township is reputed to be owned by the Thomas W. Baldwin estate, et als, and contains, exclusive of Public Lot, twenty-one thousand four hundred four acres, more or less	Two hundred forty dollars and eighty cents	240 80

.

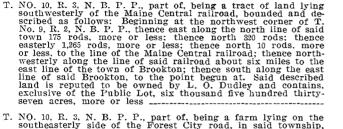
ĥ.

1093 Снар. 445


Н

WASHINGTON COUNTY WILD LANDS-Continued.

Townships.	- lax.	
T. NO. 10, R. 3, N. B. P. P., (Forest), part of, being a tract of land lying in the southerly and easterly part of said township, bounded and described as follows: Beginning at a point on the north line of T. No. 9, R. 2, N. B. P. P., about 175 rods east of the northwest corner of said T. No. 9, R. 2; thence running northerly 320 rods, more or less; thence easterly 1,265 rods, more or less; thence northerly 364 rods to the south line of the town of Danforth; thence easterly along the south line of the towns of Danforth and Forest City to the west line of T. No. 11, R. 3, N. B. P. P.; thence by the west line of T. No. 11, R. 3, N. B. P. P.; to the southwesterly line of T. No. 11, R. 3, N. B. P. P.; thence for T. No. 9, R. 2, N. B. P. P.; thence by the northwesterly line of T. No. 14, R. 3, N. B. P. P.; thence for T. No. 9, R. 2, N. B. P. P.; thence along the north line of T. No. 9, R. 2, N. B. P. P.; thence along the north line of the town of beginning. Said described tract is reputed to be owned by H. F. Eaton & Sons and contains, exclusive of Public Lots, eleven thousand six hundred nine acres, more or less.	Seventy-eight dollars and thirty-six cents	75 36
T. NO. 10, R. 3, N. B. P. P., part of, being a tract of land lying northeasterly of the Maine Central Railroad, bounded and de- scribed as follows: Beginning at the northeast corner of the town of Brookton; thence south along the east line of Brook- ton to the Maine Central Railroad; thence southeasterly along the line of the said railroad about six miles to the west line of land sai dto be owned by H. F. Eaton & Sons, near Tomah Station, on said railroad; thence north 364 rods to the south line of the town of Danforth; thence west along the south line of said town of Danforth; thence west along the south line of said town of Danforth to the point begun at, excepting from said description the E. S. Henderson Farm, so called, on the Forest City road. Said described land is reputed to be owned by C. H. Eaton and contains, exclusive of the Public Lots, six thousand seven hundred forty acres, more or less	Forty-five dollars and fifty cents	45 50



- southeasterly side of the Forest City road, in said township, and southwest of and near the east branch of Tomah stream. Said farm is reputed to be owned by E. S. Henderson and contains fifty acres, more or less.....
- T. NO. 11. R. 3. N. B. P. P., part of, bounded and described as follows: Beginning at the northwest corner of T. No. 1, R. 3, T. S.; thence north along the east line of T. No. 10, R. 3, N. B. P. P., to the boundary line between the State of Maine and the Province of New Brunswick: thence southeasterly along the said boundary line to the northwest line of the town of Vanceboro: thence southwesterly along the northwest line of add vanceboro to the north line of T. 1, R. 3, T. S., thence westerly along said north line of T. 1, R. 3, T. S., to the point begun at, excepting four lots of land in the southeast part of said township said to be owned by the St. Croix Paper Co., (two tracts); Andrew Grass and Charles F. Keefe. Said described land is reputed to be owned by Irving R. Todd and contains, exclusive of Public Lot, seven thousand four hundred fifty acres. more or less.
- T. NO. 11, R. 3, N. B. P. P., part of, being a lot of land in the south part of said township, bounded and described as follows: On the south by the north line of T. No. 1, R. 3, T. S.; on the west and north by land of Irving R. Todd; on the east by Lambert Lake. Said lot is reputed to be owned by the St. Croix Paper Co., and contains two hundred acres, more or less______



1095 Снар. 445

Citap.	1096
445	

WASHINGTON COUNTY WILD LANDS-Continued.

Townships.	Tax.	
T. NO. 11, R. 3, N. B. P. P., part of, being a lot of land in the southeast part of said township, bounded and described as fol- lows: On the north, east and south by land said to be owned by Irving R. Todd; on the west by the shore of Lambert Lake. Said lot is reputed to be owned by Andrew Grass and contains one hundred acres, more or less.	Sixty-eight cents	65
T. NO. 11. R. 3, N. B. P. P., part of, being a lot of land in the southeast part of said township, lying northeast and adjacent to a lot said to be owned by Andrew Grass, bounded and de- scribed as follows: On the north, east, south and west by land said to be owned by Irving R. Todd. Said lot is reputed to be owned by the St. Croix Paper Co., and contains one hundred acres, more or less	Sixty-eight cents	68
T. NO. 11. R. 3, N. B. P. P., part of, being a lot of land in the southeast part of said township, lying east of a lot of land said to be owned by Andrew Grass and bounded and described as follows: On the north, east, south and west by land said to be owned by Irving R. Todd. Said lot is reputed to be owned by Charles F. Keefe and contains one hundred fifty acres, more or less	One dollar	1 00
T. NO. S. R. 4. N. B. P. P., in common and undivided, according to a survey and plan of said township made and returned to the Land Office of the State of Maine by Silas Holman, et al. in 1822. Said township is reputed to be owned by the estate of George and heirs of I. Stetson, et als, and contains. exclusive of Public Lot, fourteen thousand six hundred sixty-seven acres, more or less	, One hundred ten dollars	110 00

INDIAN TOWNSHIP, part of, being a strip of land in the east part of said township one mile in width, bounded and described as follows: On the north by the south line of the town of Waite; on the east by the west line of T. No. 1, R. 1. Titcomb's Survey: on the south by the St. Croix river; on the west by the east line of sections 30, 22, 18, 11 and 5, in said township, according to a survey and plan of said township made by John Gardner, in 1854, and recorded in the Washington County Registry of Deeds. Said described land is reputed to be owned by H. F. Eaton & Sons and contains three thousand two hun- dred acres, more or less	Thirty-three dollars and sixty cents	33 60
INDIAN TOWNSHIP, part of, being lot 1 of the settlers' lots, said township, according to a survey and plan of said lots made and returned to the Land Office of the State of Maine by W. D. Dana, in 1836. Said lot contains one hundred eighteen acres, more or less	One dollar and twenty-four cents	1 24
INDIAN TOWNSHIP, part of, being lot 2 of the settlers' lots in said township, according to a survey and plan of said lots made and returned to the Land Office of the State of Maine by W. D. Dana, in 1836. Said lot contains one hundred sixty acres, more or less	One dollar and sixty-eight cents	- 68 18
^{(NDIAN TOWNSHIP, part of, being lot 9 of the settlers' lots in ^{said} township, according to a survey and plan of said lots ^{sde} and returned to the Land Office of the State of Maine by W. D. Dana, in 1836. Said lot contains one hundred thirty- nine acres, more or less}	One dollar and forty-six cents	1 46
INDIAN TOWNSHIP, part of, being lot 15 of the settlers' lots in said township, according to a survey and plan of said lots made and returned to the Land Office of the State of Maine by W. D. Dana, in 1836. Said lot contains one hundred eighty- six acres, more or less.	One dollar and ninety-five cents	1 95
INDIAN TOWNSHIP, part of, being lot 21 of the settlers' lots in said township, according to a survey and plan of said lots made and returned to the Land Office of the State of Maine by W. D. Dana, in 1836. Said lot contains one hundred forty- one acres, more or less	One dollar and forty-eight cents	1 48

.

IE

Ð

STATE
TAX.

	WASHINGTON	COUNTY	WILD	LANDS-Concluded.
--	------------	--------	------	------------------

Townships.	Tax.	
INDIAN TOWNSHIP, part of, being lot 30 of the settlers' lots in said township, according to a survey and plan of said lots made and returned to the Land Office of the State of Maine by W. D. Dana, in 1836. Said lot contains one hundred forty- two acres, more or less	One dollar and forty-eight cents	1 48
INDIAN TOWNSHIP, part of, being lot 32 of the settlers' lots in said township, according to a survey and plan of said lots made and returned to the Land Office of the State of Maine by W. D. Dana, in 1836, Said lot contains one hundred thirty- nine acres, more or less	One dollar and forty-six cents	1 46
INDIAN TOWNSHIP, part of, being lot 34 of the settlers' lots in said township, according to a survey and plan of said lots made and returned to the Land Office of the State of Maine by W. D. Dana, in 1836. Said lot contains one hundred thirty- one acres, more or less	One dollar and thirty-eight cents	1 38
INDIAN TOWNSHIP, part of, being lot 36 of the settlers' lots in said township, according to a survey and plan of said lots made and returned to the Land Office of the State of Maine by W. D. Dana, in 1836. Said lot contains one hundred thirty- five acres, more or 1885.	One dollar and forty-two cents	1 43
INDIAN TOWNSHIP, part of, being lot 39 of the settlers' lots in said township, according to a survey and plan of said lots made and returned to the Land Office of the State of Maine by W. D. Dana, in 1836. Said lot contains one hundred eighty- five acres. more or less	One dollar and ninety-four cents	194
INDIAN TOWNSHIP, part of, being lot 41 of the settlers' lots in said township, according to a survey and plan of said lots made and returned to the Land Office of the State of Maine by W. D. Dana, in 1836. Said lot contains one hundred ninety- four acres, more or less	Two dollars and four cents	2 04

INDIAN TOWNSHIP, part of, being lot 53 of the settlers' lots in said township, according to a survey and plan of said lots made and returned to the Land Office of the State of Maine by W. D. Dana, in 1836. Said lot contains one hundred sixty acres, more or less	One dollar and sixty-eight cents
CODYVILLE PLANTATION, (formerly T. No. 9. R. 2, N. B. P. P.), containing twenty-eight thousand two hundred twenty acres, more or less	Two hundred eleven dollars and sixty-five cents
NO. 14 PLANTATION, (formerly T. No. 14, East Division), con- taining twenty-two thousand eighty acres, more or less	One hundred sixty-five dollars and sixty cents
NO. 21 PLANTATION, (formerly T. No. 21, East Division), con- taining twenty-two thousand eighty acres, more or less	One hundred sixty-five dollars and sixty cents
Total	Five thousand seven hundred seventy-one dollars and eighty-two cents

.

,

168

211 65

165 60

165 60

\$5,771 82

Townships. Tax. No. 19. East Division_____ Five dollars and four cents_____ \$5 04 No. 26, East Division_____ Seven dollars and twenty cents_____ 7 20 No. 5, North Division Seven dollars and ninety-two cents 7 92 No. 18, Middle Division Two dollars and eighty-eight cents_____ 2.88 No. 19, Middle Division Four dollars and thirty-two cents 4 32 No. 24, Middle Division Four dollars and thirty-two cents_____ 4 32 No. 25, Middle Division Five dollars and four cents_____ 5 04 No. 29. Middle Division Six dollars and forty-eight cents_____ 6 48 No. 30. Middle Division Six dollars and forty-eight cents_____ 6 48 No. 31. Middle Division Seven dollars and ninety-two cents_____ 7 92No. 1, R. 1, Titcomb Survey Four dollars and thirty-two cents_____ 4 32 No. 1, R. 2, Titcomb Survey_____ Four dollars and fifty cents_____ 4 50 No. 6, R. 1, N. B. P. P_____ Ten dollars and twenty-nine cents 10 29 No. 8, R. 3, N. B. P. P. Nine dollars and thirty-six cents_____ 9 36 No. S, R. 4, N. B. P. P. Five dollars and seventy-six cents 5 76 No. 10, R. 3, N. B. P. P. Five dollars and four cents_____ 504No. 11, R. 3, N. B. P. P. One dollar and sixty-nine cents 1 69 2 55 No. 18, East Division_____ Two dollars and fifty-five cents_____ No. 36, Middle Division Eleven dollars and fifty-two cents-----11 52 No. 37, Middle Division Eight dollars and sixty-four cents_____ 8 64 No. 42, Middle Division Twelve dollars and ninety-six cents_____ 12 96 Nc 43. Middle Division Nine dollars and thirty-six cents_____ 9 36 Totai One hundred forty-three dollars and fifty-nine cents_____ \$143 59

WASHINGTON COUNTY PUBLIC LANDS.

Towns.	Tax.	
Acton	Eight hundred eight dollars and forty cents	\$808 40
Alfred	Nine hundred ninety-nine dollars and seventy cents	999 70
BerwickBiddeford	Two thousand nine hundred seventy-five dollars and for- ty-four cents	2,975 44
Buxton	and twenty-three cents Two thousand three hundred twenty-eight dollars and	24,147 23
Cornish	ninety-nine cents One thousand one hundred seven dollars and seven cents	2,328 99 1,107 07
Dayton	Six hundred fifty-four dollars and seventy-three cents	654 73
Eliot	One thousand six hundred sixty-seven dollars and five	1,667 05
Hollis	One thousand two hundred eighty-six dollars and fifty- three cents	1,286 53
Kittery	Two thousand five hundred eighty-nine dollars and eighty cents	2,589 80
Kennebunk	Six thousand eight hundred twenty-six dollars and fifty-	6.826 52
Kennebunkport	two cents Four thousand four hundred eighty-six dollars and thir-	6,826 52 4,486 38
Lebanon	ty-eight cents One thousand one hundred ninety-two dollars and forty-	4,450 55
Limington	two cents	1,192 42 995 75
Limerick	One thousand three hundred sixty-three dollars and forty	1,363 40
Lyman	Cents One thousand fifty dollars and seventy cents	1,050 70
Newfield	Six hundred seventy dollars and sixty-six cents	670 66

YORK COUNTY.

STATE TAX.

1101 Снар. 445 YORK COUNTY-Concluded.

Towns.	Tax.	
North Berwick	Two thousand two hundred thirty-nine dollars and fif- teen cents2,23	39 15
Old Orchard	Three thousand two hundred fifty-seven dollars and sev-	57 75
Parsonsfield	One thousand three hundred fifty-two dollars and twenty	52 20
Saco	Twelve thousand one hundred eighteen dollars and sev-	
Sanford	enty-three cents 12,11 Ten thousand one hundred seventy-three dollars and fifty-eight cents 10,17	
Shapleigh		89 69
South Berwick	Three thousand seven hundred seventy-six dollars and thirty-six cents	76 36
Waterboro	One thousand ninety-eight dollars and seventy-six cents 1,09	8 76
Wells	Two thousand eight hundred fifty-six dollars and forty- five cents 2.85	645
York	Seven thousand four hundred ninety-nine dollars and	9 21
Total	One hundred thousand two hundred fifty-two dollars and sixty-five cents \$100,25	i2 6 5

SUMMARY.

Counties.	Tax.	
ndroscoggin	Ninety-two thousand three hundred seven dollars and	
	seventeen cents	\$92,307 1
roostook	Eighty-five thousand one hundred fifty-four dollars and	85,154 9
umberland	ninety-four cents Two hundred fifty thousand four hundred eighty-seven	00,10± 3
	dollars and nineteen cents	250,487 1
ranklin	Thirty-four thousand five hundred fifty-one dollars and	A
lancock	eighty-two cents Fifty-nine thousand three hundred twenty-five dollars	34,551 8
ancock	and sixty cents	59.325 6
ennebec	and sixty cents	
	and thirty-one cents Forty-five thousand two hundred eleven dollars and six-	97,421 3
nox	Forty-uve thousand two nundred eleven dollars and six-	45,211 6
incoln	ty-one cents	±0,011 0
	cents	23,007 4
xford	Fifty-three thousand one hundred forty-six dollars and one cent	53.146 0
enobscot	One hundred twenty-three thousand forty-five dollars	33,140 U
	and ninety-three cents	123,045 9
iscataquis	Forty-six thousand eight hundred ninety-one dollars and	
agadahoc	ninety-two cents Thirty-five thousand one hundred nineteen dollars and	46,891 9
	seventy cents	35.119 7
omerset	Sixty-seven thousand four hundred eight dollars and	
	thirty-three cents	67,408 3
/aldo	Thirty thousand seven hundred forty-seven dollars and nine cents	30.747 0
Jashington	Forty-two thousand one hundred two dollars and twen-	30,111 0
	ty-seven cents	42,102 2
ork	One hundred thousand two hundred fifty-two dollars and	100 050 0
,	sixty-five cents	100,252 6
Total	One million one hundred eighty-six thousand one hun-	
	dred eighty-one dollar sand three cents	1,186,181 (

Снар. 445

Sect. 2. The treasurer of this state shall, in the month of April, in the year of our Lord one thousand nine hundred and seven, send his warrant with a copy of this tax act, directed to the mayor and aldermen, selectmen or assessors of each city, town or plantation, taxed as aforesaid, requiring them respectively to assess, in dollars and cents, the sum so charged, according to the provisions of the law for the assessment of taxes and to add the amount of such tax to the amount of county and town taxes, to be by them assessed in each city, town and plantation or other place, respectively.

Sect. 3. The treasurer of state in his said warrant, shall require the said mayor and aldermen, selectmen or assessors, respectively, to pay or to issue their several warrant or warrants requiring the collectors of their several cities, towns and plantations, to collect and pay in to the treasurer of their respective cities, towns and plantations, the sum against said cities, towns and plantations, respectively, in this act contained, which said respective treasurer shall pay to the state treasurer on or before the first day of January, one thousand nine hundred and eight, and said mayor, selectmen and assessors, respectively, shall return a certificate of the names of such collectors, with the sums which each collector may be required to collect, to said state treasurer, sometime before the first day of December, in the year of our Lord one thousand nine hundred and seven.

Sect. 4. When the time for the payment of a state tax to the treasurer of state has expired, and it is unpaid, the treasurer of state shall give notice thereof to the municipal officers of any delinquent town, and unless such tax shall be paid within sixty days, the treasurer of state may issue his warrant to the sheriff of the county, requiring him to levy, by distress and sale, upon the real and personal property of any of the inhabitants of the town; and the sheriff or his deputy shall execute such warrants, observing the regulations provided for satisfying warrants against deficient collectors, as prescribed by chapter ten of the revised statutes.

Sect. 5. When any state tax assessed upon any city or town remains unpaid, such city or town is precluded from drawing from the state treasurer the school funds set apart for such city or town, so long as such tax remains unpaid.

Sect. 6. This act shall take effect when approved.

Approved March 28, 1907.

1104