

ACTS AND RESOLVES

OF THE

SEVENTY-THIRD LEGISLATURE

OF THE

STATE OF MAINE

1907.

Published by the Secretary of State, agreeably to Resolves of June 28, 1820, February 18, 1840, and March 16, 1842.

AUGUSTA KENNEBEC JOURNAL PRINT 1907

PRIVATE AND SPECIAL LAWS

OF THE

STATE OF MAINE.

1907.

14

STATE TAX.

Chapter 445.

AN ACT for the assessment of a State Tax for the year one thousand nine hundred and seven, amounting to the sum of one million one hundred eighty-six thousand one hundred eighty-one dollars and three cents.

Be it enacted by the Senate and House of Representatives in Legislature assembled, as follows:

Section 1. That each city, town, plantation, or any other State tax, place hereinafter named, within this state, shall be assessed and pay the several sums with which they respectively stand charged in the following lists; the same being in addition to the poll tax of one cent on each poll; a tax of three mills on the dollar of the present state valuation for the current disbursements of the treasury for the year one thousand nine hundred and seven; and for the school mill tax provided by section 124 of chapter 15 of the revised statutes.

51

STATE TAX.

ANDROSCOGGIN COUNTY.

Towns.	Tax.	
Auburn	Twenty-one thousand eight hundred eighty-five dollars	
Durham	and fifty-six cents One thousand ninety-three dollars and thirty cents	\$21,885 56 1,093 30
East Livermore	Three thousand nine hundred fifty-three dollars and	0.050.00
Greene	thirty-three cents Nine hundred twenty-two dollars and seven cents	3,953 33 922 07
Leeds	One thousand two dollars and forty-one cents	1,002 41
Lewiston	Forty-three thousand eight hundred forty-three dollars	10.010 F0
Jisbon	and fifty cents	43,843 50
Livermore	One thousand three hundred sixty-seven dollars and four	6,948 99
Mechanic Falls	cents Two thousand five hundred eighty-seven dollars and	1,367 04
Minot	sixty cents One thousand forty-two dollars and ten cents	2,587 60 1,042 10
Poland	Two thousand six hundred ninety-eight dollars and	
Curner	twenty-nine cents	2,698 29
Vales	four centsSix hundred thirty-seven dollars and thirty-six cents	2,684 44 637 36
Webster	One thousand six hundred forty-one dollars and eighteen cents	1,641 18
Total	Ninety-two thousand three hundred seven dollars and sev- enteen cents	\$92,307 17

•

1

AROOSTOOK COUNYY.

Towns.	Tax.	
Amity	Three hundred sixty-five dollars and fifty-four cents	365 54
Ashland	One thousand four hundred thirty-nine dollars and four- teen cents	1.439 14
Bancroft	One hundred sixty-nine dollars and eighty cents	169 80
Benedicta	One hundred ninety-eight dollars and seventy-four cents	198 74
Blaine	Six hundred thirty dollars and sixty-nine cents	630 69
Bridgewater		
Caribon		1,123 91
Castle Hill	cents Three hundred twenty-eight dollars and eighty-six cents	5,550 39 328 86
Crystal	Three hundred fifty-eight dollars and eight cents	358 08
Dyer Brook	Three hundred five dollars and eighty-one cents	305 81
Baston	One thousand two hundred twenty-one dollars and thir-	1 001 10
Fort Fairfield		1,221 13 6,051 49
Fort Kent	One thousand four hundred fourteen dollars and twenty- four cents	1 /1 / 0/
Frenchville		1,414 24 386 40
Grand Isle	Three hundred seventy dollars and twenty-one cents	370 21
Haynesville	Two hundred twelve dollars and ninety-nine cents	212 99
lersey	One hundred ninety-six dollars and twenty-seven cents	196 27
Iodgdon	Nine hundred twelve dollars and eighty-four cents	912 84
Ioulton	Nine thousand two hundred ten dollars and fifty cents	9,210 50

÷

Towns.	Tax.	
Island Falls	One thousand twenty-five dollars and eighty-eight cents	1,025 88
Limestone	One thousand two hundred seventy-five dollars and nine- ty-three cents	1,275 93
Linneus	Seven hundred ninety-three dollars and two cents	793 02
Littleton	One thousand ninety-three dollars and ninety-seven cents	1,093 97
Ludlow	Three hundred thirty-three dollars and ninety-two cents	333 92
Madawaska	Five hundred ninety dollars and sixteen cents	590 16
Mapleton	Eight hundred fourteen dollars and sixty-four cents	814 64
Mars Hill	One thousand one hundred thirty-seven dollars and forty- nine cents	1.137 49
Masardis	Four hundred three dollars and sixty-four cents	403 64
Monticello	One thousand one hundred sixty-two dollars and fifty- five cents	1 1/20 55
New Limerick	Four hundred eighty-seven dollars and forty-three cents	$1,162 55 \\ 487 43$
New Sweden	Five hundred forty-eight dollars and twenty-three cents	548 23
Oakfield	Three hundred fourteen dollars and fifty-five cents	314 55
Orient	Two hundred fourteen dollars and eighty-four cents	214 84
Perham	Four hundred seventy-seven dollars and sixty-five cents	477 65
Presque Isle	Five thousand nine hundred fifty-three dollars and fifty-	
Saint Agatha	four cents Three hundred fifty-five dollars and twenty-nine cents	5,953 54 355 29
Sherman	Six hundred ninety-five dollars and five cents	695 0 5
Smyrna	Three hundred sixty-nine dollars and sixty-two cents	369 62
Van Buren	One thousand seven hundred fifty-six dollars and thirty- five cents	1,756 35

AROOSTOOK COUNTY-Concluded.

Washburn
Westfield
Weston
Woodland
Cary Pl.
Caswell Pl
Chapman Pl.
Connor Pl.
Cyr Pl
Eagle Lake Pl
Hamlin Pl.
Macwahoc Pl.
Merrill Pl.
Moro Pl
New Canada Pl.
Portage Lake Pl.
Reed Pl
St. Francis Pl.
St. John Pl.
Silver Ridge Pl.
Wade Pl.
Wallagrass Pl.
Total

Eight hundred fifty-four dollars and forty-one cents	854 41
Four hundred fifty-five dollars and seventy-two cents	455 72
One hundred ninety-six dollars and thirty-one cents	196 31
Seven hundred thirteen dollars and seventy-one cents	713 71
One hundred nine dollars and seventy-nine cents	109 79
One hundred sixty-four dollars and twenty-two cents	164 22
Two hundred twenty-seven dollars and thirteen cents	227 13
One hundred ninety-five dollars and sixty-seven cents	195 67
One hundred seventy-four dollars and thirty-three cents	174 33
Four hundred twenty-eight dollars and forty-eight cents	428 48
Two hundred sixty-eight dollars and fifty-four cents	268 54
One hundred fifty-one dollars and eighty-one cents	151 81
Two hundred fifty nine dollars and thirty-nine cents	259 39
One hundred sixty-eight dollars and thirty-one cents	168 31
One hundred forty-nine dollars and seventy cents	149 70
Three hundred ninety-nine dollars and sixty-one cents	399 61
Three hundred ninety-six dollars and nineteen cents	396 19
Two hundred eighty dollars and sixty-four cents	280 64
One hundred seventy-two dollars and seventy-two cents	172 72
One hundred nine dollars and fifty-two cents	109 52
I'wo hundred forty-four dollars and eighteen cents	244 18
I'wo hundred one dollars and eighty-two cents	201 82
Fifty-six thousand five hundred seventy-two dollars and ninety-six cents	\$56, 572 96

STATE TAX.

STATE TAX.

AROUSI	JOK COUNTY WILD LANDS.	_
Townships.	Tax.	
T. A. R. 2. W. E. L. S., part of, being lots 48, 49, 50, 51, 52, 53, 54, 59, 63, 64, 65, 60, 67, 69, 70, 71. 72, 73, 74, 77, 78, 79, 80, 81, 82, 85, 87, 89, 90, 91, 92, 93, 94, 95, 101, 102, 103, 104, 105, 106, and 109, in common and undivided, according to a survey and plan of said township made and returned to the Land Office of the State of Maine by D. Parker, in 1832. Said lots are reputed to be owned by Llewellyn Powers, et al, and contain four thousand three hundred eighty-nine acres, more or less.	• Fifty-two dollars and sixty-seven cents	. 52 67
T. A. R. 2. W. E. L. S., part of, being lots 58, 60, 61, 62, 75, 76, 83, 84, 96, 97 and 98, according to a survey and plan of said town- ship made and returned to the Land Office of the State of Maine by D. Parker in 1832. Said lots are reputed to be owned by Llewellyn Powers, and contain one thousand one hundred seven- teen acres, more or less	Thirteen dollars and forty cents	13 4 0
T. A. R. 2. W. E. L. S., part of, being lots 88, 99 and 100, according to a survey and plan of said township made and returned to the Land Office of the State of Maine by D. Parker in 1832. Said lots are reputed to be owned by F. H. Appleton and contain two hundred fifty-three acres, more or less	Three dollars and four cents	3 04
T. A. R. 2. W. E. L. S., part of, being lots 1, 2, 3, 4, 5, 6, 7, 10, 11, 12, 13, 14, 15, 16, 17, 18, 19, 20, 21, 22, 23, 24, 25, 26, 27, 28, 29, 30, 31, 32, 33, 34, 36, 37, 38, 39, 40, 41, 42, 43, 44, 45, and 46, in common and undivided, according to a survey and plan of said township made and returned to the Land Office of the State of Maine by D. Parker, in 1832. Said lots are reputed to be owned by William C. Donnell, et als, and contain four thousand nine hundred forty-four acres, more or less	Fifty-nine dollars and thirty-three cents	59 33
T. A. R. 2, W. E. L. S., part of, being lot 35 according to a survey and plan of said township made and returned to the Land Office of the State of Maine by D. Parker, in 1832, containing one hundred forty-four acres, more or less	One dollar and seventy-three cents	1 73

AROOSTOOK COUNTY WILD LANDS.

T. A. R. 2, W. E. L. S., part of, being lot 10, according to a survey and plan of said township made and returned to the Land office of the State of Maine by D. Parker, in 1832, containing ninety-seven acres, more or less. Two dollars and twelve cents. 2 12 T. A. R. 2, W. E. L. S., part of, being lot 10, according to a survey and plan of said township made and returned to the Land office of the State of Maine by D. Parker, in 1832, containing ninety-seven acres, more or less. Two dollars and twelve cents. 2 12 T. A. R. 2, W. E. L. S., part of, being lot 55, according to a survey and plan of said township made and returned to the Land office of the State of Maine by D. Parker, in 1832, containing ninety-two acres, more or less. 0ne dollar and ten cents. 1 16 T. A. R. 2, W. E. L. S., part of, being lot 56, according to a survey and plan of said township made and returned to the Land office of the State of Maine by D. Parker, in 1832, containing one hundred eighteen acres, more or less. 1 42 T. A. R. 2, W. E. L. S., part of, being lot 57, according to a survey and plan of said township made and returned to the Land office of the State of Maine by D. Parker, in 1832, containing one hundred acres, more or less. 1 10 T. A. R. 2, W. E. L. S., part of, being lot 57, according to a survey and plan of said township made and returned to the Land office of the State of Maine by D. Parker, in 1832, containing one hundred acres, more or less. 1 20 T. A. R. 2, W. E. L. S., part of, being lot 57, according to a survey and plan of said township: also excepting 81 acres deeded to Wallace Harvey and recorded in Aroostok County Registry of Deeds, volume 137, page 330,	vey and plan of said township made and returned to the Land Office of the State of Maine by D. Parker, in 1832, containing eighty-five acres, more or less	One dollar and two cents	1 02
vey and plan of said fownship made and returned to the Land Office of the State of Maine by D. Parker, in 1832, containing ninety-seven acres, more or less	vey and plan of said township made and returned to the Land Office of the State of Maine by D. Parker, in 1832, containing	Two dollars and twelve cents	- 2 12
 rey and plan of said township made and returned to the Land Office of the State of Maine by D. Parker, in 1832, said lot con- taining one hundred eighteen acres, more or less	vey and plan of said township made and returned to the Land Office of the State of Maine by D. Parker, in 1332, containing	One dollar and sixteen cents	1 16
 vey and plan of said township made and returned to the Land Office of the State of Maine by D. Parker, in 1832, containing ninety-two acres, more or less	vey and plan of said township made and returned to the Land Office of the State of Maine by D. Parker, in 1832, said lot con-	One dollar and forty-two cents	1 42
 vey and plan of said fownship made and returned to the Land Office of the State of Maine by D. Parker, in 1832, containing one hundred acres, more or less	vey and plan of said township made and returned to the Land Office of the State of Maine by D. Parker, in 1832, containing	One dollar and ten cents	1 1 0
containing twenty-two thousand forty acres, more or less Three hundred forty-seven dollars and thirteen cents 347 13 T. C. R. 2, W. E. L. S., excepting section 3 and the west half of section 2, in said township; also excepting 81 acres deeded to Wallace Harvey and recorded in Aroostook County Registry of Deeds, volume 137, page 330, according to a survey and plan of said township made and returned to the Land Office of the State of Maine by John M. Wilson, in 1863. Said land is reputed to be owned by the Great Northern Paper Co., and contains twenty	vey and plan of said township made and returned to the Land Office of the State of Maine by D. Parker, in 1832, containing	One dollar and twenty cents	1 20
section 2, in said township; also excepting 81 acres deeded to Wallace Harvey and recorded in Aroostook County Registry of Deeds, volume 137, page 330, according to a survey and plan of said township made and returned to the Land Office of the State of Maine by John M. Wilson, in 1863. Said land is reputed to be owned by the Great Northern Paper Co., and contains twenty		Three hundred forty-seven dollars and thirteen cents	347 13
thousand nine hundred ninety-nine acres, more or less Three hundred fourteen dollars and ninety-nine cents 314 99	section 2, in said township; also excepting \$1 acres deeded to Wallace Harvey and recorded in Aroostook County Registry of Deeds, volume 137, page 330, according to a survey and plan of said township made and returned to the Land Office of the State of Maine by John M. Wilson, in 1863. Said land is reputed to be owned by the Great Northern Paper Co., and contains twenty		
		Three hundred fourteen dollars and ninety-nine cents	314 99

T. A. R. 2. W. E. L. S., part of, being lot 108, according to a survey and plan of said township made and returned to the Land

.

AROOSTOOK COUNTY WILD LANDS-Continued.

Townships.	Tax.	
T. C. R. 2. W. E. L. S., part of, being section 3 and the west half of section 2. in said township, according to a survey and plan of said township made and returned to the Land Office of the State of Maine by John M. Wilson, in 1863. Said land is reputed to be owned by J. Wellington, et als, and contains nine hundred sixty acres, more or less	Fourteen dollars and forty cents	14 40
T. C. R. 2. W. E. L. S., part of, being eighty-one acres deeded by Llewellyn Powers to Wallace Harvey, recorded in volume 137, page 330, Aroostook County Registry of Deeds	One dollar and forty-six cents	1 46
T. D. R. 2, W. E. L. S., part of, being lots 54, 55, 56, 57, 58, 59, 60, 61, 62, 63, 64, 65, 66, 67, 68, 69, 70, 71, 72, 73, 74, 75, 76, 77, 78, 79, 80, 81, 82, 83, 84, 85, 86, 87, 88, 89, 90, 91, 92, 93 and 94, according to a sur- vev and plan of said township made and returned to the Land Office of the State of Maine by Thomas Sawyer, Jr., in 1835, said lots reputed to be owned by the Meduxnikik Lumber Co., con- taining eight thousand three hundred thirty-nine acres, more or less	One hundred twenty-five dollars and nine cents	125 09
T. D. R. 2. W. E. L. S., part of, being lots 1, 2, 3, 4, 5, 8, 9, 10, 11, 12, 14, 15, 17, 18, 19, 20, 21, 22, 23, 24, 25, 38, 39, 41, 42, 95, 96, 97, 98, 99, 101, 102, 103, 104, 105, 107, 110, and 111, according to a survey and plan of said township made and returned to the Land Office of the State of Maine by Thomas Sawyer, Jr., in 1835. Said lots are reputed to be owned by A. A. & E. C. Burleigh, et al, and contain seven thousand seven hundred sixty-four acres, more or less	One hundred sixteen dollars and forty-six cents	116 46
T. D, R. 2, W. E. L. S., part of, being lot 16, in said township, according to a survey and plan of said township made and returned to the Land Office of the State of Maine by Thomas Sawyer, Jr., in 1835. Said lot contains one hundred minety-five acres, more or less	Two dollars and ninety-three cents	2 93

STATE TAX.

· · · · · · · · · · · · · · · · · · ·		
T. D. R. 2, W. E. L. S., part of, being lot 40 in said township, according to a survey and plan of said township made and returned to the Land Office of the State of Maine by Thomas Sawyer, Jr., in 1335. Said lot contains two hundred one acres, more or less	Three dollars and two cents	3 02
T. D. R. 2, W. E. L. S., part of, being lot 13, in common and undivided, according to a survey and plan of said township made and returned to the Land Office of the State of Maine by Thomas Sawyer, Jr., in 1835. Said lot is reputed to be owned by F. A. Powers, et al, and contains two hundred seventeen acres, more or less	Three dollars and twenty-five cents	3 25
T. D. R. 2, W. E. L. S., part of, being lot 29, according to a survey and plan of said township made and returned to the Land Office of the State of Maine by Thomas Sawyer, in 1835. Said lot contains one hundred ninety-nine acres, more or less	Two dollars and ninety-eight cents	2 98
T. D. R. 2, W. E. L. S., part of, in common and undivided, being lots 30, 31, 32, 33, 34 and 35 in said township, according to a sur- vey and plan of said township made and returned to the Land Office of the State of Maine by Thomas Sawyer, Jr., in 1835. Said lots are reputed to be owned by Jefferson Cary, et al. and con- tain one thousand two hundred thirty-four acres, more or less	Eighteen dollars and fifty-one cents	18 51
T. D. R. 2. W. E. L. S., part of, being lot 36, according to a survey and plan of said township made and returned to the Land Office of the State of Maine by Thomas Sawyer, Jr., in 1835. Said lot contains two hundred acres, more or less	Three dollars	3 00
T. D, R. 2. W. E. L. S., part of, being lot 37, according to a survey and plan of said township made and returned to the Land Office of the State of Maine by Thomas Sawyer, Jr., in 1835. Said lot contains two hundred twenty acres, more or less	Three dollars and thirty cents	3 3 0
T. D. R. 2, W. E. L. S., part of, being lot 43, according to a survey and plan of said township made and returned to the Land Office of the State of Maine by Thomas Sawyer, Jr., in 1835. Said lot contains one hundred ninety-five acres, more or less	Two dollars and ninety-two cents	2 92
T. D. R. 2, W. E. L. S., part of, being lot 44, according to a survey and plan of said township made and returned to the Land Office of the State of Maine by Thomas Sawyer, Jr., in 1835. Said lot contains two hundred eighteen acres, more or less	Three dollars and twenty-seven cents	3 27

.

AROOSTOOK COUNTY WILD LANDS-Continuea.

Townships.	Tax.	
T. D. R. 2. W. E. L. S., part of, being lot 45, according to a sur- vey and plan of said township made and returned to the Land Office of the State of Maine by Thomas Sawyer, Jr., in 1835. Said lot contains one hundred ninety-four acres, more or less	Two dollars and ninety-one cents	2 91
T. D. R. 2, W. E. L. S., part of, being lot 46, according to a survey and plan of said township made and returned to the Land Office of the State of Maine by Thomas Sawyer, Jr., in 1835. Said lot contains one hundred ninety-seven acres, more or less	Two dollars and ninety-six cents	2 96
F. D. R. 2, W. E. L. S., part of, being lot 47, according to a survey and plan of said township made and returned to the Land Office of the State of Maine by Thomas Sawyer, Jr., in 1835. Said lot contains one hundred ninety-one acres, more or less	Two dollars and eighty-seven cents	287
F. D. R. 2. W. E. L. S., part of, being lot 48, according to a survey and plan of said township made and returned to the Land Office of the State of Maine by Thomas Sawyer, Jr., in 1835. Said lot contains one hundred eighty-nine acres, more or less	Two dollars and eighty-three cents	2 88
P. D. R. 2. W. E. L. S., part of, being lot 49, according to a survey and plan of said township made and returned to the Land Office of the State of Maine by Thomas Sawyer, Jr., in 1835. Said lot contains two hundred acres, more or less	Three dollars	3 00
C. D. R. 2. W. E. L. S., part of, being lot 50, according to a survey and plan of said township made and returned to the Land Office of the State of Maine by Thomas Sawyer, Jr., in 1835. Said lot contains two hundred acres, more or less	Three dollars	3 00
C. D. R. 2. W. E. L. S., part of, being lot 51, according to a survey and plan of said township made and returned to the Land Office of the State of Maine by Thomas Sawyer, Jr., in 1835. Said lot contains two hundred seven acres, more or less	Three dollars and eleven cents	3 11
F. D. R. 2. W. E. L. S., part of, being lot 52, according to a survey and plan of said township made and returned to the Land Office of the State of Maine by Thomas Sawyer, Jr., in 1835. Said lot contains two bundred two acres, more or less	Three dollars and three cents	3 03

T. D, R. 2, W. E. L. S., part of, being lot 53, according to a survey and plan of said township made and returned to the Land Office of the State of Maine by Thomas Sawyer, Jr., in 1835. Said			-
lot contains two hundred two acres, more or less T. D. R. 2. W. E. L. S., part of, being lot 100, according to a sur-	Three dollars and three cents	3 03	
vey and plan of said township made and returned to the Land Office of the State of Maine by Thomas Sawyer, Jr., in 1835. Said lot contains two hundred ten acres, more or less	Three dolars and fifteen cents	3 15	
T. D. R. 2. W. E. L. S., part of, being lot 106, according to a survey and plan of said township made and returned to the Land Office of the State of Maine by Thomas Sawyer, Jr., in 1335. Said lot contains two hundred one acres, more or less	Three dollars and two cents	3 02	
T. D. R. 2. W. E. L. S., part of, being lot 108, according to a surver and plan of said township made and returned to the Land Office of the State of Maine by Thomas Sawyer, Jr., in 1835. Said lot contains one hundred ninetry-three acres, more or less	Two dollars and eighty-nine cents	2 80	
T. D. R. 2. W. E. L. S., part of, being lot 109, according to a survey and plan of said township made and returned to the Land Office of the State of Maine by Thomas Sawyer, Jr., in 1835. Said lot is reputed to be owned by Jefferson Cary and contains two hundred twenty acres, more or less.	Three dollars and thirty cents		STATE,
T. D. R. 2, W. E. L. S., part of, being lot 112, according to a survey and plan of said township made and returned to the Land Office of the State of Maine by Thomas Sawyer, Jr., in 1335. Said lot contains two hundred two acres, mroe or less	Three dollars and three cents	3 03	TAX.
E PLANTATION (formerly township E, R. 2, W. E. L. S.), accord- ing to a survey and plan of said township made and returned to the Land Office of the State of Maine by Abner Coburn. in 1838. containing twelve thousand seven hundred twenty-two acres, more or less	One hundred ninety dollars and eighty-three cents	190 83	
T. NO. 3, W. E. L. S., (Forkstown), part of, being the "Bailey Strin." so called, bounded and described as follows: Beginning at the south line of T. A. R. 2, W. E. L. S., on the east side of the Military road; thence easterly along the south line of said A. R. 2. to the northwest corner of the town of Amity: thence south along the west line of the town of Amity 300 rods, more or less: thence westerly to the Military road; thence northerly along said Military road to the point begun at. Said tract is reputed to be owned, in common and undivided, by J. B. & A. W. Madigan and C. H. Pierce and contains two thousand six hun-			-
dred eighty acres, more or less	Forty dollars and twenty cents	40 20	<u> </u>
			10

0



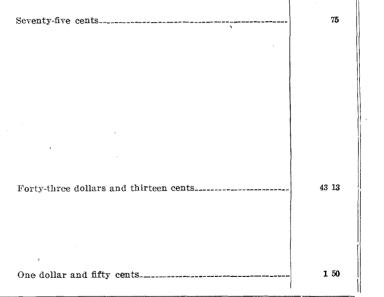
•

.

AROOSTOOK COUNTY WILD LANDS-Continued.

Townships.	Tax.	
T. NO. 3, R. 2, W. E. L. S., (Forkstown), part of, being a tract of land in the south and east part of said township, bounded and described as follows: Beginning on the west line of the town of Amity 360 rods, more or less, from the northwest corner of said town; thence south along the west line of the town of Amity to the north line of the town of Haynesville; thence west along the north line of the town of Haynesville; thence west along the north line of the L. S.; thence north along the east line of T. No. 3, R. 3, W. E. L. S.; thence north along the east line of T. No. 3, R. 3, W. E. L. S., 470 rods, more or less, to the south line of the Public Lot to the Military road; thence northerly along said Military road to the south line of land said to be womed by J. B. & A. W. Madigan, et al; thence easterly along said south line of Madigan, et al, to the point of beginning. Said land is reputed to be owned by J. P. & C. P. Webber and contains fifteen thousand two hundred eighty acres, more or less.	' Two hundred twenty-nine dollars and twenty cents	229 20
T. NO. 3, R. 2, W. E. L. S., (Forkstown), part of, being a tract of land in the west part of said township, bounded and described as follows: Beginning at the northwest corner of the Public Lot situated in the southwest part of said township, on the east line of T. 3, R. 3, W. E. L. S.; thence north along the east line of T. No. 3, R. 3, W. E. L. S.; tods, more or less; thence east 335 rods, more or less; thence south 135 rods, more or less, to the north line of the Public Lot; thence west along the north line of the Public Lot to the point of beginning. Said described tract is reputed to be owned by J. P. & C. P. Webber and contains three hundred eighty-six acres, more or less.	Five dollars and seventy-nine cents	5 79
F. NO. 3, R. 2, W. E. L. S. (Forkstown), part of, bounded and described as follows: Beginning on the west side of the Military road at the north line of the Public Lot in the southwest part of said township: thence west along the north line of said Pub- lic Lot 160 rods, more or less, to the east line of land said to be owned by J. P. & C. P. Webber; thence north along the east line of said Webber 50 rods, more or less; thence east 160 rods, more or less, to the Military road; thence southerly along the Military road to the point begun at. Said lot contains fifty acres, more or less.	Seventy-five cents	. 75

- T. NO. 3, R. 2, W. E. L. S., (Forkstown), part of, bounded and described as follows: Beginning on the east line of land said to be owned by J. P. & C. P. Webber and about 50 rods north of the north line of the Public Lot in the southwest part of said township; thence east 160 rods, more or less, to the Military road; thence northerly along the Military road 55 rods, more or less; thence westerly 190 rods, more or less, to the east line of land said to be owned by J. P. & C. P. Webber; thence southerly along said east line to the point of beginning. Said lot is reputed to be owned by the Walter Mansur estate and contains fifty acres, more or less.
- T. NO. 3, R. 2, W. E. L. S., (Forkstown), part of, being a tract of land lying in the west part of said township, bounded and described as follows: Beginning on the west side of the Military road at the southeast corner of the Public Lot in the northwest corner of said township; thence southerly along the Military road to the north line of land said to be owned by the Walter Mansur estate; thence west along the north line of said Mansur land to the east line of land said to be owned by J. P. & C. P. Webber: thence north along the east line of said Webber to the north line of said Webber: there west along the line of said Webber to the east line of T. No. 3, R. 3, W. E. L. S.; thence north along the east line of T. No. 3, R. 3, W. E. L. S.; to the south line of the Public Lot in the northwest corner of said township 3, R. 2, W. E. L. S.; thence east along the south line of said Public Lot to the point of beginning; excepting from said description the Manuel lot, so called, in the northeast part of said tract. Said described land is reputed to be owned by William C. Donnell, et als, in common and undivided, and contains two thousand eight hundred seventy-five acres, more or less
- T. NO. 3, R. 2, W. E. L. S., (Forkstown), part of, being a tract of land with the hotel and other improvements thereon, bounded and described as follows: Beginning on the west side of the Military road 220 rods, more or less, from the southeast corner of the Public Lot in the northwest corner of said township; thence westerly 150 rods, more or less; thence southerly 50 rods; thence easterly 160 rods, more or less, to the Military road; thence northerly along the Military road to the point begun at. Said lot is known as the Manuel lot, and contains fifty acres, more or less.



STATE TAX.

Townships.	· Tax.	
COX PATENT, so called, in common and undivided, according to a survey and plan of said grant made and returned to the Land Office of the State of Maine by Thomas Sawyer, Jr., in 1835. Said tract is reputed to be owned by J. C. Madigan Heirs, et als, and contains one thousand acres, more or less	Fifteen dollars	15 00
CLENWOOD PLANTATION (formerly T. No. 2, R. 3, W. E. L. S.), containing twenty-two thousand acres, more or less	One hundred sixty-five dollars	165 00
I. NO. 3, R. 3, W. E. L. S., part of, in common and undivided, being that part of said township known as the "Bragg Tract," bounded and described as follows: On the north by the south line of T. No. 4, R. 3, W. E. L. S.; on the east by the west line of T. No. 3, R. 2, W. E. L. S.; on the south by the north line of lots 1, 2, 3, 4, 5 and 6, in said T. No. 3, R. 3, W. E. L. S., accord- ing to a survey and plan made by David Haynes, in 1852, said south bound being the north line of said Haynes' survey of the south two-thirds of said township, reference being made to said Haynes' survey recorded in Aroostook County Registry of Deeds at Houlton, in plan book 5, page 3; on the west by the east line of T. No. 3, R. 4, W. E. L. S. Said north third is reputed to be owned by Frederick A. Powers, et als, and contains, exclusive of Fublic Lot, seven thousand three hundred ninety-seven acres, more or less	Eighty-eight dollars and seventy-six cents	88 76
2. NO. 3, R. 3, W. E. L. S., part of, being sections 1 to 24, inclu- sive, in the south two-thirds of said township, according to a survey and plan of said township made by David Haynes, in 1852, and recorded in the Aroostook County Registry of Deeds, at Houlton. Said sections are reputed to be owned by J. P. Webber and contain, exclusive of Public Lot, fourteen thou- sand six hundred ninety-three acres, more or less	One hundred seventy-six dollars and thirty-two cents	176 32

8

- T. NO. 4, R. 3, W. E. L. S., part of, bounded and described as follows: Beginning at the southwest corner of the town of Oakfield; thence east along the south line of said Oakfield to the west line of the town of Linneus; thence south along the west lines of Linneus and A, R. 2, W. E. L. S., 1,155 rods; thence west along the north line of land said to be owned by Hinch & Kelley 6 miles to the east line of the town of Island Falls: thence north on the east line of the town of Island Falls 195 rods to the south line of the Public Lots; thence east along the south line of the Public Lots 480 rods: thence north along the east line of the Public Lots 160 rods; thence west along the north line of the Public Lots 272 rods; thence north along the east line of the Public Lots 320 rods; thence west along the north line of the Public Lots 208 rods to the east line of the town of Island Falls; thence north along the east line of the town of Island Falls 480 rods to the point of beginning. Said described tract is reputed to be owned by Llewellyn Powers and contains thirteen thousand sixty-four acres, more or less
- T. NO. 4, R. 3, W. E. L. S., part of, being a tract of land in the south part of said township bounded and described as follows: Beginning at the southwest corner of T. A. R. 2, W. E. L. S.; thence north along the west line of T. A. R. 2, W. E. L. S.; fods to the south line of land said to be owned by Llewellyn Powers; thence west along said south line of Llewellyn Powers 6 miles to the east line of the town of Island Falls; thence south along the east line of said town of Island Falls 765 rods to the northwest corner of T. No. 3, R. 3, W. E. L. S.; thence east along the north line of T. No. 3, R. 3, W. E. L. S.; thence east along of beginning. Said land is reputed to be owned by Hinch & Kelley, in common and undivided, and contains nine thousand one hundred eighty acres, more or less
- T. NO. 7, R. 3, W. E. L. S., known as Dudley, in common and undivided, according to a survey and plan of said township made and returned to the Land Office of the State of Maine by J. & J. C. Norris, in 1826. Said township is reputed to be owned by the Great Northern Paper Co., et als, and contains, exclusive of Public Lot, twenty-two thousand forty acres, more or less_____
- One hundred seven dollars and seventy-eight cents 107 78 Seventy-five dollars and seventy-four cents------75 74 Two hundred ninety-seven dollars and fifty-four cents____ 297 54
- STATE TAX.

CHAP. 445

11

STATE TAX.

AROOSTOOK COUNTY WILD LANDS-Continued.

Townships.	Tax.	
T. NO. 8, R. 3, W. E. L. S., part of, in common and undivided, being lot 19, according to a survey and plan of said township made and returned to the Land Office of the State of Maine, in the year 1840, by Thomas Sawyer, Jr., surveyor, containing two hundred acres, more or less, being the same premises described in deed of Isaac W. Bryant, dated April 12, 1883, and recorded in Aroostook County Registry of Deeds, volume 112, page 527. Said lot is reputed to be owned by Michael Howard, et als, and con- tains two hundred two acres, more or less.	Three dollars and three cents	3 03
T. NO. S. R. 3, W. E. L. S., part of, in common and undivided, being lots 1, 2, 3, 4, 5, 6, 7, 8, 9, 13, 14, 15, 16, 17, 18, 20, 21, 22, 25, 26, 27, 28, 29, 30, 31, 32, 33, 34, 35, 36, 37, 38, 39, 40, 41, 42, 43, 44, 45, 46, 47, 48, 49, 50, 51, 52, 53, 54, 55, 56, 57, 58, 59, 61, 62, 63, 64, 65, 66, 67, 68, 69, 70, 71, 72, 73, 74, 75, 76, 77, 78, 79, 80, 81, 82, 83, 84, 85, 86, 87, 88, 89, 90, 91, 92, 98, 94, 95, 96, 97, 98, 99, 100, 101, 102, 103, 104, 105, 106, 107, and 108, according to a survey and plan of said township made and returned to the Land Office of the State of Maine by Thomas Sawyer, Jr., in 1840. Said lots are reputed to be owned by E. C. & A. A. Burleigh, et als, and contain twenty thousand six hundred forty-three acres, more or less	Three hundred nine dollars and sixty-five cents	309 65
T. NO. 8, R. 3, W. E. L. S., part of, being lot 60, in common and undivided, according to a survey and plan of said township made and returned to the Land Office of the State of Maine by Thomas Sawyer, Jr., in 1840. Said lot is reputed to be owned by E. C. & A. A. Burleigh, et als, and contains two hundred three acres, more or less	Three dollars and five cents	3 05
T. NO. 9, R. 3, W. E. L. S., part of, in common and undivided, being the east half of said township, according to a survey and plan of said township made and returned to the Land Office of the State of Maine by William Dwelley, Jr., in 1849. Said land is reputed to be owned by A. A. & E. C. Burleigh, and contains, exclusive of Public Lot, eleven thousand twenty acres, more or less	One hundred sixty-five dollars and thirty cents	. 165 30

One hundred and sixty-five dollars and thirty cents	1 6 5_30
Four hundred twenty-nine dollars and seventy-eight cents	429 73
Four hundred twenty-nine dollars and seventy cents	429 7 0
Ninety-two dollars and fifty-four cents	92 51
One hundred seven dollars and ninety-six cents	1 07 9 6
	153 02
	Four hundred twenty-nine dollars and seventy-eight cents Four hundred twenty-nine dollars and seventy cents

STATE TAX.

AROOSTOOK COUNTY WILD LANDS-Continued.

Townships.	Tax.	
T. NO. 1, R. 4, W. E. L. S., part of, being a tract of land in the south half of said township, or what is known as North Yar- mouth Academy Grant, being lots 1, 2, 7, 8, 9, 10, 11, 13, 14, 15, 16, 17, 18, and that part of lot 12 not included in the Public Lot, according to a survey and plan of said North Yarmouth Acad- emy Grant made by Daniel Barker in 1859, recorded in Aroostook County Registry of Deeds. Said land is reputed to be owned in common and undivided, by the Prentiss estate, and contains nine thousand six hundred forty-six acres, more or less	One hundred twenty-two dollars and ninety-nine cents	122 99
T. NO. 1, R. 4, W. E. L. S., part of, being a tract of land in the south half of said township, or what is known as North Yar- mouth Academy Grant, being lots 3, 4 and 5 and that part of lot 6 not included in the Public Lqt, and known as the "Weed Lots," according to a survey and plan made by Daniel Barker in 1859 and recorded in Aroostook County Registry of Deeds. Said lots are reputed to be owned by A. W. Benson, et als, in common and undivided, and contain two thousand seventy-three acres, more or less.	Twenty-six dollars and forty-three cents	26 43
T. NO. 2. R. 4, W. E. L. S., part of, being lots 1, 2, 3, 4, 7, 8, 9, 10, 13, 14, 15, 16, 19, 20, 21, 22, 25, 26, 27, 28, 29, 30, 31, 32, 33, 34, 35, and 36, and that part of lot 24, not included in the Public Lot, in common and undivided, and known as the "Weed Lots," according to a survey and plan of said township made and returned to the Land Office of the State of Maine by Daniel Barker in 1859. Said lots are reputed to be owned by the Prentiss estate and contain twenty thousand sixty-five acres, more or less	Two hundred seventy dollars and eighty-eight cents	270 88
I. NO. 2, R. 4, W. E. L. S., part of, being lots 5, 6, 11, 12, and that part of lots 17, 13 and 23 not included in the Public Lot, in com- mon and undivided, according to a survey and plan of said township made and returned to the Land Office of the State of Maine by Daniel Barker in 1859. Said lots are reputed to be owned by A. W. Benson, et als, and contain four thousand one hundred seventy acres, more or less	Fifty-six dollars and thirty cents	56 30

STATE TAX.

T. NO. 3, R. 4, W. E. L. S., according to a survey and plan of said township made and returned to the Land Office of the State of Maine by Thomas Sawyer, Jr., in 1833. Said township is reputed to be owned by Frank W. Hunt & Co., and contains, exclusive of Public Lot, twenty-two thousand four hundred thirty-one acres, more or less		
T. NO. 7, R. 4, W. E. L. S., (Webbertown), according to a survey and plan of said township made and returned to the Land Office of the State of Maine by David Haynes in 1849. Said township is reputed to be owned by J. P. & C. P. Webber and contains, exclusive of Public Lot, twenty-two thousand forty acres, more or less	Three hundred two dollars and eighty-two cents	302 82
T. NO. 8, R. 4, W. E. L. S., (St. Croix), part of, being the north- east quarter of said township, in common and undivided, accord- ing to a survey and plan of said township made and returned to the Land Office of the State of Maine by Charles V. Barker in 1870. Said quarter is reputed to be owned by Geo. B. Dunn, et als, and contains, exclusive of Public Lot, five thousand nine hundred fifty-nine acres, more or less	Fifty-eight dollars and ten cents	58 10
T. NO. 8, R. 4, W. E. L. S., (St. Croix), part of, being the south- west quarter of said township, in common and undivided, accord- ing to a survey and plan of said township made and returned to the Land Office of the State of Maine by Charles V. Barker in 1870. Said quarter is reputed to be owned by Geo. B. Dunn, et als, and contains, exclusive of Public Lot, five thousand eight hundred twenty-eight acres, more or less	Fifty-six dollars and eighty-three cents	56 83
T. NO. 8, R. 4, W. E. L. S., (St. Croix), part of, being the south- east quarter of said township, in common and undivided, accord- ing to a survey and plan of said township made and returned to the Land Office of the State of Maine by Charles V. Barker in 1870. Said southeast quarter is reputed to be owned by the Har- riet S. Griswold estate and contains, exclusive of Public Lot, five thousand nine hundred fifty-five acres, more or less	Fifty-eight dollars and six cents	58 08
T. NO. 8, R. 4, W. E. L. S., (St. Croix), part of, being the north- west quarter of said township, in common and undivided, accord- ing to a survey and plan of said township made and returned to the Land Office of the State of Maine by Charles V. Barker in 1870. Said northwest quarter is reputed to be owned by the Har- riet S. Griswold estate, et als, and contains, exclusive of Public Lot, five thousand nine hundred forty-two acres, more or less	Fifty-seven dollars and ninety-four cents	57 94

.

STATE TAX.

Townships. Tax. T. NO. 9, R. 4, W. E. L. S., part of, being lots 1, 2, 3, 4, 5, 6, 7, 8, 9, 10, 11, 13, 14, 15, 16, 17, south half of lot 18, 19, 20, 21, 22, 23, 24, 25, 26, 27, 28, 29, 30, 32, 33, 34, 35 and 36, in common and undivided, according to a survey and plan of said township made and re-turned to the Land Office of the State of Maine by Noah Barker in 1839. Said lots are reputed to be owned by Geo. B. Dunn, et als, and contain twenty-one thousand nine hundred seventy-one acres, more or less Three hundred twenty-nine dollars and fifty-seven cents_. 329 57 T. NO. 9, R. 4, W. E. L. S., part of, being lot 31, in common and undivided, according to a survey and plan of said township made and returned to the Land Office of the State of Maine by Noah Barker in 1839. Said lot is reputed to be owned by Llewel-lyn Powers, et al, and contains six hundred forty-eight acres, Nine dollars and seventy-two cents 9 72 more or less T. NO. 10, R. 4, W. E. L. S., (Squawpan), part of, being the north-east quarter of said township, in common and undivided, accord-ing to a survey and plan of said quarter made and returned to the Land Office of the State of Maine by William D. Dana. Said quarter township is reputed to be owned by D. Pingree, et als, and contains, exclusive of Public Lot, five thousand five hundred ten acres, more or less_____ Eighty-two dollars and sixty-five cents-----82 65 T. NO. 10, R. 4, W. E. L. S., (Squawpan), part of, being the south half and the northwest quarter of said township, in common and undivided, according to a survey and plan of said township made and returned to the Land Office of the State of Maine, by J. & J. C. Norris in 1826. Said three quarters are reputed to be owned by E. G. Dunn Heirs, et als, and contain, exclusive of Public Lot, sixteen thousand five hundred sixty acres, more or less----Two hundred eleven dollars and fourteen cents 211 14

AROOSTOOK COUNTY WILD LANDS-Continued.

STATE TAX.

- T. NO. 11, R. 4, W. E. L. S., part of, being the north half and southeast quarter of said township, in common and undivided, according to a survey and plan of said township made and returned to the Land Office of the State of Maine by J. & J. C. Norris, in 1826. Said north half and southeast quarter are reputed to be owned by Clara W. Gibson, Geo. B. Dunn, et als, and contain, exclusive of Public Lot, sixteen thousand five hundred thirty acres, more or less.
- T. NO. 11, R. 4, W. E. L. S., part of, being the southwest quarter, in common and undivided, according to a survey and plan of said township made and returned to the Land Office of the State of Maine by J. & J. C. Norris, in 1826. Said quarter is reputed to be owned by D. Pingree, et als, and contains, exclusive of Public Lot, five thousand five hundred ten acres, more or less......
- WESTMANLAND PLANTATION, (formerly T. No. 15, R. 4, W. E. L. S.), containing twenty-two thousand forty acres, more or less

- T. NO. 17 R. 4, W. E. L. S., part of, being lot 6, in the north half of said township, according to a survey and plan of said township made by Joseph Sewall, in 1886. Said lot is reputed to be owned by Joseph D. Dufour and contains one hundred acres, more or less

One hundred seventy-three dollars and fifty-seven cents	173 57
Forty-one dollars and thirty-two cents Two hundred ninety-seven dollars and fifty-four cents	41 32 297 54
Two hundred ninety-seven dollars and fifty-four cents	297 54
Six dollars and forty-nine cents	649
Sixty cents	6 0
Thirty-four cents	34

STATE TAX

821 **Jhap. 44**5

11

AROOSTOOK COUNTY WILD LANDS-Continued.

0

Townships.	Tax.	
T. NO. 17, R. 4. W. E. L. S., part of, being lots 8 and 9, in the north half of said township, according to a survey and plan of the north half of said township made by Joseph Sewall, in 1886. Said lots are reputed to be owned by Dainase Ploude and con- tain one hundred seven acres, more or less	Sixty-four cents	64
T. NO. 17, R. 4, W. E. L. S., part of, being lot 10, in common and undivided, in the north half of said township, according to a survey and plan of north half of said township made by Joseph Sewall, in 1886. Said lot is reputed to be owned by Alexander and Pierre Ploude and contains one hundred thirty-nine acres, more or less	Eighty-three cents	83
T. NO. 17, R. 4, W. E. L. S., part of, being lot 11, in the north half of said township, according to a survey and plan of the north half of said township by Joseph Sewall in 1886. Said lot is re- puted to be owned by Octave Daigle and contains twenty-eight acres, more or less	Seventeen cents	17
T. NO. 17, R. 4, W. E. L. S., part of, being lot 12, in the north half of said township, according to a survey and plan of the north half of said township by Joseph Sewall in 1886. Said lot is re- puted to be owned by Simon Bushie and contains twenty-five acres, more or less	Fifteen cents	15
I. NO. 17, R. 4, W. E. L. S., part of, being lot 13, in the north half of said township, according to a survey and plan of the north half of said township by Joseph Sewall in 1886. Said lot is re- puted to be owned by Paul Albert and contains one hundred six acres, more or less.	Sixty-four cents	64
I. NO. 17, R. 4, W. E. L. S., part of, being lot 14, in the north half of said township, according to a survey and plan of the north half of said township made by Joseph Sewall, in 1886. Said lot is reputed to be owned by Joseph Gagnon and contains seventy- four acres, more or less.	Forty-four cents	44

STATE TAX.

T. NO. 17, R. 4, W. E. L. S., part of, being lots 15 and 16, in the north half of said township, according to a survey and plan of the north half of said township made by Joseph Sewall, in 1886. Said lots are reputed to be owned by Denis Marain and contain one hundred thirty-six acres, more or less	Eighty-two cents	82
T. NO. 17, R. 4, W. E. L. S., part of, being lot 17, in the north half of said township, according to a survey and plan of the north half of said township made by Joseph Sewall, in 1886. Said lot is reputed to be owned by Edwere Ouellette and contains forty acres, more or less	Twenty-four cents	24
T. NO. 17, R. 4, W. E. L. S., part of, being lot 18, in the north half of said township, in common and undivided, according to a sur- vey and plan of the north half of said township made by Joseph Sewall, in 1886. Said lot is reputed to be owned by Joseph Ouel- lette, et al, and contains forty acres, more or less	Twenty-four cents	24
T. NO. 17, R. 4, W. E. L. S., part of, being lot 19, in the north half of said township, according to a survey and plan of the north half of said township made by Joseph Sewall, in 1886. Said lot is reputed to be owned by Edward Ouellette and contains sev- enty-eight acres, more or less	Forty-seven cents	47
T. NO. 17, R. 4, W. E. L. S., part of, being lot 21, in the north half of said township, according to a survey and plan of the north half of said township made by Joseph Sewall, in 1886. Said lot is reputed to be owned by Maxime Ouellette and contains thirty- seven acres, more or less	Twenty-two cents	22
T. NO. 17, R. 4, W. E. L. S., part of, being lot 22, in the north half of said township, according to a survey and plan of the north half of said township made by Joseph Sewall, in 1886. Said lot is reputed to be owned by Alexander Boussieur and contains one hundred eighteen acres, more or less	Seventy-one cents	71
T. NO. 17, R. 4, W. E. L. S., part of, being lot 23, in the north half of said township, according to a survey and plan of the north half of said township made by Joseph Sewall, in 1886. Said lot is reputed to be owned by Joseph Ed. Ouellette and contains fifty-nine acres, more or less	Thirty-six cents	36
T. NO. 17, R. 4, W. E. L. S., part of, being lot 24, in the north half of said township, in common and undivided, according to a sur- vey and plan of the north half of said township made by Joseph Sewall, in 1886. Said lot is reputed to be owned by Hubade Ouel- lette, et al, and contains seventy-four acres, more or less	Forty-four cents	44

STATE TAX.



Townshins. Tax. T. NO. 17, R. 4, W. E. L. S., part of, being lot 25, in the north half of said township, according to a survey and plan of the north half of said township made by Joseph Sewall, in 1888. Said lot is reputed to be owned by Honore Albert and contains ninety-six acres, more or less_____ Fifty-eight cents_____ 58 T. NO. 17, R. 4. W. E. L. S., part of, being lots 26 and 28, in the north half of said township, according to a survey and plan of the north half of said township made by Joseph Sewall, in 1886. Said lots are reputed to be owned by Johny Sinclair, Jr., and STATE contain one hundred six acres, more or less Sixty-four cents 64 T. NO. 17, R. 4, W. E. L. S., part of, being lot 27, in the north half of said township, according to a survey and plan of the north half of said township made by Joseph Sewall, in 1886. Said lot is reputed to be owned by Thomerse Albert and contains twentythree acres, more or less_____ Fourteen cents_____ 14 T. NO. 17, R. 4, W. E. L. S., part of, being lot 29, in the north half of said township, according to a survey and plan of the north half of said township made by Joseph Sewall, in 1886. Said lot is reputed to be owned by Bilona Hebert and contains fortyeight acres, more or less------Twenty-nine cents_____ 29 T. NO. 17. R. 4, W. E. L. S., part of, being lot 30, in the north half of said township, according to a survey and plan of the north half of said township made by Joseph Sewall, in 1886. Said lot is reputed to be owned by Auguste Bard and contains eleven acres, more or less_____ 7 Seven cents_____ T. NO. 17. R. 4, W. E. L. S., part of, being lot 32, in the north half of said township, according to a survey and plan of the north half of said township made by Joseph Sewall, in 1886. Said lot is reputed to be owned by Rab. Bouche and contains forty-seven acres, more or less Twenty-eight cents 28

AROOSTOOK COUNTY WILD LANDS-Continued

824

CHAP.

445

TAX.

T. NO. 17. R. 4, W. E. L. S., part of, being lot 33, in the north half of said township, according to a survey and plan of the north half of said township made by Joseph Sewall, in 1836. Said lot is reputed to be owned by Joseph Bouche and contains sixty acres, more or less	Thirty-seven cents	37
T. NO. 17, R. 4. W. E. L. S., part of, being the north half of said township, with the exception of the settlers' lots lying westerly and northerly of Long Lake and Second Lake, being the same lands that were conveyed to Ansel L. Lumbert, et al, by the European & North American Railway by deed dated Ang. 23, 1899, and recorded in the Aroostook Registry of Deeds, Northern District, volume 37, page 186. Said lands are reputed to be owned by Edith Ouellette and contain, exclusive of Public Lot, six thousand eight hundred ninety-two acres, more or less	Fifteen dollars and fifty-one cents	15 51
T. NO. 17, R. 4, W. E. L. S., part of, being the south half of said township, with the exception of certain settlers' lots in the southwest corner or said township on the Ft. Kent road, so called, in common and undivided, according to a survey and plan of said township made and returned to the Land Office of the State of Maine by William P. Parrott, in 1843. Said south half is reputed to be owned by Frank Hinckley, et als, and con- tains, exclusive of Public Lot, ten thousand seven hundred fifty acres, more or less.	' Ninety-six dollars and seventy-five cents	- 96 75
T. NO. 17, R. 4, W. E. L. S., part of, being lot 1, of the settlers' lots, in the southwest part of said township and lying west of the road leading from Caribou to Ft. Kent. Said lot contains nineteen acres, more or less	Seventeen cents	17
T. NO. 17, R. 4 W. E. L. S., part of, being lot 2, of the settlers' lots, in the southwest part of said township and lying west of the Ft. Kent road, so called. Said lot contains forty-two acres, more or less	Thirty-seven cents	37
T. NO. 17, R. 4, W. E. L. S., part of, being lot 3, of the settlers' lots, in the southwest part of said township and lying west of the Ft. Kent road, so called. Said lot contains twenty-seven acres, more or less	Twenty-four cents	24
T. NO. 17, R. 4, W. E. L. S., part of, being lot 4, of the settlers' lots, in the southwest part of said township and lying west of the Ft. Kent road, so called. Said lot contains fifteen acres, more or less	Thirteen cents	13
more or less	Thirteen cents	13

STATE TAX.

.

STATE TAX.

AROOSTOOK COUNTY WILD LANDS-Continued.

Townships.	Tax.	
T. NO. 17, R. 4, W. E. L. S., part of, being lot 5, of the settlers' lots, in the southwest part of said township and lying west of the Ft. Kent road, so called. Said lot contains eighteen acres, more or less	Sixteen cents	16
T. NO. 17, R. 4. W. E. L. S., part of, being lot 6, of the settlers' lots, in the southwest part of said township and lying west of the Ft. Kent road, so called. Said lot contains twenty-eight acres, more or less	Twenty-five cents	25
T. NO. 17, R. 4, W. E. L. S., part of, being lot 7, of the settlers' lots, in the southwest part of said township and lying west of the Ft. Kent road, so called. Said lot contains twenty-six acres, more or less	Twenty-three cents	23
T. NO. 17, R. 4, W. E. L. S., part of, being lot 8, of the settlers' lots. in the southwest part of said township and lying west of the Ft. Kent road, so called. Said lot contains eighteen acres, more or less	Sixteen cents	16
T. NO. 17, R. 4, W. E. L. S., part of, being lot 9, of the settlers' lots, in the southwest part of said township and lying west of the Ft. Kent road, so called. Said lot contains twelve acres, more or less	Eleven cents	11
T. NO. 17, R. 4, W. E. L. S., part of. being lot 10, of the settlers' lots, in the southwest part of said township and lying west of the Ft. Kent road, so called. Said lot contains ten acres, more or less	Nine cents	9
T. NO. 17, R. 4, W. E. L. S., part of, being lot 11, of the settlers' lots in the southwest part of said township and lying east of the Ft. Kent road, so called. Said lot contains fifteen acres, more or less	Fourteen cents	14
T. NO. 17. R. 4, W. E. L. S., part of, being lot 12, of the settlers' lots in the southwest part of said township and lying east of the Ft. Kent road, so called. Said lot contains forty-nine acres, more or less	Forty-four cents	44

T NO 17 P (W F L S nort of being lot 12 of the actilized		
F. NO. 17, R. 4, W. E. L. S., part of, being lot 13, of the settlers' lots in the southwest part of said township and lying east of the Ft. Kent road, so called. Said lot contains twenty-nine acres, more or less	Twenty-six cents	26
C. NO. 17, R. 4, W. E. L. S., part of, being lot 14, of the settlers' lots in the southwest part of said township and lying east of the Ft. Kent road, so called. Said lot contains twenty-two acres, more or less	Twenty cents	20
NO. 17. R. 4, W. E. L. S., part of, being lot 15, of the settlers' lots in the southwest part of said township and lying east of the Ft. Kent road, so called. Said lot contains fifty-two acres, more or less	Forty-seven cents	47
. NO. 17, R. 4, W. E. L. S., part of, being lot 16, of the settlers' lots in the southwest part of said township and lying east of the Ft. Kent road, so called. Said lot contains twenty-six acres, more or less	Twenty-three cents	23
NO. 17, R. 4, W. E. L. S., part of, being lot 17, of the settlers' lots in the southwest part of said township and lying east of- the Ft. Kent road, so called. Said lot contains twenty-one acres, more or less	Nineteen cents	19
NO. 17, R. 4, W. E. L. S., part of, being lot 18, of the settlers' lots in the southwest part of said township and lying east of the Ft. Kent road, so called. Said lot contains eighty-one acres, more or less	Seventy-three cents	78
NO. 17, R. 4, W. E. L. S., part of, being lot 19, of the settlers' lots in the southwest part of said township and lying east of the Ft. Kent road, so called. Said lot contains thirty-six acres, more or less	Thirty-three cents	33
NO. 17, R. 4, W. E. L. S., part of. being lot 20, of the settlers' lots in the southwest part of said township and lying east of the Ft. Kent road, so called. Said lot contains ninety acres, more or less	Eighty-one cents	81

.

.

-

STATE TAX.

827 Chap. 445



STATE

TAX.

AROOSTOOK COUNTY WILD LANDS-Continued.

Townships. Tax. T. A. R. 5, W. E. L. S., known as Molunkus, part of, being the north part of said township, in common and undivided, and bounded and described as follows: On the north by the south line of T. 1, R. 5, W. E. L. S.; on the east by the west line of Macwahoe Plantation; on the south by land said to be owned by M. Johnson and Charles P. Webber; on the west by the east line of the town of Medway, according to a survey and plan of said township made by Coe & Barker. Said described land is reputed to be owned by the H. E. Prentiss estate, et als, and contains, exclusive of Public Lot, twelve thousand thirty-seven One hundred forty-four dollars and forty-four cents_____ acres, more or less_____ 144 44 T. A. R. 5, W. E. L. S., known as Molunkus, part of, being certain lots in the south part of said township, in common and undivided, as follows: Lots 8, 9, 10, 11, 12, 13, 19, 20, 21, 22, 23, 24, 25, 26, 27, 28, 29 and 30, according to a survey and plan of said south half by J. C. Norris; also that part of lots 5, 6, 7, 16, 17 and 18, not included within the limits of F. J. Fiske's survey of 1889 of certain lots in the southwest corner of said township that were laid out to sell to settlers; also lots 4, 5, 6, 7 and 8 in the south part of said township, according to a survey and plan of certain lots in the southwest corner of said township that were laid out to sell to settlers by F. J. Fiske, in 1889; all of the lots heretofore described lying west of Mattaceunk Lake in said township; also lots 31, 32, 33, 34, 35, 36, 37, 33, 39, 40, 41, we m shu township, also 10ts 31, 32, 33, 34, 35, 36, 37, 33, 39, 40, 41, we st part of 42, 43, 44, 45, 46, 47, 48, 49, 50, 51, 53, 54, 55, 56, 57, 58, 59, 60, 61, 62, 63, 64, 65, 66, 67 and 68, according to a survey and plan of said south half town-ship made by J. C. Norris, and lying east of Mattaceunk Lake and west of the tier of lots abutting on the Aroostook road; also lots 1, 2, 3, 4, 15, 16, 17, 18, 19, 20, 21, 22 and 23, abutting on the Aroostook road, according to a survey and plan of said south half township by J. C. Norris. Said lots are reputed to be owned by Charles P. Webber, et al. and contain seven thousand six 92 35 hundred ninety-six acres, more or less_____ Ninety-two dollars and thirty-five cents T. A. R. 5, W. E. L. S., part of, being lot 15 in the south part of said township, according to a survey and plan of said township made by J. C. Norris. Said lot lies west of Mattaceunk Lake in said township, is reputed to be owned by C. Handy, and con-2 04 tains one hundred thirty-six acres, more or less------Two dollars and four cents_____

T. A. R. 5, W. E. L. S., part of, being lot 14, in the southwest part of said township, according to a survey and plan of said township made by J. C. Norris. Said lot lies west of Mattaceunk Lake in said township, is reputed to be owned by T. Bartlett and contains fifty acres, more or less-----Seventy-five cents_____ T. A. R. 5, W. E. L. S., part of, being lot 2, in the south part of said township, according to a survey and plan of certain lots in the southwest corner of said township that were laid out to sell to settlers, by F. J. Fiske, in 1889. Said lot is reputed to be owned by W. Clark and contains fifty-three acres, more or less.-Seventy-nine cents_____ T. A. R. 5, W. E. L. S., part of, being lot 3, in the south part of said township, according to a survey and plan of certain lots in the southwest corner of said township that were laid out to sell to settlers, by F. J. Fiske, in 1889. Said lot is reputed to be owned by J. Caswell and contains forty-nine acres, more or less_-Seventy-four cents_____ T. A. R. 5. W. E. L. S., part of, being lots 5, 6, 7, 8 and 9, in the south part of said township, said lots abutting, and being bounded on the east, by the Aroostook road, according to a survey and plan of said township made by J. C. Norris. Said lots are re-puted to be owned by Jerome Butterfield and contain five hundred thirty-two acres, more or less Seven dollars and ninety-eight cents T. A. R. 5. W. E. L. S., part of, being lots 24 and 25, in the south part of said township, said lots abutting, and being bounded on the west, by the Aroostook road, according to a survey and plan of said township made by J. C. Norris. Said lots are reputed to be owned by one Shannon and contain forty acres, more or less _____ Sixty cents T. A, R. 5, W. E. L. S., part of, being lots 13 and 14, in the south part of said township, said lots abutting on, and being bounded on the east, by the Aroostook road and the West Aroostook road, according to a survey and plan of the south part of said town-ship made by J. C. Norris. Said lots are reputed to be owned by B. F. Coburn and contain one hundred fifty-eight acres, more or less _____ Two dollars and thirty-seven cents-------T. A. R. 5, W. E. L. S., part of, being lots 26 and 27, lying east of the Aroostook road, and abutting thereon, in the south part of and township: also that part of lot 13 lying in the forks of the Aroostook road and the West Aroostook road, in the south part of said township, according to a survey and plan of said south part of the township made by J. C. Norris. Said lots are re-puted to be owned by M. Johnson and contain two hundred eighty-six acres, more or less_____ Four dollars and twenty-nine cents

STATE

75

79

74

7 98

60

2 37

4 29



Ċнар.

AROOSTOOK COUNTY WILD LANDS-Continued.

Townships.

- T. A. R. 5, W. E. L. S., part of, being all that part of lot 14 lying between the east and west branches of the Aroostook road in the south part of said township, according to a survey and plan of said lot made by J. C. Norris. Said lot contains forty acres, more or less
- T. A. R. 5, W. E. L. S., part of, being lot 12 in the east part of the south half of said township, lying on the west side of the Aroostook road. Said lot contains one hundred twenty acres, more or less

- T. NO. 1, R. 5, W. E. L. S., part of, being the south half of said township, according to a survey and plan of said south half made by Coe & Barker. Said south half is reputed to be owned by Lester Dwinel estate, et als, and contains, exclusive of Public Lot. eleven thousand five hundred sixty-five acres, more or less.

Tax.	
Sixty cents	60
One dollar and eighty cents	1 80
Seventy-two dollars and eighty-six cents	72 86
Seventy-two dollars and eighty-seven cents	72 87
One hundred thirty dollars and ten cents	130 10

- T. NO. 7, R. 5, W. E. L. S., part of, being the entire township, in common and undivided, with the exception of the farm lots in the southeast corner of said township, and excepting the Stimpson lot on the Patten and Ashland road, according to a survey and plan of said township made by Cobb & Robinson, in 1900. Said township, with the exceptions noted, is reputed to be owned by the Umbagog Paper Co., et al, and contains, exclusive of Public Lot, twenty-three thousand one hundred four acres, more or less
- T. NO. 7. R. 5. W. E. L. S., part of, being a farm lot in the southeast part of said township, bounded and described as follows: On the north and east by land lying in section 36 in said township, said to be owned by the Umbagog Paper Co., et al: on the south by the south line of said township; on the west by land said to be owned by H. Chase, according to a survey and plan of said township made by Cobb & Robinson, in 1900. Said lot is reputed to be owned by Mrs. Smart and contains one hundred acres, more or less.
- T. NO. 7. R. 5. W. E. L. S., part of, being a farm lot in the southeast part of said township, bounded and described as follows: On the north by the south line of sections 35 and 36; on the east by land said to be owned by Mrs. Smart; on the south by the south line of said township; on the west by the Patten and Ashland road, according to a survey and plan of said township made by Cobb & Robinson, in 1900. Said lot is reputed to be owned by H. Chase and contains one hundred acres, more or less-----
- T. NO. 7, R. 5, W. E. L. S., part of, being a farm lot in the southeast part of said township, bounded and described as follows: On the north by south line of section 35; on the east by the Patten and Ashland road; on the south by land said to be owned by one Knowles; on the west by easterly line of section 34 of said township, according to a survey and plan of said township made by Cobb & Robinson, in 1900. Said lot is reputed to be owned by G. L. Harris and contains eighty acres, more or less...
- T. NO. 7, R. 5, W. E. L. S., part of, being a farm lot in the northeast part of said township, lying on both sides of the Ashland and Patten road, as shown by a survey and plan of said township made by Cobb & Robinson, in 1900. Said farm lot is reputed to be owned by F. H. Stimpson and contains one hundred acres, more or less
- 311 90 Three hundred eleven dollars and ninety cents One dollar and fifty cents 1 50 1 50 One dollar and fifty cents 1.20 One dollar and twenty cents One dollar and fifty cents-----1 50

STATE TAX

2

Снар. 445

<u>158</u>

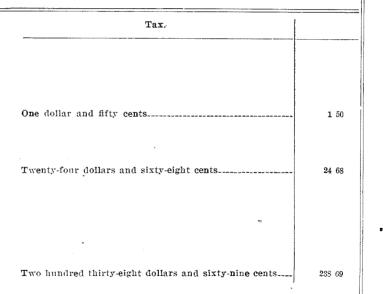
UHAP. 832 445

STATE TAX.

AROOSTOOK COUNTY WILD LANDS-Continued.

Townships.

- T. NO. 7, R. 5, W. E. L. S., part of, being a farm lot in the south-east part of said township, bounded and described as follows: On the north by land said to be owned by G. L. Harris; on the east by the Patten and Ashland road; on the south by the south line of said township; on the west by the easterly line of section 34 in said township, according to a survey and plan of said township made by Cobb & Robinson, in 1900. Said lot is reputed to be owned by one Knowles and contains one hundred acres, more or less
- T. NO. 8, R. 5, W. E. L. S., part of, being sections 8, 13 and 32, in common and undivided, according to a survey and plan of said township made and returned to the Land Office of the State of Maine by Rufus Gilmore, in 1833. Said sections are reputed to be owned by the Hinckley Heirs, et als, and contain one thousand eight hundred twenty-eight acres, more or less
- T. NO. 8. R. 5, W. E. L. S., part of, being sections 1, 2, 3, 4, 5, 6, 7, and lots A. C. and D in section 9; sections 10, 11, 12, 14, 15, 16, 17, 18, 19, 20, 21, 22, 23, 24, north half of 25, 26, 27, 28, 30, 33, 34, 35, and that part of section 29 not included in the Public Lot, according to a survey and plan of said township made and returned to the Land Office of the State of Maine by Rufus Gilmore, in 1833. A number of smaller lots having been surveyed by Noah Barker. in 1339, in said township, reference is hereby also made to said Barker's survey, the plan of which is recorded in the State of Maine Land Office. The foregoing lots are reputed to be owned by Frederick A. Powers and contain seventeen thousand six hundred eighty-one acres, more or less



T. NO. 8, R. 5, W. E. L. S., part of, being lot B in section 9 of said township; also section 31 and the south half of section 25, in said township, according to the plan of said township made and returned to the Land Office of the State of Maine by Rufus Gilmore, in 1833; also according to a later plan of certain lots within said township surveyed by Noah Barker and returned to the Land Office of the State of Maine in 1839. Said lot and sections are reputed to be owned by A. W. & J. B. Madigan, et als, and contain one thousand one hundred sixteen acres, more or less	Fifteen dollars and seven cents	15 07
T. NO. 9. R. 5, W. E. L. S., part of, in common and undivided, being sections 1, 2, 6, 7, 8, 12, 13, 14, 15, 16, 17, 18, 19, 20, 21, 22, 23, 24, 25, 26, 27, 28, 29, 30, 32, 33, 36, and that part of sections 3, 5, 9, 10 and 11 not included in the Public Lot, and that part of sections 34 and 35 not included in the "Swett Farm," so called, and now said to be owned by Fleetwood Pride, according to a survey and plan of said township made by Daniel Barker, in 1864. Said sec- tions described. (not including the Public Lot and the "Swett Farm." so called), are reputed to be owned by David Pingree, et als, and contain twenty-two thousand two hundred two acres, more or less	One hundred ninety-nine dollars and eighty-one cents	199 81
T. NO. 9, R. 5, W. E. L. S., part of, being the north part of sec- tion 31, in common and undivided, according to a survey and plan of said township made by Daniel Barker in 1864. Said tract is reputed to be owned by the William B. Hayford estate, et al, and contains three hundred nine acres, more or less	Two dollars and seventy-eight cents.	2 78
T. NO. 9, R. 5, W. E. L. S., part of, being a lot of land lying on both sides of the Patten and Ashland road and being known as the "Swett Farm," according to a survey and plan of said town- ship made by Daniel Barker, in 1864. Said lot of land is reputed to be owned by Fleetwood Pride and contains three hundred twenty-one acres, more or less	Two dollars and eighty-nine cents	2 89
T. NO. 9. R. 5, W. E. L. S., part of, being the south part of sec- tion 31, according to a survey and plan of said township made by Daniel Barker, in 1864. Said described lot is reputed to be owned by Geo. B. Dunn, et als, and contains three hundred eighty acres, more or less	Three dollars and forty-two cents	3 42

,

53

.

STATE TAX.

۰.

834 Снар. 445

STATE TAX.

AROOSTOOK COUNTY WILD LANDS-Continued.

Townships.	Tax.	
T. NO. 13, R. 5. W. E. L. S., in common and undivided, according to a survey and plan of said township made by F. G. Quincy, in 1899. Said township is reputed to be owned by David Pingree, et als, and contains, exclusive of Public Lot, twenty-four thou- sand three hundred twenty-eight acres, more or less	Two hundred fifty-five dollars and forty-four cents	255 44
T. NO. 14, R. 5, W. E. L. S., in common and undivided, according to a survey and plan of said township made by F. G. Quincy, in 1894. Said township is reputed to be owned by David Pingree, et als, and contains, exclusive of Public Lot, twenty-five thou- sand five hundred one acres, more or less	• Three hundred forty-three dollars and fifty-two cents	343 52
T. NO. 15. R. 5. W. E. L. S., in common and undivided, according to a survey and plan of said township made and returned to the Land Office of the State of Maine by J. & J. C. Norris, in 1826. Said township is reputed to be owned by the R. Mansur estate, et als. and contains, exclusive of Public Lot, twenty-two thou- sand forty acres, more or less	Two hundred ninety-seven dollars and fifty-four cents	297 54
T. NO. 16, R. 5, W. E. L. S., in common and undivided, according to a survey and plan of said township made and returned to the Land Office of the State of Maine by J. & J. C. Norris, in 1826. Said township is reputed to be owned by J. P. Donworth, et als, and contains, exclusive of Public Lot, twenty-two thousand forty acres, more or less	One hundred forty-eight dollars and seventy-seven cents	148 77
T. NO. 17, R. 5, W. E. L. S., in common and undivided, being the entire township with the exception of certain settlers' lots lying principally in the northwest part of said township, according to a survey and plan of said township made by E. Hanson, in 1893, and recorded in the Aroostook County Registry of Deeds, northern district. Said township, with the exceptions noted, is reputed to be owned by the William B. Hayford estate, et als, and contains, exclusive of Public Lot, twenty-three thousand		
four hundred forty-nine acres, more or less	One hundred forty dollars and sixty-nine cents	140 6 9

.

T. NO. 17, R. 5, W. E. L. S., part of, being lot 1 of the settlers' lots, so called, according to a survey and plan of said township made by E. Hanson, in 1893, and recorded in the Aroostook County Registry of Deeds, northern district. Said lot is reputed to be owned by Beatrice Quillette and contains one hundred twenty acres. more or less_____ T. NO. 17, R. 5, W. E. L. S., part of, being lot 2 of the settlers' lots, so called, according to a survey and plan of said township made by E. Hanson, in 1893, and recorded in the Aroostook County Registry of Deeds, northern registry district. Said lot is reputed to be owned by Xavier Daigle and contains one hundred twenty-three acres, more or less T. NO. 17, R. 5, W. E. L. S., part of, being lot 3 of the settlers' lots, so called, according to a survey and plan of said township made by E. Hanson, in 1893, and recorded in the Aroostook County Registry of Deeds, northern registry district. Said lot is reputed to be owned by Chrystom Daigle and contains one hundred twenty-seven acres, more or less T. NO. 17, R. 5, W. E. L. S., part of, being lot 4 of the settlers' lots, so called, according to a survey and plan of said township made by E. Hanson, in 1893, and recorded in the Aroostook County Registry of Deeds, northern registry district. Said lot is remuted to be owned by Henry Daigle and contains ninety acres, more or less T. NO. 17, R. 5, W. E. L. S., part of, being lot 5 of the settlers' lots, so called, according to a survey and plan of said township made by E. Hanson, in 1833, and recorded in the Aroostook County Registry of Deeds, northern registry district. Said lot is reputed to be owned by David Lagasse and contains one hundred twenty-three acres, more or less_____ T. NO. 17, R. 5, W. E. L. S., part of, being lot 6 of the settlers lots, so called, according to a survey and plan of said township made by E. Hanson, in 1893, and recorded in the Aroostook County Registry of Deeds, northern registry district. Said lot is reputed to be owned by Landore Daigle and contains seventytwo acres, more or less T. NO. 17, R. 5, W. E. L. S., part of, being lot 7 of the settlers' lots, so called, according to a survey and plan of said township made by E. Hanson, in 1893, and recorded in the Aroostook County Registry of Deeds, northern registry district. Said lot is reputed to be owned by Honore Pelletier and contains one

hundred two acres, more or less

- Ninety cents-----90 Ninety-three cents 93 95 Ninetv-five cents Sixty-eight cents 68 Ninety-two cents_____ 92 43 Korty-three cents 61 Sixty-one cents-----
- STATE TAX

Townships.	Tax.	
C. NO. 17, R. 5, W. E. L. S., part of, being lot 8 of the settlers' lots, so called, according to a survey and plan of said township made by E. Hanson, in 1893, and recorded in the Aroostook County Registry of Deeds, northern registry district, containing one hundred eleven acres, more or less	Sixty-seven cents	
C. NO. 17, R. 5, W. E. L. S., part of, being lot 9 of the settlers' lots. so called, according to a survey and plan of said township made by E. Hanson, in 1893, and recorded in the Aroostook County Registry of Deeds, northern registry district, said lot containing eighty-two acres, more or less	Forty-nine cents	49
C. NO. 17, R. 5, W. E. L. S., part of, being lot 10 of the settlers' lots. so called, according to a survey and plan of said township made by E. Hanson, in 1393, and recorded in the Aroostook County Registry of Deeds, northern registry district, said lot containing eighty-three acres, more or less.	Fifty cents	50
C. NO. 17. R. 5. W. E. L. S., part of, being lot 11 of the settlers' lots. so called, according to a survey and plan of said township made by E. Hauson, in 1893, and recorded in the Aroostook County Registry of Deeds, northern registry district, said lot containing fifty-three acres, more or less	Thirty-two cents	32
C. NO. 17, R. 5, W. E. L. S., part of, being lot 12 of the settlers' lots, so called, according to a survey and plan of said township made by E. Hanson, in 1593, and recorded in the Aroostook County Registry of Deeds, northern registry district. Said lot is reputed to be owned by Alexis Martin and contains fifty-three acres, more or less	Thirty-two cents	32
C. NO. 17, R. 5, W. E. L. S., part of, being lot 13 of the settlers' lots, so called, according to a survey and plan of said township made by E. Hanson, in 1893, and recorded in the Aroostook County Registry of Deeds, northern registry district. Said lot is reputed to be owned by Catherine Ouillette and contains sev- enty-three acres, more or less.	Forty-four cents	

836 Снар. 445

STATE TAX.

.

T. NO. 17, R. 5, W. E. L. S., part of, being lot 14 of the settlers' lots, so called, according to a survey and plan of said township made by E. Hanson, in 1893, and recorded in the Aroostook County Registry of Deeds, northern registry district. Said lot is reputed to be owned by Sasson Ouillette and contains eightynine acres, more or less-----53 Firty-three cents T. NO. 17. R. 5, W. E. L. S., part of, being lot 15 of the settlers' lots, so called, according to a survey and plan of said township made by E. Hanson, in 1893, and recorded in the Aroostook County Registry of Deeds, northern registry district. Said lot is reputed to be owned by Benjamin Ouillette and contains eighty-eight acres, more or less_____ 53 Fifty-three cents------T. NO. 17, R. 5, W. E. L. S., part of, being lot 16 of the settlers' lots, so called, according to a survey and plan of said township made by E. Hanson, in 1893, and recorded in the Aroostook County Registry of Deeds, northern registry district. Said lot is reputed to be owned by Emile Bouchard and contains fortyfive acres, more or less 27 Twenty-seven cents_____ T. NO. 17, R. 5, W. E. L. S., part of, being lot 17 of the settlers' lots, so called, according to a survey and plan of said township made by E. Hanson, in 1893, and recorded in the Aroostook County Registry of Deeds, northern registry district. Said lot is reputed to be owned by Maximo Marquis, and contains one hundred thirty acres, more or less 78Seventy-eight cents_____ T. NO. 17, R. 5, W. E. L. S., part of, being lot 18 of the settlers' lots, so called, according to a survey and plan of said township made by E. Hanson, in 1893, and recorded in the Aroostook County Registry of Deeds, northern registry district. Said lot contains one hundred eighteen acres, more or less 70 Seventy cents T. NO. 17, R. 5. W. E. L. S., part of, being lot 19 of the settlers' lots, so called, according to a survey and plan of said township made by E. Hanson. in 1893, and recorded in the Aroostook County Registry of Deeds, northern registry district. Said lot is reputed to be owned by Magloire Martin and contains seventy-47 Forty-seven cents_____ nine acres, more or less T. NO. 17, R. 5, W. E. L. S., part of, being lot 20 of the settlers' lots, so called, according to a survey and plan of said township made by E. Hanson, in 1893, and recorded in the Aroostook County Registry of Deeds, northern registry district. Said lot 75 Seventy-five cents_____ contains one hundred twenty-five acres, more or less

STATE TAX.



837 445

AROOSTOOK COUN	TY WILD LANDS-Continued.	
Townships.	Tax.	
T. NO. 17, R. 5. W. E. L. S., part of, being lot 21 of the settlers' lots, so called, according to a survey and plan of said township made by E. Hanson, in 1893, and recorded in the Aroostook County Registry of Deeds, northern registry district. Said lot contains one hundred sixteen acres, more or less	Seventy cents	70
T. NO. 17, R. 5, W. E. L. S., part of, being lot 22 of the settlers' lots, so called, according to a survey and plan of said township made by E. Hanson, in 1893, and recorded in the Aroostook County Registry of Deeds, northern registry district. Said lot is reputed to be owned by Maxime Marquis and contains ninety- seven acres, more or less	Fifty-eight cents	'58
F. NO. 17, R. 5, W. E. L. S., part of, being lot 23 of the settlers' lots, so called, according to a survey and plan of said township made by E. Hanson, in 1893, and recorded in the Aroostook County Registry of Deeds, northern registry district. Said lot contains fifty-eight acres, more or less	Thirty-five cents	35
F. NO. 17, R. 5. W. E. L. S. part of, being lot 24 of the settlers' lots. so called, according to a survey and plan of said township made by E. Hanson, in 1893, and recorded in the Aroostook County Registry of Deeds, northern registry district. Said lot contains thirty-nine acres, more or less	Twenty-three cents	23
NO. 17, R. 5, W. E. L. S., part of, being lot 25 of the settlers' lots, so called, according to a survey and plan of said township made by E. Hanson, in 1933, and recorded in the Aroostook County Registry of Deeds, northern registry district. Said lot is reputed to be owned by Paul Lachance and contains fifty-two acres, more or less	Thirty-one cents	
F. NO. 17, R. 5, W. E. L. S., part of, being lot 26 of the settlers' lots, so called, according to a survey and plan of said township made by E. Hanson, in 1893, and recorded in the Aroostook County Registry of Deeds, northern registry district. Said lot is reputed to be owned by Sasson Ouillette and contains sixty- nine acres, more or less	Forty-one cents	41

838 Снар. 445

•

•

STATE TAX.


T. NO. 17. R. 5. W. E. L. S., part of, being lot 27 of the settlers' lots, so called, according to a survey and plan of said township made by E. Hanson, in 1893, and recorded in the Aroostook County Registry of Deeds, northern registry district. Said lot is reputed to be owned by Archilo Michaud and contains forty- five acres, more or less	Twenty-seven cents	27
T. NO. 17, R. 5, W. E. L. S., part of, being lot 28 of the settlers' lots, so called, according to a survey and plan of said township made by E. Hanson, in 1893, and recorded in the Aroostook County Registry of Deeds, northern registry district. Said lot is reputed to be owned by Alexis Martin and contains forty- four acres, more or less	Twenty-six cents	26
T. NO. 17, R. 5, W. E. I. S., part of, being lot 100 of the settlers' lots, so called, according to a survey and plan of said township made by E. Hanson, in 1893, and recorded in the Aroostook County Registry of Deeds, northern registry district. Said lot contains one hundred seven acres, more or less	Eighty-one cents	81
T. NO. 17, R. 5, W. E. L. S., part of, being lot 101 of the settlers' lots, so called, according to a survey and plan of said township made by E. Hanson, in 1893, and recorded in the Aroostook County Registry of Deeds, northern registry district. Said lot is reputed to be owned by Bartellme Pelletier and contains sev- enty-live acres, more or less	- Fifty-six cents	56
T. NO. 17, R. 5, W. E. L. S., part of, being lots 200 and 201 of the settlers' lots, so called, according to a survey and plan of said township made by E. Hanson, in 1893, and recorded in the Aroostook County Registry of Deeds, northern registry district. Said lots contain eighty-two acres, more or less	Sixty-two cents	62
T. NO. 17, R. 5, W. E. L. S., part of, being lot 202 of the settlers' lots, so called, according to a survey and plan of said township made by E. Hanson, in 1893, and recorded in the Aroostook County Registry of Deeds, northern registry district. Said lot contains thirty-seven acres, more or less		23
T. NO. 17, R. 5. W. E. L. S., part of, being lot 203 of the settlers' lots, so called, according to a survey and plan of said township made by E. Hanson, in 1893, and recorded in the Aroostook County Registry of Deeds, northern registry district. Said lot contains forty-nine acres, more or less	Thirty-seven cents	37

STATE TAX.

AROOSTOOK COUNTY WILD LANDS-Continued.

Townships.	Tax.	
T. NO. 17, R. 5, W. E. L. S., part of, being lot 204 of the settlers' lots, so called, according to a survey and plan of said township made by E. Hanson, in 1893, and recorded in the Aroostook County Registry of Deeds, northern registry district. Said lot contains seventy-two acres, more or less	Fifty-four cents	54
T. NO. 17, R. 5, W. E. L. S., part of, being lot 285 of the settlers' lots, so called, according to a survey and plan of said township made by E. Hanson, in 1893, and recorded in the Aroostook County Registry of Deeds, northern registry district. Said lot contains thirty-two acres, more or less	Twenty-four cents	24
T. NO. 17, R. 5, W. E. L. S., part of, being lot 286 of the settlers' lots, so called, according to a survey and plan of said township made by E. Hanson, in 1893, and recorded in the Aroostook County Registry of Deeds, northern registry district. Said lot contains thirty-three acres, more or less	Twenty-five cents	25
T. NO. 17, R. 5, W. E. L. S., part of, being lot 287 of the settlers' lots, so called, according to a survey and plan of said township made by E. Hanson, in 1893, and recorded in the Aroostook County Registry of Deeds, northern registry district. Said lot contains twenty-two acres, more or less	Seventeen cents	17
T. NO. 17, R. 5, W. E. L. S., part of, being lot 288 of the settlers' lots, so called, according to a survey and plan of said township made by E. Hanson, in 1893, and recorded in the Aroostook County Registry of Deeds, northern registry district. Said lot contains twenty acres more or less	Fifteen cents	15
T. NO. 17, R. 5, W. E. L. S., part of, being lot 239 of the settlers' lots, so called, according to a survey and plan of said township made by E. Hanson, in 1893, and recorded in the Aroostook County Registry of Deeds, northern registry district. Said lot contains twenty-four acres, more or less	Eighteen cents	18

- T. NO. 17, R. 5, W. E. L. S., part of, being lot 290 of the settlers' lots, so called, according to a survey and plan of said township made by E. Hanson, in 1393, and recorded in the Aroostook County Registry of Deeds, northern registry district. Said lot contains twenty-six acres, more or less.
- T. NO. 17, R. 5, W. E. L. S., part of, being lot 292 of the settlers' lots, so called, according to a survey and plan of said township made by E. Hanson, in 1893, and recorded in the Aroostook County Registry of Deeds, northern registry district. Said lot is reputed to be owned by Henry Corceveau and contains fifty acres, more or less.
- T. NO. 17, R. 5, W. E. L. S., part of, being lot 293 of the settlers' lots, so called, according to a survey and plan of said township made by E. Hanson, in 1893, and recorded in the Aroostook County Registry of Deeds, northern registry district. Said lot is reputed to be owned by Louis Tardiff and contains ninetythree acres, more or less......
- T. NO. 17. R. 5, W. E L. S., part of, being lot 294 of the settlers' lots, so called, according to a survey and plan of said township made by E. Hanson, in 1893, and recorded in the Aroostook County Registry of Deeds, northern registry district. Said lot is reputed to be owned by Octave Rosignolle and contains seventy-one acres, more or less______
- T. NO. 17, R. 5, W. E. L. S., part of, being lot 296 of the settlers' lots. so called. according to a survey and plan of said township made by E. Hanson, in 1893, and recorded in the Aroostook County Registry of Deeds, northern registry district. Said lot is reputed to be owned by Joseph Derosier and contains fiftyeight acres, more or less______



AROOSTOOK COUNTY WILD LANDS-Continued.

Townships.	Tax.	
T. NO. 17, R. 5, W. E. L. S., part of, being lot 297 of the settlers' lots, so called, according to a survey and plan of said township made by E. Hanson, in 1993, and recorded in the Aroostook County Registry of Deeds, northern registry district. Said lot is reputed to be owned by Edward Garneau and contains twen- ty-two acres, more or less.	Seventeen cents	17
T. NO. 17, R. 5, W. E. L. S., part of, being lot 298 of the settlers' lots, so called, according to a survey and plan of said township made by E. Hanson, in 1893, and recorded in the Aroostook County Registry of Deeds, northern registry district. Said lot is reputed to be owned by Aimaible Ayotte and contains forty- three acres, more or less	Thirty-two cents	32
T. NO. 17, R. 5, W. E. L. S., part of, being lot 299 of the settlers' lots, so called, according to a survey and plan of said township made by E. Hanson, in 1893, and recorded in the Aroostook County Registry of Deeds, northern registry district. Said lot is reputed to be owned by Larain Derosier and contains seventy- four acres, more or less	Fifty-six cents	56
P. NO. 17, R. 5, W. E. L. S., part of, being lot A in the southeast part of said township, according to a survey and plan of said township made by E. Hanson, in 1998, and recorded in the Aroos- took County Registry of Deeds, northern registry district. Said lot is reputed to be owned by Joseph Geurette and contains six- teen acres, more or less	Fourteen cents	14
F. NO. 17. R. 5. W. E. L. S., part of, being lot B in the southeast part of said township, according to a survey and plan of said township made by E. Hanson, in 1393, and recorded in the Aroos- took County Registry of Deeds, northern registry district. Said lot is reputed to be owned by Charles Bouchard and contains seventeen acres, more or less.	Fifteen cents	15

STATE TAX.

OXBOW PLANTATION, (formerly T. No. 9, R. 6, W. E. L. S.), according to a survey and plan made by Cunningham & Barker in 1839 and recorded in the Aroostook County Registry of Deeds, plan book 5, page 25, said plantation containing twenty thou- sand acres, more or less	Two hundred ten dollars	210 00	
T. NO. 10, R. 6, W. E. L. S., part of, being the north half of said township, in common and undivided, according to a survey and plan of said north half township made and returned to the Land Office of the State of Maine by William Dwelley, Jr., in 1849. Said north half is reputed to be owned by D. Pingree, et als, and contains, exclusive of Public Lot, eleven thousand forty acres, more or less.	One hundred thirty-two dollars and forty-eight cents	132 45	
T. NO. 10. R. 6, W. E. L. S., part of, being the south half of said township, in common and undivided, according to a survey and plun of said south half township made and returned to the Land Office of the State of Maine by William Dwelley, Jr., in 1849. Said south half is reputed to be owned by the S. H. Blake estate and contains, exclusive of Public Lot, eleven thousand forty acres, more or less	Ninety-nine dollars and thirty-six cents	99 36	č
GARFIELD PLANTATION, (formerly T. No. 11, R. 6, W. E. L. S.), according to a survey and plan of said plantation made and returned to the Land Office of the State of Maine by J. & J. C. Norris, in 1826, said plantation containing twenty-one thousand five hundred forty-four acres, more or less	Two hundred ninety dollars and eighty-four cents	290 84	1
NASHVILLE PLANTATION, (formerly T. No. 12, R. 6, W. E. L. S.), according to a survey and plan of said plantation made and returned to the Land Office of the State of Maine by J. & J. C. Norris, in 1826, said plantation containing twenty-two thousand forty acres, more or less	Two hundred ninety-seven dollars and fifty-four cents	297 54	
T. NO. 14, R. 6, W. E. L. S., in common and undivided, according to a survey and plan of said township made and returned to the Land Office of the State of Maine by J. & J. C. Norris, in 1826. Said township is reputed to be owned by Louise J. Sawyer, et als, and contains, exclusive of Public Lot, twenty-two thousand eighty acres, more or less	Two hundred sixty-four dollars and ninety-six cents	26 4 96	

.

AROOSTOOK COUNTY WILD LANDS-Continued.

.

Townships.	Tax.	
T. NO. 15, R. 6, W. E. L. S., part of, being the east half of said township, in common and undivided, according to a survey and plan of said township made and returned to the Land Office of the State of Maine by J. & J. C. Norris, in 1328. Said east half is reputed to be owned by the E. G. Dunn estate, et als, and contains, exclusive of Public Lot, eleven thousand twenty acres, more or less	One hundred thirty-two dollars and twenty-four cents	132 24
I. NO. 15, R. 6, W. E. L. S., part of, being the west half of said township, in common and undivided, with the exception of cer- tain settlers' lots surveyed by Zebulon Bradley in 1844, accord- ing to a survey and plan of said township made and returned to the Land Office of the State of Maine by J. & J. C. Norris, in 1826. Said west half is reputed to be owned by William C. Donnell, et als, and contains, exclusive of Public Lot, nine thou- sand three hundred eighty acres, more or less.	One hundred twelve dollars and fifty-six cents	112 56
P. NO. 15, R. 6, W. E. L. S., part of, being lot 1 in the west half of said township, according to a survey and plan of said town- ship by Zebulon Bradley, in 1344. Said lot contains one hun- dred six acres, more or less	One dollar and twenty-seven cents	1 27
F. NO. 15, R. 6, W. E. L. S., part of, being lot 2 in the west half of said township, according to a survey and plan of said town- ship made and returned to the Land Office of the State of Maine by Zebulon Bradley, in 1844. Said lot contains ninety- four acres, more or less	One dollar and thirteen cents	1 13
C. NO. 15, R. 6, W. E. L. S., part of, being lot 3 in the west half of said township, according to a survey and plan of said town- ship made and returned to the Land Office of the State of Maine by Zebulon Bradley, in 1844. Said lot contains ninety acres, more or less	One dollar and eight cents	1 08
F. NO. 15, R. 6, W. E. L. S., part of, being lot 4 in the west half of said township, according to a survey and plan of said town- ship made and returned to the Land Office of the State of Maine by Zebulon Bradley, in 1844. Said lot contains one hun- dred eight acres, more or less	One dollar and thirty cents	1 30

T. NO. 15, R. 6, W. E. L. S., part of, being lot 5 in the west half of said township, according to a survey and plan of said town- ship made and returned to the Land Office of the State of Maine by Zebulon Bradley, in 1844. Said lot contains one hun- dred seven acres, more or less	One dollar and twenty-eight cents	1 28	
T. NO. 15, R. 6, W. E. L. S., part of, being lot 6 in the west half of said township, according to a survey and plan of said town- ship made and returned to the Land Office of the State of Maine by Zebulon Bradley, in 1344. Said lot contains eighty acres, more or less	Ninety-six cents	96	-
T. NO. 15, R. 6, W. E. L. S., part of, being lot 7 in the west half of said township, according to a survey and plan of said town- ship made and returned to the Land Office of the State of Maine by Zebulon Bradley, in 1844. Said lot contains ninety- two acres, more or less.	One dollar and ten cents	1 10	
T. NO. 15, R. 6, W. E. L. S., part of, being lot 8 in the west half of said township, according to a survey and plan of said town- ship made and returned to the Land Office of the State of Maine by Zebulon Bradley, in 1844. Said lot contains fifty- seven acres, more or less	Sixty-eight cents	68	STATE
T. NO. 15, R. 6, W. E. L. S., part of, being lot 9 in the west part of said township, according to a survey and plan of said town- ship made and returned to the Land Office of the State of Maine by Zebulon Bradley, in 1844. Said lot contains one hun- dred seven acres, more or less	One dollar and twenty-eight cents	1 28	TAX.
T. NO. 15, R. 6, W. E. L. S., part of, being lot 10 in the west part of said township, according to a survey and plan of said town- ship made and returned to the Land Office of the State of Maine by Zebulon Bradley, in 1844. Said lot contains ninety- four acres, more or less	One dollar and thirteen cents	1 13	
T. NO. 15, R. 6, W. E. L. S., part of, being lot 13 in the west half of said township, according to a survey and plan of said town- ship made and returned to the Land Office of the State of Maine by Zebulon Bradley, in 1844. Said lot contains one hun- dred three acres, more or less	One dollar and twenty-four cents	1 24	
T. NO. 15. R. 6, W. E. L. S., part of, being lot 15 in the west part of said township, according to a survey and plan of said town- ship made and returned to the Land Office of the State of Maine by Zebulon Bradley, in 1844. Said lot contains ninety acres, more or less	One dollar and eight cents	1 08	

Townships.	Tax.	
2. NO. 15. R. 6, W. E. L. S., part of, being lot 17 in the west part of said township, according to a survey and plan of said town- ship made and returned to the Land Office of the State of Maine by Zebulon Bradley in 1844. Said lot contains one hun- dred twelve acres, more or less	One dollar and thirty-four cents	1 34
. NO. 15, R. 6, W. E. L. S., part of, being lot 19, in the west part of said township, according to a survey and plan of said town- ship made and returned to the Land Office of the State of Maine by Zebulon Bradley, in 1844. Said lot contains seventy- two acres, more or less	Eighty-six cents	8 6
. NO. 15, R. 6, W. E. L. S., part of, being lot 21, in the west half of said township, according to a survey and plan of said town- ship made and returned to the Land Office of the State of Maine by Zebulon Bradley, in 1844. Said lot contains thirty-two acres, more or less	Thirty-eight cents	38
NO. 15, R. 6, W. E. L. S., part of, being lot 23, in the west part of said township, according to a survey and plan of said town- ship made and returned to the Land Office of the State of Maine by Zebulon Bradley, in 1844. Said lot contains one hun- dred acres, more or less	One dollar and twenty cents	1 20
NO. 15, R. 6, W. E. L. S., part of, being lot 24, in the west half of said township, according to a survey and plan of said town- ship made and returned to the Land Office of the State of Maine by Zebulon Bradley, in 1844. Said lot contains ninety- eight acres, more or less	One dollar and eighteen cents	1 13
NO. 15, R. 6, W. E. L. S., part of, being lot 25, in the west half of said township, according to a survey and plan of said town- ship made and returned to the Land Office of the State of Maine by Zebulon Bradley, in 1844. Said lot contains ninety- eight acres, more or less	One dollar and eighteen cents	1 18

AROOSTOOK COUNTY WILD LANDS-Continued.

.846 Снар. 445

STATE T

TAX.

C. NO. 16, R. 6, W. E. L. S., in common and undivided, according to a survey and plan of said township made and returned to the Land Office of the State of Maine by J. & J. C. Norris, in 1826. Said township is reputed to be owned by D. Pingree, et als, and contains, exclusive of Public Lot, twenty-two thousand eighty acres, more or less	One hundred thirty-two dollars and forty-eight cents	132 48
2. NO. 9 ,R. 7, W. E. L. S., in common and undivided, according to a survey and plan of said township made and returned to the Land Office of the State of Maine by J. & J. C. Norris, in 1826. Said township is reputed to be owned by David Pingree, et als, and contains, exclusive of Public Lot, twenty-two thou- sand eighty acres, more or less	Two hundred ninety-eight dollars and eight cents	2 95 08
NO. 10, R. 7, W. E. L. S., in common and undivided, according to a survey and plan of said township made and returned to the Land Office of the State of Maine by J. & J. C. Norris, in 1826. Said township is reputed to be owned by David Pingree, et als, and contains, exclusive of Public Lot, twenty-two thou- sand forty acres, more or less	Two hundred ninety-seven dollars and fifty-four cents	297 54
F. NO. 11, R. 7, W. E. L. S., part of, being the east half of said township, in common and undivided, according to a survey and plan of said township made and returned to the Land Office of the State of Maine by J. & J. C. Norris, in 1826. Said east half is reputed to be owned by the Bradley Land & Lumber Co., et als, and contains, exclusive of Public Lot, eleven thousand twenty acres, more or less	One hundred thirty-two dollars and twenty-four cents	132 24
P. NO. 11, R. 7, W. E. L. S., part of, being the west half of said township, in common and undivided, according to a survey and plan of said township made and returned to the Land Office of the State of Maine by J. & J. C. Norris, in 1826. Said west half is reputed to be owned by David Pingree, et als, and contains, exclusive of Public Lot, eleven thousand twenty acres, more or less	One hundred thirty-two dollars and twenty-four cents	132 24
F. NO. 12, R. 7, W. E. L. S., in common and undivided, according to a survey and plan of said township made and returned to the Land Office of the State of Maine by J. & J. C. Norris, in 1836. Said township is reputed to be owned by E. G. Dunn, Jr., et als. and contains, exclusive of Public Lot, twenty-two thou- sand forty acres, more or less	Two bundred sixty-four dollars and forty-eight cents	264 4 8

STATE TAX.

847 ____ Снар. 445

П

AROOSTOOK COUNTY WILD LANDS-Continued.

Townships.	Tax.	
F. NO. 13, R. 7, W. E. L. S., part of, being all the pine and spruce timber which was standing on said township on December 3, 1850, and now remaining. Said pine and spruce timber is re- puted to be owned by Louise J. Sawyer	Eighty-two dollars and sixty-five cents	82 65
P. NO. 13, R. 7, W. E. L. S., in common and undivided, being the soil of said township, according to a survey and plan made and returned to the Land Office of the State of Maine by J. & J. C. Norris, in 1826, and also all the growth on said township, except the pine and spruce timber which was standing thereon Decem- ber 3, 1850, and now remaining. Said soil and other growth is reputed to be owned by F. A. Powers, et als, and contains, ex- clusive of Public Lot, twenty-two thousand forty acres, more or less	One hundred eighty-one dollars and eighty-three cents	151 83
C. NO. 14, R. 7, W. E. L. S., part of, in common and undivided, being the south half and the northeast quarter of said township, according to a survey and plan of said township made and re- turned to the Land Office of the State of Maine by J. & J. C. Norris, in 1826. Said three-quarters is reputed to be owned by J. P. Bass, et als, and contains, exclusive of Public Lot, sixteen thousand five hundred acres, more or less	Two hundred twenty-two dollars and seventy-five cents	222 75
NO. 14. R. 7. W. E. L. S., part of, in common and undivided, being the northwest quarter of said township, according to a survey and plan of said township made and returned to the Land Office of the State of Maine by J. & J. C. Norris, in 1826. Said quarter is reputed to be owned by the Jenness Land Co., et als, and contains, exclusive of Public Lot, five thousand five hundred forty acres, more or less	One hundred thirty-four dollars and seventy-nine cents	134 79
IILL PLANTATION, (formerly T. No. 15, R. 7, W. E. L. S.), according to a survey and plan of said township made by F. G. Quincy in 1396, containing twenty-two thousand eighty acres, more or less	Two hundred sixty-four dollars and ninety-six cents	2 64 96 ·

STATE TAX.

TNO 0 P 2 W F I S in common and an initial counting		
F. NO. 9, R. 8, W. E. L. S., in common and undivided, according to a survey and plan of said township made and returned to the Land Office of the State of Maine by Isaac S. Small, in 1848. Said township is reputed to be owned by D. Pingree, et als, and contains, exclusive of Public Lot, twenty-one thousand six hun- dred ninety-two acres, more or less	Two hundred sixty dollars and thirty cents	260-30
C. NO. 10, R. S, W. E. L. S., in common and undivided, according to a survey and plan of said township made and returned to the Land Office of the State of Maine by Isaac S. Small, in 1848. Said township is reputed to be owned by S. H. Blake estate, et als, and contains, exclusive of Public Lot, twenty-two thousand six hundred sixteen acres, more or less	Two hundred seventy-one dollars and thirty-nine cents	271 39
NO. 11, R. 8, W. E. L. S., in common and undivided, according to a survey and plan of said township made and returned to the Land Office of the State of Maine by Isaac S. Small, in 1848. Said township is reputed to be owned by D. Pingree, et als, and contains, exclusive of Public Lot, twenty-two thousand five hundred sixty acres, more or less	Two hundred seventy dollars and seventy-two cents	2 70 72
NO. 12, R. 8, W. E. L. S., in common and undivided, according to a survey and plan of said township made and returned to the Land Office of the State of Maine by Isaac S. Small, in 1848. Said township is reputed to be owned by the William B. Hay- ford estate, et als, and contains, exclusive of Public Lot, twenty- two thousand six hundred seventy-nine acres, more or less	Two hundred seventy-two dollars and fifteen cents	272 15
NO. 13, R. 8, W. E. L. S., in common and undivided, according to a survey and plan of said township made and returned to the Land Office of the State of Maine by Isaac S. Small, in 1848. Said township is reputed to be owned by D. Pingree, et als, and contains, exclusive of Public Lot, twenty-two thousand five hun- dred eighty-two acres, more or less	Two hundred fifty-four dollars and five cents	254 05
NO. 14, R. 8, W. E. L. S., in common and undivided, according to a survey and plan of said township made and returned to the Land Office of the State of Maine by Isaac S. Small, in 1848. Said township is reputed to be owned by the Jenness Land Co., et als, and contains, exclusive of Public Lot, twenty-two thou- sand thirty-four acres, more or less	Two hundred sixty-four dollars and forty-one cents	264 41

.

54 4

STATE TAX.

850 Снар. 445

STATE TAX,

AROOSTOOK COUNTY WILD LANDS-Continued.

Townships.	Tax.	-
T. NO. 15, R. 8, W. E. L. S., part of, being the north half of said township, in common and undivided, according to a survey and plan of said township made and returned to the Land Office of the State of Maine by Isaac S. Small, in 1848. Said north half is reputed to be owned by J. P. Bass. et als, and contains, exclu- sive of Public Lot, ten thousand four hundred eighteen acres, more or less	One hundred one dollars and fifty-eight cents	. 101 53
T. NO. 15, R. 8, W. E. L. S., part of, being the south half of said township, in common and undivided, according to a survey and plan of said township made and returned to the Land Office of the State of Maine by Isaac S. Small, in 1848. Said south half is reputed to be owned by the estate of Geo. and Heirs of I. Stet- son and contains, exclusive of Public Lot, ten thousand four hundred eighteen acres, more or less	One hundred one dollars and fifty-eight cents	101 58
T. NO. 16, R. 8, W. E. L. S., in common and undivided, according to a survey and plan of said township made and returned to the Land Office of the State of Maine by Isaac S. Small, et al, in 1848. Said township is reputed to be owned by the William B. Hayford estate, et als, and contains, exclusive of Public Lot, twenty-two thousand four hundred forty-seven acres, more or less	Two hundred eighteen dollars and eighty-six cents	213 36
T. NO. 11. R. 9, W. E. L. S., according to a survey and plan of said township made and returned to the Land Office of the State of Maine by Small & Barker, in 1343. Said township is reputed to be owned by S. H. Blake estate, et als, in common and un- divided, and contains, exclusive of Public Lot, twenty-three thousand sixty-six acres, more or less	Two hundred forty-two dollars and nineteen cents	24 3 19
T. NO. 12, R. 9, W. E. L. S., in common and undivided, according to a survey and plan of said township made and returned to the Land Office of the State of Maine by Small & Barker, in 1843. Said township is reputed to be owned by D. Pingree, et als, and contains, exclusive of Public Lot, twenty-two thousand six hun- dred two acres, more or less	Two hundred fifty-four dollars and twenty-seven cents	254 27

T. NO. 13, R. 9, W. E. L. S., in common and undivided, according to a survey and plan of said township made and returned to the Land Office of the State of Maine by Small & Barker, in 1848. Said township is reputed to be owned by D. Pingree, et als, and contains, exclusive of Public Lot, twenty-two thousand one hun- dred twenty-three acres, more or less	Two hundred forty-eight dollars and eighty-eight cents	243 38
T. NO. 14, R. 9, W. E. L. S., in common and undivided, according to a survey and plan of said township made and returned to the Land Office of the State of Maine by Small & Barker, in 1848. Said township is reputed to be owned by D. Pingree, et als, and contains, exclusive of Public Lot, twenty-one thousand seven hundred sixty-four acres, more or less	One hundred ninety-five dollars and eighty-eight cents	195 83
T. NO. 15, R. 9, W. E. L. S., in common and undivided, according to a survey and plan of said township made and returned to the Land Office of the State of Maine by Small & Barker, in 1848, Said township is reputed to be owned by D. Pingree, et als, and contains, exclusive of Public Lot, twenty thousand nine hun- dred sixty-seven acres, more or less	One hundred eighty-eight dollars and seventy cents	188 70
T. NO. 16, R. 9, W. E. L. S., in common and undivided, according to a survey and plan of said township made and returned to the Land Office of the State of Maine by Isaac S. Small, in 1848. Said township is reputed to be owned by D. Pingree, et als, and contains, exclusive of Public Lot, twenty-two thousand three bundred forty acres, more or less	Two hundred seventeen dollars and eighty-one cents	217 31
T. NO. 11, R. 10, W. E. L. S., in common and undivided, according to a survey and plan of said township made and returned to the Land Office of the State of Maine by Small & Barker, in 1848, Said township is reputed to be owned by the Henry F. Eaton estate, et als, and contains, exclusive of Public Lot, twenty-four thousand one hundred fifty-five acres, more or less	Two hundred eighty-nine dollars and eighty-six cents	289 56
T. NO. 12, R. 10, W. E. L. S., in common and undivided, according to a survey and plan of said township made and returned to the Land Office of the State of Maine by Small & Barker, in 1848. Said township is reputed to be owned by the E. G. Dunn estate, et als, and contains, exclusive of Public Lot, twenty-three thou- sand six hundred thirty-two acres, more or less	Two hundred forty-eight dollars and fourteen cents	243 1±

.

-

STATE TAX.

.

AROOSTOOK COUNTY WILD LANDS-Continued.

AROOSTOOK COUNTY WILD LANDS-Continued.		
Townships.	Tax.	
T. NO. 13, R. 10, W. E. L. S., in common and undivided, according to a survey and plan of said township made and returned to the Land Office of the State of Maine by Small & Barker, in 1848. Said township is reputed to be owned by the Henry F. Eaton estate, et als, and contains, exclusive of Public Lot, twenty- two thousand nine hundred ninety-four acres, more or less	Two hundred six dollars and ninety-five cents	206 95
T. NO. 14, R. 10, W. E. L. S., in common and undivided, according to a survey and plan of said township made and returned to the Land Office of the State of Maine by Isaac S. Small, in 1848. Said township is reputed to be owned by the Wm. B. Hayford estate, et als. and contains, exclusive of Public Lot, twenty-two thousand six hundred thirty-four acres, more or less	Two hundred three dollars and seventy-one cents	203 71
T. NO. 15, R. 10, W. E. L. S., in common and undivided, according to a survey and plan of said township made and returned to the Land Office of the State of Maine by Isaac S. Small, in 1848. Said township is reputed to be owned by D. Pingree, et als, and contains, exclusive of Public Lot, twenty-two thousand two hun- dred five acres, more or less	One hundred eighty-three dollars and nineteen cents	183 19
ALLEGASH PLANTATION, part of, being that part of said plantation formerly comprised in T. No. 16, R. 10, W. E. L. S., according to a survey and plan of said township made by Isaac S. Small, in 1845. Said part of said plantation contains nineteen thousand nine hundred fifty-five acres, more or less	One hundred forty-nine dollars and sixty-six cents	149 66
ALLEGASH PLANTATION, part of, being that part of said plantation formerly comprised in T. No. 17, R. 10, W. E. L. S., according to a survey and plan of said township made by Isaac S. Small, in 1845. Said part of said plantation contains twelve thousand three hundred twenty acres, more or less	Ninety-two dollars and forty cents	92 40
ALLEGASH PLANTATION, part of, being that part of said plantation formerly comprised in T. No. 16, R. 11, W. E. L. S., according to a survey and plan of said township made by Isaac S. Small, in 1845. Said part of said plantation contains twenty- one thousand five hundred seventy-one acres, more or less	One hundred forty-five dollars and sixty-one cents	145 61

One hundred sixty-four dollars and seven cents	164 07
Two hundred-three dollars and fifty-four cents	203 54
Two hundred forty-eight dollars and fifty cents	248 50
Two hundred thirty-three dollars and eighty-one cents	233 81
Two hundred dollars and thirty cents	. 200 30
One hundred one dollars and thirty cents	101 30
	Two hundred three dollars and fifty-four cents Two hundred forty-eight dollars and fifty cents Two hundred thirty-three dollars and eighty-one cents

.

STATE TAX.

1

.

AROOSTOOK COUNTY WILD LANDS-Continued.

Townships.	Tax.	
I. NO. 14, R. 11, W. E. L. S., part of, being the south half of said township, in common and undivided, according to a survey and plan of said township made and returned to the Land Office of the State of Maine by Small & Barker, in 1848. Said south half is reputed to be owned by D. Pingree, et als, and contains, ex- clusive of Public Lot, eleven thousand two hundred fifty-six acres, more or less.	One hundred one dollars and thirty-one cents	101 31
F. NO. 15. R. 11, W. E. L. S., part of, being the north half of said township, in common and undivided, according to a survey and plan of said township made and returned to the Land Office of the State of Maine by Isaac S. Small, et al, in 1848. Said north half is reputed to be owned by D. Pingree, et als, and contains, exclusive of Public Lot, ten thousand nine hundred forty-seven acres. more or less	Ninety dollars and thirty-one cents	90 31
T. NO. 15. R. 11, W. E. L. S., part of, being the south half of said township, in common and undivided, with the exception of 695 acres granted by the State of Maine to the Allegash Dam Co. under Chapter 448 of the Private Laws of 1851, according to a survey and plan of said township made and returned to the Land Office of the State of Maine by Isaac S. Small, et al, in 1848. Said south half is reputed to be owned by T. U. Coe, et als, and contains, exclusive of Public Lot, ten thousand two hundred fifty-two acres, more or less.	Eighty-four dollars and fifty-eight cents	84 58
T. NO. 15, R. 11. W. E. L. S., part of, being section Letter A, in the south half of said township, containing 695 acres and being the same tract of land that was granted by the State of Malne to the Allegash Dam Co. under Chapter 448 of the Private Laws of 1851, according to a survey and plan of said section made and returned to the Land Office of the State of Maine by John S. Webber, in 1849, and recorded in plan book 3 B, at page 33. Said section is reputed to be owned by the Maine Central Railroad Co. and contains six hundred ninety-five acres, more or less	Eight dollars and thirty-four cents	8 34

STATE TAX.

- T. NO. 13, R. 11, W. E. L. S., in common and undivided according to a survey and plan of said township made and returned to the Land Office of the State of Maine by Small & Barker, in 1845. Said township is reputed to be owned by D. Pingree, et als, and contains, exclusive of Public Lot, twenty-two thousand one hundred thirty-mine acres, more or less......
- T. NO. 11, R. 12, W. E. L. S., in common and undivided, according to a survey and plan of said township made and returned to the Land Office of the State of Maine by Noah Barker, in 1847. Said township is reputed to be owned by the American Realty Co., et als, and contains, exclusive of Public Lot, twenty-two thousand two hundred fifteen acres, more or less.
- T. NO. 12, R. 12, W. E. L. S., in common and undivided, according to a survey and plan of said township made and returned to the Land Office of the State of Maine by Noah Barker, in 1847. Said township is reputed to be owned by the S. F. Hersey estate, et als, and contains, exclusive of Public Lot, twenty-two thousand two hundred ninety-eight acres, more or less.
- T. NO. 14, R. 12. W. E. L. S., in common and undivided, according to a survey and plan of said township made and returned to the Land Office of the State of Maine by Small & Barker, in 1848. Said township is reputed to be owned by the Jenness Land Co., et als, and contains, exclusive of Public Lot, twenty-two thousand one hundred eighty-two acres, more or less.....
- One hundred ninety-nine dollars and twenty-six cents---199 26 Two hundred eighteen dollars and seven cents------218 07 Two hundred thirty-three dollars and twenty-six cents____ 233 26 Two hundred dollars and sixty-eight cents_____ 200 68 Two hundred dollars and twenty-five cents_____ 200 25 Two hundred thirty-two dollars and ninety-one cents-----232 91

STATE TAX.

856 Снар. 445

11

STATE TAX.

AROOSTOOK COUNTY WILD LANDS-Continued.

Townships.	Tax.	
C. NO. 15, R. 12, W. E. L. S., in common and undivided, according to a survey and plan of said township made and returned to the Land Office of the State of Maine by Small & Barker, in 1848. Said township is reputed to be owned by D. Pingree, et als, and contains, exclusive of Public Lot, twenty-one thousand four hun- dred eighty-four acres, more or less	One hundred ninety-three dollars and thirty-six cents	193 36
C. NO. 16, R. 12, W. E. L. S., in common and undivided, according to a survey and plan of said township made and returned to the Land Office of the State of Maine by Small & Barker, in 1845. Said township is reputed to be owned by D. Pingree, et als, and contains, exclusive of Public Lot, twenty-one thousand nine hun- dred seventeen acres, more or less	Two hundred seven dollars and ninety-four cents	207 94
P. NO. 17, R. 12, W. E. L. S., in common and undivided, according to a survey and plan of said township made and returned to the Land Office of the State of Maine by Small & Barker, in 1845. Said township is reputed to be owned by D. Pingree, et als, and contains, exclusive of Public Lot, twenty-two thousand thirty- seven acres, more or less	One hundred ninety-eight dollars and thirty-three cents	195 83
I. NO. 18, R. 12, W. E. L. S., part of, being the northeast quarter, in common and undivided, according to a survey and plan of said township made and returned to the Land Office of the State of Maine by Small & Barker, in 1845. Said quarter is reputed to be owned by D. Pingree, et als, and contains, exclusive of Public Lot, five thousand six hundred fifty-eight acres, more or less	Fifty dollars and ninety-two cents	50 92
I. NO. 18, R. 12, W. E. L. S., part of, being the southeast quarter, according to a survey and plan of said township made and re- turned to the Land Office of the State of Maine by Small & Barker, in 1845. Said quarter is reputed to be owned by the Isaac M. Bragg estate and contains, exclusive of Public Lot, five thousand six hundred fifty-eight acres, more or less	Fifty dollars and ninety-two cents	5 0 92

T. NO. 18, R. 12, W. E. L. S., part of, being the west half of said township, in common and undivided, according to a survey and plan of said township made and returned to the Land Office of the State of Maine by Small & Barker, in 1845. Said west half township is reputed to be owned by D. Pingree, et als, and con- tains, exclusive of Public Lot, ten thousand eight hundred six- teen acres, more or less	Ninety-seven dollars and thirty-four cents	97 34
T. NO. 19, R. 12, W. E. L. S., according to a survey and plan of said township made and returned to the Land Office of the State of Maine by Small & Barker, in 1845. Said township is reputed to be owned by W. W. Thomas, Jr., and contains, exclusive of Public Lot, twenty-five thousand eight hundred thirty-three acres, more or less	Two hundred thirty-two dollars and fifty cents	232 50
T. NO. 20, RANGES 11 AND 12, W. E. L. S., in common and un- divided, according to a survey and plan of said township made and returned to the Land Office of the State of Maine by Small & Barker, in 1845. Said township is reputed to be owned by David Pingree, et als, and contains, exclusive of Public Lot, thirty-four thousand nine hundred thirty-eight acres, more or less	Three hundred fourteen dollars and forty-four cents	314 44
T. NO. 11, R. 13, W. E. L. S., in common and undivided, according to a survey and plan of said township made and returned to the Land Office of the State of Maine by Noah Barker, in 1847. Said township is reputed to be owned by the American Realty Co., et als, and contains, exclusive of Public Lot, twenty-two thousand two hundred eighteen acres, more or less	Two hundred thirty-three dollars and twenty-nine cents	233 29
T. NO. 12, R. 13, W. E. L. S., in common and undivided, according to a survey and plan of said township made and returned to the Land Office of the State of Maine by Noah Barker, in 1847. Said township is reputed to be owned by the Harriet S. Gris- wold estate, et als, and contains, exclusive of Public Lot, twenty- two thousand one hundred thirty-seven acres, more or less	Two hundred fifteen dollars and eighty-four cents	215 84
T. NO. 13, R. 13, W. E. L. S., in common and undivided, according to a survey and plan of said township made and returned to the Land Office of the State of Maine by Noah Barker, in 1847. Said township is reputed to be owned by the Harriet S. Gris- wold estate, et als, and contains, exclusive of Public Lot, twenty- two thousand two hundred twenty-six acres, more or less	Two hundred thirty-three dollars and thirty-seven cents	233 37

Chap. 445

858 **Chap.** 445

STATE TAX.

AROOSTOOK COUNTY WILD LANDS-Continued.

Townships.	Tax.	
F. NO. 14. R. 13. W. E. L. S., in common and undivided, according to a survey and plan of said township made and returned to the Land Office of the State of Maine by Small & Barker, in 1845. Said township is reputed to be owned by D. Pingree, et als, and contains, exclusive of Public Lot, twenty-two thousand ninety- six acres, more or less	One hundred ninety-eight dollars and eighty-six cents	198 86
I. NO. 15, R. 13. W. E. L. S., in common and undivided, according to a survey and plan of said township made and returned to the Land Office of the State of Maine by Isaac S. Small, in 1845. Said township is reputed to be owned by D. Pingree, et als, and contains, exclusive of Public Lot, twenty-two thousand acres, more or less	One hundred ninety-eight dollars	198 0 0
I. NO. 16. R. 13, W. E. L. S., in common and undivided, according to a survey and plan of said township made and returned to the Land Office of the State of Maine by Small & Barker, in 1845. Said township is reputed to be owned by D. Pingree, et als, and contains, exclusive of Public Lot, twenty-two thousand thirty- eight acres, more or less.	One hundred ninety-eight dollars and thirty-four cents	1 98 3 4
I. NO. 17, R. 13, W. E. L. S., in common and undivided, according to a survey and plan of said township made and returned to the Land Office of the State of Maine by Small & Barker, in 1845. Said township is reputed to be owned by D. Pingree, et als, and contains, exclusive of Public Lot, twenty-two thousand two hun- dred ninety-nine acres, more or less	One hundred eighty-three dollars and ninety-seven cents	183 97
T. NO. 18, R. 13, W. E. L. S., in common and undivided, according to a survey and plan of said township made and returned to the Land Office of the State of Maine by Small & Barker, in 1845. Said township is reputed to be owned by D. Pingree, et als, and contains, exclusive of Public Lot, twenty thousand fifty-one acres, more or less.	One hundred sixty-five dollars and forty-two cents	165 42

- - T. NO. 12, R. 14, W. E. L. S., part of, being the east half of said township, in common and undivided, according to a survey and plan of said township made and returned to the Land Office of the State of Maine by Small & Barker, in 1848. Said east half is reputed to be owned by E. & I. K. Stetson, et als, and contains, exclusive of Public Lot, eleven thousand one hundred eleven acres, more or less.
 - T. NO. 12. R. 14. W. E. L. S., part of, being the west half of said township, in common and undivided, according to a survey and plan of said township made and returned to the Land Office of the State of Maine by Smull & Barker, in 1848. Said west half is reputed to be owned by D. Pingree, et als, and contains, exclusive of Public Lot, eleven thousand one hundred eleven acres, more or less______
 - T. NO. 13. R. 14, W. E. L. S., In common and undivided, according to a survey and plan of said township made and returned to the Land Office of the State of Maine by Small & Barker, in 1848. Said township is reputed to be owned by the E. G. Dunn estate, et als, and contains, exclusive of Public Lot, twenty-two thousand three hundred ninety-six acres, more or less......
 - T. NO. 14. R. 14. W. E. L. S., in common and undivided, according to a survey and plan of said township made and returned to the Land Office of the State of Maine by Small & Barker, in 1848. Said township is reputed to be owned by the E. G. Dunn estate, et als, and contains, exclusive of Public Lot, twenty-one thousand seven hundred fifty-one acres, more or less......
 - T. NO. 15. R. 14, W. E. L. S., in common and undivided, according to a survey and plan of said township made and returned to the Land Office of the State of Maine by Small & Barker, in 1848. Said township is reputed to be owned by the E. G. Dunn estate, et als. and contains, exclusive of Public Lot, twenty-one thousand nine hundred forty-five acres, more or less.....

Two hundred thirty dollars and eighty-nine cents	230 89
Ninety-nine dollars and ninety-nine cents	99 99
Ninety-one dollars and sixty-seven cents	91 67
Two hundred one dollars and fifty-six cents	201 56
$\mathrm{Two}\ \mathrm{hundred}\ \mathrm{twenty}\text{-}\mathrm{eight}\ \mathrm{dollars}\ \mathrm{and}\ \mathrm{thirty}\text{-}\mathrm{nine}\ \mathrm{cents}_{-}$	228 39
One hundred ninety-seven dollars and fifty cents	197 50

STATE TAX.

CHAP.	860
445	

AROOSTOOK COUNTY WILD LANDS-Continued.

Townships.	Tax.	
T. NO. 16, R. 14, W. E. L. S., in common and undivided, according to a survey and plan of said township made and returned to the Land Office of the State of Maine by Small & Barker, in 1845. Said township is reputed to be owned by D. Pingree, et als, and contains; exclusive of Public Lot, twenty-eight thousand five hundred nineteen acres, more or less.	Two hundred thirty-five dollars and twenty-eight cents	2 3 5 23
C. NO. 17, R. 14, W. E. L. S., in common and undivided, according to a survey and plan of said township made and returned to the Land Office of the State of Maine by Small & Barser, In 1845. Said township is reputed to be owned by D. Pingree, et als, and contains, exclusive of Public Lot, thirteen thousand two hun- dred sixty-five acres, more or less	Ninety-nine dollars and forty-nine cents	99 4 9
T. NO. 11, R. 15, W. E. L. S., part of, being the east half of said township, in common and undivided, according to a survey and plan of said township made and returned to the Land Office of the State of Maine by Small & Barker, in 1848. Said half town- ship is reputed to be owned by the S. F. Hersey estate, et als, and contains, exclusive of Public Lot, eleven thousand thirty- six acres, more or less	Ninety-nine dollars and thirty-two cents	99-32
I. NO. 11, R. 15, W. E. L. S., part of, being the west half of said township, in common and undivided, according to a survey and plan of said township made and returned to the Land Office of the State of Maine by Small & Barker, in 1848. Said west half is reputed to be owned by D. Pingree, et als, and contains, ex- clusive of Public Lot, eleven thousand thirty-six acres, more or less	Ninety-nine dollars and thirty-two cents	99 32
C. NO. 12, R. 15, W. E. L. S., in common and undivided, according to a survey and plan of said township made and returned to the Land Office of the State of Maine by Small & Barker, in 1848. Said township is reputed to be owned by D. Pingree, et als, and contains, exclusive of Public Lot, twenty-two thousand eighty- seven acres, more or less	One hundred sixty-five dollars and sixty-five cents	165 65

STATE TAX.

T. NO. 13. R. 15, W. E. L. S., in common and undivided, according to a survey and plan of said township made and returned to the Land Office of the State of Maine by Small & Barker, in 1848. Said township is reputed to be owned by T. U. Coe, et als, and contains, exclusive of Public Lot, twenty-two thousand two hundred sixty acres, more or less	Two hundred dollars and thirty-four cents	200 34
T. NO. 14, R. 15, W. E. L. S., in common and undivided, according to a survey and plan of said township made and returned to the Land Office of the State of Maine by Small & Barker, in 1848. Said township is reputed to be owned by the William B. Hay- ford estate, et als, and contains, exclusive of Public Lot, twenty- one thousand three hundred twenty-three acres, more or less	One hundred ninety-one dollars and ninety-one cents	191 91
T. NO. 15, R. 15, W. E. L. S., in common and undivided, according to a survey and plan of said township made and returned to the Land Office of the State of Maine by Small & Barker, in 1848. Said township is reputed to be owned by D. Pingree, et als, and contains, exclusive of Public Lot, twenty-one thousand six hun- dred fifteen acres, more or less	One hundred ninety-four dollars and fifty-four cents	19 1 51
T. NO. 11, R. 16, W. E. L. S., part of, being the northeast quarter of said township, in common and undivided, according to a sur- vey and plan of said township made and returned to the Land Office of the State of Maine by Small & Barker, in 1850. Said quarter is reputed to be owned by E. C. Burleigh, et als, and contains, exclusive of Public Lot, five thousand five hundred ten acres, more or less	Forty-one dollars and thirty-three cents	41 33
T. NO. 11, R. 16, W. E. L. S., part of, being the northwest quarter of said township, in common and undivided, according to a sur- vey and plan of said township made and returned to the Land Office of the State of Maine by Small & Barker, in 1850. Said quarter is reputed to be owned by William Engel, et als, and contains, exclusive of Public Lot, five thousand five hundred ten acres, more or less	• Forty-one dollars and thirty-three cents	41 33
T. NO. 11, R. 16, W. E. L. S., part of, being the south half of said township, in common and undivided, according to a survey and plan of said township made and returned to the Land Office of the State of Maine by Small & Barker, in 1850. Said south half is reputed to be owned by the estate of Charles V. Lord, et als, and contains, exclusive of Public Lot, eleven thousand twenty		
acres, more or less	Eighty-two dollars and sixty-five cents	82 65

.

ø

862 Chap. 445

AROOSTOOK COUNTY WILD LANDS-Concluded.

Townships.	Tax.	
T. NO. 12, R. 16. W. E. L. S., in common and undivided, according to a survey and plan of said township made and returned to the Land Office of the State of Maine by Small & Barker, in 1850. Said township is reputed to be owned by the Henry F. Eaton heirs, et als, and contains, exclusive of Public Lot, twenty-two thousand thirty-eight acres, more or less	• One hundred sixty-five dollars and twenty-nine cents	165 29
T. NO. 13, R. 16, W. E. L. S., in common and undivided, according to a survey and plan of said township made and returned to the Land Office of the State of Maine by Small & Barker, in 1850. Said township is reputed to be owned by the heirs of Bufus Mansur, et als, and contains, exclusive of Public Lot, thirty thousand nine hundred twenty-eight acres, more or less	Two hundred seventy-eight dollars and thirty-five cents	278 3 5
T. NO. 14, R. 16, W. E. L. S., in common and undivided, according to a survey and plan of said township made and returned to the Land Office of the State of Maine by Small & Barker, in 1850. Said township is reputed to be owned by D. Pingree, et als, and contains, exclusive of Public Lot, fourteen thousand seven hun- dred forty-seven acres, more or less	One hundred ten dollars and sixty cents	11 0 6 9
T. NO. 11, R. 17, W. E. L. S., part of, not including the Powers Gore, so called, in common and undivided, according to a survey and plan of said township made and returned to the Land Office of the State of Maine by Small & Barker, in 1850. Said township, with the exception noted, is reputed to be owned by John M. Oak, et als, and contains twenty-three thousand four hundred twenty-seven acres, more or less	One hundred seventy-five dollars and seventy ceuts	175 70
T. NO. 11, R. 17, W. E. L. S., part of, known as the Powers Gore, in common and undivided, according to a survey and plan of said township made and returned to the Land Office of the State of Maine by Small & Barker, in 1850. Said gore is reputed to be owned by the American Realty Co., et als, and contains, exclusive of Public Lot, six thousand six hundred seventy-one acres, more or less	Fifty dollars and three cents	504-08

.

STATE TAX,

T. NO. 12, R. 17, W. E. L. S., in common and undivided, according to a survey and plan of said township made and returned to the Land Office of the State of Maine by Small & Barker, in 1850. Said township is reputed to be owned by the E. G. Dunn estate, et als, and contains, exclusive of Public Lot, twenty-two thousand nine hundred seventy acres, more or less.....

Totals

One hundred seventy-two dollars and twenty-eight cents	172 28
Twenty-seven thousand six hundred seventy-five dollars and twenty-six cents	\$27,675 26

AROOSTOOK COUNTY PUBLIC LANDS.

.

Townships.	Tax.	
A, R. 2, W. E. L. S., Lots 47, 68 and 86	Four dollars and thirty-four cents	\$4 34
A, R. 2, W. E. L. S., Lots 8 and 9	Two dollars and seventy-eight cents	2 78
C, R. 2, W. E. L. S	Thirteen dollars and fifty cents	13 50
D, R. 2, W. E. L. S.	Fourteen dollars and twenty-three cents	14 23
No. 3, R. 3, W. E. L. S	Ten dollars and fifty cents	1 0 50
No. 4, R. 3, W. E. L. S	Six dollars and five cents	6 05
No. 7, R. 3, W. E. L. S	Eleven dollars and fifty-two cents	11 52
No. 8, R. 3, W. E. L. S.	Twelve dollars and ninety-six cents	12 96
No. 9, R. 3, W. E. L. S.	Thirteen dollars and fifty cents	13 50
No. 10, R. 3, W. E. L. S	Eighteen dollars	18 00
No. 17, R. 3, W. E. L. S	Eight dollars and twenty-five cents	8 25
No. 1, R. 4, W. E. L. S	Twelve dollars and seventy-five cents	12 75
No. 2, R. 4, W. E. L. S	Eleven dollars and fifty-two cents	11 52
No. 3, R. 4, W. E. L. S.	Twelve dollars	12 00
No. 7, R. 4, W. E. L. S	Fifteen dollars	15 00
No. 8, R. 4, W. E. L. S	Eight dollars and twenty-five cents	8 25
No. 9, R. 4, W. E. L. S.	Thirteen dollars and fifty cents	13 50
No. 10, R. 4, W. E. L. S.	Twelve dollars and thirty-eight cents	12 38
No. 11, R. 4, W. E. L. S.	Seven dollars and fifty cents	7 50

No. 16, R. 4, W. E. L. S.	Twelve dollars	12 00
No. 17, R. 4, W. E. L. S	Five dollars and sixty-three cents	5 63
No. 1, R. 5, W. E. L. S.	Ten dollars and eight cents	10 08
No. 7, R. 5, W. E. L. S	Eleven dollars and fifty-two cents	11 52
No. 8, R. 5, W. E. L. S.	Twelve dollars	12 00
No. 9, R. 5, W. E. L. S	Seven dollars and fifty cents	7 50
No. 13, R. 5, W. E. L. S.	· Eight dollars and sixty-four cents	8 61
No. 14, R. 5, W. E. L. S.	Twelve dollars	12 00
No. 15, R. 5, W. E. L. S	Twelve dollars	12 00
No. 16, R. 5, W. E. L. S.	Five dollars and twenty-five cents	5 25
No. 17, R. 5, W. E. L. S.	Four dollars and fifty cents	4 50
No. 10, R. 6, W. E. L. S	Eight dollars and sixty-four cents	8 6 4
No. 14, R. 6, W. E. L. S	Ten dollars and eight cents	10 08
No. 15, R. 6, W. E. L. S.	Ten dollars and fifty cents	10 50
No. 16 R. 6, W. E. L. S	Four dollars and fifty cents	4 50
No. 9, R. 7, W. E. L. S	Twelve dollars	12 00
No. 10, R. 7, W. E. L. S	Twelve dollars	7 2 00
No. 11, R. 7, W. E. L. S	Ten dollars and fifty cents	10 50
No. 12, R. 7, W. E. L. S	Ten dollars and fifty cents	10 50
No. 13, R. 7, W. E. L. S	Ten dollars and fifty cents	10 50
No. 14, R. 7, W. E. L. S	Twelve dollars	12 00
No. 9, R. 8, W. E. L. S	Ten dollars and fifty cents	10 50
No. 10, R. 8, W. E. L. S	Ten dollars and fifty cents	10 50

ភភ

STATE TAX.

AROOSTOOK COUNTY PUBLIC LANDS-Continued.

Townships.	Tax.	
No. 11, R. 8, W. E. L. S	Ten dollars and fifty cents	10 50
No. 12, R. 8, W. E. L. S	Ten dollars and fifty cents	10 50
No. 13, R. 8, W. E. L. S	Nine dollars and seventy-five cents	9 75
No. 14, R. 8, W. E. L. S	Ten dollars and fifty cents	10 50
No. 15, R. 8, W. E. L. S	Eight dollars and twenty-five cents	8 25
No. 16, R. 8, W. E. L. S	Eight dollars and twenty-five cents	8 25
No. 11, R. 9, W. E. L. S.	Nine dollars	9 00
No. 12. R. 9, W. E. L. S	Nine dollars and seventy-five cents	9 75
No. 13, R. 9, W. E. L. S	Nine dollars and seventy-five cents	9 75
No. 14, R. 9, W. E. L. S	Seven dollars and fifty cents	7 50
No. 15, R. 9, W. E. L. S	Seven dollars and fifty cents	7 50
No. 16, R. 9, W. E. L. S	Eight dollars and twenty-five cents	8 25
No. 11, R. 10, W. E. L. S	Ten dollars and fifty cents	10 50
No. 12, R. 10, W. E. L. S.	Nine dollars	9 00
No. 13, R. 10, W. E. L. S	Seven dollars and fifty cents	7 50
No. 14, R. 10, W. E. L. S	Seven dollars and fifty cents	7 50
No. 15, R. 10, W. E. L. S	Six dollars and seventy-five cents	6 75
No. 18, R. 10, W. E. L. S	Seven dollars and fifty cents	7 50
No. 11, R. 11, W. E. L. S	Nine dollars and seventy-five cents	9 75

No. 12, R. 11, W. E. L. S
No. 13, R. 11, W. E. L. S.
No. 14, R. 11, W. E. L. S
No. 15, R. 11, W. E. L. S.
No. 18, R. 11, W. E. L. S.
No. 19, R. 11, W. E. L. S
No. 20, R. 11 & 12, W. E. L. S.
No. 11, R. 12, W. E. L. S.
No. 12, R. 12, W. E. L. S.
No. 13, R. 12, W. E. L. S.
No. 14, R. 12, W. E. L. S.
No. 15, R. 12, W. E. L. S
No. 16, R. 12, W. E. L. S.
No. 17, R. 12, W. E. L. S.
No. 18, R. 12, W. E. L. S
No. 19, R. 12, W. E. L. S.
No. 11, R. 13, W. E. L. S.
No. 12, R. 13, W. E. L. S
No. 13, R. 13, W. E. L. S.
No. 14, R. 13, W. E. L. S
No. 15, R. 13, W. E. L. S.
No. 16, R. 13, W. E. L. S
No. 17, R. 13, W. E. L. S

Nine dollars	9 00
Five dollars and sixty-three cents	5 63
Seven dollars and fifty cents	7 50
Six dollars and seventy-five cents	6 75
Seven dollars and fifty cents	7 50
Seven dollars and fifty-nine cents	7 59
Nine dollars and thirty-eight cents	9 38
Nine dollars	9 00
Seven dollars and fifty cents	7 50
Seven dollars and fifty cents	7 50
Nine dollars	9 CO
Seven dollars and fifty cents	7 50
Five dollars and twenty-five cents	5 25
Seven dollars and fifty cents	7 50
Seven dollars and fifty cents	7 50
Seven dollars and fifty cents	7 50
Nine dollars	9 16 0
Eight dollars and twenty-five cents	8 25
Nine dollars	9-0 0
Seven dollars and fifty cents	7 50
Seven dollars and fifty cents	750
Seven dollars and fifty cents	750
Six dollars and seventy-five cents	6 7 5

STATE TAX.

Chap. 445

6 75

9 00

7 5)

7 50

9 00

6 90

7 87

5 25

7 50

6 00

7 50

7 50

7 50

6 00

6 00

9 37

5 25

1 38

6 00

\$906 72

.

•

AROOSTOOK COUNTY PUBLIC LANDS-Continued.

1

Townships.	Tax.
No. 18, R. 13, W. E. L. S	Six dollars and seventy-five cents
No. 11, R. 14, W. E. L. S	Nine dollars
No. 12, R. 14, W. E. L. S	Seven dollars and fifty cents
No. 13, R. 14, W. E. L. S	Seven dollars and fifty cents
No. 14, R. 14, W. E. L. S	Nine dollars
No. 15, R. 14, W. E. L. S	Six dollars and ninety cents
No. 16, R. 14, W. E. L. S	Seven dollars and eighty-seven cents
No. 17, R. 14, W. E. L. S	Five dollars and twenty-five cents
No. 11, R. 15, W. E. L. S	Seven dollars and fifty cents
No. 12, R. 15, W. E. L. S	Six dollars
No. 13, R. 15, W. E. L. S	Seven dollars and fifty cents
No. 14, R. 15, W. E. L. S	Seven dollars and fifty cents
No. 15, R. 15, W. E. L. S	Seven dollars and fifty cents
No. 11, R. 16, W. E. L. S	Six dollars
No. 12, R. 16, W. E. L. S	Six dollars
No. 13, R. 16, W. E. L. S	Nine dollars and thirty-seven cents
No. 14, R. 16, W. E. L. S.	Five dollars and twenty-five cents
No. 11, R. 17, W. E. L. S	One dollar and thirty-eight cents
No. 12, R. 17, W. E. L. S	Six dollars
Total	Nine hundred six dollars and seventy-two cents

.

CUMBERLAND COUNTY.

Towns.	Tax.	
Baldwin	One thousand seventy-seven dollars and eighty-seven	\$1.077 87
Bridgton	cents Four thousand three hundred nineteen dollars and	4,319 83
Brunswick	eighty-three cents Eleven thousand four hundred six dollars and forty-five	
Cape Elizabeth	cents Two thousand six hundred fifty-six dollars and eighty-	11,406 45
Casco	five cents	2,656 85 851 38
Cumberland	Three thousand one dollars and sixty-one cents	3,001 61
Falmouth	Three thousand nine hundred twenty-seven dollars and	0.007.00
Freeport	eighty-three cents Four thousand twenty-five dollars and thirty cents	3,927 83 4,025 30
Gorham	Four thousand five hundred fifty-nine dollars and thirty-	1 550 00
Gray	six cents One thousand six hundred sixty-six dollars and eight	4,559 36
Harpswell	cents Two thousand four hundred eighty dollars and fifty-	1,666 08
Harrison	Seven cents One thousand three hundred fourteen dollars and eighty-	2,480 57
Naples	four cents Eight hundred twenty-five dollars and ninety-eight cents	1,314 84 825 98
New Gloucester	Three thousand eight hundred fifteen dollars and eighty-	
North Yarmouth	one cents	3,815 81 984 3 9
Otisfield	Seven hundred thirty-eight dollars and thirty-seven cents	. 738 37
Portland	One hundred sixty-four thousand five hundred forty-	
Pownal	seven dollars and forty-nine cents Seven hundred ninety-five dollars and sixty-four cents	$164,547 49 \\795 64$

Towns.	- Tax.	
Raymond	Seven hundred forty-two dollars and fifteen cents	— ;
Scarborough	Three thousand three hundred ninety-five dollars and fifty-one cents 3,395 51	
Sebago	Five hundred twenty-two dollars and thirty cents 522 30	I
South Portland	Nine thousand one hundred seventy-two dollars and ten	`
Standish	Two thousand two hundred twenty-three dollars and	
Westbrook	Thirteen thousand six hundred seventy-one dollars and	
Windham	Three thousand two hundred ninety-nine dollars and ninety-seven cents	
Yarmouth	Four thousand four hundred sixty-four dollars and thirty-five cents 4,464 35	
Total	Two hundred fifty thousand four hundred eighty-seven dollars and nineteen cents	•

CUMBERLAND COUNTY-Concluded.

.....

STATE TAX.

Towns.	Tax.	
Avon	Five hundred one dollars and eighteen cents	\$501 18
Carthage	Four hundred seventy-one dollars and forty-nine cents	471 49
Chesterville	Seven hundred sixty-three dollars and five cents	763 05
Eustis	Six hundred twenty-three dollars and fifty-nine cents	623 59
Farmington	Five thousand six hundred eighty-nine dollars and sev- enty-two cents Three hundred four dollars and fifty-two cents	5,689 72 304 52
ndustry	Three hundred thirty-one dollars and sixty-six cents	331 66
fay Singfield Madrid	Five thousand two hundred twenty-six dollars and forty- five cents	5,22 6 4 5 1,120 48 267 34
New Sharon	One thousand one hundred seventy-seven dollars and thirty-nine cents	1,177 39 545 25
Phillips	One thousand eight hundred thirty-three dollars and twenty-three cents Two thousand dollars and fifty-four cents	1,833 23 2,000 54
Salem :	One hundred eighty-eight dollars and eighty cents	188 80
strong	Eight hundred forty-eight dollars and ninety-two cents	848 92
Cemple	Four hundred fifteen dollars and twenty-one cents	415 21
Veld	Seven hundred thirty-four dollars and forty-six cents	734 46
Vilton	Two thousand eight hundred fifty-six dollars and seven- ty-two cents	2,856 72
Total	Twenty-five thousand nine hundred dollars	\$25,900 00

-

FRANKLIN COUNTY.

STATE TAX.

. .

871 Chap. 445

FRANKLIN COUNTY WILD LANDS.

Townships.	Tax.	
T. NO. 4, WASHINGTON PLANTATION, so called, part of, being lot 5, in the first range of lots in said township, containing one hundred nineteen acres, more or less	Eighty cents	\$ S0
T. NO. 4, WASHINGTON PLANTATION, so called, part of, being lot 6, in the first range of lots in said township, containing one hundred eighteen acres, more or less	Eighty cents	80
T. NO. 4. WASHINGTON PLANTATION, so called, part of, being lot 7, in the first range of lots in said township, containing one hundred seventeen acres, more or less	Seventy-nine cents	79
T. NO. 4, WASHINGTON PLANTATION, so called, part of, being lot 3, in the first range of lots in said township, containing one hundred sixteen acres, more or less	Seventy-eight cents	73
T. NO. 4, WASHINGTON PLANTATION, so called, part of, being lot 9, in the first range of lots in said township, containing fifty acres, more or less	Thirty-three cents	33
T. NO. 4, WASHINGTON PLANTATION, so called, part of, being lot 5, in the second range of lots in said township, containing one hundred sixty acres, more or less	One dollar and eight cents	1 08
T. NO. 4, WASHINGTON PLANTATION, so called, part of, being lot 6, in the second range of lots in said township, containing one hundred sixty acres, more or less	One dollar and eight cents	1 08
T. NO. 4, WASHINGTON PLANTATION, so called, part of, being lot 7, in the second range of lots in said township, containing one hundred sixty acres, more or less	One dollar and eight cents	1 08
T. NO. 4, WASHINGTON PLANTATION, so called, part of, being lot 8, in the second range of lots in said township, containing one hundred sixty acres, more or less	One dollar and eight cents	1 08

T. NO. 4, WASHINGTON PLANTATION, so called, part of, being lot 9, in the second range of lots in said township, containing one hundred sixty acres, more or less	One dollar and eig
T. NO. 4, WASHINGTON PLANTATION, so called, part of, being lot 10, in the second range of lots in said township, containing forty-four acres, more or less	Twenty-nine cents
T. NO. 4, WASHINGTON PLANTATION, so called, part of, being lot 5, in the third range of lots in said township, containing one hundred sixty acres, more or less	One dollar and eigh
T. NO. 4, WASHINGTON PLANTATION, so called, part of, being lot 6, in the third range of lots in said township, containing one hundred sixty acres, more or less	One dollar and eig
T. NO. 4. WASHINGTON PLANTATION, so called, part of, being lot 7, in the third range of lots in said township, containing one hundred sixty acres, more or less	One dollar and eigh
T. NO. 4, WASHINGTON PLANTATION, so called, part of, being lot 8, in the third range of lots in said township, containing one hundred sixty acres, more or less	¢ One dollar and eig
T. NO. 4, WASHINGTON PLANTATION, so called, part of, being lot 9, in the third range of lots in said township, containing one hundred sixty acres, more or less	One dollar and eig
T. NO. 4, WASHINGTON PLANTATION, so called, part of, being lot 10, in the third range of lots in said township, containing one hundred sixty acres, more or less	One dollar and eig
T. NO. 4, WASHINGTON PLANTATION, so called, part of, being lot 11, in the third range of lots in said township, containing twenty-eight acres, more or less	Nineteen cents
SANDY RIVER PLANTATION, (formerly T. No. 2, R. 1, W. B. K. P.), containing twenty-three thousand forty acres, more or less	Two hundred sever
RANGELEY PLANTATION, (formerly T. No. 3, R. 1, W. B. K. P.), containing thirty thousand six hundred sixty acres, more or less	Nine hundred nine

One dollar and eight cents	1 08
I'wenty-nine cents	29
One dollar and eight cents	1 08
One dollar and eight cents	1 08
One dollar and eight cents	1 08
One dollar and eight cents	1 08
One dollar and eight cents	1 08
One dollar and eight cents	1 08
Nineteen cents	19
Two hundred seventy-six dollars and forty-eight cents	276 48
Nine hundred nineteen dollars and eighty cents	919 80


FRANKLIN COUNTY WILD LANDS-Continued.

Townships. Tax. T. NO. 4, R. 1, B. K. P., W. K. R., (Mt. Abram), part of, being a tract of land in the east part of said township, bounded and described as follows: Beginning at the southwest corner of T. No. 4, R. 2, B. K. P., W. K. R.; thence east along the south line of T. No. 4, R. 2, B. K. P., W. K. R., 6 miles to the northwest corner of the town of Kingfield to the north line of the Public Lot; thence west along the north line of the Public Lot 320 rods; thence west along the north line of the Public Lot 320 rods; thence south along the west line of the Public Lot 160 rods; the vest line of the town of Kingfield; thence south along the west line of the town of Kingfield; to the north line of the town of Salem; thence west along the north line of the town of Salem 2 miles; thence in a direct line to the point begun at. Said descriped tract is reputed to be owned by R. L. Melcher, and contains thirteen thousand eight hundred ninety-six acres, more or less _____ Eighty-three dollars and thirty-eight cents_____. 83 38 3 T. NO. 4, R. 1, B. K. P., W. K. R., (Mt. Abram), part of, being a tract of land in the west part of said township bounded and described as follows: Beginning at the southwest corner of T. No. 4, R. 2, B. K. P., W. K. R.; thence in a direct line to a point in the north line of the town of Salem 2 miles west of the west line of the town of Kingfield; thence west along the north line of the town of Salem to the east line of the Public Lot; thence north along the east line of the Public Lot 320 rods; thence west along the north line of the Public Lot 320 rods; thence south along the west line of the Public Lot 320 rods; thence south of Salem; thence west along the north line of the town of Salem about fifty rods, more or less, to the east line of the Farmer lot, so called; thence north along the east line of the Farmer lot 228 rods, more or less, to the north line of the Farmer lot: thence west along the north line of the Farmer lot 320 rods, more or less, to the east line of the town of Madrid; thence north along the east lines of the towns of Madrid and T. No. 1, R. 2, W. B. K. P., to the point begun at. Said described land is reputed to be owned by E. C. Burleigh, et als, and contains five thousand three hundred four acres, more or less_____ Sixty-three dollars and sixty-four cents 63 64

T. NO. 4, R. 1, B. K. P., W. K. R., (Mt. Abram), part of, being a tract of land in the southwest part of said township, bounded and described as follows: Beginning on the east line of the town of Madrid one mile north of the north line of the town of Salem; thence north along the east line of the town of Madrid 228 rods, more or less; thence easterly along the south line of land said to be owned by E. C. Burleigh, et als, one mile; thence south 228 rods, more or less, to the north line of the town of Salem; thence west one mile, more or less, to the point begun at. Said land is reputed to be owned by one Farmer, and contains four hundred fifty-six acres, more or less.

. 14

- T. NO. 4, R. 2, B. K. P., W. K. R., (Crockertown), part of, being a tract of land lying in the northeast part of said township on both sides of the Carrabasset river, bounded and described as follows: Beginning on the west line of T. N. 3, R. 2, B. K. P., W. K. R., on the Carrabasset river; thence north along the said west line of T. No. 3, R. 2, B. K. P., W. K. R., 180 rods, more or less; thence west parallel to the north line of said T. No. 4, R. 2, B. K. P., B. K. P., W. K. R., 640 rods, more or less; thence southerly 500 rods, more or less; thence easterly 527 rods, more or less, to the west line of the Public Lot, numbered 2; thence north along the west line of the Public Lot, numbered 2, 320 rods, more or less, to the Carrabasset river; thence easterly along the Carrabasset river to the point of beginning. Said described land is reputed to be owned by Frouty & Miller and contains two thousand acres, more or less.



STATE TAX.

876 Снар. 445

FRANKLIN COUNTY WILD LANDS-Continued.

Townships.	Tax.	
T. NO. 4, R. 2, B. K. P., W. K. R., (Crockertown), being the entire township, exclusive of the Public Lot and the 2,000-acre tract, so called, lying in the northeasterly part of said township, bounded and described as follows: On the north by the south line of T. No. 4, R. 3, B. K. P., W. K. R.; on the east by the west line of T. No. 3, R. 2, B. K. P., W. K. R.; on the south by the north line of T. No. 4, R. 1, B. K. P., W. K. R.; on the south by the north line of townships 1, R. 2, W. B. K. P., and 1, R. 3, W. B. K. P. Said township, with the exceptions noted, is reputed to be owned by the Great Northern Paper Co. and contains twenty thousand forty acres, more or less	Two hundred seventy dollars and fifty-four cents	270 54
line of T. No. 4, R. 3, B. K. P., W. K. R.; on the east by the west line of T. No. 3, R. 2, B. K. P., W. K. R.; on the south by the north line of T. No. 4, R. 1, B. K. P., W. K. R.; on the west by the east line of townships 1, R. 2, W. B. K. P., and 1, R. 3, W. B. K. P. Said township, with the exceptions noted, is reputed to be owned by the Great Northern Paper Co. and contains twenty	One hundred sixty-eight dollars and thirty cents	163 30

- T. D. R. 1, according to a survey and plan of said township made by A. M. Carter, in 1896. Said township is reputed to be owned by the Berlin Mills Co., and contains, exclusive of Public Lot, eighteen thousand five hundred forty acres, more or less------
- T. NO. 1, R. 2. W. B. K. P., (Redington), according to a survey and plan of said township made and returned to the Land Office of the State of Maine by Thomas Sawyer, Jr., in 1835. Said township is reputed to be owned by Lewis & Maxey, in common and undivided, and contains, exclusive of Public Lot, twenty-three thousand eight hundred seventy-six acres, more or less------
- DALLAS PLANTATION, (formerly T. No. 2, R. 2, W. B. K. P.), containing twenty-two thousand forty acres, more or less------
- COPLIN PLANTATION, (formerly T. No. 1, R. 3, W. B. K. P.), containing twenty-two thousand forty acres, more or less------
- LANG PLANTATION, (formerly T. No. 2, R. 3, W. B. K. P.), containing twenty-two thousand forty acres, more or less-----

Two dollars and sixty-four cents	2	64
Three hundred seven dollars and forty-one cents	307	41
Two hundred fifty dollars and seventy cents	2 50	70
Three hundred sixty-three dollars and sixty-six cents	363	66
Three hundred ninety-six dollars and seventy-two cents	396	72
Two hundred sixty-four dollars and forty-eight cents	264	48
Five hundred two dollars and twenty cents	502	20

17

FRANKLIN COUNTY WILD LANDS-Continued.

Townships.	Tax.	
T. NO. 3, R. 2, B. K. P., W. K. R., (Jerusalem), part of, being a tract of land in the southwest part of said township, being the same premises that were set off to K. Kershaw Treadwell in the partition of the said Jerusalem by Turner Buswell, Isaac W. Green and Albion P. Gordon, Commissioners appointed by the S. J. Court for Franklin County as appears by their report, recorded in the Franklin County Registry of Deeds, in book 143, page 536. Said tract is reputed to be owned, in common and undivided, by Prouty & Miller, and contains, exclusive of Public Lot, four thousand two hundred sixty acres, more or less	One hundred two dollars and twenty-four cents	103 24
F. NO. 3, R. 2, B. K. P., W. K. R., (Jerusalem), part of, being the entire township, with the exception of the Public Lot, the set- tlers' lots on the Carrabasset river and the Prouty & Miller tract, so called, in the southwest part of said township. Said township is reputed to be owned by Annie F. Clark, et als, in common and undivided, and contains seventeen thousand two hundred fifty-two acres, more or less	One hundred eighty-one dollars and fifteen cents	181 15
NO. 3, R. 2, B. K. P., W. K. R., (Jerusalem), part of, being lot 1 of the settlers' lots, according to a survey and plan of said lots made by Eleazar Coburn, in 1828. Said lot contains two hundred forty acres, more or less	Two dollars and fifty-two cents	3 52
NO. 3, R. 2, B. K. P., W. K. R., (Jerusalem), part of, being lot 2 of the settlers' lots, according to a survey and plan of said lots made by Eleazar Coburn, in 1828. Said lot contains one hundred twenty acres, more or less	One dollar, and twenty-six cents	1 26
NO. 3. R. 2, B. K. P., W. K. R., (Jerusalem), part of, being lot 3 of the settlers' lots, according to a survey and plan of said lots made by Eleazar Coburn, in 1828. Said lot contains seventy acres, more or less	Seventy-three cents	73
NO. 3, R. 2. B. K. P., W. K. R., (Jerusalem), part of, being lot 4 of the settlers' lots, according to a survey and plan of said lots made by Eleazar Coburn, in 1838. Said lot contains seventy-four acres, more or less	Seventy-eight cents	78

T. NO. 3, R. 2, B. K. P., W. K. R., (Jerusalem), part of, being lot 5 of the settlers' lots, according to a survey and plan of said lots		
made by Eleazar Coburn, in 1528. Said lot contains eighty-three acres, more or less	Eighty-seven cents	87
T. NO. 3, R. 2, B. K. P., W. K. R., (Jerusalem), part of, being lot 6 of the settlers' lots, according to a survey and plan of said lots made by Eleazar Coburn, in 1828. Said lot contains ninety acres, more or less	Ninety-four cents	94
T. NO. 3, R. 2, B. K. P., W. K. R., (Jerusalem), part of, being lot 7 of the settlers' lots, according to a survey and plan of said lots made by Eleazar Coburn, in 1823. Said lot contains one hundred twenty-two acres, more or less	One dollar and twenty-eight cents	1 28
T. NO. 3, R. 2, B. K. P., W. K. R., (Jerusalem), part of, being lot 8 of the settlers' lots, according to a survey and plan of said lots made by Eleazar Coburn, in 1828. Said lot contains sixty-six acres, more or less	Sixty-nine cents	69
T. NO. 3, R. 2, B. K. P., W. K. R., (Jerusalem), part of, being lot 9 of the settlers' lots, according to a survey and plan of said lots made by Eleazar Coburn, in 1828. Said lot contains thirty- eight acres, more or less.	Forty cents	40
T. NO. 3, R. 2, B. K. P., W. K. R., (Jerusalem), part of, being lot 10 of the settlers' lots, according to a survey and plan of said lots made by Eleazar Coburn, in 1823. Said lot contains one hundred thirteen acres, more or less	One dollar and nineteen cents	1 19
T. NO. 3, R. 2, B. K. P., W. K. R., (Jerusalem), part of, being lot 11 of the settlers' lots, according to a survey and plan of said lots made by Eleazar Coburn, in 1828. Said lot contains fifty- three acres, more or less.	Fifty-six cents	56
'T. NO. 3, R. 2, B. K. P., W. K. R., (Jerusalem), part of, being lot 12 of the settlers' lots, according to a survey and plan of said lots made by Eleazar Coburn, in 1828. Said lot contains one hundred four acres, more or less	One dollar and nine cents	1 09
T. NO. 3, R. 2, B. K. P., W. K. R., (Jerusalem), part of, being lot 13 of the settlers' lots, according to a survey and plan of said lots made by Bleazar Coburn, in 1828. Said lot contains one hundred thirty-eight acres, more or less	One dollar and forty-five cents	1 45

FRANKLIN COUNTY WILD LANDS-Continued.

Townships.	Tax.	
T. NO. 3, R. 2, B. K. P., W. K. R., (Jerusalem), part of, being lot 14 of the settlers' lots, according to a survey and plan of said lots made by Eleazar Coburn, in 1828. Said lot contains one hundred thirty-nine acres, more or less.	One dollar and forty-six cents	1 46
I. NO. 3, R. 2, B. K. P., W. K. R., (Jerusalem), part of, being lot 15 of the settlers' lots, according to a survey and plan of said lots made by Eleazar Coburn, in 1828. Said lot contains seventy- eight acres, more or less	Bighty-two cents	0
P. NO. 2, R. 4, W. B. K. P., (Tim Pond), according to a survey and plan of said township made and returned to the Land Office of the Commonwealth of Massachusetts by Ephraim Ballard, et al, in 1794. Said township is reputed to be owned by the Berlin Mills Co., and contains, exclusive of Public Lot, twenty-two thousand forty acres, more or less	Four hundred twenty-nine dollars and seventy-eight cents	429 78
C. NO. 3, R. 4, W. B. K. P., (Stetsontown), in common and un- divided, according to a survey and plan of said township made and returned to the Land Office of the Commonwealth of Massa- chusetts by Ephraim Ballard, et al, in 1794. Said township is reputed to be owned by the estate of George and Heirs of I. Stetson and contains, exclusive of Public Lot, twenty-two thou- sand two hundred ten acres, more or less	Two hundred thirty-three dollars and twenty-one cents	233 21
NO. 1, R. 5, W. B. K. P., (Jim Pond), according to a survey and plan of said township made and returned to the Land Office of the Commonwealth of Massachusetts by Ephraim Ballard, et al, in 1796. Said township is reputed to be owned by Viles & Good- win, in common and undivided, and contains, exclusive of Pub- lic Lot, twenty-one thousand eighty acres, more or less	One hundred twenty-six dollars and forty-eight cents	126 48

.....

- T. NO. 2, R. 5, W. B. K. P., (Alder Stream), according to a survey and plan of said township made and returned to the Land Office of the Commonwealth of Massachusetts by Ephraim Ballard, et al, in 1796. Said township is reputed to be owned by Lawrence, Newhall & Page Co., and contains, exclusive of Public Lot, twenty-two thousand forty acres, more or less______
- 56
- T. NO. 3, R. 5, W. B. K. P., (Seven Ponds), according to a survey and plan of said township made and returned to the Land Office of the State of Maine by Charles V. Barker, in 1870. Said township is reputed to be owned by the Berlin Mills Co., and contains, exclusive of Public Lot, twenty-four thousand one hundred nineteen acres, more or less......
- T. NO. 1, R. 6, W. B. K. P., (Kibby), part of, being the south part of said township, bounded and described as follows: Beginning at the southeast corner of T. No. 2, R. 6, W. B. K. P., thence north along the east line of said T. No. 2, R. 6, W. B. K. P., about 1 mile to the south line of the Public Lot; thence east along the south line of the Public Lot 291 rods to the east line of the Public Lot; thence east along the north line of the Public Lot; thence west along the north line of the Public Lot; thence west along the north line of the Public Lot; thence west along the north line of the Public Lot; thence west along the north line of the Public Lot; thence west along the north line of the Public Lot; thence east along the south line of the Public Lot; thence the south line of the Public Lot; thence west along the south line of the Public Lot 98 rods; thence continuing in the same direction easterly 2046 rods to the west line of T. No. 5, R. 6, B. K. P., W. K. R.; thence southerly along the west line of townships 5, R. 6, B. K. P., W. K. R., a miles, 9 rods, to the north line of townships 1, R. 5, W. B. K. P.; thence west along the north line of the north line of the public lot to the owned by the Hollingsworth & Whitney Co., and contains twelve thousand eight hundred fifty-seven acres.

Two hundred ninety-seven dollars and fifty-four cents	297 54
Five hundred six dollars and fifty cents	506 50
One hundred thirty-five dollars	135 00

882 Снар. 445

1

.

.

FRANKLIN COUNTY WILD LANDS-Continued.

Townships.	Tax.	
T. NO. 1, R. 6, W. B. K. P., (Kibby), part of, being the "Half Mile Strip," so called, bounded and described as follows: Beginning on the east line of T. No. 1, R. 6, W. B. K. P., 3 miles, 9 rods from the southeast corner of said township; thence westerly 2,046 rods to the southeast corner of the Public Lot in the north half of said township; thence north along the east line of said Public Lot 137 rods to the northeast corner of said Public Lot; thence easterly 2,046 rods to the east line of said township; thence south along the east line of said township; 37 rods to the point begun at. Said described tract is reputed to be owned by Eleanor and M. L. Woodruff, in common and undivided, and con- tains one thousand eight hundred thirty-six acres, more or less	Thirty-three dollars and five cents	33 05
T. NO. 1, R. 6, W. B. K. P., (Kibby), part of, being the north part of said township, bounded and described as follows: Beginning on the east line of T. No. 2, R. 6, W. B. K. P., at the northwest corner of the Public Lot in the north half of said township, thence northerly along the east line of T. No. 2, R. 6, W. B. K. P. 814 rods, more or less, to the south line of T. No. 2, R. 7, W. B. K. P.: thence easterly along the south line of T. No. 2, R. 7, W. B. K. P. and T. No. 1, R. 7, W. B. K. P., 314 rods, the west line of No. 5, R. 6, B. K. P., W. K. R.; thence south along the west line of T. No. 5, R. 6, B. K. P., W. K. R. 314 rods, more or less; thence westerly 2,144 rods, to the point of begin- ning. Said described land is reputed to be owned by the Hol- lingsworth & Whitney Co., and contains, exclusive of Public Lot, eleven thousand eighty acres, more or less.	One hundred ninety-nine dollars and forty-four cents	199 44
I. NO. 2. R. 6, W. B. K. P., (Chain of Ponds), according to a survey and plan of said township made by A. M. Carter, in 1899. Said township is reputed to be owned by the Berlin Mills Co., and contains, exclusive of Public Lot, twenty-six thousand eight hundred thirty-nine acres, more or less	Three hundred sixty-two dollars and thirty-three cents	362 3 3

STATE TAX,

T. NO. 3, R. 6, W. B. K. P., (Massachusetts Gore), according to a survey and plan made by A. M. Carter, in 1898. Said township is reputed to be owned by the Berlin Mills Co., and contains, exclusive of Public Lot, nine thousand acres, more or less	Two hundred seventy dollars	270 00
T. NO 1, R. 7, W. B. K. P., according to a survey and plan of said township made and returned to the Land Office of the Common- wealth of Massachusetts by John Neal, in 1312. Said township is reputed to be owned by Skinner, French & Co., and contains, exclusive of Public Lot, twenty thousand two hundred acres, more or less	Three hundred thirty-three dollars and thirty cents	333 30
T. NO. 2, R. 7, W. B. K. P., (Merrill Strip), according to a survey and plan made and returned to the Land Office of the Common- wealth of Massachusetts by John Neal, in 1812. Said township is reputed to be owned by the Isaac H. Merrill estate and con- tains, exclusive of Public Lot, eight thousand nine hundred eighty-nine acres, more or less	One hundred seven dollars and eighty-seven cents	107 37
T. NO. 1, R. 8, W. B. K. P., (Lowelltown), according to a survey and plan of said township made by Lewis Oakes, in 1900. Said town- ship is reputed to be owned by the Great Northern Paper Co., and contains, exclusive of Public Lot, twenty-one thousand eight hundred thirty acres, more or less	Two hundred sixty-one dollars and ninety-six cents	261 98
T. NO. 2, R. 8, W. B. K. P., (Beattie), according to a survey and plan made and returned to the Land Office of the Commonwealth of Massachusetts by John Neal, in 1812. Said township is re- puted to be owned by George Van Dyke and contains, exclusive of Public Lot, seven thousand acres, more or less	One hundred forty-seven dollars	147 00
GORE NORTH OF TOWNSHIPS NO. 2 AND 3, R. 6, W. B. K. P., (Coburn Gore). Said gore is reputed to be owned by the Coburn heirs and contains, exclusive of the Public Lot, five thousand acres, more or less	One hundred thirty-five dollars	135 00

 $\mathcal{C}_{\mathcal{O}}$

STATE TAX.

883 Снар. 445

٠

.

Ħ

STATE TAX.

FRANKLIN COUNTY WILD LANDS-Contfnued.

Townships.	Tax.	
NO. 6, NORTH OF WELD, part of, being lots 8 to 13 inclusive, in the eleventh range of lots in said township; lots 8 to 13 inclu- sive in the twelfth range of lots in said township; lots 5 to 18, inclusive, in the thirteenth range of lots in said township; lots 5 to 18, inclusive, in the fourteenth range of lots in said town- ship; lots 5 to 18, inclusive, in the fifteenth range of lots in said township; lots 5 to 18, inclusive, in the sixteenth range of lots in said township; lots 5 to 18, inclusive, in the seventeenth range of lots in said township; lots 5 to 18, inclusive, in the seventeenth range of lots in said township; lots 5 to 18, inclusive, in the seventeenth range of lots in said township, according to a survey and plan of said township made by Joseph Norris, in 1820. Said lots are reputed to be owned by Geo. W. Blanchard & Son Co., and con- tain ten thousand eight hundred ten acres, more or less	Sixty-four dollars and eighty-six cents	64 86
NO. 6, NORTH OF WELD, part of, being lots 3, 10, 11, 14, and the south two-thirds part of lot 15, in the fifth range of lots in said township; lots 4, 5, 6, north half of lot 3 and the west half of lot 7, and lots 10, 11, 12, 14 and 15, in the sixth range of lots in said township; lots 3 to 14, inclusive, in the seventh range of lots in said township; lots 2 to 14, inclusive, in the eighth range of lots in said township; lots 1 to 5, inclusive, and 9 to 14, in- clusive, and west half of lot 18, in the ninth range of lots in said township; lots 1 to 4, inclusive, and 9 to 14, in- clusive, and west thalf of lot 18, in the ninth range of lots 1 side township; lots 1 to 4, inclusive, 9, 10 and 11, and 14 to 17, inclu- sive, in the tenth range of lots in said township; lots 1 to 7, inclusive, in the twelfth range of lots in said township; lots 1 to 4, inclusive, in the fourteenth range of lots in said township; lots 1 to 4, inclusive, in the fourteenth range of lots in said township; lots 1 to 4, inclusive, in the fourteenth range of lots in said township; lots 1 to 4, inclusive, in the fourteenth range of lots in said township; lots 1 to 4, inclusive, in the fourteenth range of lots in said township; lots 1 to 4, inclusive, in the fifteenth range of lots in said township; lots 1 to 4, inclusive, in the sixteenth range of lots in said township; lots 1 to 4, inclusive, in the sixteenth range of lots in said township; the State Lot, so called, in the seventeenth and eighteenth ranges of lots in said township, according to a survey and plan of said township made by Joseph Norris, in 1820. Said lots are reputed to be owned by the Berlin Mills Co, and contain nine thousand nine hundred fifty-six acres, more		
or less	One hundred forty-nine dollars and twenty-five cents	149 25

75
- 2 25
2 49
1 50
1 50
1 50
6 00
1 50

.

-

.

FRANKLIN COUNTY WILD LANDS-Continued.

Townships.	Tax.	
NO. 6, NORTH OF WELD, part of, being lot 16 and the north third of lot 15 in the fifth range of lots in said township, accord- ing to a survey and plan of said township made by Joseph Nor- ris, in 1830. Said lot and part lot are reputed to be owned by Julia D. Pearson and contain one hundred forty acres, more or less	Two dollars and ten cents	2 10
. NO. 6, NORTH OF WELD. part of, being lot 17 in the fifth range of lots in said township, according to a survey and plan of said township made by Joseph Norris, in 1820. Said lot contains one hundred six acres, more or less	One dollar and fifty-nine cents	1 59
. NO. 6, NORTH OF WELD, part of, being lot 18 in the fifth range of lots in said township, according to a survey and plan of said township made by Joseph Norris, in 1820. Said lot contains one hundred six acres, more or less	One dollar and fifty-nine cents	1 59
NO. 6, NORTH OF WELD, part of, being lots 1 and 2 and the south half of lot 3 in the sixth range of lots in said township, according to a survey and plan of said township made by Joseph Norris. in 1820. Said lots are reputed to be owned by John A. Twaddle and contain two hundred fifty-two acres, more or less	Three dollars and seventy-eight cents	3 73
. NO. 6, NORTH OF WELD, part of, being the east half of lot 7 in the sixth range of lots in said township, according to a sur- vey and plan of said township made by Joseph Norris, in 1820. Said half lot contains fifty acres, more or less	Seventy-five cents	75
NO. 6, NORTH OF WELD, part of, being lot 8 in the sixth range of lots in said township, according to a survey and plan of said township made by Joseph Norris, in 1820. Said lot contains one hundred ten acres, more or less	One dollar and sixty-five cents	1 65
NO. 6. NORTH OF WELD, part of, being lot 9 in the sixth range of lots in said township, according to a survey and plan of said township made by Joseph Norris, in 1820. Said lot contains one hundred acres, more or less	One dollar and fifty cents	1 50

- T. NO. 6. NORTH OF WELD, part of, being lots 16 and 17 in the sixth range of lots in said township; lots 15, 16, 18 and the north half of lot 17 in the seventh range of lots in said township; lot 15 in the eighth range of lots in said township; the east onequarter part of lot 15 and the east half of lot 18 in the ninth range of lots in said township, according to a survey and plan of said township made by Joseph Norris, in 1820. Said lots and parts of lots are reputed to be owned by James Morrison and contain seven hundred fifty acres, more or less.
- T. NO. 6. NORTH OF WELD, part of, being lots 1 and 2 in the seventh range of lots in said township, according to a survey and plan of said township made by Joseph Norris, in 1820. Said lots are reputed to be owned by I. D. Newman and contain two hundred acres, more or less.
- T. NO. 6. NORTH OF WELD, part of, being the south half of lot 17 in the seventh range of lots in said township, according to a survey and plan of said township made by Joseph Norris, in 1830. Said half lot contains fifty-three acres, more or less------
- T. NO. 6, NORTH OF WELD, part of, being lot 1 in the eighth range of lots in said township, according to a survey and plan of said township made by Joseph Norris, in 1820. Said lot contains one hundred acres, more or less._____
- T. NO. 6. NORTH OF WELD, part of, being lot 16 in the eighth range of lots in said township, according to a survey and plan of said township made by Joseph Norris, in 1820. Said lot contains one hundred acres, more or less.
- T. NO. 6, NORTH OF WELD, part of, being lot 17 in the eighth range of lots in said township, according to a survey and plan of said township made by Joseph Norris, in 1820. Said lot contains one hundred acres, more or less.....
- T. NO. 6. NORTH OF WELD, part of, being the north half of lot IS in the eighth range of lots in said township, according to a survey and plan of said township made by Joseph Norris, in 1820. Said half lot is reputed to be owned by the International Paper Co. and contains fifty acres, more or less______

Eleven dollars and twenty-five cents	11 25
One dollar and fifty cents	1 50
Three dollars	3 00
Eighty cents	80
One dollar and fifty cents	1 50
One dollar and fifty cents	1`50
One dollar and fifty cents	1 50
Seventy-five cents	75

887 Јиар. 445

888 Снар. 445

FRANKLIN COUNTY WILD LANDS-Continued.

•

.

Townships.	Tax.	
T. NO. 6, NORTH OF WELD, part of, being the south half of lot 18 in the eighth range of lots in said township, according to a survey and plan of said township made by Joseph Norris, in 1820. Said south half contains fifty acres, more or less	Seventy-five cents	75
T. NO. 6, NORTH OF WELD, part of, being lot 16 in the ninth range of lots in said township, according to a survey and plan of said township made by Joseph Norris, in 1820. Said lot contains one hundred acres, more or less	One dollar and fifty cents	1 50
T. NO. 6, NORTH OF WELD, part of, being lot 17 in the ninth range of lots in said township, according to a survey and plan of said township made by Joseph Norris, in 1820. Said lot is reputed to be owned by G. G. Batchelder and contains one hundred six acres, more or less	One dollar and fifty-nine cents	1 59
T. NO. 6, NORTH OF WELD, part of, being lot 5 in the tenth range of lots in said township, according to a survey and plan of said township made by Joseph Norris, in 1820. Said lot contains one hundred acres, more or less	One dollar and fifty cents	1 50
T. NO. 6, NORTH OF WELD, part of, being lot 12 in the tenth range of lots in said township, according to a survey and plan of said township made by Joseph Norris, in 1820. Said lot contains one hundred acres, more or less	One dollar and fifty cents	1 50
T. NO. 6, NORTH OF WELD, part of, being lot 13 in the tenth range of lots in said township, according to a survey and plan of said township made by Joseph Norris, in 1820. Said lot contains one hundred acres, more or less	One dollar and fifty cents	1 50
T. NO. 6. NORTH OF WELD, part of, being lot 18 in the tenth range of lots in said township, according to a survey and plan of said township made by Joseph Norris, in 1820. Said lot is reputed to be owned by Frank W. Chick and contains one hundred acres, more or less	One dollar and fifty cents	1 50

- GORE NORTH OF T. NO. 1 R. S. W. B. K. P., part of, being a tract in the east part of said gore bounded and described as follows: On the east by the west line of T. No. 6, R. 2, N. B. K. P.; on the south by the north line of T. No. 1, R. 8, W. B. K. P.; on the west by land said to be owned by T. U. Coe, et al. on the north by the height of land which is the boundary between Maine and the Dominion of Canada. Said described tract is reputed to be owned by the Coburn Heirs and contains, exclusive of Public Lot, three thousand one hundred sixty-two acres, more or less
- GORE NORTH OF T. NO. 1 R. S. W. B. K. P., part of, being a tract in the west part of said gore, in common and undivided, bounded and described as follows: On the east by land said to be owned by the Coburn Heirs; on the south by the north line of T. No. 1, R. S. W. B. K. P., and T. No. 2, R. S. W. B. K. P.; on the west and north by the height of land which is the boundary between Maine and the Dominion of Canada. Said described tract is reputed to be owned by T. U. Coe, et al, and contains, exclusive of Public Lot, five thousand three hundred sixty-nine acres, more or less________
- T. E. according to a survey and plan of said township made by E. McMacy in 1904. Said township is reputed to be owned by the International Paper Co., and contains seventeen thousand two hundred ninety-two acres, more or less______
- PERKINS. (formerly Perkins Plantation), part of, being lot 4 in the first range of lots in said township. Said lot contains one hundred twenty acres, more or less______
- PERKINS, (formerly Perkins Plantation), part of, being lot 3 in the first range of lots in said township. Said lot contains one hundred twenty-one acres, more or less
- PERKINS. (formerly Perkins Plantation), part of, being lot 2 in the first range of lots in said township. Said lot contains one hundred twenty-two acres, more or less.....
- PERKINS. (formerly Perkins Plantation), part of, being lot 1 in the first range of lots in said township. Said lot contains one hundred twenty-three acres, more or less......

Forty-five dollars and six cents	45 03
Seventy-seven dollars and fifteen cents	77 15
One hundred forty-two dollars and sixty-six cents	142 66
One dollar and sixty-two cents	1 62
One dollar and sixty-four cents	1 64
One dollar and sixty-five cents	1 65
One dollar and sixty-six cents	166

889 Chap. 445

445

 $2 \, 16$

Tax. Townships. PERKINS, (formerly Perkins Plantation), part of, being lot 1 in the second range of lots in said township. Said lot contains one Two dollars and sixteen cents 2 16 hundred sixty acres, more or less------PERKINS. (formerly Perkins Plantation), part of, being lot 2 in the second range of lots in said township. Said lot contains one Two dollars and sixteen cents 2 16 hundred sixty acres, more or less------PERKINS. (formerly Perkins Plantation), part of, being lot 3 in the second range of lots in said township. Said lot contains one Two dollars and forty cents_____ 2 40 hundred sixty acres, more or less PERKINS, (formerly Perkins Plantation), part of, being lot 4 in the second range of lots in said township. Said lot contains one Two dollars and sixteen cents-2 16 hundred sixty acres, more or less_____ PERKINS, (formerly Perkins Plantation), part of, being lot 1 in the third range of lots in said township. Said lot contains one Two dollars and sixteen cents_____ 2 16 hundred sixty acres, more or less..... PERKINS. (formerly Perkins Plantation), part of, being lot 2 in the third range of lots in said township. Said lot contains one Two dollars and sixteen cents 2 16 hundred sixty acres, more or less PERKINS. (formerly Perkins Plantation), part of, being lot 3 in the third range of lots in said township. Said lot contains one 2 16 Two dollars and sixteen cents hundred sixty acres, more or less PERKINS, (formerly Perkins Plantation), part of, being lot 4 in the third range of lots in said township. Said lot contains one Two dollars and sixteen cents 2 16 hundred sixty acres, more or less

Two dollars and sixteen cents

FRANKLIN COUNTY WILD LANDS-Continued.

PERKINS. (formerly Perkins Plantation), part of, being lot 2 in the fourth range of lots in said township. Said lot contains one hundred sixty acres, more or less	Four dollars and eighty cents	4 80
PERKINS. (formerly Perkins Plantation), part of, being lot 3 in the fourth range of lots in said township. Said lot contains one bundred sixty acres, more or less	Two dollars and sixteen cents	2 16
PERKINS, (formerly Perkins Plantation), part of, being lot 4 in the fourth range of lots in said township. Said lot contains one hundred sixty acres, more or less	Two dollars and sixteen cents	2 16
PERKINS. (formerly Perkins Plantation), part of, being lot 5 in the fourth range of lots in said township. Said lot contains one hundred sixty acres, more or less	Two dollars and sixteen cents	2 16
PERKINS, (formerly Perkins Plantation), part of, being lot 6 in the fourth range of lots in said township. Said lot contains one hundred sixty acres, more or less	Two dollars and sixteen cents	2 16
PERKINS. (formerly Perkins Plantation), part of, being lot 7 in the fourth range of lots in said township. Said lot contains one hundred sixty acres, more or less	Two dollars and sixteen cents	2 16
PERKINS. (formerly Perkins Plantation), part of, being lot 1 in the fifth range of lots in said township. Said lot contains one hundred sixty acres, more or less	Two dollars and sixteen cents	2 16
PERKINS. (formerly Perkins Plantation), part of, being lot 2 in the fifth range of lots in said township. Said lot contains one hundred sixty acres, more or less	Two dollars and sixteen cents	
PERKINS, (formerly Perkins Plantation), part of, being lot 3 in the fifth range of lots in said township. Said lot contains one hundred sixty acres, more or less		2 16
PERKINS, (formerly Perkins Plantation), part of, being lot 4 in the fifth range of lots in said township. Said lot contains one bundred sixty acres, more or less	Two dollars and sixteen cents	2 16
PERKINS. (formerly Perkins Plantation), part of, being lot 5 in the fifth range of lots in said township. Said lot contains one	Two dollars and sixteen cents	2 16
hundred sixty acres. more or less	Two dollars and sixteen cents	2 16

891 Снар. 445

FRANKLIN COUNTY WILD LANDS-Concluded.

Townships.	Tax.	
PERKINS, (formerly Perkins Plantation), part of, being lot 6 in the fifth range of lots in said township. Said lot contains one hundred sixty acres, more or less	Two dollars and sixteen cents	2 16
PERKINS. (formerly Perkins Plantation), part of, being lot 7 in the fifth range of lots in said township. Said lot contains one hundred sixty acres, more or less	Two dollars and sixteen cents	2 16
PERKINS, (formerly Perkins Plantation), part of, being lot 1 in the sixth range of lots in said township. Said lot contains one hundred sixty acres, more or less	Two dollars and sixteen cents	2 16
PERKINS. (formerly Perkins Plantation), part of, being lot 2 in the sixth range of lots in said township. Said lot contains one hundred sixty acres, more or less	Two dollars and sixteen cents	2 16
PERKINS. (formerly Perkins Plantation), part of, being lot 3 in the sixth range of lots in said township. Said lot contains one hundred sixty acres, more or less	Two dollars and sixteen cents	2 16
PERKINS, (formerly Perkins Plantation), part of, being lot 4 in the sixth range of lots in said township. Said lot contains one hundred sixty acres, more or less	Two dollars and sixteen cents	2 16
PERKINS, (formerly Perkins Plantation), part of, being lot 5 in the sixth range of lots in said township. Said lot contains one hundred sixty acres, more or less	Two dollars and sixteen cents	2 16
PERKINS. (formerly Perkins Plantation), part of, being lot 6 in the sixth range of lots in said township. Said lot contains one hundred sixty acres, more or less	Two dollars and sixteen cents	2 16
PERKINS, (formerly Perkins Plantation), part of, being lot 7 in the sixth range of lots in said township. Said lot contains one hundred sixty acres, more or less	Two dollars and sixteen cents	2 16
Total	Eight thousand four hundred thirty-two dollars and ninety-one cents	\$8,432 91

Townships.	Tax.	
D, R. 1	Fourteen dollars and forty cents	\$14 40
No. 1, R. 2, W. B. K. P	Nine dollars	9 00
No. 3, R. 3, W. B. K. P	Twenty-one dollars and sixty cents	21 60
No. 2, R. 4, W. B. K. P	Seventeen dollars and sixty-four cents	17 64
No. 3, R. 4, W. B. K. P	Nine dollars	9 00
No. 1, R. 5, W. B. K. P	Four dollars and thirty-two cents	4 32
No. 2, R. 5, W. B. K. P	Twelve dollars	12 00
No. 3, R. 5, W. B. K. P	Nineteen dollars and fifty cents	19 50
No. 1, R. 6, W. B. K. P., south part	Five dollars and twenty-five cents	5 25
No. 1, R. 6, W. B. K. P., middle part	One dollars and thirty-seven cents	1 37
No. 1, R. 6, W. B. K. P., north part	Eight dollars and twenty-five cents	8 25
No. 2, R. 6, W. B. K. P	Twelve dollars	12 0 0
No. 3, R. 6, W. B. K. P	Eleven dollars and seventeen cents	11 17
No. 1, R. 7, W. B. K. P	Fifteen dollars	15 00
No. 2, R. 7, W. B. K. P	Four dollars and ten cents	4 10
No. 1, R. 8, W. B. K. P	Ten dollars and fifty cents	10 50
No. 4, R. 1, B. K. P	Seven dollars and twenty cents	7 20
No. 3, R. 2, B. K. P	Eight dollars and sixty-four cents	864

FRANKLIN COUNTY PUBLIC LANDS.

STATE TAX.

FRANKLIN COUNTY PUBLIC LANDS-Concluded.

.

Tax.	
Eleven dollars and fifty-two cents	11 52
Seven dollars and twenty cents	7 20
Four dollars and ninety-three cents	4 93
Four dollars and thirty-two cents	4 32
Two hundred eighteen dollars and ninety-one cents	\$213 91
	Eleven dollars and fifty-two cents Seven dollars and twenty cents Four dollars and ninety-three cents Four dollars and thirty-two cents

STATE TAX.

HANCOCK COUNTY.

4

Towns	Tax.	
Amberst		\$243 34
Aurora	One hundred thirty-eight dollars and ninety-eight cents	138-98
Bluehill		1.791 55
Brooklin	five cents	609 04
Brooksville	Eight hundred thirty-five dollars and eighty-two cents	83 5 8 2
Bucksport		2.845 02
Castine		1.657 58
Cranberry Isles	eight cents Six hundred twenty-one dollars and fifty-three cents	621 53
Deer Isle	One thousand two hundred fourteen dollars and six cents	1,214 06
Dedham	Three hundred four dollars and eighty-one cents	304 81
Eastbrook	One hundred fifty-seven dollars and fifty-nine cents	1 57 59
Eden		10 150 (2
Ellsworth	Six thousand fifty-eight dollars and sixty-three cents	19,159 43 6,058 63
Franklin	One thousand forty dollars and ninety-seven cents	1,040 97
Gouldsboro	One thousand two dollars and forty-four cents	1,002 44
Hancock	Nine hundred thirty-three dollars and thirty-seven cents	933 3 7
Isle au Haut	Two hundred forty dollars	240 00
Lamoine	Five hundred fifty-nine dollars and twenty-nine cents	559 29
Mariaville	One hundred fifty-four dollars and twenty-one cents	154 21

Towns.	Tax.	
Nount Desert	Five thousand six hundred thirty-one dollars and forty	
Orland	cents Eight hundred twenty-five dollars and sixty-nine cents_	5,631 4 825 6
Dtis	One hundred ten dollars and eighty-nine cents	110 8
enobscot	Eight hundred three dollars and thirty-two cents	803 3
edgwick	Six hundred sixty dollars and seventy-three cents	660 7
orrento	Eight hundred twenty-two dollars and thirty-six cents	822 3
outhwest Harbor	One thousand two hundred twenty-one dollars and forty cents	1,221 4
stonington	One thousand one hundred seventy-eight dollars and eighty-two cents One thousand sixteen dollars and sixty-seven cents	1,178 8 1,016 6
urry	Five hundred seventy-six dollars and four cents	576 0
wan's Island	Four hundred dollars and eighty-one cents	400 8
remont	Seven hundred sixty-four dollars and fifty-three cents	764 5
renton	Four hundred five dollars and forty-two cents	405 4
erona	Two hundred five dollars and seven cents	205 0
Valtham	Two hundred thirty-five dollars and thirty-two cents	235 3
Vinter Harbor ong Island Pl	One thousand four hundred ninety-nine dollars and fifty-nine cents	1,499 5 72 2
Total	Fifty-six thousand five dollars and five cents	\$56,005 0

HANCOCK COUNTY-Concluded.

.

Townships.	Tax.	
T. NO. 3. NORTH DIVISION, part of, being sections 16, 17, 18, 22, 23, 24, 25, 26, 31, 32, 33, 37, 38, 39, 43, 44, 45, and that part of section 27 not included in the Public Lot. Said sections are reputed to be owned by John Cassidy and contain eleven thousand forty acres, more or less.	One hundred thirty-two dollars and forty-eight cents	\$132 45
T. NO. 3. NORTH DIVISION, part of, being sections 13, 14, 15, 19, 20, 21, 20, 30, 35, 36, 40, 41, 42, 46, 47, 48, and that part of sections 2s and 34 not included in the Public Lot. Said sections are reputed to be owned by H. B. Morison and contain eleven thousand forty acres, more or less.	One hundred thirty-two dollars and forty-eight cents	132 48
T. NO. 4. NORTH DIVISION, part of, being sections 13, 14, 15, 16, 17, 18, 19, 20, 21, 22, 23, and 24 in said township. Said sections are reputed to be owned by H. F. Eaton & Sons and contain seven thousand nine hundred eighty-six acres, more or less	Ninety-five dollars and eighty-three cents	95 SI
T. NO. 4. NORTH DIVISION, part of, being sections 25, 30, and the south half of sections 27 and 28 in said township, in common and undivided. Said sections are reputed to be owned by H. F. Eaton & Sons, et als, and contain one thousand eight hundred ninety-five acres, more or less	Twenty-two dollars and seventy-four cents	22 7
T. NO. 4. NORTH DIVISION, part of, being sections 26 and 29 in said township, in common and undivided. Said sections are reputed to be owned by F. H. Todd & Sons, et als, and con- tain one thousand two hundred ninety-nine acres, more or less.	Fifteen dollars and fifty-nine cents	15 5
T. NO. 4, NORTH DIVISION, part of, being sections 31, 32, 33, 37, 38, 39, 43, 44, and 45 in said township. Said sections are reputed to be owned by the Lester Dwinel estate and contain five thousand seven hundred twenty-seven acres, more or less	Sixty-eight dollars and seventy-two cents	68 7

--

.

٠

STATE TAX.

.

EANCOCK COUNTY WILD LANDS-Continued.

Townships.	Tax.	
T. NO. 4, NORTH DIVISION, part of, being that part of section 34 not included in the Public Lot, all of sections 40 and 43 and the west half of sections 35, 41 and 47 in said township. Said described land is reputed to be owned by C. L. Hathaway and contains two thousand six hundred eighty-three acres, more or less	Thirty-two dollars and twenty cents	32 20
T. NO. 4. NORTH DIVISION, part of, being sections 36, 42, 43, and the east half of sections 35, 41 and 47, in said township. Said sections are reputed to be owned by the Machias Lumber Co., and contain two thousand eight hundred thirty-four acres, more or less	Thirty-four dollars	34 00
TWO-MILE STRIP NORTH OF T. NO. 3, NORTH DIVISION, part of, being the east half of said strip, or lots 4, 5, 6, 10, 11 and 12. Said lots are reputed to be owned by John Cassidy and contain three thousand nine hundred twenty-two acres, more or less	Forty-one dollars and eighteen cents	41 18
TWO-MILE STRIP NORTH OF T. NO. 3, NORTH DIVISION, part of, being the west half of said strip, or lots 1, 2, 3, 7. 8 and 9. Said lots are reputed to be owned by H. B. Morison and con- tain three thousand nine hundred twenty-two acres, more or less	Forty-one dollars and eighteen cents	41 18
STRIP NORTH OF T. NO. 4, NORTH DIVISION. Said strip is reputed to be owned by H. F. Eaton & Sons and contains eight thousand two hundred seven acres, more or less	Eighty-six dollars and eighteen cents	S6 1 8
T. NO. 7. SOUTH DIVISION, part of, being the north part of said township, containing, exclusive of Public Lot, eight thousand seven hundred twenty acres, more or less	Ninety-one dollars and fifty-six cents	91 56

٠

T. NO. 7. SOUTH DIVISION, part of, being the south part of said township, containing, exclusive of Public Lot, nine thousand two hundred twenty acres, more or less	Sixty-two dollars and twenty-three cents	62 23
PLANTATION NO. 8, (formerly T. No. 8, South Division), contain- ing nine thousand six hundred acres, more or less	Seventy-two dollars	72 00
T. NO. 9, SOUTH DIVISION, part of, in common and undivided, being the north part of said township, bounded and described as follows: Beginning at the northwest corner of T. No. 10, South Division: thence south along the west line of said town- ship to the north line of land said to be held by John E. Chap- man, as trustee; thence westerly along the north line of said land of Chapman to the east line of the town of Franklin; thence northerly by the east line of said Franklin to the south line of the town of Eastbrook; thence east along the south line of the town of Eastbrook; thence east line of T. No. 16, M. D., to the point begun at. Said land is reputed to be owned by Hannibal E. Hamlin, et al, and contains two thousand twenty-five acres, more or less	Twelve dollars and fifteen cents	12 15
T. NO. 9. SOUTH DIVISION, part of, being the south part of said township, bounded and described as follows: Beginning at the northeast corner of the town of Sullivan; thence west along the north line of Sullivan 328 rods; thence northerly 484 rods; thence westerly 160 rods, to the east line of the town of Frank- in; thence north along the east line of the town of Franklin to the south line of land said to be owned by Hannibal E. Hamlin, et als; thence east along the south line of said Hamlin to the west line of T. No. 10, South Division; thence south along the west line of T. No. 10, South Division, to the point of begin- ning. Said described land is reputed to be held by John E. Chapman as trustee and contains three thousand two hundred thirty-five acres, more or less	Nineteen dollars and forty-one cents	19 41


900 Снар. 445

STATE TAX.

HANCOCK COUNTY WILD LANDS-Continued.

Townships. Tax. T. NO. 9. SOUTH DIVISION, part of, being a tract of land in the southwast part of said township, bounded and described as follows: Beginning at the southeast corner of the town of Franklin; thence east on the north line of the town of Sullivan 184 rods; thence northerly 484 rods, more or less; thence west 160 rods to the east line of the town of Franklin; thence south along the east line of said town of Franklin, there sould beginning, according to a survey and plan of said township made by G. E. Simpson, in 1888. Said land is reputed to be owned by E. P. Grimes, and contains five hundred acres, more Three dollars or less 3 00 T. NO. 10, SOUTH DIVISION, part of, being a tract of land, in common and undivided, in the northeast part of said township, bounded and described as follows: Beginning on the north line of T. No. 10, S. D., 334 rods, more or less, west from the northwest corner of the Public Lot; thence east along said north line 334 rods, more or less, to the northwest corner of the Public Lot; thence south on the west line of said Public Lot about 160 rods to the southwest corner of said Public Lot; thence east along the south line of said Public Lot 800 rods, more or less, to the west line of the town of Cherryfield; there south on said west line of the town of Cherryfield 400 rods, more or less, to the northeast corner of land said to be owned by Truman Leighton: thence west along the north line of said Leighton and on the north line of land said to be owned by M. L. <u>Robin</u>son and on the north line of land said to be owned by F. W. Goodwin 1,134 rods, more or less, to the southeast corner of land said to be owned by A. Campbell & Co.; thence north 560 rods, more or less, to the point of beginning. Said tract is reputed to be owned by A. Campbell & Co., et als, and contains three thousand three hundred thirty-two acres, more or less------Twenty-four dollars and ninety-nine cents-----24 99

- T. NO. 10, SOUTH DIVISION, part of, being a tract of land lying in the northwest part of said township, bounded and described as follows: Beginning on the south line of township No. 16, M. D., at a point about 400 rods east of the northeast corner of T. No. 9, S. D.; thence south 280 rods, more or less, to the northeast corner of land said to be owned by A. Campbell & Co.; thence west 400 rods, more or less, to land said to be owned by Gideon L. Joy, et als; thence north 280 rods, more or less, to the south line of T. No. 16, M. D.; thence east along the south line of T. No. 16, M. D., 400 rods, more or less, to the point of beginning. Said tract is reputed to be owned by W. M. Nash and contains seven hundred arees, more or less.
- T. NO. 10, SOUTH DIVISION, part of, being a tract of land lying in the northwest part of said township, bounded and described as follows: Beginning at the southeast corner of land said uo be owned by W. M. Nash: thence south 280 rods, more or less, to land said to be owned by F. W. Goodwin; thence west along the north line of said Goodwin's land 400 rods, more or less, to the southeast corner of land said to be owned by Gideon L. Joy, et als; thence north along the east line of said Joy's land 280 rods, more or less, to the southwest corner of land said to be owned by W. M. Nash; thence east along the south line of said Nash's land 400 rods, more or less, to the point of beginning. Said described tract is reputed to be owned by A. Campbell & Co., and contains seven hundred acres, more or less
- T. NO. 10, SOUTH DIVISION, part of, being a tract of land lying in the northwest corner of said township, bounded and described as follows: Beginning at the northwest corner of said T. No. 10, South Division; thence east on the south line of T. No. 16, M. D., across Narraguagus Lake, about 400 rods to the northwest corner of land said to be owned by W. M. Nash; thence south along the west line of said Nash's land 240 rods, more or less, to the northeast corner of land said to be owned by Gideon L. Joy, et als; thence west along the north line of said Joy's land 400 rods, more or less, to the east line of said T. No. 9, South Division; thence north along the east line of said T. No. 9, South Division, 240 rods, more or less, to the point of beginning. Said described land is reputed to be owned by A. L. Stewart & Sons, and contains six hundred acres, more or less



902 Снар. 445

.


HANCOCK COUNTY WILD LANDS-Continued.

Townships.	Tax.	
 T. NO. 10, SOUTH DIVISION, part of, being a tract of land lying in the northwest part of said township, bounded and described as follows: Beginning on the east line of T. No. 9, South Division, at the southwest corner of land said to be owned by A. L. Stewart & Sons; thence east 400 rods, more or less, to land said to be owned by W. M. Nash: thence south 320 rods, more or less, to land said to be owned by F. W. Goodwin; thence west along the north line of said Goodwin's land 400 rods, more or less, to the east line of T. No. 9, South Division, thence north on the east line of said township No. 9, South Division, 320 rods, more or less, to the point of beginning. Said described tract is reputed to be owned by Gideon L. Joy, et als, and contains eight hundred acres, more or less. T. No. 10. SOUTH DIVISION, part of, bounded and described as follows: Beginning at the east line of said Robinson 220 rods; thence east along the west line of said Robinson 220 rods; thence east along the south line of said Robinson 220 rods; thence east along the south line of said Robinson's land and on the south line of land said to be owned by Truman Leighton 252 rods, more or less, to the west line of the town of Cherryfield to the north line of the town of Steuben; thence west along the south line of along the east line of said to be owned by Truman Leighton 252 rods, more or less, to the west line of land said to be owned by Truman Leighton 252 rods, more or less, to the east line of land said to be owned by Truman Leighton 252 rods, more or less, thence north along the east line of said Grimes St rods, more or less, along the east line of said Grimes, thence south 200 rods, more or less; thence west 16 rods, more or less; thence west 54 rods, more or less; thence west 67 rods, more or less; thence west 54 rods, more or less; thence west 67 rods, more or less; thence west 67 rods, cone or less; thence west 54	Six dollars	6 00

STATE TAX.

along the township line 200 rods to the point of beginning, not including in said description the "Tilden Block," so called, the settlers' lots in the southeast part of said township on the Cherryfield road, the Freeman or "Hermitage Lot," so called, understood to be a Public Lot, and the Jacob Bailey lot of 30 acres, on the Cherryfield road, and the Dutton Camp Lot at the easterly end of Spring River Lake. Said described land is reputed to be owned by F. W. Goodwin and contains ten thousand two hundred forty-six acres, more or less.

- T. NO. 10, SOUTH DIVISION, part of, being a tract of land in the east part of said township, bounded and described as follows: Beginning on the west line of the town of Cherryfield at the southeast corner of land said to be owned by A. Campbell & Co., et als, and at a point about 560 rods south of the south line of the town of Deblois; thence south on the west line of the town of Cherryfield 220 rods, more or less, to land said to be owned by F. W. Goodwun: thence west 72 rods. more or less, to the southeast corner of land said to be owned by M. L. Robinson; thence north along the east line of said Robinson's land 220 rods, more or less, to the south line of said to be owned by A. Campbell, et als; thence east along the south line of said Campbell's land 72 rods, more or less, to the point of beginning. Said described land is reputed to be owned by Truman Leighton and contains one hundred acres, more or less.
- T. NO. 10, SOUTH DIVISION, part of, being a tract of land lying in the northeast part of said township, bounded and described as follows: Beginning at the northwest corner of land said to be owned by Truman Leighton; thence south along the west line of said Leighton's land 220 rods, more or less: thence west IS0 rods, more or less; thence north 220 rods, more or less, to south line of land said to be owned by A. Campbell, et als; thence east along the south line of said Campbell 180 rods to the point begun at. Said land is reputed to be owned by M. L. Robinson and contains two hundred sixty acres, more or less.
- T. NO. 10. SOUTH DIVISION, part of, being one of the settlers' lots, so called, in the southeast part of said township near the Cherryfield road. Said lot is reputed to be owned by Frank E. Small and contains one hundred fifty acres, more or less....



STATE TAX.

Townships. Tax. T. NO. 10, SOUTH DIVISION, part of, being one of the settlers' lots, so called, in the southeast part of said township near the Cherryfield road. Said lot is reputed to be owned by George S. Downing and contains one hundred thirty-nine acres, more 1 04 or less One dollar and four cents T. NO. 10, SOUTH DIVISION, part of, being one of the settlers' lots, so called, in the southeast part of said township near the Cherryfield road. Said lot is reputed to be owned by Aaron T. Thirty-eight cents Worster and contains fifty acres, more or less 38 T. NO. 10, SOUTH DIVISION, part of, being one of the settlers' lots, so called, in the southeast part of said township. Said lot is reputed to be owned by Hattie Worster and contains twentyeight acres, more or less 21 Twenty-one cents T. NO. 10, SOUTH DIVISION, part of, being the "Tilden Block," so called, in common and undivided. Said lot lies near the center of the township and is bounded on all sides by land said to be owned by F. W. Goodwin. Said lot is reputed to be owned by Campbell and Nash and contains two hundred sixty acres, more or less One dollar and ninety-six cents 1 96 T. NO. 10, SOUTH DIVISION, part of, being a lot of land lying near the center of said township, and at the westerly end of Spring River Lake, bounded on the north by Spring River Lake; on the east by land said to be owned by F. W. Goodwin; on the southerly side by the Cherryfield road and on the west by land said to be owned by F. W. Goodwin. Said lot is reputed to be owned by Jacob Bailey and contains thirty acres, more or less 22 Twenty-two cents T. NO. 10, SOUTH DIVISION, part of, being a small lot of land . reserved for a camp lot lying near the east end of Spring River Lake on the east side of Tunk Bridge. Said lot is reputed to be owned by Mary J. Dutton and contains ten acres, more or less Eight cents 08

HANCOCK COUNTY WILD LANDS-Continued.

7 (H) (H)

- T. NO. 10, SOUTH DIVISION, part of, being a tract of land in the southwest corner of said township, bounded and described as follows: Beginning at the southwest corner of said township: thence running east on the line between said township and T. No. 7, South Division. 307 rods, more or less, to the west line of land said to be owned by E. P. Grimes; thence north 220 rods: thence west 307 rods, more or less, to the east line of T. No. 9. South Division: thence south along said east line of T. No. 9. South Division, 220 rods, more or less, to the point of beginning. Said described tract is reputed to be owned by E. P. Grimes and contains four hundred twenty-five acres, more or less
- T. NO. 10. SOUTH DIVISION, part of being a tract of land in the southwest part of said township, bounded and described as follows: Beginning on the west line of said township 220 rods north from the southwest corner of said township: thence east 307 rods, more or less, to the west line of land said to be owned by E. P. Grimes; thence north along the west line of said Grimes' land 340 rods, more or less: thence west 307 rods, more or less, to the west line of T. No. 10, S. D.; thence south along the west line of said T. No. 10, S. D., 340 rods, more or less, to the point of beginning. Said land is reputed to be owned by Eugene Danforth and contains six hundred fifty-four acres. more or less
- P. NO. 10, SOUTH DIVISION, part of, being a tract of land in the southwest part of said township bounded and described as follows: Beginning on the west line of T. No. 10, S. D., 560 rods from the southwest corner of said township and on the north line of land said to be owned by Eugene Danforth; thence east along the north line of said Danforth 400 rods; thence north 400 rods, more or less; thence west 400 rods, more or less, to the west line of T. No. 10, S. D.; thence south along the west line of said T. No. 10, S. D., 400 rods to the point begun at. Said described land is reputed to be owned by the Franklin Land. Mill & Water Co., and contains one thousand acres, more or less
- 3 18 Three dollars and eighteen cents 4 91 Four dollars and ninety-one cents_____ 7 50 Seven dollars and fifty cents_____



506

STATE TAX.

HANCOCK COUNTY WILD LANDS-Continued.

Townships.	Tax.	
T. NO. 10, SOUTH DIVISION, part of, being a tract of land lying in the west part of said township, bounded and described as follows: Beginning on the west line of said township at a point 960 rods from the southwest corner of said township and on the north line of land said to be owned by the Franklin Land, Mill & Water Co.; thence east along said north line 256 rods to the west line of land said to be owned by F. W. Good- win, et al; thence north along the west line of said Goodwin, et al, 200 rods, more or less; thence west 256 rods to the west line of T. No. 10, S. D.; thence south along said west line of T. No. 10, S. D.; 200 rods, more or less, to the point begun at. Said described land is reputed to be owned by E. P. Grimes and contains three hundred twenty acres, more or less.	Two dollars and forty c en ts	2 40
T. NO. 10, SOUTH DIVISION, part of, being a tract of land in the southwest part of said township bounded and described as fol- lows: Beginning on the south line of said township 307 rods, more or less, from the southwest corner of said township; thence north 560 rods, more or less, to the south line of land said to be owned by the Franklin Land, Mill & Water Co.; thence east along the south line of said Franklin Land, Mill and Water Co. land 93 rods, more or less; thence north along the east line of said Franklin Land, Mill & Water Co., 400 rods, more or less, to the south line of land said to be owned by F. W. Goodwin et al; thence east along the south line of said Goodwin's land 322 rods, more or less, to the west line of said Goodwin's land 322 rods, more or less, to the west line of said Goodwin's land; thence south 760 rods, more or less; thence northwesterly 220 rods, more or less; thence south 308 rods; thence east 16 rods, more or less; thence south 38 rods; or less, to the south line of T. No. 10, S. D.; thence west along said line to the point begun at. Said described land is reputed to be owned by E. P. Grimes and contains two thousand seven hundred fifty acres more or less.	Twenty dollars and sixty-two cents	20 62

.

- T. NO. 10, SOUTH DIVISION, part of, being a tract of land in the west part of said township, bounded and described as follows: Beginning on the north line of land said to be owned by the Franklin Land. Mill & Water Co. 256 rods, more or less, from the west line of said T. No. 10, S. D.; thence east following the course of the said company's north line 544 rods, more or less; thence north 228 rods, more or less; thence west 544 rods, more or less; thence south 228 rods, more or less; the point begun at. Said described land is reputed to be owned, in common and undivided. by Grimes & Goodwin, and contains eight hundred acres: more or less.
- T. NO. 16, MIDDLE DIVISION, part of, being sections 1 and 2, in said township. Said sections are reputed to be owned by Whitcomb, Haynes & Co., and contain one thousand two hundred eighty acres, more or less.....
- T. NO. 16. MIDDLE DIVISION, part of, being sections 3, 4 and 7, with the exception of a fifty-acre lot in said section 7; north half of section 8; sections 11, 17 and 19, and the north half and southeast quarter of section 10; that part of the northeast quarter of section 22 and the southeast guarter of section 16 lying east of the Narragnagas river: sections 34, 35, 26, 27, 28, 29, 31, 32; the north half of section 33; sections 34 and 35, in common and undivided. Said described land is reputed to be owned by A. Campbell & Co., et als, and contains eleven thousand four hundred seventy acres, more or less.
- T. NO. 16. MIDDLE DIVISION, part of, being sectison 5, 6 and 12, in said township, reputed to be owned by A. L. Stewart & Sons and containing one thousand nine hundred twenty acres, more or less
- T. NO. 16, MIDDLE DIVISION, part of, being the south half of section 8; the southwest quarter of section 10; section 24; and that part of section 26 lying west of the Narraguagas river, all of said land being owned in common and undivided. Said land is reputed to be owned by Stewart & Wyman and contains one thousand two hundred twenty acres, more or less......

Six dollars	6	00
Seven dollars and sixty-eight cents	7	68
Sixty-eight dollars and eighty-two cents	68	82
Eleven dollars and fifty-two cents	11	52
Seven dollars and thirty-two cents	7	32

STATE TAX.

HANCOCK COUNTY WILD LANDS-Continued.

10.

.

Townships.	Tax.	
T. NO. 16, MIDDLE DIVISION, part of, being the east part of section 13, section 14, south half of section 15, and that part of the south half of section 16 lying west of the Narraguagas river. the east part of section 20, all of section 21 and that part of the north half of section 22 lying west of the Narraguagas river. Said land is reputed to be owned by Jasper Wyman and con- tains two thousand seven hundred four acres, more or less	Sixteen dollars and twenty-two cents	16 22
T. NO. 16, MIDDLE DIVISION, part of, being section 30 in said township, reputed to be owned by Jasper Wyman & Son and containing six hundred forty acres, more or less	Three dollars and eighty-four cents	3 84
T. NO. 16, MIDDLE DIVISION, part of, being that part of section 36 lying east of the Narraguagas river. Said land is reputed to be owned by W. M. Nash and contains five hundred forty acres, more or less	Three dollars and twenty-four cents	3 24
T. NO. 16, MIDDLE DIVISION, part of, being section 18, the west part of section 20 and the south half of section 33. Said land is reputed to be owned by A. Campbell & Co., and contains one thousand four hundred acres, more or less	Eight dollars and forty cents	8 40
T. NO. 16, MIDDLE DIVISION, part of, being section 9 in said township, in common and undivided. Said section is reputed to be owned by the William Freeman estate, et al, and contains six hundred forty acres, more or less	Three dollars and eighty-four cents	3 84
T. NO. 16, MIDDLE DIVISION, part of, being the west part of section 13 in said township, containing two hundred sixteen acres, more or less	One dollar and thirty cents	1 30

- MOOSE HILL PLANTATION, (formerly T. No. 21, Middle Division), containing twenty-two thousand eighty acres, more or less
- T. NO. 22, M. D., part of, being a tract of land in the northeast corner of said township, bounded and described as follows: Beginning at the southeast corner of T. No. 28, M. D., thence west along the south line of said T. No. 28, M. D., two miles, more or less; thence south one mile and a half, more or less; thence east one mile, more or less; thence south one-half mile, more or less; thence east one mile to the west line of Beddington; thence north along the west line of Beddington two miles, more or less, to the point begun at, excepting from said description a reservation of 195 acres on the shore of Chalk Pond. Said described land, with the exception noted, is reputed to be owned, in common and undivided, by A. Campbell & Co., et als, and contains two thousand forty-five acres, more or less.
- T. NO. 22, M. D., part of, being a tract of land in the northeast part of said township, bounded and described as follows: Beginning at the northeast corner of the Public Lot that lies in the north part of said township; thence north 160 rods, more or less, to land said to be owned by A. Campbell & Co., et als; thence east along the line of said Campbell's land 320 rods, more or less; thence south 160 rods, more or less; there west 320 rods to the point of beginning. Said lot, known as a "ticket lot," is reputed to be owned by A. Campbell & Co., and contains three hundred twenty acres, more or less.

STATE TAX.

HANCOCK COUNTY W	ILD LANDS-Continued.	
Townships.	Tax.	
NO. 22, M. D., part of, being a tract of land in the east part of said township, bounded and described as follows: Beginning on the east line of said township two miles, more or less, from the northeast corner of said township and on the south line of land said to be owned by A. Campbell, et als; thence west along the south line of A. Campbell & Co. et als, one mile and a half, more or less; thence south two miles and a half, more or less; thence east one and a half miles to the east line of T. No. 22, M. D.; thence north along said east line two miles, more or less, to the point begun at. Said land is reputed to be owned by G. R. Campbell & Co., and contains two thousand four hundred acres, more or less.	Fourteen dollars and forty cents	14 40
NO. 22. M. D., part of, being a tract of land bounded and described as follows: Beginning at the southwest corner of the town of Beddington; thence north along said west line one mile and a half, to the south line of land said to be owned by; G. R. Campbell & Co.; thence west along the south line of said Campbell one and a half miles, more or less; thence north along the west line of said Campbell two and a half miles, more or less, to the south line of said to be owned by A. Campbell; thence west along the north half of said to be owned by A. Campbell; thence west along the south line of said campbell one-half mile, more or less, to the south line of said compbell; dong the west line of land of A. Campbell & Co. and A. Campbell & Co. et als, to the south line of T. No. 28, M. D.; thence west along said south line four miles, more or less, to the east line of T. No. 21, M. D.; thence south along said east line similes, more or less, to the point line, six miles, more or less, to the point line, six description the Public Lots, in said township, of 960 acres. Said described land is reputed to be owned by Whitcomb, Harnes & Co., and contains, exclosive of Public Lots, is seventeen thousand one hundred twenty acres,		
more or less	One hundred two dollars and seventy-two cents	102 72

•

NOODE OOTNER THE DATA .

1

T. NO. 22, M. D., part of, being a	lot of land lying on the east line
	parcel of land containing Chalk
Pond. Said lot contains one	hundred ninety-five acres, more
or less	

- T. NO. 28, M. D., part of, in common and undivided, being the "two-mile strip," so called, in the east part of said township, bounded and described as follows: On the north by the south line of T. No. 34, M. D.; on the east by the west line of T. No. 29, M. D.; on the south by the north line of T. No. 22, M. D.; on the west by land said to be owned by J. W. M. & F. C. Nash and by the Public Lots, not including in said description a ticket lot, so called, numbered 33 and containing 160 acres. Said described land is reputed to be owned by W. M. Nash, et als, and contains, exclusive of said ticket lot, seven thousand five hundred twenty acres, more or less.
- T. NO. 28. M. D., part of, in common and undivided, being the half-mile strip, so called, in the east half of said township, bounded and described as follows: On the north by the south line of T. No. 34, M. D.; on the east by the two-mile strip, so called, and said to be owned by W. M. Nash, et als; on the south by the north line of T. No. 22, M. D.; on the west by land said to be owned by Whitcomb, Haynes & Co., not including in said description that part of the Public Lots that lie within the bounds of said half-mile strip here described. Said strip is reputed to be owned by J. W. M. & F. C. Nash and contains, exclusive of said Public Lots, one thousand six hundred acres, more or less.
- T. NO. 23, M. D., part of, being the west part of said township, bounded and described as follows: On the north by the south line of T. No. 34, M. D.; on the east by the balf-mile strip, so called, and said to be owned by J. W. M. & F. C. Nash; on the south by the north line of T. No. 22, M. D.; on the west by the east line of the town of Aurora. Said land is reputed to be owned by Whitcomb, Haynes & Co., and contains, exclusive of Public Lot, twelve thousand nine hundred nineteen acres, more or less

One dollar and three cents	1 03
Seventy-eight dollars and ninety-six cents	78 96
Sixteen dollars and eighty cents	16 80
One hundred thirty-five dollars and sixty-five cents	135 65

STATE TAX

Townships.	Tax.	
NO. 28, M. D., part of, being lot 33, a ticket lot, so called, in common and undivided, lying northeast of and cornering on the Public Lot that lies in the south half of said township. Said lot is reputed to be owned by Nichols & Campbell and contains one hundred sixty acres, more or less.	One dollar and sixty-eight cents	1 6S
NO. 32. M. D., part of, being a strip of land in the eastern part of the township, bounded and described as follows: Beginning at the southeast corner of the town of Greenfield; thence west along the south line of said Greenfield one and a half miles; thence south one mile; thence west 80 rods; thence south one mile; thence east 80 rods to the northwest corner of ticket lot, so called, numbered 19; thence 160 rods in the same direction along the east line of said ticket lot; thence south 160 rods along the east line of said ticket lot; thence south 160 rods along the east line of said ticket lot; thence south three miles and a half to the north line of the town of Amherst; thence east along the north line of Great Pond Plantation; thence north along the west line of said Great Pond Plantation; thence north along the west line of said Great Pond Plantation is miles, to the point of beginning, not including in said description the farm lots of B. F. Jackson and C. H. Jackson, in the north part of said described land. Said described land is reputed to be owned by R. B. Dunning and contains, exclusive of said farm lots, five thousand five hundred sixty acres, more or less	Forty-one dollars and seventy cents	41 70
NO. 32, M. D., part of, being a ticket lot, so called, numbered 19, in the northeast quarter of said township, bounded on the north, east and south by land said to be owned by R. B. Dun- ning and on the west by land said to be owned by Whitcomb, Haynes & Co., according to the plan of said township made by Rufus Putnam, in 1786. Said lot is reputed to be owned by Buzzell & Engel, in common and undivided, and contains one hundred sixty acres, more or less	One dollar and twenty cents	1 20

.

912 Снар. 445

STATE TAX.

T. NO. 32, M. D., part of, being a tract of land lying In the east half of said township bounded and described as follows: Beginning on the south line of the town of Greenfield one and a half miles from the southeast corner of said town; thence south one mile; thence west 80 rods; thence south one mile; thence south along the west line of ticket lot number 19; thence south along the west line of said ticket lot for rods and in the same direction three miles at a half to the north line of said Amherst one and a half miles to the center line of Greenfield; thence east along said center line is x miles to the south line of Greenfield; thence east along said south line of Greenfield; thence east along said south line of Greenfield; the point begun at, not including in said description the Public Lots and ticket lot number 23. Said described land is reputed to be owned by Whitcomb, Haynes & Co., and contains, with the exceptions noted, four thousand eight hundred acres, more or less	
T. NO. 32, M. D., part of, being a ticket lot, numbered 23, in the east half of said township, bounded and described as follows: Beginning at the southeast corner of the Public Lot in the north half of said township; thence south 160 rods; thence west 160 rods; thence north 160 rods to the south line of the Public Lot; thence east along the south line of the Public Lot 160 rods to the point begun at. Said lot contains one hundred sixty	

58

T. NO. 32, M. D., part of, being the west half of said township, in common and undivided. Said west half is reputed to be owned by Henry Prentiss estate and contains eleven thousand two hundred acres, more or less_____

acres, more or less_____

- T. NO. 32, M. D., part of, being a farm lot in the northeast part of said township. Said lot is reputed to be owned by Benj. F. Jackson and contains one hundred acres, more or less
- T. NO. 32, M. D., part of, being a farm lot in the northeast part of said township. Said lot is reputed to be owned by M. W. Jack-son and contains one hundred acres, more or less.....
- GREAT POND PLANTATION. (formerly T. No. 33, M. D.), con-taining twenty-two thousand eighty acres, more or less------

Thirty-six dollars~	36	00	
One dollar and twenty cents	1	20	
Eighty-four dollars	34	00	
Ninety cents		90	
Ninety cents		90	
One hundred sixty-five dollars and sixty cents	. 165	60	Ì

STATE TAX

Chap. 445

ారి

HANCOCK COUNTY WILD LANDS-Continued.

Townships.	Tax.	
T. NO. 34. MIDDLE DIVISION, part of, being a mile and a half strip in the north half of said township, in common and un- divided, bounded and described as follows: On the north by the south line of township No. 40, M. D.; on the east by the west line of township No. 35, M. D.; on the south by land said to be owned by A. Campbell, and W. M. Nash et als; on the west by the east line of Great Pond Plantation. Said land is reputed to be owned by Eugene Hale, et als, and contains five thousand seven hundred sixty acres, more or less	Sixty-nine dollars and twelve cents	69 12
T. NO. 34, MIDDLE DIVISION, part of, being the south three- quarters of said township, in common and undivided, bounded and described as follows: On the north by land said to be owned by Eugene Hale, et als; on the east by the west line of township No. 35, M. D.; on the south by the north line of town- ship No. 28, M. D.; on the west by the east line of Great Pond Plantation; not including in the above description the ticket lots, so called, numbered 25, 34, 47 and 55, and the Public Lots, the ticket lots and the Public Lots being according to a plan of said township made by Rufus Putnam, in 1786, and recorded in the Land Office of the State of Maine, all of which ticket lots lie in the south three-quarters of said township. The said south three-quarters of said township, with the exceptions noted, is owned by A. Campbell, W. M. Nash, et als, and con- tains fifteen thousand five hundred twenty acres, more or less	one hundred eighty-six dollars and twenty-four cents	186 24
I. NO. 34, MIDDLE DIVISION, part of, being a ticket lot, so called, numbered 25 and lying in the south half of said town- ship, according to a survey and plan of said township made and returned to the Land Office of the Commonwealth of Massa- chusetts by Rufus Putnam, in 1786. Said lot is reputed to be owned by A. Campbell & Co., and contains one hundred sixty acres, more or less.	One dollar and ninety-two cents	1 92

T. NO. 33, MIDDLE DIVISION, part of, being a tleket lot, so called, numbered 34 according to a survey and plan of said township made and returned to the Land Office of the Common-wealth of Massachusetts by Rufus Putnam, in 1786. Said lots is reputed to be owned by Rufus Putnam, in 1786. Said lots are reputed to the owned by Rufus Putnam, in 1786. Said lots are reputed to be owned by Rufus Putnam, in 1786. Said lots are reputed to be owned by Rufus Putnam, in 1786. Said lots are reputed to be owned by Rufus Putnam, in 1786. Said lots are reputed to the owned by Rufus Putnam, in 1786. Said lots are reputed to the owned by Rufus Putnam, in 1786. Said lots are reputed to the owned by Rufus Putnam, in 1786. Said lots are reputed to the owned by Rufus			
 called, numbered 47 and 55, according to a survey and plan of said lots are reputed to be owned by J. W. M. Nash, et al, in common and undivided, and contain three hundred twenty acres, more or less T. NO. 35. MIDDLE DIVISION, part of, being a tract of land lying in the northwest part of said township, bounded and described as follows: On the north by land said to be owned by L. B. Curtis, et al, and contains three hundred to be owned by L. B. Curtis, et al, and contains three hundred to be owned by L. B. Curtis, et al, and contains three hundred to be owned by L. B. Curtis, et al, and contains three hundred to be owned by L. B. Curtis, et al, and contains three hundred to be owned by L. B. Curtis, et al, and contains three hundred to be owned by E. B. Curtis, et al, and contains three hundred to be owned by E. B. Curtis, et als: on the east by the Public Lot; on the west by the east line of township, bounded and described as follows: On the north by land said to be owned by E. B. Curtis, et als: on the east by the Public Lot; on the west by the east line of township, bounded and described as follows: On the north by land said to be owned by E. B. Curtis, et als: on the east by the Public Lot; on the west by the east line of township, bounded and described as follows: On the north by land said to be owned by E. B. Curtis, et als; on the east by the Public Lot; on the west by the east line of township, bounded and described as follows: On the north by land said to be owned by E. B. Curtis, et als; on the east by the Public Lot; on the west by the east line of township, bounded and described as follows: On the north by land said to be owned by E. B. Curtis, et als; on the east by the Public Lot; on the west by the east line of township, bounded and described as follows: On the north by land said to be owned by E. B. Curtis, et als; on the east by the Public Lot; on the west by the east line of township, bounded and described as follows: On the north by land said to be owned by E. B. Curtis, et a	called, numbered 34 according to a survey and plan of said township made and returned to the Land Office of the Common- wealth of Massachusetts by Rufus Putnam, in 1786. Said lot is reputed to be owned by Whitcomb, Haynes & Co., and con-	Three dollars and eighty-four cents	3 84
township, in common and undivided. Said east half of said township is reputed to be owned by E. B. Curtis, et als, and contains, exclusive of Public Lot, ten thousand eight hundred eighty acres, more or less	called, numbered 47 and 55, according to a survey and plan of said township made by Rufus Putnam, in 1786. Said lots are reputed to be owned by J. W. M. Nash, et al, in common and	Three dollars and eighty-four cents	3 84
 in the northwest part of said township, bounded and described as follows: On the north by the south line of township No. 41, M. D.; on the east by land said to be owned by E. B. Curtis, et als; on the south by land said to be owned by L. O'B. Holway, et al, and by the Public Lot; on the west by the east line of township No. 34, M. D. Said land is reputed to be owned by E. B. Curtis, et al, and contains three thousand eight hundred eighty-four acres, more or less	township, in common and undivided. Said east half of said township is reputed to be owned by E. B. Curtis, et als, and contains, exclusive of Public Lot, ten thousand eight hundred	Fifty-seven dollars and twelve cents	57 12
in the northwest part of said township, bounded and described as follows: On the north by land said to be owned by E. B. Curtis, et als; on the east by the Public Lot; on the south by land said to be owned by W. M. Nash; on the west by the east line of township No. 34, M. D. Said land is reputed to be owned by L. O'B. Holway, et al, in common and undivided, and	in the northwest part of said township, bounded and described as follows: On the north by the south line of township No. 41, M. D.; on the east by land said to be owned by E. B. Curtis, et als; on the south by land said to be owned by L. O'B. Hol- way, et al, and by the Public Lot; on the west by the east line of township No. 34, M. D. Said land is reputed to be owned by E. B. Curtis, et al, and contains three thousand eight hun-	Twenty-nine dollars and thirteen cents	29 13
contains six hundred forty acres, more or less Four dollars and eighty cents 4 50	in the northwest part of said township, bounded and described as follows: On the north by land said to be owned by E. B. Curtis, et als; on the east by the Public Lot; on the south by land said to be owned by W. M. Nash; on the west by the east line of township No. 34, M. D. Said land is reputed to be owned by L. O'B. Holway, et al, in common and undivided, and		
	contains six hundred forty acres, more or less	Four donars and eighty cents	4 50

HANCOCK COUNTY WILD LANDS-Continued.

Townships	Tax.	
F. NO. 35, MIDDLE DIVISION, part of, being a tract of land lying in the west part of said township, bounded and described as follows: On the north by land said to be owned by L. O'B. Holway, et al. and by the Public Lot; on the east by land said to be owned by E. B. Curtis, et als; on the south by land said to be owned by A. Campbell & Co.; on the west by the east line of township No. 34, M. D. Said tract is reputed to be owned by W. M. Nash and contains three thousand three hun- dred sixty acres, more or less.	Seventeen dollars and sixty-four cents	17 64
C. NO. 35, MIDDLE DIVISION, part of, being a tract of land in the southwest part of said township, bounded and described as follows: On the north by land said to be owned by W. M. Nash; on the east by land said to be owned by E. B. Curtis, et als; on the south by the north line of township No. 29, M. D.; on the west by the east line of township No. 34, M. D. Said tract is reputed to be owned by A. Campbell & Co., and con- tains three thousand three hundred sixty acres, more or less	Seventeen dollars and sixty-four cents	17 64
F. NO. 39, MIDDLE DIVISION, part of, being a tract of land in the west part of said township, bounded and described as fol- lows: Beginning at the southwest corner of Grand Falls Plan- tation; thence east along the south line of Grand Falls Planta- tion one mile; thence south six miles, more or less, to the north line of Great Pond Plantation; thence west along the north line of Great Pond Plantation one mile to the east line of Green- field; thence north along the east line of Greenfield six miles, more or less, to the point begun at. Said described tract, known as the Farrar Strip, is reputed to be owned by Whitcomb, Haynes & Co., and contains three thousand eight hundred forty acres, more or less.	Thirty-one dollars and sixty-eight cents	31 63

STATE TAX.

T. NO. 39, MIDDLE DIVISION, part of, being that part of said township lying east of the Farrar Strip, so called, bounded and described as follows: On the north by the south line of Grand Falls Plantation; on the east by the west line of township No. 40, M. D.; on the south by the north line of Great Pond Plantation; on the west by the "Farrar Strip," so called, said to be owned by Whitcomb, Haynes & Co.; excluding from the foregoing description that part of lot 23 lying east of Buffalo Stream, so called; also lots 35, 36 and 51, in said township, said lots being shown upon a survey and plan of said township made by Rufus Putnam, in 1786, and returned by him to the Land Office of the Commonwealth of Massachusetts. The tract described, exclusive of the lots and part of lot noted, and the Public Lots, is reputed to be owned by John Cassidy & Son, and contains seventeen thousand three hundred forty acres, more or less	One hundred forty-three dollars and five cents	143 05	
T. NO. 39, MIDDLE DIVISION, part of, being that part of lot 23 lying east of Buffalo Stream, in said township, according to a survey and plan of said township made and returned to the Land Office of the Commonwealth of Massachusetts by Rufus Putnam, in 1786. Said lot, known as the "Tannery Lot," is reputed to be owned by the Hancock Leather Co., and contains one hundred acres, more or less	Three dollars	3 00	STATE TAX.
T. NO. 39, MIDDLE DIVISION, part of, being lots 35, 36 and 51, in said township, according to a survey and plan of said township made and returned to the Land Office of the Commonwealth of Massachusetts by Rufus Putnam, in 1736. Said lots are reputed to be owned by Eugene Hale, et als, in common and undivided, and contain eight hundred acres, more or less	Six dollars and sixty cents	6 6 0	×
T. NO. 40, MIDDLE DIVISION, part of, being the entire township with the exception of 20 acres, deeded to the Darling heirs, said 20 acres being two small islands in Nicatous Lake and a small tract of land on the extreme point of the peninsula extending from the north into said Nicatous Lake. Said township is owned, with the exceptions noted, by Jerome Butterfield, et al, in common and undivided, and contains twenty-two thousand sixty acres, more or less	Two hundred fifteen dollars and eight cents	215 OS	

HANCOCK COUNTY WILD LANDS-Concluded.		
Townships.	Tax.	
T. NO. 40, MIDDLE DIVISION, part of, being a small tract of land on the extreme point of the peninsula extending from the north into Nicatous Lake; also two small islands in said lake. Said land is reputed to be owned by the Darling heirs, and contains twenty acres, more or less	Twenty cents	20
T. NO. 41, MIDDLE DIVISION, according to a survey and plan of said township made and returned to the Land Office of the Commonwealth of Massachusetts by Rufus Putnam, in 1786. Said township is reputed to be owned by the H. E. Prentiss estate, et als, in common and undivided, and contains twenty- two thousand eighty acres, more or less	Two hundred ninety-eight dollars and eight cents	298 08
BUTTER ISLAND. Said island is reputed to be owned by Harri- man Brothers and contains two hundred sixty acres, more or less	Eight dollars and forty cents	8 40
EAGLE ISLAND. Said island is reputed to be owned by E. C. Quinn and contains three hundred acres, more or less	Fifteen dollars	15 00
SPRUCE HEAD. Said island is reputed to be owned by Mrs. J. S. Eaton and contains two hundred forty acres, more or less	Two dollars and fifty-seven cents	2 57
BEAR ISLAND. Said island is reputed to be owned by Caroline W. Andrews and contains forty acres, more or less	Forty-three cents	43
BEACH ISLAND. Said island is reputed to be owned by Fred A. Carver and contains seventy-five acres, more or less	One dollar and eighty cents	1 50
HOG ISLAND. Said island is reputed to be owned by Fred A. Carver and contains seventy-five acres, more or less	Four dollars and eighty cents	4 80
BRADBURY'S ISLAND. Said island is reputed to be owned by J. M. Vogell and contains one hundred fifty acres, more or less	Three dollars and sixty cents	3 60

.

HANCOCK COUNTY WILD LANDS-Concluded.

-346

POND ISLAND, NEAR LITTLE DEER ISLE. Said island is re- puted to be owned by Fred A. Carver, and contains thirty-two acres, more or less	Sixty cents
WESTERN ISLAND. Said island is reputed to be owned by J. M. Vogell and contains twenty-seven acres, more or less	Sixty cents
LITTLE SPRUCE ISLAND. Said island is reputed to be owned by Freeman C. Leadbetter and contains forty acres, more or less	Seventy-five cents
MARSHALL'S ISLAND. Said island is reputed to be owned by M. D. Lane and contains eight hundred forty-three acres, more or less	Fifteen dollars
PICKERING'S ISLAND. Said island is reputed to be owned by Stacy B. Collins and contains three hundred acres, more or less	Nine dollars and ninety cents
Total	Three thousand two hundred thirty-four dollars and thirty-two cents

60

60

75

15 00

9 90

\$3,234 32

Townships. Tax. No. 3, North Division Ten dollars and eight cents_____ \$10 08 No. 4. North Division Ten dollars and eight cents 10 08 No. 7, South Division_____ Seventy-eight cents 78No. 10 _____ One dollar and ninety-two cents 1 92 No. 16. Middle Division Four dollars and thirty-two cents_____ 4 32 No. 22, Middle Division Four dollars and thirty-two cents------4 32 No. 28, Middle Division Eight dollars and sixty-four cents-----8 64 No. 32. Middle Division Five dollars and seventy-six cents-5 76 No. 34, Middle Division Ten dollars and eight cents_____ 10 08 No. 35, Middle Division Four dollars and thirty-two cents..... 4 32 No. 39, Middle Division Six dollars and forty-eight cents..... 6 48 No. 40, Middle Division Seven dollars and ninety-two cents 7 92 No. 41, Middle Division Eleven dollars and fifty-two cents 11 52 Total Eighty-six dollars and twenty-two cents-\$86 22

HANCOCK COUNTY PUBLIC LANDS.

KENNEBEC COUNTY.

٠

KENNEBEC COUNTY.		
Towns.	Tax.	
AlbionAugusta Belgrade Benton Chelsea China China Farmingdale Farmingdale Fardiner	One thousand one hundred thirty-nine dollars and twen- ty cents Twenty-two thousand five hundred eighty-eight dollars and twenty-four cents. One thousand four hundred dollars and ninety-seven cents One thousand five hundred one dollars and sixty-eight cents Six hundred ninety-six dollars and seventy-eight cents. One thousand six hundred twenty-eight dollars and sixty- four cents One thousand seven hundred fifty-three dollars and twenty-three cents One thousand six hundred forty dollars and twenty- seven cents Six hundred seventy-seven dollars and fifty-nine cents Eleven thousand twelve dollars and thirty-six cents	\$1,139 20 22,588 24 1,400 97 1,501 68 696 78 1,628 64 1,753 23 1,640 27 677 59 11,012 36
fardiner	Four thousand four hundred seventy-eight dollars and thirteen cents One thousand seventy-eight dollars and thirty-five cents Eight hundred seventy-three dollars and fifty-four cents	4.478 13 1,078 35 873 54
Monmouth Mount Vernon Dakland Pittston	One thousand nine hundred sixty dollars and twenty- seven cents One thousand seven dollars and seventy-seven cents Two thousand nine hundred eighty-five dollars and nine- teen cents One thousand four hundred six dollars and fourteen	1, 960 27 1,007 77 2,985 19
Randolph	cents	1,406 14 901 99

STATE TAX.



Towns.	Tax.	
Readfield	One thousand five hundred dollars and seventy-seven cents Three hundred fourteen dollars and seventy-six cents One thousand two hundred fifty-three dollars and fifty- nine cents Three thousand one hundred thirty-one dollars and nine ty-six cents Three hundred eighty-three dollars and seventy-nine cents Eighteen thousand eight hundred sixty-seven dollars and thirty cents	1,500 77 314 76 1,253 59 3,131 96 383 79 15,867 30
West Gardiner	thirty cents	18,867 30 704 13 925 14
Windsor Winslow Winthrop Unity Pl	Seven hundred fifty-six dollars and eighteen cents Six thousand nine hundred nineteen dollars and twenty- three cents Three thousand eight hundred eighty-six dollars and six- ty-seven cents Forty-seven dollars and forty-five cents	756 18 6,919 23 3,836 67 47 45
Total	Ninety-seven thousand four hundred twenty-one dollars and thirty-one cents	\$97,421 31

KENNEBEC COUNTY-Concluded.

KNOX COUNTY.

KNOX COUNTY.		
Towns.	Tax.	
Appleton	Seven hundred fifty-one dollars and thirty-six cents	\$751 36
Camden	ty-eight cents	7,181 48
Cushing	Three hundred eighty-seven dollars and thirty-three cents	387 33
Friendship	Six hundred ninety-six dollars and ten cents	6 96 10
Норе	Six hundred eleven dollars and seventy cents	611 70
Aurricane Isle	One hundred seventy-five dollars and fifty-nine cents	175 59
North Haven	Seven hundred eighty-two dollars and seventy-six cents	782 76
Rockland	Seventeen thousand sixty dollars and eighty-seven cents	17,060 87
Rockport	Four thousand one hundred fifty-four dollars and eighty-	4.154 88
South Thomaston	eight cents One thousand one hundred thirty-four dollars and twen-	4,154 88 1,134 29
St. George		
Thomaston	eight cents Three thousand eight hundred one dollars and eighty-	1,208 28
Union	eight cents One thousand five hundred thirty-two dollars and fifteen	3,801 88
Vinalhaven	Two thousand one hundred ten dollars and twenty-one	1,532 15
Warren	cents	2,110 21
	ninecents	$2,523 \ 09 \\ 817 \ 04$
Washington		
Criehaven Pl		60 92
Matinicus Isle Pl	One hundred sixteen dollars and sixty-eight cents	116 68
Muscle Ridge Pl.	One hundred five dollars	105 00
Total	Forty-five thousand two hundred eleven dollars and six- ty-one cents	\$45,211 61

LINCOLN COUNTY.

Towns.	Tax.	
Alna	Four hundred ninety-eight dollars and ninety-three cents	\$4 95 93
Boothbay	One thousand eight hundred twelve dollars and thirty-	1,812 37
Boothbay Harbor	seven cents Two thousand eight hundred seven dollars and sixty-one	2.807 61
Bremen	cents Four hundred fourteen dollars and twenty-nine cents	414 29
Bristol	Two thousand six hundred thirty-seven dollars and thir- ty cents	2.637 30
Damariscotta	One thousand four hundred fifty-one dollars and six cents	2,057 50 1,451 06
Dresden	One thousand forty-six dollars and nine cents	1,046 09
Edgecomb	Five hundred sixty dollars and seventy-nine cents	560 79
Jefferson	One thousand two hundred eighty-six dollars and forty-	1.286 42
Newcastle	two cents Two thousand forty-seven dollars and sixty-three cents	1,280 42 2,047 63
Nobleborough	Seven hundred thirty-one dollars and forty-five cents	731 45
Somerville	One hundred seventy-nine dollars and eight cents	179 08
Southport	One thousand one hundred forty-eight dollars and twen-	1.148 26
Waldoboro	ty-six cents Three thousand two hundred ninety-nine dollars and thirty-eight cents	1,148 20 3,299 38
Westport	Two hundred seventy-four dollars and thirty-six cents	274 36
Whitefield	One thousand two hundred fifty dollars and fifty cents	1,250 50
Wiscasset	One thousand four hundred forty-six dollars and twenty-	1.446 23
Monbegan Pl.	three cents One hundred fifteen dollars and seventy-four cents	1,446 23 115 74
Total	Twenty-three thousand seven dollars and forty-nine cents	\$23.007 49

OXFORD COUNTY.

Towns.	Ta x .	
Albany	Four hundred seventy-one dollars and seven cents	\$471 07
Andover	Seven hundred ninety-two dollars and twenty-nine cents	792 29
BethelBrownfield	Two thousand eight hundred fifty-three dollars and sixty- five cents	2,853 65 943 51
Buckfield	One thousand two hundred sixty-seven dollars and nine- ty-three cents Two hundred ninety dollars and thirty-seven cents	1,267 93 290 37
Canton	Nine hundred eighty-five dollars and eighty cents	985 80
Denmark	One thousand two dollars and twenty-three cents	1,002 23
Dixfield	One thousand one hundred eighty-three dollars and nine	1.183 09
Fryeburg	cents Two thousand three hundred ninety-seven dollars and	
Gilead	thirty cents	2,397 30 383 90
Grafton	Two hundred ninety-four dollars and seventy-eight cents	294 78
Greenwood	Five hundred fifty dollars and eighty-three cents	550 83
Hanover	Two hundred forty-three dollars and fifty-six cents	243 56
Hartford	Eight hundred seventy-two dollars and ninety-five cents	872 95
Hebron	Six hundred seventy-seven dollars and seventy-five cents One thousand one hundred twenty-nine dollars and sixty	677 75
Hiram	cents One thousand one hundred eighty-two dollars and ninety-	1,129 60
Lovell	two cents	1,182 92

.

OXFORD COUNTY-Concluded.

Towns.	Tax.	
Mason	One hundred fifty-eight dollars and fifty-six cents	158 56
Mexico	One thousand seven hundred eighty-three dollars and seventy-four cents	1,783 74
Newry	Four hundred one dollars and seventy-seven cents	401 77
Norway	Three thousand nine hundred forty-seven dollars and fifty-nine cents	3,947 59
Oxford	One thousand four hundred forty-five dollars and four	3,947 59 1.445 04
Paris	cents Four thousand two hundred seventy-four dollars and	-,
Peru	nine cents Seven hundred sixty-three dollars and five cents	4,274 09 763 05
Porter	Seven hundred twelve dollars and seventy-one cents	712 71
Roxbury	Three hundred thirty-four dollars_and thirty-seven cents	334 37
Rumford	Nine thousand seven hundred forty-two dollars and seven	0 749 07
Stoneham	Three hundred thirty dollars and fifty-four cents	9,742 07 330 54
Stow	Four hundred fourteen dollars and twelve cents	414 12
Sumner	Eight hundred forty-one dollars and forty cents	841 40
Sweden	Five hundred four dollars and four cents	504 04
Upton	Three hundred sixty dollars and forty-four cents	360 44

Waterford	Nine hundred twenty-three dollars and ninety-six cents	923 96
Woodstock	Eight hundred fifteen dollars and forty-three cents	815 43
Milton Pl.	One hundred ninety-seven dollars and seventy cents	197 70
Total	Forty-five thousand four hundred seventy-four dollars and fifteen cents	\$45,474 15

STATE TAX.

OXFORD COUNTY WILD LANDS.

Townships.	Tax.	
FRYEBURG ACADEMY GRANT, part of, being lots 1, 2, 3, 4, 5 and 6, in the fifth range of lots in said grant; lots 4, 6 and 9 in the sixth range of lots in said grant; lots 7, 8, and the north half of lot 2 in the seventh range of lots in said grant; lot 4, in the eighth range of lots in said grant. Said lots are reputed to be owned by Mrs. Lucinda E. Bean and contain one thousand two hundred acres, more or less	Nineteen dollars and eighty cents	\$19 80
FRYEBURG ACADEMY GRANT, part of, being lot 1, in the south- east corner of said grant. Said lot contains forty-nine acres, more or less	Eighty-one cents	81
FRYEBURG ACADEMY GRANT, part of, being lot 2 in the south- east part of said grant and lying Immediately south of lot 2 in the fifth range of lots in said grant. Said lot contains twenty- one acres, more or less	Thirty-five cents	35
FRYEBURG ACADEMY GRANT, part of, being lot 5, in the sixth range of lots in said grant. Said lot is reputed to be owned by F. B. Brooks and R. F. Cross, in common and undivided, and contains one hundred acres, more or less	One dollar and sixty-five cents	1 65
FRYEBURG ACADEMY GRANT, part of, being lot 8, in the sixth range of lots in said grant. Said lot is reputed to be owned by Henry F. Stiles and contains one hundred fifty acres, more or less	Two dollars and forty-eight cents	2 43
FRYEBURG ACADEMY GRANT, part of, being lot 1 in the seventh range of lots in said grant. Said lot is reputed to be owned by W. A. Farwell, et als, and contains eighty-eight acres, more or less	One dollar and forty-five cents	≈ ±8 1 45

.

.

	FRYEBURG ACADEMY GRANT, part of, being lots 1, 2 and 3 and the gore easterly of lot 1, in the eighth range of lots in said township. Said described land is reputed to be owned by Hast- ings Brothers, et al, in common and undivided, and contains two hundred four acres, more or less	Three dollars and thirty-seven cents
59	FRYEBURG ACADEMY GRANT, part of, being lot 7, in the fifth range of lots in said grant; lot 7 in the sixth range of lots in said grant. Said lots are reputed to be owned by Allison Brown and contain one hundred fifty acres, more or less	Two dollars and forty-eight cents
	FRYEBURG ACADEMY GRANT, part of, being lots 8 and 9 in the fifth range of lots in said grant. Said lots are reputed to be owned by the C. S. Edwards heirs and contain two hundred two acres, more or less	Three dollars and thirty-three cents
	FRYEBURG ACADEMY GRANT, part of, being lot 1 in the sixth range of lots in said grant. Said lot contains one hundred acres, more or less	One dollar and sixty-five cents
	FRYEBURG ACADEMY GRANT, part of, being lot 2 in the sixth range of lots in said grant. Said lot contains one hundred acres, more or less	One dollar and sixty-five cents
	FRYEBURG ACADEMY GRANT, part of, being lot 3 in the sixth range of lots in said grant. Said lot contains one hundred acres, more or less	One dollar and sixty-five cents
	FRYEBURG ACADEMY GRANT, part of, being lot 3 in the seventh range of lots in said grant. Said lot contains one hundred acres, more or less	One dollar and sixty-five cents
1	FRYEBURG ACADEMY GRANT, part of, being lot 4 in the seventh range of lots in said grant. Said lot contains one hundred acres, more or less	One dollar and sixty-five cents
	FRYEBURG ACADEMY GRANT, part of, being lot 5 in the seventh range of lots in said grant. Said lot contains one hundred acres, more or less	One dollar and sixty-five cents
	FRYEBURG ACADEMY GRANT, part of, being lot 6 in the seventh range of lots in said grant. Said lot contains one hundred acres, more or less	One dollar and sixty-five cents

a cents	3 37	
ents	2 48	
cenits	3 33	
3	1 65	
3	1 65	
5	1 65	
5	1 65	

1 65


1 65

 $1 \ 65$

STATE TAX.

OXFORD COUNTY WILD LANDS-Continued.

Townships.	Tax.	
FRYEBURG ACADEMY GRANT, part of, being lot 9 in the seventh range of lots in said grant. Said lot contains one hundred acres, more or less	One dollar and sixty-five cents	1 65
FRYEBURG ACADEMY GRANT, part of, being the south half of lot 2 in the seventh range of lots in said grant. Said described land contains fifty acres, more or less	Flighty-three cents	83
FRYEBURG ACADEMY GRANT, part of, being lot 5 in the eighth range of lots in said grant. Said lot contains one hundred acres, more or less	One dollar and sixty-five cents	1 65
FRYEBURG ACADEMY GRANT, part of, being lot 6 in the eighth range of lots in said grant. Said lot contains one hundred fifty acres, more or less	One dollar and sixty-five cents	1 65
FRYEBURG ACADEMY GRANT, part of, being lot 7 in the eighth range of lots in said grant. Said lot contains one hundred acres, more or less	One dollar and sixty-five cents	1 65
FRYEBURG ACADEMY GRANT, part of, being lot 1 in the ninth range of lots in said grant. Said lot contains twelve acres, more or less	Twenty cents	20
FRYEBURG ACADEMY GRANT, part of, being lot 2 in the ninth range of lots in said grant. Said lot contains thirty-six acres, more or less	Fifty-nine cents	59
FRYEBURG ACADEMY GRANT, part of, being lot 3 in the ninth range of lots in said grant. Said lot contains one hundred twelve acres, more or less	One dollar and fifty-one cents	1 51





STATE TAX.

OXFORD COUNTY WILD LANDS-Continued.

Townships.	Tax.	
C. A. NO. 1. (Riley), part of, being lots 6, 7, 8 and 9 in the first range of lots in said township; lots 7, 8 and 9 and that part of lot 6 that lies westerly of the height of land in the second range of lots in said township; lots 7, 8 and 9 and that part of lot 6 that lies westerly of the height of land in the third range of lots in said township; lots 7, 8 and 9 and that part of lot 6 lying westerly of the height of land in the third range of lots in said township; lots 8, 9 and that part of lot 7 that lies westerly of the height of land in the fourth range of lots in said township; lot 9 and that part of lots 7 and 8 lying westerly and northerly of the height of land in the fifth range of lots in said township; lot 9 and that part of lot 8 lying westerly of the height of land in the sixth range of lots in said township; that part of lots 8 and 9 lying northerly and westerly of the height of land in the seventh range of lots in said township, according to a survey and plan of said township made by E. McC. Macy, in 1905. Said described land is reputed to be owned by the Geo. W. Blanchard & Son Co., and contains four thousand four hundred forty acres, more or less	Twenty-six dollars and sixty-four cents	26 64
A. NO. 1. (Riley), part of, being lot 2 in the fourth range of lots in said township, according to a survey and plan of said town- ship made by E. McC. Macy, in 1905. Said lot is reputed to be owned by Charles O. Demerritt and contains two hundred thirty-three acres, more or less	Five dollars and fifty-nine cents	5 59
A. NO. 1. (Biley), part of, being lots 1 and 3 in the fifth range of lots in said township; lot 1 in the sixth range of lots in said township; the southwest quarter of lot 2 and the east half of lot 3 in the eighth range of lots in said township, according to a survey and plan of said township made by E. McC. Macy, in 1905. Said described land is reputed to be owned by the Alonzo Fifteld estate and contains eight hundred forty-five acres, more or less	Twenty dollars and twenty-eight cents	° 20 28

'T. A. NO. 1, (Riley), part of, being lot 2 in the fifth range of lots in said township; lot 2 in the sixth range of lots in said township; the east half of lot 2 in the eighth range of lots in said town- ship, according to a survey and plan of said township made by E. McC. Macy, in 1905. Said lots are reputed to be owned by S. N. Littlehale and contain six hundred sixty-six acres, more or less	Fifteen dollars and ninety-eight cents
T. A, NO. 1, (Riley), part of, being lot 4 in the fifth range of lots in said township, according to a surrey and plan of said town- ship made by E. McC. Macy, in 1905. Said lot is reputed to be owned, in common and undivided, by the Alonzo Fifeld estate, et al, and contains two hundred eighteen acres, more or less	Five dollars and twenty-three cents
T. A. NO. 1, (Riley), part of, being lot 2 in the seventh range of lots in said township and the northwest quarter of lot 2 in the eighth range of lots in said township, according to a survey and plan of said township made by E. McC. Macy, in 1905. Said described land is reputed to be owned by J. A. Twaddle and contains two hundred eighty-one acres, more or less	Three dollars and eighty cents
T. A. NO. 1. (Riley), part of, being lot 3 in the ninth range of lots in said township, according to a survey and plan of said town- ship made by E. McC. Macy, in 1905. Said lot is reputed to be owned by one Mason and contains two hundred twenty-two acres, more or less	Three dollars
T. A. NO. 1. (Riley), part of, being the north half of lot 9 in the thirteenth range of lots in said township, according to a sur- vey and plan of said township made by E. McC. Macy, in 1905. Said described land is reputed to be owned by T. E. Estes and contains one hundred nineteen acres, more or less	One dollar and sixty-one cents
T. A. NO. i. (Riley), part of, being the south half of lot 9 in the thirteenth range of lots in said township, according to a sur- vey and plan of said township made by E. McC. Macy, in 1905. Said described land is reputed to be owned by Hastings Brothers and contains one hundred fourteen acres, more or less	One dollar and fifty-four cents
T. A. NO. 1. (Kiley), part of, being lot 1 in the fifteenth range of lots in said township, according to a survey and plan of said township made by E. McC. Macy, in 1905. Said lot is reputed to be owned by one Chapman and contains one hundred forty- five acres, more or less	One dollar and ninety-six cents

.

15 **9**8

5 23

3 80

3 00

1 61

154

196

STATE TAX.

OXFORD COUNTY WILD LANDS-Continued.

Townships.	Tax.	
T. A. NO. 1, (Riley), part of, being the east half of lot 2 in the fifteenth range of lots in said township, according to a survey and plan of said township made by E. McC. Macy, in 1905. Said described land contains fifty-five acres, more or less	Seventy-five cents	75
ANDOVER NORTH SURPLUS, part of, being lots 40, 41, 42, 47, 48, 49 and 50 in said surplus, according to a survey and plan of said surplus made by E. McC. Macy, in 1905. Said lots are reputed to be owned by the International Paper Co., and con- tain seven hundred fifty-eight acres, more or less	Ten dollars and twenty-three cents	10 23
ANDOVER NORTH SURPLUS, part of, being lots 22, 23 and 32 in said surplus, according to a survey and plan of said surplus made by E. McC. Macy, in 1905. Said lots are reputed to be owned by S. A. Abbott and contain three hundred sixteen acres, more or less	Four dollars and twenty-six cents	4 26
ANDOVER NORTH SURPLUS, part of, being lots 30 and 31 in said surplus, according to a survey and plan of said surplus made by E. McC. Macy, in 1905. Said lots are reputed to be owned by Mrs. C. P. Bartlett and contain two hundred six acres, more or less	Two dollars and seventy-eight cents	2 78
ANDOVER NORTH SURPLUS, part of, being an irregular lot of land in said surplus lying easterly of and being bounded on the west by the Moody brook, so called; said described lot lying immediately north of lot 34 in said surplus, and being bounded on all sides by land said to be owned by the Umbagog Paper Co. Said lot is reputed to be owned by Charles and George Smith and contains eighty-one acres, more or less	One dollar and nine cents	1 09

ANDOVER NORTH SURPLUS, part of, being a lot of land in the northwesterly corner of said surplus, bounded and described as follows: Beginning at the northeast corner of the town of Grafton, thence running southerly along the east line of said Grafton to the northwest corner of the Public Lot that lies in the northwest part of said Andover North Surplus; thence easterly along the north line of said Public Lot; thence easterly in the same direction 34 rods, more or less; thence easterly 25 rods to the road leading to the south line of C Surplus, so called: thence westerly along the south line of C Surplus, so called: thence westerly along the south line of said C Surplus to the point of beginning, according to a survey and plan of said surplus made by E. McC. Macy, in 1905. Said described land is reputed to be owned by E. I. Brown and contains one hundred seventy-four acres, more or less_-----

ANDOVER NORTH SURPLUS, part of, being lot 24 in said surplus, according to a survey and plan of said surplus made by E. McC. Macy, in 1905. Said lot is reputed to be owned by D. A. Marston and contains one hundred fifteen acres, more or less

- ANDOVER NORTH SURPLUS, part of, being an irregular tract of land lying in the west part of said surplus, bounded and described as follows: Beginning at a point on the Andover and Upton road about 375 rods southeasterly from the point at which said road crosses the north line of said Andover North Surplus; thence northerly 35 rods, more or less; thence easterly 225 rods, more or less; thence southerly 96 rods, more or less; thence westerly 180 rods to the east side of said Andover and Upton road; thence northwesterly along said road to the point of beginning, being lot 7 in said surplus, according to a survey and plan of said surplus made by E. McC. Macy, in 1905. Said lot is reputed to be owned by Charles Chase and contains one hundred thirty-six acres, more or less.
- ANDOVER NORTH SURPLUS, part of, being lots 43, 44, 45 and 46 in said surplus, according to a survey and plan of said surplus made by E. McC. Macy, in 1905. Said lots are reputed to be owned by the Umbagog Paper Co., and contain four hundred thirty-six acres, more or less.....

Two dollars and thirty-five cents_____ 2 35 1.55 One dollar and fifty-five cents 1 84 One dollar and eighty-four cents_____ Four dollars and sixty-eight cents 4 68

STATE TAX.

STATE TAX.

OXFORD COUNTY WILD LANDS-Continued.

Townships.	Tax.	
ANDOVER NORTH SURPLUS, part of, being a lot of land in the west part of said surplus bounded and described as follows: Beginning at the northwest corner of land said to be owned by R. L. Melcher; thence east along the north line of said Melcher 400 rods, more or less; thence northerly 169 rods, more or less; thence westerly 400 rods, more or less; thence southerly 164 rods, more or less; thence southwesterly 12 rods, more or less, to the point of beginning, according to a survey and plan of said Andover North Surplus made by E. McC. Macy, in 1905. Said described land is reputed to be owned by Charles Chase and contains four hundred twenty-three acres, more or less.	Five dollars and seventy-one cents	5 71
ANDOVER NORTH SURPLUS, part of, being a lot of land in the west part of said surplus bounded and described as fol- lows: Beginning at the northwest corner of land said to be owned by H. W. Dunn; thence east along the north line of said Dunn 400 rods, more or less; thence northwesterly 85 rods, more or less; thence northerly 87 rods, more or less; thence westerly 400 rods; thence southerly 87 rods, more or less; thence south- easterly 55 rods, more or less, to the point of beginning, accord- ing to a survey and plan of said surplus made by E. McC. Macy, in 1905. Said land is reputed to be owned by R. L. Mel- cher and contains four hundred thirty-two acres, more or less	Five dollars and eighty-three cents	5 S3
ANDOVER NORTH SURPLUS, part of, being a lot of land in the west part of said surplus bounded and described as follows: Beginning at a point on the south line of said surplus 320 rods, more or less, from the southwest corner of said surplus; thence easterly along the south line of said surplus across the Andover and Upton road and the west branch of the Ellis river 400 rods, more or less; thence northwesterly 100 rods, more or less; thence westerly across the west branch of the Ellis river 400 rods. Andover and Upton road 400 rods, more or less; thence south- easterly 100 rods, more or less, to the point of beginning, accord- ing to a survey and plan of said surplus made by E. McC. Macy, in 1905. Said described land is reputed to be owned by H. W. Dunn and contains two hundred fifty-two acres, more or less.	Three dollars and forty cents	3 40

.

ANDOVER NORTH SURPLUS, part of, being a tract of land in said surplus bounded and described as follows: Beginning at the northwest corner of the town of Byron; thence south along the west line of said town of Byron 640 rods, more or less, to the northeast corner of lot numbered 45 in said surplus: thence west along the north line of lots 45, 46, 47 and 48 in said snrplus to the east line of lot 50; thence north along the east line of lot 50 to the north line of lot 50; thence west along the east line of lot 50 to the north line of lot 50; thence west along the north line of lots 50, 30, 31 and 32 to the northwest corner of lot 33; thence south on the west line of lots 32 and 24 to the north line of the town of Andover; thence west along the north line of the town of Andover to the southeast corner of land said to be owned by H. W. Dunn; thence northerly along the east line of said Dunn, and along the east line of land said to be owned by R. L. Melcher and along the east line of land said to be owned by Charles Chase 441 rods, more or less, to the northeast corner of said Chase's land; thence west along said Chase's land 400 rods, more or less; thence southerly along the west line of said Chase's land and along the west line of said Melcher's land, and along the west line of said Dunn's land 448 rods, more or less, to the north line of Andover West Surplus: thence west on the north line of said Andover West Surplus 320 rods, more or less, to the east line of the town of Grafton; thence northerly along the east line of the town of Grafton to the southwest corner of the Public Lot that lies in the west part of said Andover North Surplus; thence easterly along the south line of the Public Lot 172 rods, more or less, to the southeast corner of said Public Lot: thence northerly along the east line of the Public Lot 320 rods, more or less, to the northeast corner of the Public Lot; thence easterly along the south line of land said to be owned by E. I. Brown 84 rods, more or less; thence northerly along the east line of said Brown's land 25 rods, more or less, to the Andover and Upton road; thence northerly along said road to the south line of C Surplus; thence easterly along the south line of said C Surplus and Township C to the point of beginning; excepting, however, from said description a lot of SI acres said to be owned by Charles and George Smith, on the east side of the Moody brook and lying immediately north of lot 34; also excepting a lot of 136 acres lying on the east side of the Andover and Upton road in the northwest part of said surplus, and said to be owned by Charles Chase, according to a survey and plan of said surplus made by E. McC. Macy, in 1905. Said described land is reputed to be owned by the Umbagog Paper Co., and contains twelve thousand two hundred fourteen acres, more or less_____

One hundred sixty-four dollars and eighty-nine cents____ 164 89

STATE TAX.

OXFORD COUNTY WILD LANDS-Continued.

Townships.	Tax.	
ANDOVER WEST SURPLUS, part of, being the entire surplus with the exception of the north part of lots 1, 2 and 3 and the northeast part of lot 4 in the first range of lots in said surplus, (kuown as the Stoddard Lots), according to a survey and plan of said surplus made by E. McC. Macy, in 1905. Said described land, with the exception noted, is reputed to be owned by the Umbagog Paper Co., and contains six thousand two hundred fifty-two acres, more or less.	Eighty-four dollars and forty cents	84 4 0
NDOVER WEST SURPLUS, part of, being the north part of lots 1, 2 and 3 and the northeast part of lot 4 in the first range of lots in said surplus, and known as the Stoddard Lots, accord- ing to a survey and plan of said surplus made by E. McC. Macy, in 1905. Said described land is reputed to be owned by H. W. Dunn and contains one hundred sixty-four acres, more or less	Two dollars and twenty-one cents	2 21
COWNSHIP C, in common and undivided, according to a survey and plan of said township made by John Peabody, in 1792. Said township is reputed to be owned by D. Pingree, et als, and contains, exclusive of Public Lot, twenty-six thousand eight hundred fifty-one acres, more or less	Six hundred four dollars and fifteen cents	604 15
SURPLUS, in common and undivided, according to a survey and plan of said township made by F. G. Quincy, in 1894. Said sur- plus is reputed to be owned by D. Pingree, et als, and contains, exclusive of Public Lot, ten thousand three hundred acres, more or less	Two hundred forty-seven dollars and twenty cents	247 20
NO. 4, R. 1, W. B. K. P., (Richardsontown), in common and un- divided, according to a survey and plan of said township made by J. W. Sewall, in 1836. Said township is reputed to be owned by Coe & Pingree and contains, exclusive of Public Lot, twenty- three thousand four hundred eighty acres, more or less	Four hundred ninety-three dollars and eight cents	493 08

STATE TAX.

MAGALLOWAY PLANTATION, (formerly T. No. 5, R. 1, W. B. K. P.), containing thirty thousand seven hundred thirty acres, more or less	Five hundred ninety-nine dollars and twenty-four cents	599`24
T. NO. 4, R. 2, W. B. K. P., (Adamstown), according to a survey and plan of said township made and returned to the Land Office of the State of Maine by Ephraim Ballard, et al, in 1794. Said township is reputed to be owned by the Berlin Mills Co., et als, in common and undivided, and contains, exclusive of Public Lot, twenty-two thousand eighty acres, more or less	Nine hundred ninety-three dollars and sixty cents	993 60
LINCOLN PLANTATION, (formerly T. No. 5, R. 2, W. B. K. P.), according to a survey and plan of said plantation made by Daniel Barker, in 1875. Said plantation contains twenty-one thousand four hundred fifty-three acres, more or less	Four hundred fifty dollars and fifty-one cents	450 51
T. NO. 4, R. 3, W. B. K. P., (Lower Cupsuptic), in common and undivided, according to a survey and plan of said township made by Noah Barker, in 1860. Said township is reputed to be owned by Coe & Pingree and contains, exclusive of Public Lot, twenty-one thousand acres, more or less	Five hundred sixty-seven dollars	567 00
T. NO. 5, R. 3, W. B. K. P., (Parkertown), being the entire town- ship, with the exception of the Public Lot and the State Lot, so called, said State Lot being number 3 of the lots set off by John M. Wilson, et als, Commissioners appointed by the Su- preme Judicial Court for Oxford County, in 1849. Said town- ship, with the exceptions noted, is reputed to be owned by the Berlin Mills Co., and contains twenty-two thousand three hun- dred ninety-seven acres, more or less	Five hundred three dollars and ninety-three cents	503 93
T. NO. 5, R. 3, W. B. K. P., (Parkertown), part of, being the State Lot, so called, in common and undivided, being lot number 3 of the lot set off by John M. Wilson, et als, Commissioners appointed by the Supreme Judicial Court for Oxford County, in 1849, according to the survey and plan of said lot recorded in the Oxford County Registry of Deeds. Said lot is reputed to be owned by Coe & Pingree and contains three hundred		
twenty acres, more or less	Six dollars and ninety cents	6 90

.

.

OXFORD COUNTY WILD LANDS-Continued.

Townships.	Tax.
T. NO. 4, R. 4, W. B. K. P., (Upper Cupsuptic), in common and undivided, according to a survey and plan of said township made by Ephraim Ballard, et al. Said township is reputed to be owned by Coe & Pingree and contains, exclusive of Public Lot, twenty-five thousand nine hundred eighty-seven acres, more or less	Five hundred six dollars and seventy-five cents 506 75
T. NO. 5, R. 4, W. B. K. P., (Lynchtown), being the entire town- ship with the exception of the Public Lot and the State Lot, so called, said State Lot being number 2 of the lots set off by John M. Wilson, et als, Commissioners appointed by the Su- preme Judicial Court for Oxford County, in 1849. Said town- ship, with the exceptions noted, is reputed to be owned by the Berlin Mills Co., and contains twenty-three thousand one hun- dred fifty-six acres, more or less	Four hundred sixteen dollars and eighty-one cents 446 81
T. NO. 5, R. 4, W. B. K. P., (Lynchtown), part of, being the State Lot, so called, in common and undivided, being lot number 2 of the lots set off by John M. Wilson, et als, Commissioners appointed by the Supreme Judicial Court for Oxford County, in 1849, according to a survey and plan of said lot recorded in the Oxford County Registry of Deeds. Said lot is reputed to be owned by Coe & Pingree and contains three hundred twenty acres, more or less	Five dollars and seventy-six cents 5 76
T. NO. 4, R. 5, W. B. K. P., (Oxbow), in common and undivided. Said township is reputed to be owned by the American Realty Co., et als, and contains, exclusive of Public Lot, nineteen thousand eight hundred forty-eight acres, more or less	Three hundred twelve dollars and sixty-one cents 312 61
T. NO. 4, R. 6, W. B. K. P., (Bowmantown), in common and un- divided. Said township is reputed to be owned by the Ameri- can Realty Co., et als, and contains, exclusive of Public Lot, twenty-four thousand acres, more or less	Three hundred sixty dollars 360 00

Three hundred eighty-eight dollars and seventy-eight cents
Thirty-five dollars and sixty-four cents
One hundred fifty-three dollars and nine cents

-- /

- --

. .

.

-.... _ ~ -TT7 - -~ **(T**)

STATE TAX.

385 75

10 50

35 64

153 09

-

OXFORD COUNTY WILD LANDS-Concluded.		
Townships.	Tax.	
BATCHELDER'S GRANT, part of, being certain lots in what is known as the Second Division of said grant, as follows: Lot 1 in the tenth range; lot 3 in the thirteenth range; lot 1 In the seventeenth range; also the following lots in the south part of said Second Division, and not included in any range: lots 10, 21 and 22. Said lots contain five hundred ninety acres, more or less	Eight dollars and eighty-five cents	8 85
Total acreage of Batchelder's Grant, 13,872.		
Total	Seven thousand four lundred thirty-seven dollars and eighty-two cents	\$7,437 82

Townships.	Tax.	
	Twenty-one dollars and sixty cents	\$21 60
No. 4, R. 1, W. B. K. P	Eighteen dollars and seventy-two cents	18 72
io. 4, R. 2, W. B. K. P	Forty-one dollars and seventy-six cents	41 76
o. 4, R. 3, W. B. K. P	Twenty-four dollars and forty-eight cents	24 48
0. 5, R. 3, W. B. K. P	Twenty dollars and sixteen cents	20 16
o. 4, R. 4, W. B. K. P	Twenty-three dollars and four cents	23 04
o. 5, R. 4, W. B. K. P	Fifteen dollars and eighty-four cents	15 84
o. 4, R. 5, W. B. K. P	Thirteen dollars and sixty-eight cents	13 68
o. 5, R. 5, W. B. K. P	Ten dollars and sixty-three cents	i0 63
o. 4, R. 6, W. B. K. P	Twelve dollars and forty-five cents	12 45
. No. 1, (Riley)	Eleven dollars and fifty-two cents	11 52
ndover North Surplus	Five dollars and seventy-six cents	576
Surplus	Fourteen dollars and forty cents	14 40
Total	Two hundred thirty-four dollars and four cents	\$234 04

OXFORD COUNTY PUBLIC LANDS.

944 Снар. 445

PENOBSCOT COUNTY.

.

Towns.	Tax.	
Niton	Two hundred twenty-nine dollars and thirty-one cents	\$229 31
Argyle	One hundred seventy-six dollars and seventy-nine cents	176 79
BangorBradford	Fifty-seven thousand two hundred forty-nine dollars and four cents	57,249 04 790 46
Bradley	Five hundred forty-nine dollars and ninety-one cents	549 91
Brewer	Six thousand three dollars and forty-nine cents	6,003 49
3urlington	Four hundred forty-six dollars and ninety-four cents	446 94
armel	Eight hundred ninety-two dollars and thirty-five cents	892 35
arroll	Three hundred sixty-one dollars and sixteen cents	361 16
harleston	Nine hundred thirteen dollars and sixty-nine cents	913 69
hester	Two hundred nineteen dollars and thirty-four cents	$219 \ 34$
lifton	One hundred eighty-four dollars and seventy-seven cents	184 77
Corinna Corinth Dexter Dixmont	One thousand three hundred fifty-six dollars and sixteen cents One thousand three hundred nineteen dollars and eighty- two cents Three thousand eight hundred sixty-three dollars and twenty-eight cents Seven hundred forty-five dollars and seven cents	1,356 16 1,319 82 3,863 28 745 07
Eddington	Five hundred seven dollars and three cents	507 03
Edinburg	Sixty-six dollars and forty-three cents	6 6 43

STATE TAX.

	Enfield	Se
	Etna	Th
	Exeter	Ni
	Garland	Zi
6	Glenburn	Th
0	Greenbush	Tw
	Greenfield	On On
	Hampden	Tw
	Hermon	- On
	Holden	
	Howland	Eig
	Hudson	
	Kenduskeag	I Fiv
	Kingman	Fo
	Lagrange	Six
	Lee	Th
	Levant	Sev
	Lincoln	On
	Lowell	
	Mattamiscontis	Fif
	Mattawamkeag	For
	Maxfield	Nin
	Medway	
		One

Seven hundred thirty-six dollars and forty-five cents	736	45
Three hundred ninety-five dollars and forty-six cents	395 -	46
Nine hundred fifteen dollars and fifty-three cents	915	53
Eight hundred ninety-eight dollars and forty-three cents	89 8 4	43
Three hundred ninety dollars and eighty-three cents	. 390 8	83
Two hundred fifty-one dollars and six cents	. 251 (06
One hundred thirty-one dollars and seventy-eight cents	131 7	78
I wo thousand three hundred dollars and eighty-five cents	2,300 8	35
One thousand one hundred forty-seven dollars and twen- ty-seven cents	1,147 2	27
cents	473 7 829 1	
Three hundred thirty-two dollars and twenty cents	333 2	20
Five hundred twenty-four dollars and seventy cents	524 7	70
Four hundred seventy-seven dollars and eighty-one cents	477 8	31
Six hundred seventy-one dollars and seventy-six cents	671 7	6
Chree hundred eighty-seven dollars and seven cents	387 0	17
even hundred thirty-three dollars and ten cents	733 1	0
One thousand seven hundred eighty-eight dollars and seventy-seven cents Two hundred eighteen dollars and fifty-one cents	1,788 7 218 5	
Nifty-four dollars and eighty-four cents	54 8	4
our hundred twenty-two dollars and fifty cents	422 5	0
linety-five dollars and thirty-eight cents	95 3	8
one hundred eighty-two dollars and forty-seven cents	182 4	7

STATE TAX.

945 Снар. 445

PENOBSCOT COUNTY-Concluded.

Towns.	Tax.	
Lilford	One thousand three hundred ninety-five dollars and twen-	
fillinocket	ty-four cents Two thousand six hundred four dollars and thirty-eight	1,895 2
ount Chase	cents Two hundred five dollars and nine cents	2,604 3 205 0
ewburgh	Eight hundred two dollars and forty-eight cents	802 4
wport	Two thousand one hundred thirty-three dollars and nine-	0.100.0
d Town	ty-four cents Six thousand two hundred one dollars and thirty-six	2,133 9
000	cents Three thousand two hundred seventy dollars and sixty-	6,201 3
rington	three cents One thousand two hundred fifty-one dollars and ninety-	3,270 6
ssadumkeag	five cents Two hundred eighty-seven dollars and eighty-four cents	1,251 9 287 8
tten	One thousand seven hundred ninety-eight dollars and	
ymouth	ninety-two cents	1,798 9 537 6
entiss	Two hundred ninety-five dollars and eighteen cents	295 18
ringfield	Three hundred fifty-three dollars and twenty-seven cents	353 21
tson	Six hundred forty-six dollars and four cents	646 04
azie	Eight hundred fifty-three dollars and sixty-one cents	\$53 61
an	Four hundred ninety-four dollars and twenty-one cents	494 21
odville	One hundred seventy-four dollars and ninety-eight cents	174 95
Total	One hundred thirteen thousand five hundred forty-two dollars and thirty-eight cents\$	113,542 38

.

STATE TAX.


PENOBSCOT COU	JNTY WILD LANDS.	Ξ.
Townships.	Tax.	
T. NO. 3, R. 1, N. B. P. P., part of, being the east part of said township, as shown by the survey of D. Barker, made in 1859, exclusive of two farms, known as the True farm and the Mal- lett farm, respectively. Said east part of said township, with the exceptions noted, is said to be owned by the Maine Timber- land Co., and contains fourteen thousand two hundred eighty acres, more or less	One hundred thirty-nine dollars and twenty-three cents	\$139 23
T. NO. 3. R. 1, N. B. P. P., part of, being the True farm, so called, in the northeast part of said township. Said farm is reputed to be owned by C. M. True and contains two hundred acres, more or less	One dollar and ninety-five cents	195
T. NO. 3, R. 1, N. B. P. P., part of, being the Mallett farm, so called, in the northeast part of said township. Said farm is reputed to be owned by I. J. Mallett and contains two hundred acres, more or less	One dollar and ninety-five cents	1 95
T. NO. 3, R. 1, N. B. P. P., part of, being the west part of said township, as shown by the survey of D. Barker, made in 1859. Said west part is reputed to be owned by Tabor D. Bailey and contains, exclusive of Public Lot, ten thousand six hundred fifty-nine acres, more or less	Ninety-five dollars and ninety-three cents	95 93
LAKEVILLE PLANTATION, (formerly T. No. 4, R. 1, N. B. P. P.), containing thirty-seven thousand acres, more or less	Four hundred sixteen dollars and twenty-five cents	416 25
T. NO. 5, R. 1, N. B. P. P., in common and undivided, according to a survey and plan of said township made and returned to the Land Office of the State of Maine by Lore Alfred, in 1846. Said township is reputed to be owned by Henry F. Eaton & Sons and contains eleven thousand twenty acres. more or less	Ninety dollars and ninety-two cents	90 92

•

PENOBSCOT COUNTY WILD LANDS-Continued.

Townships.	Tax.	
WEBSTER PLANTATION, (formerly T. No. 6, R. 3, N. B. P. P.), containing twenty-one thousand acres, more or less	One hundred fifty-seven dollars and fifty cents	157 50
DREW PLANTATION, (formerly T. No. 7, R. 4, N. B. P. P.), according to a survey and plan of said township made by Charles D. Bryant, in 1852. Said plantation contains, exclusive of Public Lot, twenty-four thousand forty-seven acres, more of less	Three hundred sixty dollars and seventy cents	360 70
T. NO. 2, R. 8, N. W. P., being the entire township, in common and undivided, according to a survey and plan of said township made by James Sewall. Said township is reputed to be owned by Pierce & Townsend, et al, and contains twenty-five thou- sand eight hundred thirty acres, more or less	Three hundred eighty-seven dollars and forty-five cents	3 87 45
SEBOEIS PLANTATION, (formerly township No. 3, R. 8, N. W. P.), containing twenty-four thousand seven hundred sixty-five acres, more or less	Two hundred seventy-eight dollars and sixty-one cents	278 61
T. NO. 2. R. 9, N. W. P., part of, being a tract of land in the north- ern part of said township, bounded and described as follows: Beginning at the northeast corner of T. No. 3, R. 9, N. W. P., thence south along the east line of said T. No. 3, R. 9, N. W. P., one mile, more or less, to the Ware tract, so called; thence east along the north line of the Ware tract and land said to be owned by C. P. Webber, et al, 1,087 rods more or less, to the northeast corner of said Webber's land; thence south along the east line of said Webber's land; thence east along the north line of the Public Lots; thence east along the north line of said Public Lots; thence or less, to the northeast corner of said Public Lots; thence south along the east line of		
the Public Lots one mile, more or less; thence south along the east to the west line of Woodville; thence north along the west line of Wood- ville to the south line of Medway; thence west along the south lines of Medway and T. A. R. 7, W. E. L. S., to the point of beginning. Said described land is reputed to be owned by the William B. Hayford estate and contains eleven thousand one hundred fifty-eight acres, more or less	One hundred dollars and forty-two cents	100 42

- T. NO. 2, R. 9, N. W. P., part of, being a tract of land in the north part of said township, bounded and described as follows: Beginning at the northwest corner of the Public Lot; thence west along the north line of land of one Rice 320 rods to the east line of the "Ware Tract," so called; thence north along the east line of said "Ware Tract" two miles, more or less, to land said to be owned by the William B. Hayford estate; thence east along the line of said Hayford land one mile; thence south along the line of said Hayford land is reputed to be owned by C. P. Webber and contains one thousand two hundred eighty acres, more or less.
- T. NO. 2, R. 9. N. W. P., part of, being a tract of land in the west part of said township, bounded and described as follows: Beginning at the southeast corner of T. No. 3, R. 9, N. W. P., thence north along the east line of said T. No. 3, R. 9, N. W. P., six miles, more or less, to land said to be owned by the William B. Hayford estate 767 rods, to land said to be owned by C. P. Webber; thence south along the west line of said Webber's land and land said to be owned by one Rice six miles, more or less, to the north line of T. No. 2, R. 8, N. W. P., 790 rods to the point begun at. Said Tract, known as the "Ware Tract," is reputed to be owned by C. P. Webber, et als, in common and undivided, and contains nine thousand three hundred and thirty-six acres, more or less.



STATE TAX

• .

.

92 16

85 10

PENOBSCOT COUNTY WILD LANDS-Continued.

Townships.	Tax.
T. NO. 2. R. 9. N. W. P., part of, being a tract of land in the south- east part of said township, bounded and described as follows: Beginning on the south line of said township and on the east line of the "Ware Tract." so called, 790 rods east of the south- west corner of said township: thence north along the east line of the "Ware Tract." so called. four miles, more or less, to the south line of land said to be owned by C. P. Webber; thence east along said south line 320 rods to the west line of the Public Lots; thence south along said west line 320 rods to the south line of the Public Lots; thence east along the said south line of Public Lots 480 rods and thence in the same direction to the west line of the town of Woodville; thence south along the town of Chester: thence west along the north line of Chester and T. No. 2. R. 8. N. W. P., to the point begun at. Said land is reputed to be owned by one Rice and contains ten thousand two hundred forty acres. more or less.	Ninety-two dollars and sixteen cents
T. NO. 3, R. 9, N. W. P., part of, (easterly division), being that part of said township that was set off by order of the Supreme Judicial Court of Penobscot County to Newall Ware, et als, according to a survey and plan of said township made by Rufus Gilmore, et als, in 1541, and recorded in Penobscot Registry of Deeds, volume 131, page 345. Said land is reputed to be owned by Charles P. Webber, et als, in common and undivided, and contains nine thousand four hundred fifty-six acres, more or less	Eighty-five dollars and ten cents

,

- T. NO. 3, R. 9, N. W. P., part of, (middle division), being that part of said township that was set off by order of the Supreme Judicial Court for Penobscot County to James Hunnewell, according to a survey and plan of said township made by Rufus Gilmore, et als, in 1841, and recorded in Penobscot County Registry of Deeds, volume 131, page 345. Said land is reputed to be owned by Sprague Adams' estate, et als, in common and undivided, and contains eleven thousand seven acres, more or less
- T. NO. 1, R. 6, W. E. L. S., part of, being the entire township, in common and undivided, according to a survey and plan of said township made and returned to the Land Office of the State of Maine by Lore Alfred, et als, in 1846, not, however, including in said description a section of about one square mile in the southwest part of said township, said to be owned by Charles J. Hathaway. Said township, exclusive of the section noted, is reputed to be owned by the American Realty Co., et als, and contains twenty-one thousand four hundred acres, more or less
- T. NO. 1, R. 6, W. E. L. S., part of, being a tract of land in the southwest part of said township, bounded and described as follows: On the north and east by land said to be owned by the American Realty Co., et als; on the south by the north line of Medway; on the west by the east line of T. No. 1, R. 7, W. E. L. S. Said tract is reputed to be owned by Charles J. Hathaway and contains six hundred acres, more or less______

Ninety-nine dollars and six cents	99 06
One hundred six dollars and forty-five cents	106 45
One hundred seventy-six dollars and fifty-five cents	176 55
Four dollars and ninety-five cents	4 95

STATE TAX.

Chap.

951 445

PENOBSCOT COUNTY WILD LANDS-Continued.

Townships.	Tax.	
C. NO. 2, R. 6, W. E. L. S., (Herseytown), being the entire town- ship with the exception of lot 132. Said township, with the exception noted, is reputed to be owned by the Summit Lum- ber Co., and contains twenty-four thousand six hundred eighty acres, more or less.	Four hundred forty-four dollars and twenty-four cents	444 24
C. NO. 2, R. 6, W. E. L. S., (Herseytown), part of, being lot 132, in said township. Said lot is reputed to be owned by Thomas Lawlor and contains one hundred sixty-three acres, more or less	Two dollars and ninety-three cents	2 93
TACEYVILLE PLANTATION, (formerly T. No. 3, R. 6, W. E. L. S.), containing twenty-one thousand acres, more or less	Three hundred fifteen dollars	315 00
C. NO. 6, R. 6, W. E. L. S., part of, being the west half and the northeast quarter of said township, less a strip off the south part of the northeast quarter, containing 1,388 acres, according to a survey and plan of said township made by R. M. Nason, in 1894. Said described land is reputed to be owned by the estate of George and heirs of I. Stetson, et als, in common and undivided, and contains, exclusive of Fublic Lot, fifteen thou- sand three hundred thirty acres, more or less	One hundred twenty-six dollars and forty-seven cents	126 47
NO. 6, R. 6, W. E. L. S., part of, being the southeast quarter of said township and a strip off the south part of the northeast quarter containing 1,383 acres, according to a survey and plan of said township made by R. M. Nason, in 1894. Said described land is reputed to be owned by the Eastern Land Co., and con- tains, exclusive of Public Lot, six thousand eight hundred ninety-eight acres, more or less.	Fifty-six dollars and ninety-one cents	56 91

STATE TAX.

[DUE TO ITS SIZE, THIS LAW HAS BEEN DIVIDED INTO TWO ELECTRONIC FILES. FOR THE REMAINDER OF THE CHAPTER, SEE THE SECOND FILE.]