

SEVENTY-THIRD LEGISLATURE

HOUSE.

No. 676

STATE OF MAINE.

IN THE YEAR OF OUR LORD ONE THOUSAND NINE HUNDRED AND SEVEN.

AN ACT for the assessment of a State Tax for the year one thousand nine hundred and eight, amounting to the sum of one million one hundred eightysix thousand one hundred eighty-one dollars and three cents.

Be it enacted by the Senate and House of Representatives in Legislature assembled, as follows:

Section I. That each city, town, plantation, or any other place hereinafter named, within this State, shall be assessed and pay the several sums with which they respectively stand charged in the following lists; the same being in addition to the poll tax of one cent on each poll, a tax of three mills on the dollar of the present State valuation for the current disbursements of the treasury for the year one thousand nine hundred and eight; and for the school mill tax provided by section 124 of chapter 15 of the Revised Statutes, as amended by chapter 111 of the Public Laws of 1907.

Towns. Tax. Auburn Twenty-one thousand eight hundred eighty-five dollars \$21,885.56 and fifty-six cents Durham One thousand ninety-three dollars and thirty cents_____ 1.093 30 East Livermore Three thousand nine hundred fifty-three dollars and thirty-three cents_____ 3.953 33 922 07 Greene Nine hundred twenty-two dollars and seven cents-----Leeds _____ One thousand two dollars and forty-one cents------1.002 41 Lewiston Forty-three thousand eight hundred forty-three dollars 43.843 50 and fifty cents_____ Lisbon _____ Six thousand nine hundred forty-eight dollars and ninety-6,948 99 nine cents_____ Livermore One thousand three hundred sixty-seven dollars and four 1.367 04 cents _____ Mechanic Falls Two thousand five hundred eighty-seven dollars and 2 587 6) sixty cents_____ Minot _____ One thousand forty-two dollars and ten cents 1.042 10 Poland _____ Two thousand six hundred ninety-eight dollars and twenty-nine cents _____ 2.693 29 Turner Two thousand six hundred eighty-four dollars and forty-2.684 44 four cents_____ Wales _____ Six hundred thirty-seven dollars and thirty-six cents_____ 637 34 Webster _____ One thousand six hundred forty-one dollars and eighteen cents 1.611 18 Total _____ Ninety-two thousand three hundred seven dollars and seventeen cents_____ \$92.307 17

ANDROSCOGGIN COUNTY.

_iv

HOUSE

-No.

Towns.	Tax.	
mity		365 54
shland	One thousand four hundred thirty-nine dollars and four-	1.439 14
Bancroft		1,439 14 169 8)
enedicta	One hundred ninety-eight dollars and seventy-four cents	$198 \ 74$
laine	Six hundred thirty dollars and sixty-nine cents	630 69
Bridgewater		1 1 20 01
aribou		1,123 91
astle Hill	Cents Three hundred twenty-eight dollars and eighty-six cents	5,550 39 323 83
rystal	Three hundred fifty-eight dollars and eight cents	358 03
yer Brook	Three hundred five dollars and eighty-one cents	305-81
aston		
ort Fairfield	teen cents Six thousand fifty-one dollars and forty-nine cents	$\begin{array}{cccccccccccccccccccccccccccccccccccc$
ort Kent		
renchville	four cents	$ \begin{array}{r} 1,414 & 24 \\ 386 & 49 \end{array} $
rand Isle	Three hundred seventy dollars and twenty-one cents	370 21
aynesville	Two hundred twelve dollars and ninety-nine cents	212 99
Iersey	One hundred nincty-six dollars and twenty-seven cents	196-27
odgdon	Nine hundred twelve dollars and eighty-four cents	912 84
oulton	Nine thousand two hundred ten dollars and fifty cents	9,210 50

AROOSTOOK COUNTY.

ζu

Towns.	Tax.		
Island Falls	One thousand twenty-five dollars and eighty-eight cents	1,025 88	
Limestonei	ty-three cents	1,275 93 793 02	
Littleton	One thousand ninety-three dollars and ninety-seven cents	1,093 97	
Ludlow	. Three hundred thirty-three dollars and ninety-two cents	333 9 .2	
Madawaska	Five hundred ninety dollars and sixteen cents	590 16	
Mapleton	Eight hundred fourteen dollars and sixty-four cents	814 64	ת
Mars Hill	nine cents	1,137 49	
Masardis		403 64	r I
Monticello	five cents	1,16255 48743	-INO.
New Sweden	Five hundred forty-eight dollars and twenty-three cents	548 23	0/0
Dakfield	Three hundred fourteen dollars and fifty-five cents	314 55	
Drient	Two hundred fourteen dollars and eighty-four cents	214 84	
³ erham	Four hundred seventy-seven dollars and sixty-five cents	477 65	
Presque Isle			
Saint Agatha	four cents Three handred fifty-five dollars and twenty-nine cents	5,953 51 355 29	•
Sherman	Six hundred ninety-five dollars and five cents	695 05	
Smyrna	Three hundred sixty-nine dollars and sixty-two cents	369 63	
Van Buren	One thousand seven hundred fifty-six dollars and thirty- five cents	1,756 35	

AROOSTOOK COUNTY-Concluded.

Washburn	Eight hundred fifty-four dollars and forty-one cents	854 41
Westfield	Four hundred fifty-five dollars and seventy-two cents	455 72
Weston	One hundred ninety-six dollars and thirty-one cents	193-31
Woodland	Seven hundred thirteen dollars and seventy-one cents	7:3 71
Cary Pl	One hundred nine dollars and seventy-nine cents	109 79
Caswell Pl.	One hundred sixty-four dollars and twenty-two cents	164 23
Chapman Pl	Two hundred twenty-seven dollars and thirteen cents	227 13
Connor Pl	One hundred ninety-five dollars and sixty-seven cents	195 67
Cyr Pl	One hundred sevenly-four dollars and thirty-three cents	$174 \ 33$
Eagle Lake Pl	Four hundred twenty-eight dollars and forty-eight cents	428 48
Hamlin Pl	Two hundred sixty-eight dollars and fifty-four cents	26351
Macwahoc Pl	One hundred fifty-one dollars and eighty-one cents	151 81
Merrill Pl.	Two hundred fifty nine dollars and thirty-nine cents	259-39
Moro Pl.	One hundred sixty-eight dollars and thirty-one cents	168 31
New Canada Pl.	One hundred forty-nine dollars and seventy cents	149-70
Portage Lake Pl	Three hundred ninety-nine dollars and sixty-one cents	309 61
Reed Pl	Three hundred ninety-six dollars and nineteen cents	306 19
St. Francis Pl	Two hundred eighty dollars and sixty-four cents	280 64
St. John Pl	One hundred seventy-two dollars and seventy-two cents	$172 \ 72$
Silver Ridge Pl	One hundred nine dollars and fifty-two cents	109 52
Wade Pl	Two hundred forty-four dollars and eighteen cents	244 18
Wallagrass Pl	Two hundred one dollars and eighty-two cents	201 8?
Total	Fifty-six thousand five hundred seventy-two dollars and ninety-six cents	\$56. 572 96

HOUSE-No. 676.

Ś

AROOSTOOK COUNTY WILD LANDS.

Townships.	Tax.		
T. A, R. 2, W. E. L. S., part of, being lots 48, 49, 50, 51, 52, 53, 54, 59, 63, 64, 65, 66, 67, 69, 70, 71. 72, 73, 74, 77, 78, 79, 80, 81, 82, 85, 87, 89, 90, 91, 92, 93, 94, 95, 101, 102, 103, 104, 105, 106, and 109, in common and undivided, according to a survey and plan of said township made and returned to the Land Office of the State of Maine by D. Parker, in 1832. Said lots are reputed to be owned by Llewellyn Powers, et al, and contain four thousand three hundred eighty-nine acres, more or less	Fifty-two dollars and sixty-seven cents	52 67	н
T. A, R. 2, W. E. L. S., part of, being lots 58, 60, 61, 62, 75, 76, 83, 84, 96, 97 and 98, according to a survey and plan of said town- ship made and returned to the Land Office of the State of Maine by D. Parker in 1832. Said lots are reputed to be owned by Llewellyn Powers, and contain one thousand one hundred seven- teen acres, more or less.	Thirteen dollars and forty cents	13 4 0	IOUSE—N
T. A. R. 2, W. E. L. S., part of, being lots 88, 99 and 100, according to a survey and plan of said township made and returned to the Land Office of the State of Maine by D. Parker in 1832. Said lots are reputed to be owned by F. H. Appleton and contain two hundred fifty-three acres, more or less	Three dollars and four cents	3 04	lo. 676.
T. A. R. 2, W. E. L. S., part of, being lots 1, 2, 3, 4, 5, 6, 7, 10, 11, 12, 13, 14, 15, 16, 17, 18, 19, 20, 21, 22, 23, 24, 25, 26, 27, 28, 29, 30, 31, 32, 33, 34, 36, 37, 38, 39, 40, 41, 42, 43, 44, 45, and 46, in common and undivided, according to a survey and plan of said township made and returned to the Land Office of the State of Maine by D. Parker, in 1832. Said lots are reputed to be owned by Wil- liam C. Donnell, et als, and contain four thousand nine hundred forty-tour acres, more or less.	Fifty-nine dollars and thirty-three cents	59 3 3	
T. A, R. 2, W. E. L. S., part of, being lot 35 according to a survey and plan of said township made and returned to the Land Office of the State of Maine by D. Parker, in 1832, containing one hundred forty-four acres, more or less	One dollar and seventy-three cents	1 73	

A, R. 2, W. E. L. S., part of, being lot 108, according to a sur- vey and plan of said township made and returned to the Land Office of the State of Maine by D. Parker, in 1832, containing eighty-five acres, more or less	One dollar and two cents	1 02	
A, R. 2, W. E. L. S., part of, being lot 110, according to a survey and plan of said township made and returned to the Land Office of the State of Maine by D. Parker, in 1832, containing one hundred seventy-seven acres, more or less	Two dollars and twelve cents	2 12	
A, R. 2, W. E. L. S., part of, being lot 107 according to a survey and plan of said township made and returned to the Land Office of the State of Maine by D. Parker, in 1832, containing ninety-seven acres, more or less	One dollar and sixteen cents	1 16	
A. R. 2. W. E. L. S., part of, being lot 55, according to a survey and plan of said township made and returned to the Land Office of the State of Maine by D. Parker, in 1832, said lot containing one hundred eighteen acres, more or less	One dollar and forty-two cents	1 42	HOUSE
A. R. 2. W. E. L. S., part of, being lot 56, according to a survey and plan of said township made and returned to the Land Office of the State of Maine by D. Parker, in 1832, containing ninety-two acres, more or less	One dollar and ten cents	1 10	-No.
A. R. 2, W. E. L. S., part of, being lot 57, according to a survey and plan of said township made and returned to the Land Office of the State of Maine by D. Parker, in 1832, containing one hundred acres. more or less	One dollar and twenty cents	1 20	676.
AMMOND PLANTATION (formerly T. B, R. 2, W. E. L. S.), containing twenty-two thousand forty acres, more or less	Three hundred forty-seven dollars and thirteen cents	347 13	
C. R. 2. W. E. L. S., excepting section 3 and the west half of section 2, in said township; also excepting 81 acres deeded to Wallace Harvey and recorded in Aroostook County Registry of Deeds, volume 137, page 330, according to a survey and plan of said township made and returned to the Land Office of the State of Maine by John M. Wilson, in 1863. Said land is reputed to be owned by the Great Northern Paper Co., and contains twenty		014.00	
thousand nine hundred ninety-nine acres, more or less	Three hundred fourteen dollars and ninety-nine cents	314 99	

•

.

.

Townships.	Tax.		
T. C. R. 2, W. E. L. S., part of, being section 3 and the west half of section 2, in said township, according to a survey and plan of said township made and returned to the Land Office of the State of Maine by John M. Wilson, in 1863. Said land is reputed to be owned by J. Wellington, et als, and contains nine hundred sixty acres, more or less.	Fourteen dollars and forty cents	14 40	
T. C. R. 2, W. E. L. S., part of, being eighty-one acres deeded by Llewellyn Powers to Wallace Harrey, recorded in volume 137, page 330, Aroostook County Registry of Deeds	One dollar and forty-six cents	146	HOU
T. D. R. 2. W. E. L. S., part of, being lots 54, 55, 56, 57, 58, 59, 60, 61, 62, 63, 64, 65, 66, 67, 68, 69, 70, 71, 72, 73, 74, 75, 76, 77, 78, 79, 80, 81, 82, 83, 84, 85, 86, 87, 88, 89, 90, 91, 92, 93 and 94, according to a sur- vev and plan of said township made and returned to the Land Office of the State of Maine by Thomas Sawyer, Jr., in 1835, said lots reputed to be owned by the Meduxnikik Lumber Co., con- taining eight thousand three hundred thirty-nine acres, more or less	One hundred twenty-five dollars and nine cents	125 09	'SE—No. 676.
T. D. R. 2, W. E. L. S., part of, being lots 1, 2, 3, 4, 5, 8, 9, 10, 11, 12, 14, 15, 17, 18, 19, 20, 21, 22, 23, 24, 25, 38, 39, 41, 42, 95, 96, 97, 98, 99, 101, 102, 103, 104, 105, 107, 110, and 111, according to a survey and plan of said township made and returned to the Land Office of the State of Maine by Thomas Sawyer, Jr., in 1835. Said lots are reputed to be owned by A. A. & E. C. Burleigh, et al, and contain seven thousand seven hundred sixty-four acres, more or less	One hundred sixteen dollars and forty-six cents	116 46	
T. D. R. 2, W. E. L. S., part of, being lot 16, in said township, according to a survey and plan of said township made and returned to the Land Office of the State of Maine by Thomas Sawyer, Jr., in 1835. Said lot contains one hundred ninety-five acres, more or less	Two dollars and ninety-three cents	2 93	

.

T. D. R. 2, W. E. L. S., part of, being lot 40 in said township, according to a survey and plan of said township made and returned to the Land Office of the State of Maine by Thomas Sawyer, Jr., in 1835. Said lot contains two hundred one acres, more or less	Three dollars and two cents	3 02	
T. D. R. 2, W. E. L. S., part of, being lot 13, in common and undivided, according to a survey and plan of said township made and returned to the Land Office of the State of Maine by Thomas Sawyer, Jr., in 1835. Said lot is reputed to be owned by F. A. Powers, et al, and contains two hundred seventeen acres, more or less.	Three dollars and twenty-five cents	3 25	
T. D., R. 2, W. E. L. S., part of, being lot 29, according to a survey and plan of said township made and returned to the Land Office of the State of Maine by Thomas Sawyer, in 1835. Said lot contains one hundred ninety-nine acres, more or less	Two dollars and ninety-eight cents	2 93	п
T. D., R. 2, W. E. L. S., part of, in common and undivided, being lots 30, 31, 32, 33, 34 and 35 in said township, according to a sur- vev and plan of said township made and returned to the Land Office of the State of Maine by Thomas Sawyer, Jr., in 1835. Said lots are reputed to be owned by Jefferson Cary, et al. and con- tain one thousand two hundred thirty-four acres, more or less	Eighteen dollars and fifty-one cents	18-51	HOUSE-N
T. D., R. 2, W. E. L. S., part of, being lot 36, according to a survev and plan of said township made and returned to the Land Office of the State of Maine by Thomas Sawyer, Jr., in 1835. Said lot contains two hundred acres, more or less	Three dollars	3 00	o. 676.
T. D., R. 2. W. E. L. S., part of, being lot 37, according to a survey and plan of said township made and returned to the Land Office of the State of Maine by Thomas Sawyer, Jr., in 1835. Said lot contains two hundred twenty acres, more or less	Three dollars and thirty cents	3-3)	
T. D. R. 2, W. E. L. S., part of, being lot 43, according to a survey and plan of said township made and returned to the Land Office of the State of Maine by Thomas Sawyer, Jr., in 1835. Said lot contains one hundred ninety-five acres, more or less	Two dollars and ninety-two cents	¥ 92	
T. D. R. 2, W. E. L. S., part of, being lot 44, according to a sur- vev and plan of said township made and returned to the Land Office of the State of Maine by Thomas Sawyer, Jr., in 1835. Said lot contains two hundred eighteen acres, more or less	Three dollars and twenty-seven cents	3 27	

.

Townships.	Tax.		
T. D. R. 2, W. E. L. S., part of, being lot 45, according to a survey and plan of said township made and returned to the Land Office of the State of Maine by Thomas Sawyer, Jr., in 1835. Said lot contains one hundred ninety-four acres, more or less	Two dollars and ninety-one cents	2 91	
T. D, R. 2, W. E. L. S., part of, being lot 46, according to a survey and plan of said township made and returned to the Land Office of the State of Maine by Thomas Sawyer, Jr., in 1835. Said lot contains one hundred ninety-seven acres, more or less.	Two dollars and ninety-six cents	2 96	
T. D, R. 2, W. E. L. S., part of, being lot 47, according to a survey and plan of said township made and returned to the Land Office of the State of Maine by Thomas Sawyer, Jr., in 1835. Said lot contains one hundred ninety-one acres, more or less	Two doilars and eighty-seven cents	2 87	HOUS
T. D., R. 2, W. E. L. S., part of, being lot 48, according to a survey and plan of said township made and returned to the Land Office of the State of Maine by Thomas Sawyer, Jr., in 1835. Said lot contains one hundred eighty-nine acres, more or less	Two dollars and eighty-three cents	2 83	SE—No.
T. D., R. 2, W. E. L. S., part of, being lot 49, according to a survey and plan of said township made and returned to the Land Office of the State of Maine by Thomas Sawyer, Jr., in 1835. Said lot contains two hundred acres, more or less	Three dollars	3 00	676.
T. D., R. 2, W. E. L. S., part of, being lot 50, according to a survey and plan of said township made and returned to the Land Office of the State of Maine by Thomas Sawyer, Jr., in 1835. Said lot contains two hundred acres, more or less	Three dollars	3 00	
T. D., R. 2, W. E. L. S., part of, being lot 51, according to a survey and plan of said township made and returned to the Land Office of the State of Maine by Thomas Sawyer, Jr., in 1835. Said lot contains two hundred seven acres, more or less	Three dollars and eleven cents	3 11	
T. D. R. 2, W. E. L. S., part of, being lot 52, according to a survey and plan of said township made and returned to the Land Office of the State of Maine by Thomas Sawyer, Jr., in 1835. Said lot contains two hundred two acres, more or less	Three dollars and three cents	3 03	

•

T. NO. 3, W. E. L. S., (Forkstown), part of, being the "Balley Strip," so called, bounded and described as follows: Beginning at the south line of T. A, R. 2, W. E. L. S., on the east side of the Military road; thence easterly along the south line of said A, R. 2, to the northwest corner of the town of Amity; thence south along the west line of the town of Amity 360 rods, more or less; thence westerly to the Military road; thence northerly along said Military road to the point begun at. Said tract is reputed to be owned, in common and undivided, by J. B. & A. W. Madigan and C. H. Pierce and contains two thousand six hundred eighty acres, more or less.	Forty dollars and twenty cents	40 20	I
E PLANTATION (formerly township E, R. 2, W. E. L. S.), accord- ing to a survey and plan of said township made and returned to the Land Office of the State of Maine by Abner Coburn, in 1838, containing twelve thousand seven hundred twenty-two acres, more or less	One hundred ninety dollars and eighty-three cents	190 83	
T. D, R. 2, W. E. L. S., part of, being lot 112, according to a survey and plan of said township made and returned to the Land Office of the State of Maine by Thomas Sawyer, Jr., in 1335. Said lot contains two hundred two acres, mroe or less	Three dollars and three cents	3 03	Io. 676.
T. D. R. 2. W. E. L. S., part of, being lot 109, according to a survey and plan of said township made and returned to the Land Office of the State of Maine by Thomas Sawyer, Jr., in 1835. Said lot is reputed to be owned by Jefferson Cary and contains two hundred twenty acres, more or less.	Three dollars and thirty cents	3 03	OUSE—N
T. D, R. 2, W. E. L. S., part of, being lot 108, according to a survey and plan of said township made and returned to the Land Office of the State of Maine by Thomas Sawyer, Jr., in 1835. Said lot contains one hundred ninety-three acres, more or less	Two dollars and eighty-nine cents	2 89	H
T. D, R. 2, W. E. L. S., part of, being lot 106, according to a survey and plan of said township made and returned to the Land Office of the State of Maine by Thomas Sawyer, Jr., in 1835. Said lot contains two hundred one acres, more or less	Three dollars and two cents	3 02	
T. D, R. 2, W. E. L. S., part of, being lot 100, according to a survey and plan of said township made and returned to the Land Office of the State of Maine by Thomas Sawyer, Jr., in 1835. Said lot contains two hundred ten acres, more or less	Three dolars and fifteen cents	3 15	
T. D. R. 2, W. E. L. S., part of, being lot 53, according to a survey and plan of said township made and returned to the Land Olice of the State of Maine by Thomas Sawyer, Jr., in 1835. Said lot contains two hundred two acres, more or less	Three dollars and three cents	3 03	

.

Townships.	Tax.		
T. NO. 3, R. 2, W. E. L. S., (Forkstown), part of, being a tract of land in the south and east part of said township, bounded and described as follows: Beginning on the west line of the town of Amity 360 rods, more or less, from the northwest corner of said town; thence south along the west line of the town of Amity to the north line of the town of Haynesville; thence west along the north line of the town of Haynesville; thence west line of T. No. 3, R. 3, W. E. L. S.; thence north along the east line of T. No. 3, R. 3, W. E. L. S.; thence north along the east line of T. No. 3, R. 3, W. E. L. S.; thence north along the south line of the Public Lot; thence east along the south line of the Public Lot; thence ensterly along said Military road to the south line of asid to be owned by J. B. & A. W. Madigan, et al; thence ensterly along said south line of Madigan, et al, to the point of beginning. Said land is reputed to be owned by J. P. & C. P. Webber and contains fifteen thousand two hundred eighty acres, more or less.	Two hundred twenty-nine dollars and twenty cents	229 20	HOUSE-
T. NO. 3, R. 2, W. E. L. S., (Forkstown), part of, being a tract of land in the west part of said township, bounded and described as follows: Beginning at the northwest corner of the Public Lot situated in the southwest part of said township, on the east line of T. 3, R. 3, W. E. L. S.; thence north along the east line of T. No. 3, R. 3, W. E. L. S.; thence north along the east line of T. nore or less; thence south 185 rods, more or less; thence east 335 rods, more or less; thence south 185 rods, more or less, to the north line of the Public Lot; thence west along the north line of the Public Lot to the point of beginning. Said described tract is reputed to be owned by J. P. & C. P. Webber and contains three hundred eighty-six acres, more or less.	Five dollars and seventy-nine cents	5 79	–No. 676.
T. NO. 3, R. 2, W. E. L. S., (Forkstown), part of, bounded and described as follows: Beginning on the west side of the Military road at the north line of the Public Lot in the southwest part of said township: thence west along the north line of said l'ub- lic Lot 160 rods, more or less, to the east line of land said to be owned by J. P. & C. P. Webber; thence north along the east line of said Webber 50 rods, more or less; thence east 160 rods, more or less, to the Military road; thence southerly along the Military road to the point begun at. Said lot contains fifty acres, more or less.	Seventy-five cents	75	

¹ T. NO. 3, R. 2, W. E. L. S., (Forkstown), part of, bounded and described as follows: Beginning on the east line of land said to be owned by J. P. & C. P. Webber and about 50 rods north of the north line of the Public Lot in the southwest part of said township; thence east 160 rods, more or less, to the Military road; thence northerly along the Military road 55 rods, more or less; thence westerly 190 rods, more or less, to the east line of land said to be owned by J. P. & C. P. Webber; thence southerly along said east line to the point of beginning. Said lot is reputed to be owned by the Walter Mansur estate and contains lifty acres, more or less.	Seventy-five cents	75
T. NO. 3, R. 2, W. E. L. S., (Forkstown), part of, being a tract of land lying in the west part of said township, bounded and described as follows: Beginning on the west side of the Mili- tary road at the southeast corner of the Public Lot in the north- west corner of said township: thence southerly along the Mili- tary road to the north line of land said to be owned by J. P. & C. P. Webber; thence north along the east line of said Web- ber to the north line of said Webber; thence west along the line of said Webber to the east line of T. No. 3, R. 3, W. E. L. S.; thence north along the east line of T. No. 3, R. 3, W. E. L. S.; to the south line of the Public Lot in the northwest corner of said township 3, R. 2, W. E. L. S.; thence east along the south line of said Public Lot to the point of beginning; excepting from said description the Manuel lot, so called, in the north- east part of said tract. Said described land is reputed to be owned by William C. Donnell, et als, in common and undivided, and contains two thousand eight hundred seventy-five acres, more or less		
T. NO. 3, R. 2, W. E. L. S., (Forkstown), part of, being a tract of land with the hotel and other improvements thereon, bounded and described as follows: Beginning on the west side of the Military road 220 rods, more or less, from the southeast corner of the Public Lot in the northwest corner of said township; thence westerly 150 rods, more or less; thence southearly 50 rods; thence easterly 160 rods, more or less, to the Military road; thence northerly along the Military road to the point begun at. Said lot is known as the Manuel lot, and contains fifty acres, more or less.	Forty-three dollars and thirteen cents	43 13 1 50

.

Townships.	Tax.		
COX PATENT, so called, in common and undivided, according to a survey and plan of said grant made and returned to the Land Office of the State of Maine by Thomas Sawyer, Jr., in 1835. Said tract is reputed to be owned by J. C. Madigan Heirs, et als, and contains one thousand acres, more or less	Fifteen dollars	15 0 0	
GLENWOOD PLANTATION (formerly T. No. 2, R. 3, W. E. L. S.), containing twenty-two thousand acres, more or less	One hundred sixty-five dollars	165 00	НО
T. NO. 3, R. 3, W. E. L. S., part of, in common and undivided, being that part of said township known as the "Bragg Tract," bounded and described as follows: On the north by the south line of T. No. 4, R. 3, W. E. L. S.; on the east by the west line of T. No. 3, R. 2, W. E. L. S.; on the south by the north line of lots 1, 2, 3, 4, 5 and 6, in said T. No. 3, R. 3, W. E. L. S., accord- ing to a survey and plan made by David Haynes, in 1852, said south bound being the north line of said Haynes', in 1852, said south two-thirds of said township, reference being made to said Haynes' survey recorded in Aroostook County Registry of Deeds at Houlton, in plan book 5, page 3; on the west by the east line of T. No. 3, R. 4, W. E. L. S. Said north third is reputed to be owned by Frederick A. Powers, et als, and contains, exclusive of Public Lot, seven thousand three hundred ninety-seven acres, more or less	Eighty-eight dollars and seventy-six cents	SS 76	USE—No. 676.
T. NO. 3, R. 3, W. E. L. S., part of, being sections 1 to 24, inclu- sive, in the south two-thirds of said township, according to a survey and plan of said township made by David Haynes, in 1852, and recorded in the Aroostook County Registry of Deeds, at Houlton. Said sections are reputed to be owned by J. P. Webber and contain, exclusive of Public Lot, fourteen thou- sand six hundred ninety-three acres, more or less	One hundred seventy-six dollars and thirty-two cents	176 33	

.

T. NO. 4, R. 3, W. E. L. S., part of, bounded and described as follows: Beginning at the southwest corner of the town of Oakfield; thence east along the south line of said Oakfield to the west line of the town of Linneus; thence south along the west lines of Linneus and A, R. 2, W. E. L. S., 1,155 rods; thence west along the north line of land said to be owned by Hinch & Kelley 6 miles to the east line of the town of Island Falls; thence north on the east line of the town of Island Falls 195 rods to the south line of the Public Lots; thence east along the south line of the Public Lots 480 rods; thence north along the east line of the Public Lots 272 rods; thence north along the east line of the Public Lots 230 rods; thence west along the north line of the Public Lots 208 rods to the east line of the town of Island Falls; thence north along the east line of the Falls; 480 rods to the east line of the town of Island Falls; 480 rods to the point of beginning. Said described tract is reputed to be owned by Llewellyn Powers and			HOUSE
contains thirteen thousand sixty-four acres, more or less T. NO. 4, R. 3, W. E. L. S., part of, being a tract of land in the	One hundred seven dollars and seventy-eight cents	107 78	JSE
1. NO. 4, R. 3, W. E. L. S., part of, being a tract of hand in the south part of said township bounded and described as follows: Beginning at the southwest corner of T. A, R. 2. W. E. L. S.; thence north along the west line of T. A, R. 2, W. E. L. S., 765 rods to the south line of land said to be owned by Llewellyn Powers; thence west along said south line of Llewellyn Powers; thence west along said south line of Llewellyn Powers 6 miles to the east line of the town of Island Falls; thence esouth along the east line of said town of Island Falls; thence esouth along the enst line of T. No. 3, R. 3, W. E. L. S.; thence east along the north line of T. No. 3, R. 3, W. E. L. S.; 6 miles to the point of beginning. Said land is reputed to be owned by Hinch & Kelley, in common and undivided, and contains nine thousand one hundred eighty acres, more or less	Seventy-five dollars and seventy-four cents	75 74	I —No. 676.
T. NO. 7, R. 3. W. E. L. S., known as Dudley, in common and un- divided, according to a survey and plan of said township made			
and returned to the Land Office of the State of Maine by J. & J. C. Norris, in 1826. Said township is reputed to be owned by			
the Great Northern Paper Co., et als, and contains, exclusive of Public Lot, twenty-two thousand forty acres, more or less	Two hundred ninety-seven dollars and fifty-four cents	297 54	

Townships.	Tax.	(
T. NO. 8, R. 3, W. E. L. S., part of, in common and undivided, being lot 19, according to a survey and plan of said township made and returned to the Land Office of the State of Maine, in the year 1840, by Thomas Sawyer, Jr., surveyor, containing two hundred acres, more or less, being the same premises described in deed of Isaac W. Bryant, dated April 12, 1883, and recorded in Aroostook County Registry of Deeds, volume 112, page 527. Said lot is reputed to be owned by Michael Howard, et als, and con- tains two hundred two acres, more or less.	Three dollars and three cents	3 03	
T. NO. 8, R. 3, W. E. L. S., part of, in common and undivided, being lots 1, 2, 3, 4, 5, 6, 7, 8, 9, 13, 14, 15, 16, 17, 18, 20, 21, 22, 25, 26, 27, 28, 29, 30, 31, 32, 33, 34, 35, 36, 37, 38, 39, 40, 41, 42, 43, 44, 45, 46, 47, 48, 49, 50, 51, 52, 53, 54, 55, 56, 57, 58, 59, 61, 62, 63, 64, 65, 66, 67, 68, 69, 70, 71, 72, 73, 74, 75, 76, 77, 78, 79, 80, 81, 82, 83, 84, 85, 86, 87, 88, 89, 90, 91, 92, 93, 94, 95, 96, 97, 98, 99, 100, 101, 102, 103, 104, 105, 106, 107, and 108, according to a survey and plan of said township made and returned to the Land Office of the State of Maine by Thomas Sawyer, Jr., in 1840. Said lots are reputed to be owned by E. C. & A. A. Burleigh, et als, and contain twenty thousand six hundred forty-three acres, more or less.	Three hundred nine dollars and sixty-five cents	309-65	HOUSE—No. 676.
T. NO. S. R. 3, W. E. L. S., part of, being lot 60, in common and undivided, according to a survey and plan of said township made and returned to the Land Office of the State of Maine by Thomas Sawyer, Jr., in 1840. Said lot is reputed to be owned by E. C. & A. A. Burleigh, et als, and contains two hundred three acres, more or less	Three dollars and five cents	3 05	
T. NO. 9, R. 3, W. E. L. S., part of, in common and undivided, being the east half of said township, according to a survey and plan of said township made and returned to the Land Office of the State of Maine by William Dwelley, Jr., in 1849. Said land is reputed to be owned by A. A. & E. C. Burleigh, and contains, exclusive of Public Lot, eleven thousand twenty acres, more or less	One hundred sixty-five dollars and thirty cents	165 30	

 T. NO. 9, R. 3, W. E. L. S., part of, in common and undivided being the west half of said township, according to a survey as plan of said township made and returned to the Land Office the State of Maine by William Dwelley, Jr., in 1849. Said land reputed to be owned by the Great Northern Paper Co., et a and contains, exclusive of Public Lot, eleven thousand twen acres, more or less 	d of s, s,	165-30	
T. NO. 10, R. 3, W. E. L. S., in common and undivided, according a survey and plan of said township made and returned to t Land Office of the State of Maine by J. & J. C. Norris, in 18 Said township is reputed to be owned by the E. G. Dunn esta et als, and contains, exclusive of Public Lot, twenty-two tho sand forty acres, more or less	1e 16. e, u-	429-78	
STOCKHOLM PLANTATION (formerly T. No. 16, R. 3, W. E. L. S containing twenty-two thousand thirty-six acres, more or less). Four hundred twenty-nine dollars and seventy cents	429 70	Ξ
T. NO. 17, R. 3, W. E. L. S., part of, in common and undivide being the north half of said township, according to a survey as plan of said township made and returned to the Land Office the State of Maine in 1843 by William P. Parrott. Said land reputed to be owned by D. Pingree, et als, and contains, excl sive of Public Lot, ten thousand two hundred eighty-two according more or less	d of 19 19- 19-	92 54	HOUSE-No.
T. NO. 17, R. 3, W. E. L. S., part of, in common and undivide being the south half of said township, according to a survey an plan of said township made and returned to the Land Office the State of Maine by William P. Parrott, In 1843. Said sou half is reputed to be owned by Sarah E. Prescott, et als, an contains, exclusive of Public Lot, ten thousand two hundre eighty-two acres, more or less.	d of h d d	107-96	. 676.
T. NO. 1, R. 4, W. E. L. S., part of, being the north half of sa township, known as Upper Molunkus tract, being lots 1, 2, 3, 5, 6, 7, 8, 9, 10, 11, 13, 14, 15, 16, 17, and that part of lots 12 and not included in the Public Lot, according to a survey and plu of said Upper Molunkus made by Parker P. Burleigh, in 18 recorded in Aroostook County Registry of Deeds. Said lots a reputed to be owned by John A. Weatherbee, et al, in comme and undivided, and contain ten thousand two hundred one acre	d 4. 18 n 6. re n 8.		
more or less	One hundred fifty-three dollars and two cents	153 02	

.

Townships.	Tax.	
T. NO. 1, R. 4, W. E. L. S., part of, being a tract of land in the south half of said township, or what is known as North Yar- mouth Academy Grant, being lots 1, 2, 7, 8, 9, 10, 11, 13, 14, 15, 16, 17, 18, and that part of lot 12 not included in the Public Lot, according to a survey and plan of said North Yarmouth Acad- emy Grant made by Daniel Barker in 1359, recorded in Aroostook County Registry of Deeds. Said land is reputed to be owned in common and undivided, by the Prentiss estate, and contains nine thousand six hundred forty-six acres, more or less	One hundred twenty-two dollars and ninety-nine cents	122 99
T. NO. 1, R. 4, W. E. L. S., part of, being a tract of land in the south half of said township, or what is known as North Yar- mouth Academy Grant, being lots 3, 4 and 5 and that part of lot 6 not included in the Public Lot, and known as the "Weed Lots," according to a survey and plan made by Daniel Barker In 1859 and recorded in Aroostook County Registry of Deeds. Said lots are reputed to be owned by A. W. Benson, et als, in common and undivided, and contain two thousand seventy-three acres, more or less.	Twenty-six dollars and forty-three cents	26 43
I. NO. 2, R. 4, W. E. L. S., part of, being lots 1, 2, 3, 4, 7, 8, 9, 10, 13, 14, 15, 16, 19, 20, 21, 22, 25, 26, 27, 28, 29, 30, 31, 32, 33, 34, 35, and 36, and that part of lot 24, not included in the Public Lot, in common and undivided, and known as the "Weed Lots," according to a survey and plan of said township made and returned to the Land Office of the State of Maine by Daniel Barker in 1859. Said lots are reputed to be owned by the Prentiss estate and contain twenty thousand sixty-five acres, more or less	Two hundred seventy dollars and eighty-eight cents	270 83
C. NO. 2, R. 4, W. E. L. S., part of, being lots 5, 6, 11, 12, and that part of lots 17, 18 and 23 not included in the Public Lot, in com- mon and undivided, according to a survey and plan of said township made and returned to the Land Office of the State of Maine by Daniel Barker in 1859. Said lots are reputed to be owned by A. W. Benson, et als, and contain four thousand one hundred seventy acres, more or less	Fifty-six dollars and thirty cents	56 30

HOUSE-No. 676.

NO. 3, R. 4, W. E. L. S., according to a survey and plan of said township made and returned to the Land Office of the State of Maine by Thomas Sawyer, Jr., in 1833. Said township is reputed to be owned by Frank W. Hunt & Co., and contains, exclusive of Public Lot, twenty-two thousand four hundred thirty-one acres, more or less.	Three hundred two dollars and eighty-two cents	302 82	· •
NO. 7, R. 4, W. E. L. S., (Webbertown), according to a survey and plan of said township made and returned to the Land Office of the State of Maine by David Haynes in 1849. Said township is reputed to be owned by J. P. & C. P. Webber and contains, exclusive of Public Lot, twenty-two thousand forty acres, more or less	Three hundred sixty-three dollars and sixty-six cents	3 63 66	
NO. 8, R. 4, W. E. L. S., (St. Croix), part of, being the north- east quarter of said township, in common and undivided, accord- ing to a survey and plan of said township made and returned to the Land Office of the State of Maine by Charles V. Barker in 1870. Said quarter is reputed to be owned by Geo. B. Dunn, et als, and contains, exclusive of Public Lot, five thousand nine hundred fifty-nine acres, more or less-	Fifty-eight dollars and ten cents	58 10	HOUSE
NO. 8, R. 4, W. E. L. S., (St. Croix), part of, being the south- west quarter of said township, in common and undivided, accord- ing to a survey and plan of said township made and returned to the Land Office of the State of Maine by Charles V. Barker in 1870. Said quarter is reputed to be owned by Geo. B. Dunn, et als, and contains, exclusive of Public Lot, five thousand eight hundred twenty-eight acres, more or less	Fifty-six dollars and eighty-three cents	56 83	Ę—No. 676.
NO. 8, R. 4, W. E. L. S., (St. Croix), part of, being the south- east quarter of said township, in common and undivided, accord- ing to a survey and plan of said township made and returned to the Land Office of the State of Maine by Charles V. Barker in 1870. Said southeast quarter is reputed to be owned by the Har- riet S. Griswold estate and contains, exclusive of Public Lot, five thousand nine hundred fifty-five acres, more or less	Fifty-eight dollars and six cents	58 06	
NO. 8, R. 4, W. E. L. S., (St. Croix), part of, being the north- west quarter of said township, in common and undivided, accord- ing to a survey and plan of said township made and returned to the Land Office of the State of Maine by Charles V. Barker in 1870. Said northwest quarter is reputed to be owned by the Har- riet S. Griswold estate, et als, and contains, exclusive of Public Lot, five thousand nine hundred forty-two acres, more or less	Fifty-seven dollars and ninety-four cents	57 94	6 I

.

•

Townships.	Tax.	
T. NO. 9, R. 4, W. E. L. S., part of, being lots 1, 2, 3, 4, 5, 6, 7, 8, 9, 10, 11, 13, 14, 15, 16, 17, south half of lot 18, 19, 20, 21, 22, 23, 24, 25, 26, 27, 28, 29, 30, 32, 33, 34, 35 and 36, in common and undivided, according to a survey and plan of said township made and re- turned to the Land Office of the State of Maine by Noah Barker in 1839. Said lots are reputed to be owned by Geo. B. Dunn, et als, and contain twenty-one thousand nine hundred seventy-one acres, more or less.	Three hundred twenty-nine dollars and fifty-seven cents	329 57
T. NO. 9, R. 4, W. E. L. S., part of, being lot 31, in common and undivided, according to a survey and plan of said township made and returned to the Land Office of the State of Maine by Noah Barker in 1839. Said lot is reputed to be owned by Llewel- lyn Powers, et al, and contains six hundred forty-eight acres, more or less	Nine dollars and seventy-two cents	9 72
C. NO. 10, R. 4, W. E. L. S., (Squawpan), part of, being the north- east quarter of said township, in common and undivided, accord- ing to a survey and plan of said quarter made and returned to the Land Office of the State of Maine by William D. Dana. Said quarter township is reputed to be owned by D. Pingree, et als, and contains, exclusive of Public Lot, five thousand five hundred ten acres, more or less.	Eighty-two dollars and sixty-five cents	82 65
F. NO. 10, R. 4, W. E. L. S., (Squawpan), part of, being the south half and the northwest quarter of said township, in common and undivided, according to a survey and plan of said township made and returned to the Land Office of the State of Maine, by J. & J. C. Norris in 1826. Said three quarters are reputed to be owned by E. G. Dunn Heirs, et als, and contain, exclusive of Public Lot, sixteen thousand five hundred sixty acres, more or less	Two hundred eleven dollars and fourteen cents	211 14

٠

.

20

HOUSE-No. 676.

T. NO. 11, R. 4, W. E. L. S., part of, being the north half and southeast quarter of said township, in common and undivided, according to a survey and plan of said township made and re- turned to the Land Office of the State of Maine by J. & J. C. Norris, in 1826. Said north half and southeast quarter are re- puted to be owned by Clara W. Gibson, Geo. B. Dunn, et als, and contain, exclusive of Public Lot, sixteen thousand five hun- dred thirty acres, more or less.	One hundred seventy-three dollars and fifty-seven cents	173 57	
T. NO. 11, R. 4, W. E. L. S., part of, being the southwest quarter, in common and undivided, according to a survey and plan of said township made and returned to the Land Office of the State of Maine by J. & J. C. Norris, in 1826. Said quarter is reputed to be owned by D. Pingree, et als, and contains, exclusive of Pub- lic Lot, five thousand five hundred ten acres, more or less	Forty-one dollars and thirty-two cents	41 32	
WESTMANLAND PLANTATION, (formerly T. No. 15, R. 4, W. E. L. S.), containing twenty-two thousand forty acres, more or less	Two hundred ninety-seven dollars and fifty-four cents	297 54	НО
T. NO. 16, R. 4, W. E. L. S., being the entire township, in common and undivided, according to a survey and plan of said township made and returned to the Land Office of the State of Maine by J. & J. C. Norris, in 1826. Said township is reputed to be owned by R. Mansur estate, et als, and contains, exclusive of Public Lot, twenty-two thousand forty acres, more or less	Two hundred ninety-seven dollars and fifty-four cents	297 54	HOUSE-No.
T. NO. 17, R. 4, W. E. L. S., part of, being lots 1, 2, 3, 4, 5, 20, 31 and 34, in the north half of said township, and lying westerly of Long Lake and Sécond Lake, according to a survey and plan of said township made by Joseph Sewall, in 1886. Said lots are reputed to be owned by Israel Ouellette and contain. exclusive of Public Lot, two thousand eight hundred eighty-six acres, more or less	Six dollars and forty-nine cents	6 49	676.
T. NO. 17 R. 4, W. E. L. S., part of, being lot 6, in the north half of said township, according to a survey and plan of said town- ship made by Joseph Sewall, in 1886. Said lot is reputed to be owned by Joseph D. Dufour and contains one hundred acres, more or less	Sixty cents	6 0	
T. NO. 17, R. 4, W. E. L. S., part of, being lot 7, in the north half of said township, according to a survey and plan of the north half of said township made by Joseph Sewall, in 1886, Said lot is reputed to be owned by Hubard Ouellette and contains fifty- seven acres, more or less	Thirty-four cents	34	2]

•

Townships.	Tax.	
T. NO. 17, R. 4, W. E. L. S., part of, being lots 8 and 9, in the north half of said township, according to a survey and plan of the north half of said township made by Joseph Sewall, in 1886. Said lots are reputed to be owned by Dainase Ploude and con- tain one hundred seven acres, more or less	Sixty-four cents	64
T. NO. 17, R. 4, W. E. L. S., part of, being lot 10, in common and undivided, in the north half of said township, according to a survey and plan of north half of said township made by Joseph Sewall, in 1886. Said lot is reputed to be owned by Alexander and Pierre Ploude and contains one hundred thirty-nine acres, more or less.	Eighty-three cents	83 UU
T. NO. 17, R. 4, W. E. L. S., part of, being lot 11, in the north half of said township, according to a survey and plan of the north half of said township by Joseph Sewall in 1386. Said lot is re- puted to be owned by Octave Daigle and contains twenty-eight acres, more or less	Seventeen cents	 2 17
T. NO. 17, R. 4, W. E. L. S., part of, being lot 12, in the north half of said township, according to a survey and plan of the north half of said township by Joseph Sewall in 1886. Said lot is re- puted to be owned by Simon Bushle and contains twenty-five acres, more or less.	Fifteen cents	070. 15
T. NO. 17, R. 4, W. E. L. S., part of, being lot 13, in the north half of said township, according to a survey and plan of the north half of said township by Joseph Sewall in 1886. Said lot is re- puted to be owned by Paul Albert and contains one hundred six acres, more or less.	Sixty-four cents	6 4
T. NO. 17. R. 4, W. E. L. S., part of, being lot 14, in the north half of said township, according to a survey and plan of the north half of said township made by Joseph Sewall, in 1886. Said lot is reputed to be owned by Joseph Gagnon and contains seventy- four acres, more or less.	Forty-four cents	4 4

•

٠

T. NO. 17, R. 4, W. E. L. S., part of, being lots 15 and 16, in the north half of said township, according to a survey and plan of the north half of said township made by Joseph Sewall, in 1886.			
Said lots are reputed to be owned by Denis Marain and contain one hundred thirty-six acres, more or less	Eighty-two cents	82	
T. NO. 17, R. 4, W. E. L. S., part of, being lot 17, in the north half of said township, according to a survey and plan of the north half of said township made by Joseph Sewall, in 1886. Said lot is reputed to be owned by Edwere Ouellette and contains forty acres, more or less	Twenty-four cents	24	
T. NO. 17. R. 4, W. E. L. S., part of, being lot 18, in the north half of said township, in common and undivided, according to a sur- vey and plan of the north half of said township made by Joseph Sewall, in 1886. Said lot is reputed to be owned by Joseph Ouel- lette, et al, and contains forty acres, more or less	Twenty-four cents	24	
T. NO. 17, R. 4, W. E. L. S., part of, being lot 19, in the north half of said township, according to a survey and plan of the north half of said township made by Joseph Sewall, in 1836. Said lot is reputed to be owned by Edward Ouellette and contains sev- enty-eight acres, more or less	Forty-seven cents	47	HOUSE-
T. NO. 17, R. 4, W. E. L. S., part of, being lot 21, in the north half of said township, according to a survey and plan of the north half of said township made by Joseph Sewall, in 1886. Said lot is reputed to be owned by Maxime Ouellette and contains thirty- seven acres, more or less.	Twenty-two cents	2 2	—No. 676
T. NO. 17, R. 4, W. E. L. S., part of, being lot 22, in the north half of said township, according to a survey and plan of the north half of said township made by Joseph Sewall, in 1836. Said lot is reputed to be owned by Alexander Boussieur and contains one hundred eighteen acres, more or less	Seventy-one cents	71	·
T. NO. 17, R. 4, W. E. L. S., part of, being lot 23, in the north half of said township, according to a survey and plan of the north half of said township made by Joseph Sewall, in 1836. Said lot is reputed to be owned by Joseph Ed. Ouellette and contains fifty-nine acres, more or less.	Thirty-six cents	3 6	
T. NO. 17, R. 4, W. E. L. S., part of, being lot 24, in the north half of said township, in common and undivided, according to a sur- vey and plan of the north half of said township made by Joseph Sewall, in 1886. Said lot is reputed to be owned by Hubade Ouel- lette, et al, and contains seventy-four acres, more or less	Forty-four cents	44	23
· · ·	¢		
· · ·			

Townships.	Tax.		
T. NO. 17, R. 4, W. E. L. S., part of, being lot 25, in the north half of said township, according to a survey and plan of the north half of said township made by Joseph Sewall, in 1886. Said lot is reputed to be owned by Honore Albert and contains ninety-six acres, more or less.	Fifty-eight cents	58	
T. NO. 17, R. 4, W. E. L. S., part of, being lots 26 and 28, in the north half of said township, according to a survey and plan of the north half of said township made by Joseph Sewall, in 1886. Said lots are reputed to be owned by Johny Sinclair, Jr., and contain one hundred six acres, more or less	Sixty-four cents	64	HOUSE
T. NO. 17, R. 4, W. E. L. S., part of, being lot 27, in the north half of said township, according to a survey and plan of the north half of said township made by Joseph Sewall, in 1886. Said lot is reputed to be owned by Thomerse Albert and contains twenty- three acres, more or less	Fourteen cents	14	-No.
T. NO. 17, R. 4, W. E. L. S., part of, being lot 29, in the north half of said township, according to a survey and plan of the north half of said township made by Joseph Sewall, in 1886. Said lot is reputed to be owned by Bilona Hebert and contains forty- eight acres, more or less	Twenty-nine cents	29	676.
T. NO. 17, R. 4, W. E. L. S., part of, being lot 30, in the north half of said township, according to a survey and plan of the north half of said township made by Joseph Sewall, in 1886. Said lot is reputed to be owned by Auguste Bard and contains eleven acres, more or less	Seven cents	7	
T. NO. 17, R. 4, W. E. L. S., part of, being lot 32, in the north half of said township, according to a survey and plan of the north half of said township made by Joseph Sewall, in 1886. Said lot is reputed to be owned by Rab. Bouche and contains forty-seven acres, more or less		23	

	T. NO. 17, R. 4, W. E. L. S., part of, being lot 33, in the north half of said township, according to a survey and plan of the north half of said township made by Joseph Sewall, in 1886. Said lot is reputed to be owned by Joseph Bouche and contains sixty acres, more or less	Thirty-seven cents	37	•
	T. NO. 17, R. 4, W. E. L. S., part of, being the north half of said township, with the exception of the settlers' lots lying westerly and northerly of Long Lake and Second Lake, being the same lands that were conveyed to Ansel L. Lumbert, et al, by the European & North American Railway by deed dated Aug. 23, 1899, and recorded in the Aroostook Registry of Deeds, Northern District, volume 37, page 186. Said lands are reputed to be owned by Edith Ouellette and contain, exclusive of Public Lot, six thousand eight hundred ninety-two acres, more or less	Fifteen dollars and fifty-one cents	15 51	
	T. NO. 17, R. 4, W. E. L. S., part of, being the south half of said township, with the exception of certain settlers' lots in the southwest corner or said township on the Ft. Kent road, so called, in common and undivided, according to a survey and plan of said township made and returned to the Land Office of the State of Maine by William P. Parrott, in 1843. Said south half is reputed to be owned by Frank Hinckley, et als, and con- tains, exclusive of Public Lot, ten thousand seven hundred fifty acres, more or less	Ninety-six dollars and seventy-five cents	96 75	HOUSE—No.
	T. NO. 17, R. 4, W. E. L. S., part of, being lot 1, of the settlers' lots, in the southwest part of said township and lying west of the road leading from Caribou to Ft. Kent. Said lot contains nineteen acres, more or less	Seventeen cents	17	9. 676.
	T. NO. 17, R. 4 W. E. L. S., part of, being lot 2, of the settlers' lots, in the southwest part of said township and lying west of the Ft. Kent road, so called. Said lot contains forty-two acres, more or less	Thirty-seven cents	37	
÷	T. NO. 17, R. 4, W. E. L. S., part of, being lot 3, of the settlers' lots, in the southwest part of said township and lying west of the Ft. Kent road, so called. Said lot contains twenty-seven acres, more or less	Twenty-four cents	24	
	T. NO. 17, R. 4, W. E. L. S., part of, being lot 4, of the settlers' lots, in the southwest part of said township and lying west of the Ft. Kent road, so called. Said lot contains fifteen acres, more or less	Thrteen cents	13	25

.

Townships.	Tax.		
T. NO. 17, R. 4, W. E. L. S., part of, being lot 5, of the settlers' lots, in the southwest part of said township and lying west of the Ft. Kent road, so called. Said lot contains eighteen acres, more or less	Sixteen cents	16	
T. NO. 17, R. 4. W. E. L. S., part of, being lot 6, of the settlers' lots, in the southwest part of said township and lying west of the Ft. Kent road, so called. Said lot contains twenty-eight acres, more or less	Twenty-five cents	25	
T. NO. 17, R. 4, W. E. L. S., part of, being lot 7, of the settlers' lots, in the southwest part of said township and lying west of the Ft. Kent road, so called. Said lot contains twenty-six acres, more or less	Twenty-three cents	2 3	HOUSE
T. NO. 17, R. 4, W. E. L. S., part of, being lot 8, of the settlers' lots, in the southwest part of said township and lying west of the Ft. Kent road, so called. Said lot contains eighteen acres, more or less	Sixteen cents	16	E-No.
T. NO. 17, R. 4, W. E. L. S., part of, being lot 9, of the settlers' lots, in the southwest part of said township and lying west of the Ft. Kent road, so called. Said lot contains twelve acres, more or less	Eleven cents	11	676.
T. NO. 17, R. 4, W. E. L. S., part of, being lot 10, of the settlers' lots, in the southwest part of said township and lying west of the Ft. Kent road, so called. Said lot contains ten acres, more or less	Nine cents	9	
T. NO. 17, R. 4, W. E. L. S., part of, being lot 11, of the settlers' lots in the southwest part of said township and lying east of the Ft. Kent road, so called. Said lot contains fifteen acres, more or less	Fourteen cents	14	
T. NO. 17. R. 4, W. E. L. S., part of, being lot 12, of the settlers' lots in the southwest part of said township and lying east of the Ft. Kent road, so called. Said lot contains forty-nine acres, more or less	Forty-four cents	44	

T. NO. 17, R. 4, W. E. L. S., part of, being lot 13, of the settlers lots in the southwest part of said township and lying east of the Ft. Kent road, so called. Said lot contains twenty-nine acres, more or less	2 6
T. NO. 17, R. 4, W. E. L. S., part of, being lot 14, of the settlers lots in the southwest part of said township and lying east of the Ft. Kent road, so called. Said lot contains twenty-two acres more or less	2 0
T. NO. 17, R. 4, W. E. L. S., part of, being lot 15, of the settlers lots in the southwest part of said township and lying east of the Ft. Kent road, so called. Said lot contains fifty-two acres, more or less	47
T. NO. 17, R. 4, W. E. L. S., part of, being lot 16, of the settlers' lots in the southwest part of said township and lying east of the Ft. Kent road, so called. Said lot contains twenty-six acres more or less	HOUSE 23
T. NO. 17, R. 4, W. E. L. S., part of, being lot 17, of the settlers lots in the southwest part of said township and lying east of the Ft. Kent road, so called. Said lot contains twenty-one acress more or less	19 .
T. NO. 17, R. 4, W. E. L. S., part of, being lot 18, of the settlers lots in the southwest part of said township and lying east of the Ft. Kent road, so called. Said lot contains eighty-one acres, more or less	676. 73
T. NO. 17, R. 4. W. E. L. S., part of, being lot 19, of the settlers' lots in the southwest part of said township and lying east of the Ft. Kent road, so called. Said lot contains thirty-six acres more or less	33
T. NO. 17, R. 4, W. E. L. S., part of, being lot 20, of the settlers'. lots in the southwest part of said township and lying east of the Ft. Kent road, so called. Said lot contains ninety acres, more or less	81

.

.

Townships.	Tax.		
T. A. R. 5, W. E. L. S., known as Molunkus, part of, being the north part of said township, in common and undivided, and bounded and described as follows: On the north by the south line of T. 1, R. 5, W. E. L. S.; on the east by the west line of Macwahoe Plantation; on the south by land said to be owned by M. Johnson and Charles P. Webber; on the west by the east line of the town of Medway, according to a survey and plan of said township made by Coe & Barker. Said described land is reputed to be owned by the H. E. Prentiss estate, et als, and contains, exclusive of Public Lot, twelve thousand thirty-seven acres, more or less.	One hundred forty-four dollars and forty-four cents	144 44	H
T. A, R. 5, W. E. L. S., known as Molunkus, part of, being certain lots in the south part of said township, in common and undivided, as follows: Lots 8, 9, 10, 11, 13, 13, 19, 20, 21, 22, 23, 24, 25, 26, 27, 28, 29 and 30, according to a survey and plan of said south half by J. C. Norris; also that part of lots 5, 6, 7, 16, 17 and 18, not included within the limits of F. J. Fiske's survey of 1889 of certain lots in the southwest corner of said township that were laid out to sell to settlers; also lots 4, 5, 6, 7 and 8 in the south part of said township that were laid out to sell to settlers; also lots 4, 5, 6, 7 and 8 in the southwest corner of said township that were laid out to sell to settlers, also lots 4, 5, 6, 7 and 8 in the southwest corner of said township that were for edescribed lying west of Mattaceunk Lake in said township; also lots 31, 32, 33, 34, 35, 36, 37, 38, 39, 40, 41, west part of 42, 43, 44, 45, 46, 47, 45, 49, 50, 51, 53, 54, 55, 56, 57, 58, 59, 60, 61, 62, 63, 64, 65, 66, 67 and 68, according to a survey and plan of said south half township made by J. C. Norris, and lying east of Mattaceunk Lake and west of the tier of lots abutting on the Aroostook road; also lots 1, 2, 3, 4, 15, 16, 17, 18, 19, 20, 21, 22 and 23, abutting on the Aroostook road; also lots 1, 2, 3, 4, 15, 16, 17, 18, 19, 20, 21, 22 and 23, abutting on the Aroostook road; also lots 1, 2, webber, et al, and contain seven thousand six hundred ninety-six acres, more or less.	Ninety-two dollars and thirty-five cents	92 35	HOUSE—No. 676.
T. A. R. 5, W. E. L. S., part of, being lot 15 in the south part of said township, according to a survey and plan of said township made by J. C. Norris. Said lot lies west of Mattaceunk Lake in said township, is reputed to be owned by C. Handy, and contains one hundred thirty-six acres, more or less.	Two dollars and four cents	2 04	

T. A, R. 5, W. E. L. S., part of, being lot 14, in the southwest part of said township, according to a survey and plan of said township made by J. C. Norris. Said lot lies west of Mattaceunk Lake in said township, is reputed to be owned by T. Bartlett and contains fifty acres, more or less	Seventy-five cents	75	
T. A. R. 5, W. E. L. S., part of, being lot 2, in the south part of said township, according to a survey and plan of certain lots in the southwest corner of said township that were laid out to sell to settlers, by F. J. Fiske, in 1889. Said lot is reputed to be owned by W. Clark and contains fifty-three acres, more or less	Seventy-nine cents	79	
T. A. R. 5, W. E. L. S., part of, being lot 3, in the south part of said township, according to a survey and plan of certain lots in. the southwest corner of said township that were laid out to sell to settlers, by F. J. Fiske, in 1889. Said lot is reputed to be owned by J. Caswell and contains forty-nine acres, more or less	Seventy-four cents	74	
T. A, R. 5, W. E. L. S., part of, being lots 5, 6, 7, 8 and 9, in the south part of said township, said lots abutting, and being bounded on the east, by the Aroostook road, according to a survey and plan of said township made by J. C. Norris. Said lots are reputed to be owned by Jerome Butterfield and contain five hundred thirty-two acres, more or less	Seven dollars and ninety-eight cents	7 98	
T. A. R. 5, W. E. L. S., part of, being lots 24 and 25, in the south part of said township, said lots abutting, and being bounded on the west, by the Aroostook road, according to a survey and plan of said township made by J. C. Norris. Said lots are reputed to be owned by one Shannon and contain forty acres, more or less	Sixty cents	60	
T. A. R. 5, W. E. L. S., part of, being lots 13 and 14, in the south part of said township, said lots abutting on, and being bounded on the east, by the Aroostook road and the West Aroostook road, according to a survey and plan of the south part of said town- ship made by J. C. Norris. Said lots are reputed to be owned by B. F. Coburn and contain one hundred fifty-eight acres, more or less	Two dollars and thirty-seven cents	2 37	
T. A. R. 5, W. E. L. S., part of, being lots 26 and 27, lying east of the Aroostook road, and abutting thereon, in the south part of said township: also that part of lot 13 lying in the forks of the Aroostook road and the West Aroostook road, in the south part of said township, according to a survey and plan of said south part of the township made by J. C. Norris. Said lots are re- puted to be owned by M. Johnson and contain two hundred			
eighty-six acres, more or less	Four dollars and twenty-nine cents	<u>4</u> 29	J.

Townships.	Tax.		
T. A, R. 5, W. E. L. S., part of, being all that part of lot 14 lying between the east and west branches of the Aroostook road in the south part of said township, according to a survey and plan of said lot made by J. C. Norris. Said lot contains forty acres, more or less	Sixty cents	60	HOU
T. A. R. 5, W. E. L. S., part of, being lot 12 in the east part of the south half of said township, lying on the west side of the Aroostook road. Said lot contains one hundred twenty acres, more or less	One dollar and eighty cents	1 80	SE-No
T. NO. 1, R. 5, W. E. L. S., part of, being the northeast quarter of said township, in common and undivided, according to a sur- vey and plan of said quarter made by Coe & Barker. Said quar- ter is reputed to be owned by Charles V. Lord estate, et als, and contains, exclusive of Public Lot, six thousand seventy-two acres, more or less	Seventy-two dollars and eighty-six cents	72 86). 676.
T. NO. 1, R. 5, W. E. L. S., part of, being the northwest quarter of said township, according to a survey and plan of said quarter made by Coe & Barker. Said quarter is reputed to be owned by Charles P. Webber, and contains, exclusive of Public Lot, six thousand seventy-three acres, more or less.	Seventy-two dollars and eighty-seven cents	72 87	
T. NO. 1, R. 5, W. E. L. S., part of, being the south half of said township, according to a survey and plan of said south half made by Coe & Barker. Said south half is reputed to be owned by Lester Dwinel estate, et als, and contains, exclusive of Public Lot. eleven thousand five hundred sixty-five acres, more or less	One hundred thirty dollars and ten cents	130 10	

T. NO. 7, R. 5, W. E. L. S., part of, being the entire township, in common and undivided, with the exception of the farm lots in the southeast corner of said township, and excepting the Stimp- son lot on the Patten and Ashland road, according to a survey and plan of said township made by Cobb & Robinson, in 1900. Said township, with the exceptions noted, is reputed to be owned by the Umbagog Paper Co., et al, and contains, exclusive of Pub- lic Lot, twenty-three thousand one hundred four acres, more or less	undred eleven dollars and ninety cents
T. NO. 7, R. 5, W. E. L. S., part of, being a farm lot in the south- east part of said township, bounded and described as follows: On the north and east by land lying in section 36 in said town- ship, said to be owned by the Umbagog Paper Co., et al; on the south by the south line of said township; on the west by land said to be owned by H. Chase, according to a survey and plan of said township made by Cobb & Robinson, in 1900. Said lot is reputed to be owned by Mrs. Smart and contains one hundred acres, more or less	на and fifty cents 1 50 О
T. NO. 7, R. 5, W. E. L. S., part of, being a farm lot in the south- east part of said township, bounded and described as follows: On the north by the south line of sections 35 and 36; on the east by land said to be owned by Mrs. Smart; on the south by the south line of said township; on the west by the Patten and Ash- land road, according to a survey and plan of said township made by Cobb & Robinson, in 1900. Said lot is reputed to be owned by H. Chase and contains one hundred acres, more or less	lar and fifty cents
T. NO. 7, R. 5, W. E. L. S., part of, being a farm lot in the south- east part of said township, bounded and described as follows: On the north by south line of section 35; on the east by the Pat- ten and Ashland road; on the south by land said to be owned by one Knowles; on the west by easterly line of section 34 of said township, according to a survey and plan of said township made by Cobb & Robinson, in 1900. Said lot is reputed to be owned by G. L. Harris and contains eighty acres, more or less.	lar and twenty cents 1 20
T. NO. 7, R. 5, W. E. L. S., part of, being a farm lot in the north- east part of said township, lying on both sides of the Ashland and Patten road, as shown by a survey and plan of said town- ship made by Cobb & Robinson, in 1900. Said farm lot is reputed to be owned by F. H. Stimpson and contains one hundred acres, more or less One dol	lar and fifty cents

H

· Townships.	Tax.		
T. NO. 7, R. 5, W. E. L. S., part of, being a farm lot in the south- east part of said township, bounded and described as follows: On the north by land said to be owned by G. L. Harris; on the east by the Patten and Ashland road; on the south by the south line of said township; on the west by the easterly line of section 34 in said township, according to a survey and plan of said town- ship made by Cobb & Robinson, in 1900. Said lot is reputed to be owned by one Knowles and contains one hundred acres, more or less	One dollar and fifty cents	1 50	HOUSEN
T. NO. 8, R. 5, W. E. L. S., part of, being sections 8, 13 and 32, in common and undivided, according to a survey and plan of said township made and returned to the Land Office of the State of Maine by Rufus Gilmore, in 1833. Said sections are reputed to be owned by the Hinckley Heirs, et als, and contain one thou- sand eight hundred twenty-eight acres, more or less	Twenty-four dollars and sixty-cight cents	24 68	o. 676.
T. NO. 8, R. 5, W. E. L. S., part of, being sections 1, 2, 3, 4, 5, 6, 7, and lots A, C, and D in section 9; sections 10, 11, 12, 14, 15, 16, 17, 18, 19, 20, 21, 22, 23, 24, north half of 25, 26, 27, 28, 30, 33, 34, 35, and that part of section 29 not included in the Public Lot, according to a survey and plan of said township made and returned to the Land Office of the State of Maine by Rufus Gilmore, in 1833. A number of smaller lots having been surveyed by Noah Barker, in 1839, in said township, reference is hereby also made to said Barker's survey, the plan of which is recorded in the State of Maine Land Office. The foregoing lots are reputed to be owned by Frederick A. Powers and contain seventeen thousand six hun- dred eighty-one acres, more or less.	Two hundred thirty-eight dollars and sixty-nine cents	233 69	

T. NO. 8, R. 5, W. E. L. S., part of, being lot B in section 9 of said township; also section 31 and the south half of section 25, in said township, according to the plan of said township made and returned to the Land Office of the State of Maine by Rufus Gilmore, in 1833; also according to a later plan of certain lots within said township surveyed by Noah Barker and returned to the Land Office of the State of Maine in 1839. Said lot and sections are reputed to be owned by A. W. & J. B. Madigan, et als. and contain one thousand one hundred sixteen acres, more or less	15 07	
T. NO. 9, R. 5, W. E. L. S., part of, in common and undivided, being sections 1, 2, 6, 7, 8, 12, 13, 14, 15, 16, 17, 18, 19, 20, 21, 22, 23, 24, 25, 26, 27, 28, 29, 30, 32, 33, 36, and that part of sections 3, 5, 9, 10 and 11 not included in the Public Lot, and that part of sections 34 and 35 not included in the "Swett Farm," so called, and now said to be owned by Fleetwood Pride, according to a survey and plan of said township made by Daniel Barker, in 1864. Said sec- tions described, (not including the Public Lot and the "Swett Farm," so called), are reputed to be owned by David Pingree, et als, and contain twenty-two thousand two hundred two acres, more or less	199 81	HOUSEN
T. NO. 9, R. 5, W. E. L. S., part of, being the north part of sec- tion 31, in common and undivided, according to a survey and plan of said township made by Daniel Barker in 1864. Said tract is reputed to be owned by the William B. Hayford estate, et al, and contains three hundred nine acres, more or less Two dollars and seventy-eight cents	2 78	0. 676.
T. NO. 9, R. 5, W. E. L. S., part of, being a lot of land lying on both sides of the Patten and Ashland road and being known as the "Swett Farm," according to a survey and plan of said town- ship made by Daniel Barker, in 1864. Said lot of land is reputed to be owned by Fleetwood Pride and contains three hundred twenty-one acres, more or less	2 89	
T. NO. 9, R. 5, W. E. L. S., part of, being the south part of sec- tion 31, according to a survey and plan of said township made by Daniel Barker, in 1864. Said described lot is reputed to be owned by Geo. B. Dunn, et als, and contains three hundred eighty acres. more or less	3 4 2	

Townships.	Tax.	
T. NO. 13, R. 5, W. E. L. S., in common and undivided, according to a survey and plan of said township made by F. G. Quincy, in 1899. Said township is reputed to be owned by David Pingree, et als, and contains, exclusive of Public Lot, twenty-four thou- sand three hundred twenty-eight acres, more or less	Two hundred fifty-five dollars and forty-four cents	255 44
T. NO. 14, R. 5, W. E. L. S., in common and undivided, according to a survey and plan of said township made by F. G. Quincy, in 1894. Said township is reputed to be owned by David Pingree, et als, and contains, exclusive of Public Lot, twenty-five thou- sand five hundred one acres, more or less	Three hundred forty-three dollars and fifty-two cents	34 3 52
T. NO. 15, R. 5, W. E. L. S., in common and undivided, according to a survey and plan of said township made and returned to the Land Office of the State of Maine by J. & J. C. Norris, in 1826. Said township is reputed to be owned by the R. Mansur estate, et als, and contains, exclusive of Public Lot, twenty-two thou- sand forty acres, more or less	Two hundred ninety-seven dollars and fifty-four cents	297 51
T. NO. 16, R. 5, W. E. L. S., in common and undivided, according to a survey and plan of said township made and returned to the Land Office of the State of Maine by J. & J. C. Norris, in 1826. Said township is reputed to be owned by J. P. Donworth, et als, and contains, exclusive of Public Lot, twenty-two thousand forty acres, more or less	One hundred forty-eight dollars and seventy-seven cents	148 77
T. NO. 17, R. 5, W. E. L. S., in common and undivided, being the entire township with the exception of certain settlers' lots lying principally in the northwest part of said township, according to a survey and plan of said township made by E. Hanson, in 1893, and recorded in the Aroostook County Registry of Deeds, northern district. Said township, with the exceptions noted, is reputed to be owned by the William B. Hayford estate. et als, and contains, exclusive of Public Lot, twenty-three thousand four hundred forty-nine acres. more or less	One hundred forty dollars and sixty-nine cents	1 40 6 9

34

. •

HOUSE-No.

676.

C. NO. 17, R. 5, W. E. L. S., part ot, being lot 1 of the settlers' lots, so called, according to a survey and plan of said township made by E. Hanson, in 1893, and recorded in the Aroostook Coun- ty Registry of Deeds, northern district. Said lot is reputed to be owned by Beatrice Ouillette and contains one hundred twenty acres, more or less.	Ninety cents	90	
T. NO. 17, R. 5, W. E. L. S., part of, being lot 2 of the settlers' lots, so called, according to a survey and plan of said township made by E. Hanson, in 1893, and recorded in the Aroostook County Registry of Deeds, northern registry district. Said lot is reputed to be owned by Xavier Daigle and contains one hun- dred twenty-three acres, more or less	Ninety-three cents	9 3	
T. NO. 17, R. 5, W. E. L. S., part of, being lot 3 of the settlers' lots, so called, according to a survey and plan of said township made by E. Hanson, in 1893, and recorded in the Aroostook County Registry of Deeds, northern registry district. Said lot is reputed to be owned by Chrystom Daigle and contains one hundred twenty-seven acres, more or less	Ninety-five cents	95	HC
T. NO. 17, R. 5, W. E. L. S., part of, being lot 4 of the settlers' lots, so called, according to a survey and plan of said township made by E. Hanson, in 1893, and recorded in the Aroostook County Registry of Deeds, northern registry district. Said lot is reputed to be owned by Henry Daigle and contains ninety acres, more or less	Sixty-eight cents	6 8	USE—No.
T. NO. 17. R. 5, W. E. L. S., part of, being lot 5 of the settlers' lots, so called, according to a survey and plan of said township made by E. Hanson, in 1893, and recorded in the Aroostook County Registry of Deeds, northern registry district. Said lot is reputed to be owned by David Lagasse and contains one hun- dred twenty-three acres, more or less	Ninety-two cents	92	676.
T. NO. 17. R. 5. W. E. L. S., part of, being lot 6 of the settlers' lots, so called, according to a survey and plan of said township made by E. Hanson, in 1893, and recorded in the Aroostook County Registry of Deeds, northern registry district. Said lot is reputed to be owned by Landore Daigle and contains seventy- two acres, more or less	Forty-three cents	43	
T. NO. 17, R. 5, W. E. L. S., part of, being lot 7 of the settlers' lots, so called, according to a survey and plan of said township made by E. Hanson, in 1893, and recorded in the Aroostook County Registry of Deeds, northern registry district. Said lot is reputed to be owned by Honore Pelletier and contains one hundred two acres. more or less.	Sixty-one cents	61	

Townships.	Tax.		
T. NO. 17, R. 5, W. E. L. S., part of, being lot 8 of the settlers' lots, so called, according to a survey and plan of said township made by E. Hanson, in 1893, and recorded in the Aroostook County Registry of Deeds, northern registry district, containing one hundred eleven acres, more or less	Sixty-seven cents	\$7	
T. NO. 17, R. 5, W. E. L. S., part of, being lot 9 of the settlers' lots, so called, according to a survey and plan of said township made by E. Hanson, in 1893, and recorded in the Aroostook County Registry of Deeds, northern registry district, said lot containing eighty-two acres, more or less	Forty-nine cents	49	НО
T. NO. 17, R. 5, W. E. L. S., part of, being lot 10 of the settlers' lots, so called, according to a survey and plan of said township made by E. Hanson, in 1893, and recorded in the Aroostook County Registry of Deeds, northern registry district, said lot containing eighty-three acres, more or less	Fifty cents	5 0	HOUSE-No.
T. NO. 17, R. 5, W. E. L. S., part of, being lot 11 of the settlers' lots, so called, according to a survey and plan of said township made by E. Hanson, in 1893, and recorded in the Aroostook County Registry of Deeds, northern registry district, said lot containing fifty-three acres, more or less	Thirty-two cents	3 2	o. 676.
T. NO. 17, R. 5, W. E. L. S., part of, being lot 12 of the settlers' lots, so called, according to a survey and plan of said township made by E. Hanson, in 1893, and recorded in the Aroostook County Registry of Deeds, northern registry district. Said lot is reputed to be owned by Alexis Martin and contains fifty-three acres, more or less	Thirty-two cents	3 2	
T. NO. 17, R. 5, W. E. L. S., part of, being lot 13 of the settlers' lots, so called, according to a survey and plan of said township made by E. Hanson, in 1893, and recorded in the Aroostook County Registry of Deeds, northern registry district. Said lot is reputed to be owned by Catherine Ouillette and contains sev- enty-three acres, more or less.	Forty-four cents	44	

'T. NO. 17, R. 5, W. E. L. S., part of, being lot 14 of the settlers' lots, so called, according to a survey and plan of said township made by E. Hanson, in 1893, and recorded in the Aroostook County Registry of Deeds, northern registry district. Said lot is reputed to be owned by Sasson Ouiliette and contains eighty- nine acres, more or less.	Firty-three cents	53	
T. NO. 17, R. 5, W. E. L. S., part of, being lot 15 of the settlers' lots, so called, according to a survey and plan of said township made by E. Hanson, in 1833, and recorded in the Aroostook County Registry of Deeds, northern registry district. Said lot is reputed to be owned by Benjamin Ouillette and contains eighty-eight acres, more or less.	Fifty-three cents	53	
T. NO. 17, R. 5, W. E. L. S., part of, being lot 16 of the settlers' lots, so called, according to a survey and plan of said township made by E. Hanson, in 1833, and recorded in the Aroostook County Registry of Deeds, northern registry district. Said lot is reputed to be owned by Emile Bouchard and contains forty- five acres, more or less	Twenty-seven cents	27	HOUSE
T. NO. 17, R. 5, W. E. L. S., part of, being lot 17 of the settlers' lots, so called, according to a survey and plan of said township made by E. Hanson, in 1893, and recorded in the Aroostook County Registry of Deeds, northern registry district. Said lot is reputed to be owned by Maximo Marquis, and contains one hundred thirty acres, more or less.	Seventy-eight cents	78	JSE—No. 676
	Seventy cents	70	676.
T. NO. 17, R. 5, W. E. L. S., part of, being lot 19 of the settlers' lots, so called, according to a survey and plan of said township made by E. Hanson, in 1893, and recorded in the Aroostook County Registry of Deeds, northern registry district. Said lot is reputed to be owned by Magloire Martin and contains seventy- nine acres, more or less	Forty-seven cents	47	
T. NO. 17, R. 5, W. E. L. S., part of, being lot 20 of the settlers' lots, so called, according to a survey and plan of said township made by E. Hanson, in 1893, and recorded in the Aroostook County Registry of Deeds, northern registry district. Said lot contains one hundred twenty-five acres, more or less	Seventy-five cents	75	37

Townships.	Tax.		
T. NO. 17, R. 5, W. E. L. S., part of, being lot 21 of the settlers' lots, so called, according to a survey and plan of said township made by E. Hanson, in 1893, and recorded in the Aroostook County Registry of Deeds, northern registry district. Said lot contains one hundred sixteen acres, more or less	Seventy cents	70	
T. NO. 17, R. 5, W. E. L. S., part of, being lot 22 of the settlers' lots, so called, according to a survey and plan of said township made by E. Hanson, in 1893, and recorded in the Aroostook. County Registry of Deeds, northern registry district. Said lot is reputed to be owned by Maxime Marquis and contains ninety- seven acres, more or less	Fifty-eight cents	58	HOUSE
T. NO. 17, R. 5, W. E. L. S., part of, being lot 23 of the settlers' lots, so called, according to a survey and plan of said township made by E. Hanson, in 1893, and recorded in the Aroostook County Registry of Deeds, northern registry district. Said lot contains fifty-eight acres, more or less	Thirty-five cents	35	'SE-No.
T. NO. 17, R. 5, W. E. L. S., part of, being lot 24 of the settlers' lots, so called, according to a survey and plan of said township made by E. Hanson, in 1893, and recorded in the Aroostook County Registry of Deeds, northern registry-district. Said lot contains thirty-nine acres, more or less	Twenty-three cents	23	676.
T. NO. 17, R. 5, W. E. L. S., part of, being lot 25 of the settlers' lots, so called, according to a survey and plan of said township made by E. Hanson, in 1893, and recorded in the Aroostook County Registry of Deeds, northern registry district. Said lot is reputed to be owned by Paul Lachance and contains fifty-two acres, more or less	Thirty-one cents	31	
T. NO. 17, R. 5, W. E. L. S., part of, being lot 26 of the settlers' lots, so called, according to a survey and plan of said township made by E. Hanson, in 1893, and recorded in the Aroostook County Registry of Deeds, northern registry district. Said lot is reputed to be owned by Sasson Ouillette and contains sixty- nine acres, more or less	Forty-one cents	41	

	, 	39
T. NO. 17, R. 5, W. E. L. S., part of, being lot 203 of the settlers' lots, so called, according to a survey and plan of said township made by E. Hanson, in 1893, and recorded in the Aroostook County Registry of Deeds, northern registry district. Said lot contains forty-nine acres, more or less	Thirty-seven cents	
T. NO. 17, R. 5, W. E. L. S., part of, being lot 202 of the settlers' lots, so called, according to a survey and plan of said township made by E. Hanson, in 1893, and recorded in the Aroostook County Registry of Deeds, northern registry district. Said lot contains thirty-seven acres, more or less	Twenty-eight cents	1
T. NO. 17, R. 5, W. E. L. S., part of, being lots 200 and 201 of the settlers' lots, so called, according to a survey and plan of said township made by E. Hanson, in 1893, and recorded in the Aroostook County Registry of Deeds, northern registry district. Said lots contain eighty-two acres, more or less	Sixty-two cents63	676.
T. NO. 17, R. 5, W. E. L. S., part of, being lot 101 of the settlers' lots, so called, according to a survey and plan of said township made by E. Hanson, in 1393, and recorded in the Aroostook County Registry of Deeds, northern registry district. Said lot is reputed to be owned by Bartellme Pelletier and contains sev- enty-five acres, more or less	Fifty-six cents50	-No.
T. NO. 17, R. 5, W. E. L. S., part of, being lot 100 of the settlers' lots, so called, according to a survey and plan of said township made by E. Hanson, in 1893, and recorded in the Aroostook County Registry of Deeds, northern registry district. Said lot contains one hundred seven acres, more or less	Eighty-one cents	HOUSE
T. NO. 17, R. 5, W. E. L. S., part of, being lot 28 of the settlers' lots, so called, according to a survey and plan of said township made by E. Hanson, in 1893, and recorded in the Aroostook County Registry of Deeds, northern registry district. Said lot is reputed to be owned by Alexis Martin and contains forty- four acres, more or less	Twenty-six cents	3
T. NO. 17, R. 5, W. E. L. S., part of, being lot 27 of the settlers' lots, so called, according to a survey and plan of said township made by E. Hanson, in 1893, and recorded in the Aroostook County Registry of Deeds, northern registry district. Said lot is reputed to be owned by Archilo Michaud and contains forty- five acres, more or less	Twenty-seven cents 27	,

-

.

Townships.	Tax.		
T. NO. 17, R. 5, W. E. L. S., part of, being lot 204 of the settlers' lots, so called, according to a survey and plan of said township made by E. Hanson, in 1893, and recorded in the Aroostook County Registry of Deeds, northern registry district. Said lot contains seventy-two acres, more or less	Fifty-four cents	54	
T. NO. 17, R. 5, W. E. L. S., part of, being lot 285 of the settlers' lots, so called, according to a survey and plan of said township unde by E. Hanson, in 1893, and recorded in the Aroostook County Registry of Deeds, northern registry district. Said lot contains thirty-two acres, more or less	Twenty-four cents	24	HOUSE
T. NO. 17, R. 5, W. E. L. S., part of, being lot 286 of the settlers' lots, so called, according to a survey and plan of said township made by E. Hanson, in 1893, and recorded in the Aroostook County Registry of Deeds, northern registry district. Said lot contains thirty-three acres, more or less	Twenty-five cents	25	-No.
T. NO. 17, R. 5, W. E. L. S., part of, being lot 287 of the settlers' lots, so called, according to a survey and plan of said township made by E. Hanson, in 1893, and recorded in the Aroostook County Registry of Deeds, northern registry district. Said lot contains twenty-two acres, more or less	Seventeen cents	17	676.
T. NO. 17, R. 5, W. E. L. S., part of, being lot 288 of the settlers' lots, so called, according to a survey and plan of said township made by E. Hanson, in 1893, and recorded in the Aroostook County Registry of Deeds, northern registry district. Said lot contains twenty acres more or less	Fifteen cenfs	15	
T. NO. 17, R. 5, W. E. L. S., part of, being lot 289 of the settlers' lots, so called, according to a survey and plan of said township made by E. Hanson, in 1893, and recorded in the Aroostook County Registry of Deeds, northern registry district. Said lot contains twenty-four acres, more or less	Eighteen cents	18	

40

т	NO. 17, R. 5, W. E. L. S., part of, being lot 290 of the settlers' lots, so called, according to a survey and plan of said township made by E. Hanson, in 1893, and recorded in the Aroostook County Registry of Deeds, northern registry district. Said lot contains twenty-six acres, more or less	Twenty cents	20	
r	NO. 17, R. 5, W. E. L. S., part of, being lot 291 of the settlers' lots, so called, according to a survey and plan of said township made by E. Hanson, in 1893, and recorded in the Aroostook County Registry of Deeds, northern registry district. Said lot is reputed to be owned by Thomas Bouchard and contains thirty-three acres, more or less	Twenty-five cents	25	
г	NO. 17, R. 5, W. E. L. S., part of, being lot 292 of the settlers' lots, so called, according to a survey and plan of said township made by E. Hanson, in 1893, and recorded in the Aroostook County Registry of Deeds, northern registry district. Said lot is reputed to be owned by Henry Corceveau and contains fifty acres, more or less.	Thirty-eight cents	33	H
T	NO. 17, R. 5, W. E. L. S., part of, being lot 293 of the settlers' lots, so called, according to a survey and plan of said township made by E. Hanson, in 1893, and recorded in the Aroostook County Registry of Deeds, northern registry district. Said lot is reputed to be owned by Louis Tardiff and contains ninety- three acres, more or less	Sixty-nine cents	6 9	HOUSE—No.
r	NO. 17, R. 5, W. E L. S., part of, being lot 294 of the settlers' lots, so called, according to a survey and plan of said township made by E. Hanson, in 1893, and recorded in the Aroostook County Registry of Deeds, northern registry district. Said lot is reputed to be owned by Octave Rosignolle and contains sev- enty-one acres, more or less	Fifty-three cents	53	o. 676.
ſ	7. NO. 17, R. 5, W. E. L. S., part of, being lot 295 of the settlers' lots, so called, according to a survey and plan of said township made by E. Hanson. In 1893, and recorded in the Aroostook County Registry of Deeds, northern registry district. Said lot is reputed to be owned by Charles Rosignoll and contains fifty- eight acres, more or less	Forty-three cents	43	
ľ	C. NO. 17, R. 5, W. E. L. S., part of, being lot 296 of the settlers' lots, so called, according to a survey and plan of said township made by E. Hanson, in 1893, and recorded in the Aroostook County Registry of Deeds, northern registry district. Said lot is reputed to be owned by Joseph Derosier and contains fifty- eight acres, more or less	Forty-three cents	4 3	41
~				

ı

,

	Townships.	Tax.		
T.	NO. 17, R. 5, W. E. L. S., part of, being lot 297 of the settlers' lots, so called, according to a survey and plan of said township made by E. Hanson, in 1893, and recorded in the Aroostook County Registry of Deeds, northern registry district. Said lot is reputed to be owned by Edward Garneau and contains twen- ty-two acres, more or less	Seventeen cents	17	
T.	NO. 17, R. 5, W. E. L. S., part of, being lot 298 of the settlers' lots, so called, according to a survey and plan of said township made by E. Hanson, in 1893, and recorded in the Aroostook County Registry of Deeds, northern registry district. Said lot is reputed to be owned by Aimaible Ayotte and contains forty- three acres, more or less	Thirty-two cents	32	HOUSE-
т.	NO. 17, R. 5, W. E. L. S., part of, being lot 299 of the settlers' lots, so called, according to a survey and plan of said township made by E. Hanson, in 1893, and recorded in the Aroostook County Registry of Deeds, northern registry district. Said lot is reputed to be owned by Larain Derosier and contains seventy- four acres, more or less.	Fifty-six cents	56	–No. 676.
т.	NO. 17, R. 5, W. E. L. S., part of, being lot A in the southeast part of said township, according to a survey and plan of said township made by E. Hanson, in 1893, and recorded in the Aroos- took County Registry of Deeds, northern registry district. Said lot is reputed to be owned by Joseph Geurette and contains six- teen acres, more or less	Fourteen cents	14	
т.	NO. 17, R. 5, W. E. L. S., part of, being lot B in the southeast part of said township. according to a survey and plan of said township made by E. Hanson, in 1893, and recorded in the Aroos- took County Registry of Deeds, northern registry district. Said lot is reputed to be owned by Charles Bouchard and contains seventeen acres, more or less	Fifteen cents	15	

OXBOW PLANTATION, (formerly T. No. 9, R. 6, W. E. L. S.), according to a survey and plan made by Cunningham & Barker in 1839 and recorded in the Aroostook County Registry of Deeds, plan book 5, page 25, said plantation containing twenty thou- sand acres, more or less		2 10 0 0	
T. NO. 10, R. 6, W. E. L. S., part of, being the north half of said township, in common and undivided, according to a survey and plan of said north half township made and returned to the Land Office of the State of Maine by William Dwelley, Jr., in 1349. Said north half is reputed to be owned by D. Pingree, et als, and contains, exclusive of Public Lot, eleven thousand forty acres, more or less		132 48	
T. NO. 10, R. 6, W. E. L. S., part of, being the south half of said township, in common and undivided, according to a survey and plan of said south half township made and returned to the Land Office of the State of Maine by William Dwelley, Jr., in 1849, Said south half is reputed to be owned by the S. H. Blake estate and contains, exclusive of Public Lot, eleven thousand forty acres, more or less	•	99 36	HOUSE-
GARFIELD PLANTATION, (formerly T. No. 11, R. 6, W. E. L. S.), according to a survey and plan of said plantation made and returned to the Land Office of the State of Maine by J. & J. C. Norris, in 1826, said plantation containing twenty-one thousand five hundred forty-four acres, more or less	Two hundred ninety dollars and eighty-four cents	290 84	-No. 676.
NASHVILLE PLANTATION, (formerly T. No. 12, R. 6, W. E. L. S.), according to a survey and plan of said plantation made and returned to the Land Office of the State of Maine by J. & J. C. Norris, in 1326, said plantation containing twenty-two thousand forty acres, more or less		297 54	
T. NO. 14, R. 6, W. E. L. S., in common and undivided, according to a survey and plan of said township made and returned to the Land Office of the State of Maine by J. & J. C. Norris, in 1826. Said township is reputed to be owned by Louise J. Sawyer, et als, and contains, exclusive of Public Lot, twenty-two thousand eighty acres, more or less		26 4 96	
		-	

.

\$

.

Townships.	Tax.		
T. NO. 15, R. 6, W. E. L. S., part of, being the east half of said township, in common and undivided, according to a survey and plan of said township made and returned to the Land Office of the State of Maine by J. & J. C. Norris, in 1826. Said east half is reputed to be owned by the E. G. Dunn estate, et als, and contains, exclusive of Public Lot, eleven thousand twenty acres, more or less	One hundred thirty-two dollars and twenty-four cents	132 24	
T. NO. 15, R. 6, W. E. L. S., part of, being the west half of said township, in common and undivided, with the exception of cer- tain settlers' lots surveyed by Zebulon Bradley in 1844, accord- ing to a survey and plan of said township made and returned to the Land Office of the State of Maine by J. & J. C. Norris, in 1826. Said west half is reputed to be owned by William C. Donnell, et als, and contains, exclusive of Public Lot, nine thou- sand three hundred eighty acres, more or less	One hundred twelve dollars and fifty-six cents	112 56	HOUSE-
T. NO. 15, R. 6, W. E. L. S., part of, being lot 1 in the west half of said township, according to a survey and plan of said town- ship by Zebulon Bradley, in 1844. Said lot contains one hun- dred six acres, more or less	One dollar and twenty-seven cents	1 27	-140. 070.
T. NO. 15, R. 6, W. E. L. S., part of, being lot 2 in the west half of said township, according to a survey and plan of said town- ship made and returned to the Land Office of the State of Maine by Zebulon Bradley, in 1844. Said lot contains ninety- four acres, more or less	One dollar and thirteen cents	1 13	Ċ.
T. NO. 15, R. 6, W. E. L. S., part of, being lot 3 in the west half of said township, according to a survey and plan of said town- ship made and returned to the Land Office of the State of Maine by Zebulon Bradley, in 1844. Said lot contains ninety acres, more or less	One dollar and eight cents	1 08	
T. NO. 15, R. 6, W. E. L. S., part of, being lot 4 in the west half of said township, according to a survey and plan of said town- ship made and returned to the Land Office of the State of Maine by Zebulon Bradley, in 1844. Said lot contains one hun- dred eight acres, more or less.	One dollar and thirty cents	1 30	

T. NO. 15, R. 6, W. E. L. S., part of, being lot 5 in the west half of said township, according to a survey and plan of said town- ship made and returned to the Land Office of the State of Maine by Zebulon Bradley, in 1844. Said lot contains one hun- dred seven acres, more or less.		1 28	·
T. NO. 15, R. 6, W. E. L. S., part of, being lot 6 in the west half of said township, according to a survey and plan of said town- ship made and returned to the Land Office of the State of Maine by Zebulon Bradley, in 1844. Said lot contains eighty acres, more or less		9 6	
T. NO. 15, R. 6, W. E. L. S., part of, being lot 7 in the west half of said township, according to a survey and plan of said town- ship made and returned to the Land Office of the State of Maine by Zebulon Bradley, in 1844. Said lot contains ninety- two acres, more or less.		1 10	
T. NO. 15, R. 6, W. E. L. S., part of, being lot 8 in the west half of said township, according to a survey and plan of said town- ship made and returned to the Land Office of the State of Maine by Zebulon Bradley, in 1844. Said lot contains fifty- seven acres, more or less.		けつ つつ 68	HOLIEF
T. NO. 15, R. 6, W. E. L. S., part of, being lot 9 in the west part of said township, according to a survey and plan of said town- ship made and returned to the Land Office of the State of Maine by Zebulon Bradley, in 1844. Said lot contains one hun- dred seven acres, more or less.			
T. NO. 15, R. 6, W. E. L. S., part of, being lot 10 in the west part of said township, according to a survey and plan of said town- ship made and returned to the Land Office of the State of Maine by Zebulon Bradley, in 1844. Said lot contains ninety- four acres, more or less-	One dollar and thirteen cents	1 13	
T. NO. 15. R. 6. W. E. L. S., part of, being lot 13 in the west half of said township, according to a survey and plan of said town- ship made and returned to the Land Office of the State of Maine by Zebulon Bradley, in 1844. Said lot contains one hun- dred three acres, more or less	One dollar and twenty-four cents	1 24	
T. NO. 15, R. 6, W. E. L. S., part of, being lot 15 in the west part of said township, according to a survey and plan of said town- ship made and returned to the Land Office of the State of Maine by Zebulon Bradley, in 1844. Said lot contains ninety acres, more or less	One dollar and eight cents	1 03 5	

· · · · · ·

Townships.	Tax.		
T. NO. 15, R. 6, W. E. L. S., part of, being lot 17 in the west part of said township, according to a survey and plan of said town- ship made and returned to the Land Office of the State of Maine by Zebulon Bradley in 1844. Said lot contains one hun- dred twelve acres, more or less	One dollar and thirty-four cents	1 34	
T. NO. 15, R. 6, W. E. L. S., part of, being lot 19, in the west part of said township, according to a survey and plan of said town- ship made and returned to the Land Office of the State of Maine by Zebulon Bradley, in 1844. Said lot contains seventy- two acres, more or less.	Eighty-six cents	86	HOUSE
T. NO. 15, R. 6, W. E. L. S., part of, being lot 21, in the west half of said township, according to a survey and plan of said town- ship made and returned to the Land Office of the State of Maine by Zebulon Bradley, in 1844. Said lot contains thirty-two acres, more or less	Thirty-eight cents	3 3	-No.
T. NO. 15, R. 6, W. E. L. S., part of, being lot 23, in the west part of said township, according to a survey and plan of said town- ship made and returned to the Land Office of the State of Maine by Zebulon Bradley, in 1844. Said lot contains one hun- dred acres, more or less-	One dollar and twenty cents	1 20	676.
T. NO. 15, R. 6, W. E. L. S., part of, being lot 24, in the west half of said township, according to a survey and plan of said town- ship made and returned to the Land Office of the State of Maine by Zebulon Bradley, in 1844. Said lot contains ninety- eight acres, more or less.	One dollar and eighteen cents	1 18	
T. NO. 15, R. 6, W. E. L. S., part of, being lot 25, in the west half of said township, according to a survey and plan of said town- ship made and returned to the Land Office of the State of Maine by Zebulon Bradley, in 1844. Said lot contains ninety- eight acres, more or less.	One dollar and eighteen cents	1 18	

46

	to a survey and plan of said township made and returned to the Land Office of the State of Maine by J. & J. C. Norris, in 1826. Said township is reputed to be owned by D. Pingree, et als, and contains, exclusive of Public Lot, twenty-two thousand eighty acres, more or less	One hundred thirty-two dollars and forty-eight cents	132 48	
т.	NO. 9 ,R. 7, W. E. L. S., in common and undivided, according to a survey and plan of said township made and returned to the Land Office of the State of Maine by J. & J. C. Norris, in 1826. Said township is reputed to be owned by David Pingree, et als, and contains, exclusive of Public Lot, twenty-two thou- sand eighty acres, more or less	Two hundred ninety-eight dollars and eight cents	29 8 08	
T.	NO. 10, R. 7, W. E. L. S., in common and undivided, according to a survey and plan of said township made and returned to the Land Office of the State of Maine by J. & J. C. Norris, in 1826. Said township is reputed to be owned by David Pingree, et als, and contains, exclusive of Public Lot, twenty-two thou- sand forty acres, more or less	Two hundred ninety-seven dollars and fifty-four cents	297 54	HOUSE
т.	NO. 11, R. 7, W. E. L. S., part of, being the east half of said township, in common and undivided, according to a survey and plan of said township made and returned to the Land Office of the State of Maine by J. & J. C. Norris, in 1826. Said east half is reputed to be owned by the Bradley Land & Lumber Co., et als, and contains, exclusive of Public Lot, eleven thousand twenty acres, more or less	One hundred thirty-two dollars and twenty-four cents	132 21	E-No. 676.
т.	NO. 11, R. 7, W. E. L. S., part of, being the west half of said township, in common and undivided, according to a survey and plan of said township made and returned to the Land Office of the State of Maine by J. &. J. C. Norris, in 1826. Said west half is reputed to be owned by David Pingree, et als, and contains, exclusive of Public Lot, eleven thousand twenty acres, more or less	One hundred thirty-two dollars and twenty-four cents	132 24	
т.	NO. 12, R. 7, W. E. L. S., in common and undivided, according to a survey and plan of said township made and returned to the Land Office of the State of Maine by J. & J. C. Norris, in 1826. Said township is reputed to be owned by E. G. Dunn, Jr., et als, and contains, exclusive of Public Lot, twenty-two thou- sand forty acres, more or less	Two bundred sixty-four dollars and forty-eight cents	264 48	

.

.

Townships.	Tax.		
T. NO. 13, R. 7, W. E. L. S., part of, being all the pine and spruce timber which was standing on said township on December 3, 1850, and now remaining. Said pine and spruce timber is re- puted to be owned by Louise J. Sawyer	Eighty-two dollars and sixty-five cents	82 65	
T. NO. 13, R. 7, W. E. L. S., in common and undivided, being the soil of said township, according to a survey and plan made and returned to the Land Office of the State of Maine by J. & J. C. Norris, in 1826, and also all the growth on said township, except the pine and spruce timber which was standing thereon Decem- ber 3, 1850, and now remaining. Said soil and other growth is reputed to be owned by F. A. Powers, et als, and contains, ex- clusive of Public Lot, twenty-two thousand forty acres, more or less	One hundred eighty-one dollars and eighty-three cents	181 83	HOUSE
T. NO. 14, R. 7, W. E. L. S., part of, in common and undivided, being the south half and the northeast quarter of said township, according to a survey and plan of said township made and re- turned to the Land Office of the State of Maine by J. & J. C. Norris, in 1828. Said three-quarters is reputed to be owned by J. P. Bass, et als, and contains, exclusive of Public Lot, sixteen thousand five hundred acres, more or less	Two hundred twenty-two dollars and seventy-five cents	222 75	-No. 676.
T. NO. 14, R. 7, W. E. L. S., part of, in common and undivided, being the northwest quarter of said township, according to a survey and plan of said township made and returned to the Land Office of the State of Maine by J. & J. C. Norris, in 1826. Said quarter is reputed to be owned by the Jenness Land Co., et als, and contains, exclusive of Public Lot, five thousand five hundred forty acres, more or less.	One hundred thirty-four dollars and seventy-nine cents	13 4 79	
HILL PLANTATION, (formerly T. No. 15, R. 7, W. E. L. S.), according to a survey and plan of said township made by F. G. Quincy in 1896, containing twenty-two thousand eighty acres, more or less	Two hundred sixty-four dollars and ninety-six cents	264 96	

 T. NO. 9, R. 8, W. E. L. S., in common and undivided, according to a survey and plan of said township made and returned to the Land Office of the State of Maine by Isaac S. Small, in 1848, Said township is reputed to be owned by D. Pingree, et als, and contains, exclusive of Public Lot, twenty-one thousand six hundred ninety-two acres, more or less. 		260-30	
T. NO. 10, R. 8, W. E. L. S., in common and undivided, according to a survey and plan of said township made and returned to the Land Office of the State of Maine by Isaac S. Small, in 1848. Said township is reputed to be owned by S. H. Blake estate, et als, and contains, exclusive of Public Lot, twenty-two thousand six hundred sixteen acres, more or less		271 3)	
T. NO. 11, R. 8, W. E. L. S., in common and undivided, according to a survey and plan of said township made and returned to the Land Office of the State of Maine by Isaac S. Small, in 1848. Said township is reputed to be owned by D. Pingree, et als, and contains, exclusive of Public Lot, twenty-two thousand five hundred sixty acres, more or less		270 72	HOUSE-
T. NO. 12, R. 8, W. E. L. S., in common and undivided, according to a survey and plan of said township made and returned to the Land Office of the State of Maine by Isaac S. Small, in 1848. Said township is reputed to be owned by the William B. Hay- ford estate, et als, and contains, exclusive of Public Lot, twenty- two thousand six hundred seventy-nine acres, more or less		272 15	–No. 675.
T. NO. 13, R. 8, W. E. L. S., in common and undivided, according to a survey and plan of said township made and returned to the Land Office of the State of Maine by Isaac S. Small, in 1848. Said township is reputed to be owned by D. Pingree, et als, and contains, exclusive of Public Lot, twenty-two thousand five hun- dred eighty-two acres, more or less		251 05	
T. NO. 14, R. 8, W. E. L. S., in common and undivided, according to a survey and plan of said township made and returned to the Land Office of the State of Maine by Isaac S. Small, in 1848. Said township is reputed to be owned by the Jenness Land Co., et als, and contains, exclusive of Public Lot, twenty-two thou- sand thirty-four acres, more or less		264 41	
	1		•

· · ·

Townships.	. Tax.		
T. NO. 15, R. 8, W. E. L. S., part of, being the north half of said township, in common and undivided, according to a survey and plan of said township made and returned to the Land Office of the State of Maine by Isaac S. Small, in 1848. Said north half is reputed to be owned by J. P. Bass, et als, and contains, exclu- sive of l'ublic Lot, ten thousand four hundred eighteen acres, more or less	One hundred one dollars and fifty-eight cents	101 58	
T. NO. 15, R. 8, W. E. L. S., part of, being the south half of said township, in common and undivided, according to a survey and plan of said township made and returned to the Land Office of the State of Maine by Isaac S. Small, in 1848. Said south half is reputed to be owned by the estate of Geo. and Heirs of I. Stet- son and contains, exclusive of Public Lot, ten thousand four hundred eighteen acres, more or less.	One hundred one dollars and fifty-eight cents	101 58	HOUSE-
T. NO. 16, R. 8, W. E. L. S., in common and undivided, according to a survey and plan of said township made and returned to the Land Office of the State of Maine by Isaac S. Small, et al, in 1848. Said township is reputed to be owned by the William B. Hayford estate, et als, and contains, exclusive of Public Lot, twenty-two thousand four hundred forty-seven acres, more or less	Two hundred eighteen dollars and eighty-six cents	21 3 86	-No. 676.
-T. NO. 11, R. 9, W. E. L. S., according to a survey and plan of said township made and returned to the Land Office of the State of Maine by Small & Barker, in 1848. Said township is reputed to be owned by S. H. Blake estate, et als, in common and un- divided, and contains, exclusive of Public Lot, twenty-three thousand sixty-six acres, more or less	Two hundred forty-two dollars and nineteen cents	242 19	
T. NO. 12, R.'9, W. E. L. S., in common and undivided, according to a survey and plan of said township made and returned to the Land Office of the State of Maine by Small & Barker, in 1848. Said township is reputed to be owned by D. Pingree, et als, and contains, exclusive of Public Lot, twenty-two thousand six hun- dred two acres, more or less	Two hundred fifty-four dollars and twenty-seven cents	254 27	

50

T. NO. 13, R. 9, W. E. L. S., in common an to a survey and plan of said township the Land Office of the State of Maine by \$ Said township is reputed to be owned by contains, exclusive of Public Lot, twenty- dred twenty-three acres, more or less	made and returned to Small & Barker, in 1848. D. Pingree, et als, and two thousand one hun-	8
T. NO. 14, R. 9, W. E. L. S., in common an to a survey and plan of said township the Land Office of the State of Maine by S Said township is reputed to be owned by contains, exclusive of Public Lot, twen hundred sixty-four acres, more or less	made and returned to Small & Barker, in 1848. D. Pingree, et als, and ty-one thousand seven	8
T. NO. 15, R. 9, W. E. L. S., in common an to a survey and plan of said township the Land Office of the State of Maine by S Said township is reputed to be owned by contains, exclusive of Public Lot, twent dred sixty-seven acres, more or less	made and returned to Small & Barker, in 1848. D. Pingree, et als, and by thousand nine hun-	0
T. NO. 16, R. 9, W. E. L. S., in common an- to a survey and plan of said township the Land Office of the State of Maine by Said township is reputed to be owned by contains, exclusive of Public Lot, twen hundred forty acres, more or less	made and returned to Isaac S. Small, in 1848. D. Pingree, et als, and ty-two thousand three	
T. NO. 11, R. 10, W. E. L. S., in common an to a survey and plan of said township the Land Office of the State of Maine by S Said township is reputed to be owned b estate, et als, and contains, exclusive of I thousand one hundred fifty-five acres, mo	made and returned to Small & Barker, in 1848. Dy the Henry F. Eaton Public Lot, twenty-four	3
T. NO. 12, R. 10, W. E. L. S., in common an to a survey and plan of said township the Land Office of the State of Maine by S Said township is reputed to be owned by et als, and contains, exclusive of Public J sand six hundred thirty-two acres, more of	Small & Barker, in 1848. the E. G. Dunn estate, Lot, twenty-three thou-	4

Townships.	Tax.		
T. NO. 13, R. 10, W. E. L. S., in common and undivided, according to a survey and plan of said township made and returned to the Land Office of the State of Maine by Small & Barker, in 1848. Said township is reputed to be owned by the Henry F. Eaton estate, et als, and contains, exclusive of Public Lot, twenty- two thousand nine hundred ninety-four acres, more or less	Two hundred six dollars and ninety-five cents	206-95	
T. NO. 14, R. 10, W. E. L. S., in common and undivided, according to a survey and plan of said township made and returned to the Land Office of the State of Maine by Isaac S. Small. in 1848. Said township is reputed to be owned by the Wm. B. Hayford estate, et als, and contains, exclusive of Public Lot, twenty-two thousand six hundred thirty-four acres, more or less	Two hundred three dollars and seventy-one cents	203 71	HOUSE
T. NO. 15, R. 10, W. E. L. S., in common and undivided, according to a survey and plan of said township made and returned to the Land Office of the State of Maine by Isaac S. Small, in 1848. Said township is reputed to be owned by D. Pingree, et als, and contains, exclusive of Public Lot, twenty-two thousand two hun- dred five acres, more or less.	One hundred eighty-three dollars and nineteen cents	183-19	SE—No. 676.
ALLEGASH PLANTATION, part of, being that part of said plantation formerly comprised in T. No. 16, R. 10, W. E. L. S., according to a survey and plan of said township made by Isaac S. Small, in 1845. Said part of said plantation contains nineteen thousand nine hundred fifty-five acres, more or less	One hundred forty-nine dollars and sixty-six cents	149 63	76.
ALLEGASH PLANTATION, part of, being that part of said plantation formerly comprised in T. No. 17, R. 10, W. E. L. S., according to a survey and plan of said township made by Isaac S. Small, in 1845. Said part of said plantation contains twelve thousand three hundred twenty acres, more or less	Ninety-two dollars and forty cents	92 40	
ALLEGASH PLANTATION, part of, being that part of said plantation formerly comprised in T. No. 16, R. 11, W. E. L. S., according to a survey and plan of said township made by Isaac S. Small, in 1845. Said part of said plantation contains twenty- one thousand five hundred seventy-one acres, more or less	One hundred forty-five dollars and vixty-one cents	145 61	

•

-

š

ALLEGASH PLANTATION, part of, being that part of said plantation formerly comprised in T. No. 17, R. 11, W. E. L. S., according to a survey and plan of said township made by Isaac S. Small, in 1845. Said part of said plantation contains twenty- one thousand eight hundred seventy-six acres, more or less	One hundred sixty-four dollars and seven cents	164 07	
T. NO. 18, R. 10, W. E. L. S., in common and undivided, according to a survey and plan of said township made by Small & Barker in 1845. Said township is reputed to be owned by D. Pingree, et als, and contains, exclusive of Public Lot, twenty-two thou- sand six hundred fifteen acres, more or less	Two hundred three dollars and fifty-four cents	203 54	
T. NO. 11, R. 11, W. E. L. S., in common and undivided, according to a survey and plan made and returned to the Land Office of the State of Maine by Noah Barker, in 1847. Said township is reputed to be owned by the American Realty Co., et als, and contains, exclusive of i'ublic Lot, twenty-two thousand eighty- nine acres, more or less	Two hundred forty-eight dollars and fifty cents	248 50	HOUSE
T. NO. 12, R. 11, W. E. L. S., in common and undivided, according to a survey and plan of said township made and returned to the Land Office of the State of Maine by Noah Barker, in 1847. Said township is reputed to be owned by the S. F. Hersey estate, et als, and contains, exclusive of Public Lot, twenty-two thousand two hundred sixty-eight acres, more or less	- Two hundred thirty-three dollars and eighty-one cents	233 81	SE—No. 676.
T. NO. 13, R. 11, W. E. L. S., in common and undivided, according to a survey and plan of said township made and returned to the Land Office of the State of Maine by Noah Barker, in 1847. Said township is reputed to be owned by the S. F. Hersey estate, et als, and contains, exclusive of Public Lot, twenty-two thousand two hundred fifty-six acres, more or less	Two hundred dollars and thirty cents	200-30	ġ
T. NO. 14, R. 11, W. E. L. S., part of, being the north half of said township, in common and undivided, according to a survey and plan of said township made and returned to the Land Office of the State of Maine by Small & Barker, in 1848. Said north one- half is reputed to be owned by D. Pingree, et als, and contains, exclusive of Public Lot, eleven thousand two hundred fifty-six acres, more or less.	One hundred one dollars and thirty cents	101 80	
acres, more or less	One hundred one dollars and thirty cents	1 01 3 0	

٠

.

.

Townships.	Tax.		
T. NO. 14, R. 11, W. E. L. S., part of, being the south half of said township, in common and undivided, according to a survey and plan of said township made and returned to the Land Office of the State of Maine by Small & Barker, in 1848. Said south half is reputed to be owned by D. Pingree, et als, and contains, ex- clusive of Public Lot, eleven thousand two hundred fifty-six acres, more or less	One hundred one dollars and thirty-one cents	101 31	
T. NO. 15, R. 11, W. E. L. S., part of, being the north half of said township, in common and undivided, according to a survey and plan of said township made and returned to the Land Office of the State of Maine by Isaac S. Small, et al, in 1848. Said north half is reputed to be owned by D. Pingree, et als, and contains, exclusive of Public Lot, ten thousand nine hundred forty-seven acres, more or less.	Ninety dollars and thirty-one cents	90 3t	HOUSE
T. NO. 15. R. 11, W. E. L. S., part of, being the south half of said township, in common and undivided, with the exception of 695 acres granted by the State of Maine to the Allegash Dam Co. under Chapter 448 of the Frivate Laws of 1851, according to a survey and plan of said township made and returned to the Land Office of the State of Maine by Isaac S. Small, et al, in 1848. Said south half is reputed to be owned by T. U. Coe, et als, and contains, exclusive of Public Lot, ten thousand two hupdred fifty-two acres, more or less	Eighty-four dollars and fifty-eight cents	84 58	No. 676.
T. NO. 15, R. 11, W. E. L. S., part of, being section Letter A, in the south half of said township, containing 695 acres and being the same tract of land that was granted by the State of Maine to the Allegash Dam Co. under Chapter 448 of the Private Laws of 1851, according to a survey and plan of said section made and returned to the Land Office of the State of Maine by John S. Webber, in 1849, and recorded in plan book 3 B, at page 33. Said section is reputed to be owned by the Maine Central Railroad Co. and contains six hundred ninety-five acres, more or less	Eight dollars and thirty-four cents	8 34	

•

ъ 4

*

T. NO. 18, R. 11, W. F. L. S., in common and undivided according to a surrey and plan of said township made and returned to the Land Office of the State of Maine by Small & Barker, in 1845. Said township is reputed to be owned by D. Pingree, et als, and contains, exclusive of Public Lot, twenty-two thousand one hun- dred thirty-nine acres, more or less	199 23
T. NO. 19. R. 11, W. E. L. S., in common and undivided, according to a survey and plan of said township made and returned to the Land Office of the State of Maine by Small & Barker, in 1845, Said township is reputed to be owned by D. Pingree, et als, and contains, exclusive of Public Lot, twenty-six thousand four hun- dred thirty-three acres, more or less	2'8 07
T. NO. 11, R. 12. W. E. L. S., in common and undivided, according to a survey and plan of said township made and returned to the Land Office of the State of Maine by Noah Barker, in 1847. Said township is reputed to be owned by the American Realty Co., et als. and contains. exclusive of Public Lot, twenty-two thou- sand two hundred fifteen acres, more or less	HOUSE 233 36 月 233 36
T. NO. 12, R. 12, W. E. L. S., in common and undivided, according to a survey and plan of said township made and returned to the Land Office of the State of Maine by Noah Barker, in 1847. Said township is reputed to be owned by the S. F. Hersey estate, et als, and contains, exclusive of Public Lot, twenty-two thousand two hundred ninety-eight acres, more or less	Wo. 676.
T. NO. 13. R. 12. W. B. L. S., in common and undivided, according to a survey and plan of said township made and returned to the Land Office of the State of Maine by Noah Barker, in 1847. Said township is reputed to be owned by the S. P. Strickland estate, et als, and contains, exclusive of Public Lot, twenty-two thou- sand two hundred fifty acres, more or less.	200 27.
T. NO. 14. R. 12. W. E. L. S., in common and undivided, according to a survey and plan of said township made and returned to the Land Office of the State of Maine by Small & Barker, in 1848. Said township is reputed to be owned by the Jenness Land Co., et als, and contains, exclusive of Public Lot, twenty-two thou- sand one hundred eighty-two acres, more or less	232-91

ភ និ

.

.

Townships.	Tax.	
T. NO. 15, R. 12, W. E. L. S., in common and undivided, according to a survey and plan of said township made and returned to the Land Office of the State of Maine by Small & Barker, in 1843. Said township is reputed to be owned by D. Pingree, et als, and contains, exclusive of Public Lot, twenty-one thousand four hun- dred eighty-four acres, more or less.	One hundred ninety-three dollars and thirty-six cents	• 193 36
T. NO. 16, R. 12, W. E. L. S., in common and undivided, according to a survey and plan of said township made and returned to the Land Office of the State of Maine by Small & Barker, in 1845. Said township is reputed to be owned by D. Pingree, et als, and contains, exclusive of Public Lot, twenty-one thousand nine hun- dred seventeen acres, more or less	Two hundred seven dollars and ninety-four cents	207 94
T. NO. 17, R. 12, W. E. L. S., in common and undivided, according to a survey and plan of said township made and returned to the Land Office of the State of Maine by Small & Barker, in 1845. Said township is reputed to be owned by D. Pingree, et als, and contains, exclusive of Public Lot, twenty-two thousand thirty- seven acres, more or less	One hundred ninety-eight dollars and thirty-three cents	19 3 3 3
T. NO. 18, R. 12, W. E. L. S., part of, being the northeast quarter, in common and undivided, according to a survey and plan of said township made and returned to the Land Office of the State of Maine by Small & Barker, in 1845. Said quarter is reputed to be owned by D. Pingree, et als, and contains, exclusive of Public Lot, five thousand six hundred fifty-eight acres, more or less	Fifty dollars and ninety-two cents	50 92
T. NO. 18, R. 12, W. E. L. S., part of, being the southeast quarter, according to a survey and plan of said township made and re- turned to the Land Office of the State of Maine by Small & Barker, in 1845. Said quarter is reputed to be owned by the Isaac M. Bragg estate and contains, exclusive of Public Lot, five thousand six hundred fifty-eight acres, more or less	Fifty dollars and ninety-two cents	50 92

T. NO. 18, R. 12, W. E. L. S., part of, being the west half of said township, in common and undivided, according to a survey and plan of said township made and returned to the Land Office of the State of Maine by Small & Barker, in 1845. Said west half township is reputed to be owned by D. Pingree, et als, and con- tains, exclusive of Public Lot, ten thousand eight hundred six- teen acres, more or less.		97 34	
T. NO. 19, R. 12, W. E. L. S., according to a survey and plan of said township made and returned to the Land Office of the State of Maine by Small & Barker, in 1845. Said township is reputed to be owned by W. W. Thomas, Jr., and contains, exclusive of Public Lot, twenty-five thousand eight hundred thirty-three acres, more or less	'Two hundred thirty-two dollars and fifty cents	232 50	
T. NO. 20, RANGES 11 AND 12, W. E. L. S., in common and un- divided, according to a survey and plan of said township made and returned to the Land Office of the State of Maine by Small & Barker, in 1845. Said township is reputed to be owned by David Pingree, et als, and contains, exclusive of Public Lot, thirty-four thousand nine hundred thirty-eight acres, more or less	Three hundred fourteen dollars and forty-four cents	· 314 44	HOUSE-
T. NO. 11, R. 13, W. E. L. S., in common and undivided, according to a survey and plan of said township made and returned to the Land Office of the State of Maine by Noah Barker, in 1847. Said township is reputed to be owned by the American Realty Co., et als, and contains, exclusive of Public Lot, twenty-two thousand two hundred eighteen acres, more or less	Two hundred thirty-three dollars and twenty-nine cents	233 29	–No. 676.
T. NO. 12, R. 13, W. E. L. S., in common and undivided, according to a survey and plan of said township made and returned to the Land Office of the State of Maine by Noah Barker, in 1847. Said township is reputed to be owned by the Harriet S. Gris- wold estate, et als, and contains, exclusive of Public Lot, twenty- two thousand one hundred thirty-seven acres, more or less	Two hundred fifteen dollars and eighty-four cents	215 84	
T. NO. 13, R. 13, W. E. L. S., in common and undivided, according to a survey and plan of said township made and returned to the Land Office of the State of Maine by Noah Barker, in 1847. Said township is reputed to be owned by the Harriet S. Gris- wold estate, et als, and contains, exclusive of Public Lot, twenty- two thousand two hundred twenty-six acres, more or less	Two hundred thirty-three dollars and thirty-seven cents	233 37	

•

Townships.	Tax.		
T. NO. 14. R. 13, W. E. L. S., in common and undivided, according to a survey and plan of said township made and returned to the Land Office of the State of Maine by Small & Barker, in 1845. Said township is reputed to be owned by D. Pingree, et als, and contains, exclusive of Public Lot, twenty-two thousand ninety- six acres, more or less	One hundred ninety-eight dollars and eighty-six cents	198 86	
T. NO. 15, R. 13, W. E. L. S., in common and undivided, according to a survey and plan of said township made and returned to the Land Office of the State of Maine by Isaac S. Small, in 1845. Said township is reputed to be owned by D. Pingree, et als, and contains, exclusive of Public Lot, twenty-two thousand acres, more or less	One hundred ninety-eight dollars	1 98 0 0	HOUSE-
T. NO. 16, R. 13, W. E. L. S., in common and undivided, according to a survey and plan of said township made and returned to the Land Office of the State of Maine by Small & Barker, in 1845. Said township is reputed to be owned by D. Pingree, et als, and contains, exclusive of Public Lot, twenty-two thousand thirty- eight acres, more or less.	One hundred ninety-eight dollars and thirty-four cents	198-34	-No. 676.
T. NO. 17, R. 13, W. E. L. S., in common and undivided, according to a survey and plan of said township made and returned to the Land Office of the State of Maine by Small & Barker, in 1845. Said township is reputed to be owned by D. Pingree, et als, and contains, exclusive of Public Lot, twenty-two thousand two hun- dred ninety-nine acres, more or less	One hundred eighty-three dollars and ninety-seven cents	183 97	
T. NO. 18, R. 13, W. E. L. S., in common and undivided, according to a survey and plan of said township made and returned to the Land Office of the State of Maine by Small & Barker, in 1845. Said township is reputed to be owned by D. Pingree, et als, and contains, exclusive of Public Lot, twenty thousand fifty-one acres, more or less	One hundred sixty-five dollars and forty-two cents	165 42	

•

T. NO. 11, R. 14, W. E. L. S., in common and undivided, according to a survey and plan of said township made and returned to the Land Office of the State of Maine by Small & Barker, in 1848. Said township is reputed to be owned by T. U. Coe, et als, and contains, exclusive of Public Lot, twenty-one thousand nine hundred eighty-nine acres, more or less	230 80	
T. NO. 12, R. 14, W. E. L. S., part of, being the east half of said township, in common and undivided, according to a survey and plan of said township made and returned to the Land Office of the State of Maine by Small & Barker, in 1384. Said east half is reputed to be owned by E. & I. K. Stetson, et als, and contains, exclusive of Public Lot, eleven thousand one hundred eleven acres, more or less	90 90	
T. NO. 12, R. 14, W. E. L. S., part of, being the west half of said township, in common and undivided, according to a survey and plan of said township made and returned to the Land Office of the State of Maine b. Smull & Barkyr, in 1848. Said west half is reputed to be owned by D. Pingree, et als, and contains, ex- clusive of Public Lot, eleven thousand one hundred eleven acres, more or less	91 67	HOUSE-
T. NO. 13, R. 14, W. E. L. S., in common and undivided, according to a survey and plan of said township made and returned to the Land Office of the State of Maine by Small & Barker, in 1848. Said township is reputed to be owned by the E. G. Dunn estate, et als, and contains, exclusive of Public Lot, twenty-two thousand three hundred ninety-six acres, more or less	201 56	—No. 676.
T. NO. 14, R. 14, W. E. L. S., in common and undivided, according to a survey and plan of said township made and returned to the Land Office of the State of Maine by Small & Barker, in 1848. Said township is reputed to be owned by the E. G. Dunn estate, et als, and contains, exclusive of Public Lot, twenty-one thousand seven hundred fifty-one acres, more or less	uts 228-39	
T. NO. 15, R. 14, W. E. L. S., in common and undivided, according to a survey and plan of said township made and returned to the Land Office of the State of Maine by Small & Barker, in 1848. Said township is reputed to be owned by the E. G. Dunn estate, et als, and contains, exclusive of Public Lot, twenty-one thou- sand nine hundred forty-five acres, more or less One hundred ninety-seven dollars and fifty cents	197 50	رب ا

.

.

Townships.	Tax.		
T. NO. 16, R. 14, W. E. L. S., in common and undivided, according to a survey and plan of said township made and returned to the Land Office of the State of Maine by Small & Barker, in 1845. Said township is reputed to be owned by D. Pingree, et als, and contains, exclusive of Public Lot, twenty-eight thousand five hundred nineteen acres, more or less	Two hundred thirty-five dollars and twenty-eight cents	235 23	
T. NO. 17, R. 14, W. E. L. S., in common and undivided, according to a survey and plan of said township made and returned to the Land Office of the State of Maine by Small & Barger, in 1845. Said township is reputed to be owned by D. Pingree, et als, and contains, exclusive of Public Lot, thirteen thousand two hun- dred sixty-five acres, more or less	Ninety-nine dollars and forty-nine cents	99 4 9	HOUSE
T. NO. 11, R. 15, W. E. L. S., part of, being the east half of said township, in common and undivided, according to a survey and plan of said township made and returned to the Land Office of the State of Maine by Small & Barker, in 1848. Said half town- ship is reputed to be owned by the S. F. Hersey estate, et als, and contains, exclusive of Public Lot, eleven thousand thirty- six acres, more or less	Ninety-nine dollars and thirty-two cents	99-32	ξ—No. 676.
T. NO. 11, R. 15, W. E. L. S., part of, being the west half of said township, in common and undivided, according to a survey and plan of said township made and returned to the Land Office of the State of Maine by Small & Barker, in 1348. Said west half is reputed to be owned by D. Pingree, et als, and contains, ex- clusive of Public Lot, eleven thousand thirty-six acres, more or less	Nincty-nine dollars and thirty-two cents	99 3 2	
T. NO. 12, R. 15, W. E. L. S., in common and undivided, according to a survey and plan of said township made and returned to the Land Office of the State of Maine by Small & Barker, in 1848. Said township is reputed to be owned by D. Pingree, et als, and contains, exclusive of Public Lot, twenty-two thousand eighty- seven acres, more or less	One hundred sixty-five dollars and sixty-five cents	165 65	

	· · · · · · · · · · · · · · · · · · ·		
T. NO. 13, R. 15, W. E. L. S., in common and undivided, according to a survey and plan of said township made and returned to the Land Office of the State of Maine by Small & Barker, in 1848. Said township is reputed to be owned by T. U. Coe, et als and contains, exclusive of Public Lot, twenty-two thousand two hundred sixty acres, more or less.		200 34	-
T. NO. 14, R. 15, W. E. L. S., in common and undivided, according to a survey and plan of said township made and returned to the Land Office of the State of Maine by Small & Barker, in 1848 Said township is reputed to be owned by the William B. Hay ford estate, et als, and contains, exclusive of Public Lot, twenty one thousand three hundred twenty-three acres, more or less		191 91	
T. NO. 15, R. 15, W. E. L. S., in common and undivided, according to a survey and plan of said township made and returned to the Land Office of the State of Maine by Small & Barker, in 1848 Said township is reputed to be owned by D. Pingree, et als, and contains, exclusive of Public Lot, twenty-one thousand six hun dred fifteen acres, more or less		191 51	HOUSE
T. NO. 11, R. 16, W. E. L. S., part of, being the northeast quarter of said township, in common and undivided, according to a sur vey and plan of said township made and returned to the Land Office of the State of Maine by Small & Barker, in 1850. Said quarter is reputed to be owned by E. C. Burleigh, et als, and contains, exclusive of Public Lot, five thousand five hundred ten acres, more or less		41 33	SE—No. 676
T. NO. 11, R. 16, W. E. L. S., part of, being the northwest quarter of said township, in common and undivided, according to a sur vey and plan of said township made and returned to the Land Office of the State of Maine by Small & Barker, in 1850. Said quarter is reputed to be owned by William Engel, et als, and contains. exclusive of Public Lot, five thousand five hundred ten acres, more or less		4 1. 8 3	·
T. NO. 11, R. 16, W. E. L. S., part of, being the south half of said township, in common and undivided, according to a survey and plan of said township made and returned to the Land Office of the State of Maine by Small & Barker, in 1850. Said south half is reputed to be owned by the state of Charles V. Lord, et als and contains, exclusive of Public Lot, eleven thousand twenty			
acres, more or less	Eighty-two dollars and sixty-five cents	82 65	19

.

.

Townships.	Tax.		
T. NO. 12, R. 16, W. E. L. S., in common and undivided, according to a survey and plan of said township made and returned to the Land Office of the State of Maine by Small & Barker, in 1850. Said township is reputed to be owned by the Henry F. Eaton heirs, et als, and contains, exclusive of Public Lot, twenty-two thousand thirty-eight acres, more or less.		165-29	
T. NO. 13, R. 16, W. E. L. S., in common and undivided, according to a survey and plan of said township made and returned to the Land Office of the State of Maine by Small & Barker, in 1850. Said township is reputed to be owned by the heirs of Rufus Mansur, et als, and contains, exclusive of Public Lot, thirty thousand nine hundred twenty-eight acres, more or less	Two hundred seventy-eight dollars and thirty-five cents	278 35	HOUSE
T. NO. 14, R. 16, W. E. L. S., in common and undivided, according to a survey and plan of said township made and returned to the Land Office of the State of Maine by Small & Barker, in 1850. Said township is reputed to be owned by D. Pingree, et als, and contains, exclusive of Public Lot, fourteen thousand seven hun- dred forty-seven acres, more or less	One hundred ten dollars and sixty cents	110 60	E—No. 676
T. NO. 11, R. 17, W. E. L. S., part of, not including the Powers Gore, so called, in common and undivided, according to a survey and plan of said township made and returned to the Land Office of the State of Maine by Small & Barker, in 1850. Said township, with the exception noted, is reputed to be owned by John M. Oak, et als, and contains twenty-three thousand four hundred twenty-seven acres, more or less	One hundred seventy-five dollars and seventy cents	175 70	6.
T. NO. 11, R. 17, W. E. L. S., part of, known as the Powers Gore, in common and undivided, according to a survey and plan of said township made and returned to the Land Office of the State of Maine by Small & Barker, in 1850. Said gore is reputed to be owned by the American Realty Co., et als, and contains, exclusive of Public Lot, six thousand six hundred seventy-one acres, more or less.	Fifty dollars and three cents	50 03	

62

-

T. NO. 12, R. 17, W. E. L. S., in common and undivided, according to a survey and plan of said township made and returned to the Land Office of the State of Maine by Small & Barker, in 1850. Said township is reputed to be owned by the E. G. Dunn estate, et als, and contains. exclusive of Public Lot, twenty-two thou- sand nine hundred seventy acres, more or less	One hundred seventy-two dollars and twenty-eight cents	172 23
Totals	Twenty-seven thousand six hundred seventy-five dollars and twenty-six cents	\$27,675 26

•

٠

•

AROOSTOOK COUNTY PUBLIC LANDS.

Townships.	Tax.		
A, R. 2, W. E. L. S., Lots 47, 68 and 86	Four dollars and thirty-four cents	\$4 34	
A, R. 2, W. E. L. S., Lots 8 and 9	Two dollars and seventy-eight cents	2 78	
C, R. 2, W. E. L. S	Thirteen dollars and fifty cents	13 50	
D, R. 2, W. E. L. S.	Fourteen dollars and twenty-three cents	14 23	
No. 3, R. 3, W. E. L. S	Ten dollars and fifty cents	10 50	
No. 4, R. 3, W. E. L. S	Six dollars and five cents	6 05	
No. 7, R. 3, W. E. L. S.	Eleven dollars and fifty-two cents	11 52	
No. 8, R. 3, W. E. L. S	Twelve dollars and ninety-six cents	12 96	
No. 9, R. 3, W. E. L. S.	Thirteen dollars and fifty cents	13 50	
No. 10, R. 3, W. E. L. S	Eighteen dollars	18 00	
No. 17, R. 3, W. E. L. S	Eight dollars and twenty-five cents	8 25	
No. 1, R. 4, W. E. L. S	Twelve dollars and seventy-five cents	12 7 5	
No. 2, R. 4, W. E. L. S.	Eleven dollars and fifty-two cents	11 52	
No. 3, R. 4, W. E. L. S.	Twelve dollars	12 00	
No. 7, R. 4, W. E. L. S	Fifteen dollars	1 5 00	
No. 8, R. 4, W. E. L. S.	Eight dollars and twenty-five cents	8 25	
No. 9, R. 4, W. E. L. S.	Thirteen dollars and fifty cents	13 50	
No. 10, R. 4, W. E. L. S	Twelve dollars and thirty-eight cents	12 38	
No. 11, R. 4, W. E. L. S.	Seven dollars and fifty cents	7 59	

64

HOUSE-No. 676.

	1		
No. 16, R. 4, W. E. L. S.	Twelve dollars	12 00	
No. 17, R. 4, W. E. L. S.	Five dollars and sixty-three cents	5 63	
⁵⁷ No. 1, R. 5, W. E. L. S.	Ten dollars and eight cents	10 03	
No. 7, R. 5, W. E. L. S.	Eleven dollars and fifty-two cents	11 52	
No. 8, R. 5, W. E. L. S.	Twelve dollars	12 00	
No. 9, R. 5, W. E. L. S.	Seven dollars and fifty cents	7 50	
No. 13, R. 5, W. E. L. S	Eight dollars and sixty-four cents	8 61	
No. 14, R. 5, W. E. L. S	Twelve dollars	12 00	
No. 15, R. 5, W. E. L. S.	Twelve dollars	12 00	Н
No. 16, R. 5, W. E. L. S.	Five dollars and twenty-five cents	5 25	HOU
No. 17, R. 5, W. E. L. S	Four dollars and fifty cents	4 50	JSE
No. 10, R. 6, W. E. L. S	Eight dollars and sixty-four cents	8 61) i
No. 14, R. 6, W. E. L. S	Ten dollars and eight cents	10 08	No.
No. 15, R. 6, W. E. L. S.	Ten dollars and fifty cents	10 50	676.
No. 16 R. 6, W. E. L. S	Four dollars and fifty cents	4 50	6
No. 9, R. 7, W. E. L. S	Twelve dollars	12 00	
No. 10, R. 7, W. E. L. S.	Twelve dollars	12 00	
No. 11, R. 7, W. E. L. S	Ten dollars and fifty cents	10 50	
No. 12, R. 7, W. E. L. S	Ten dollars and fifty cents	10 50	
No. 13, R. 7, W. E. L. S	Ten dollars and fifty cents	10 50	
No. 14, R. 7, W. E. L. S	Twelve dollars	12 00	
No. 9, R. 8, W. E. L. S.	Ten dollars and fifty cents	10 50	
No. 10, R. 8, W. E. L. S.	Ten dollars and fifty cents	10 50	65

Townships. Tax. No. 11, R. 8, W. E. L. S. Ten dollars and fifty cents_____ 10 50 No. 12, R. 8, W. E. L. S. Ten dollars and fifty cents-----10 50 No. 13, R. 8, W. E. L. S. Nine dollars and seventy-five cents 9 75 No. 14, R. 8, W. E. L. S. Ten dollars and fifty cents_____ 10 50 No. 15, R. 8, W. E. L. S. Eight dollars and twenty-five cents_____ 8 25 No. 16, R. 8, W. E. L. S. Eight dollars and twenty-five cents_____ 8 25 No. 11, R. 9, W. E. L. S.-----Nine dollars_____ 9 00 No. 12. R. 9. W. E. L. S.-----Nine dollars and seventy-five cents 9 75 No. 13, R. 9, W. E. L. S. Nine dollars and seventy-five cents 9 75 No. 14, R. 9, W. E. L. S. Seven dollars and fifty cents 7 50 No. 15, R. 9, W. E. L. S. Seven dollars and fifty cents_____ 7 55 No. 16. R. 9. W. E. L. S. Eight dollars and twenty-five cents 8 25 No. 11, R. 10, W. E. L. S..... Ten dollars and fifty cents_____ 10 5.) No. 12, R. 10, W. E. L. S. Nine dollars 9 00 No. 13, R. 10, W. E. L. S. Seven dollars and fifty cents_____ 7 50 No. 14, R. 10, W. E. L. S. Seven dollars and fifty cents-----7 50 No. 15, R. 10, W. E. L. S. Six dollars and seventy-five cents 6 75 No. 18, R. 10, W. E. L. S. Seven dollars and fifty cents_____ 7 50 No. 11, R. 11, W. E. L. S. Nine dollars and seventy-five cents_____ 9 75

AROOSTOOK COUNTY PUBLIC LANDS-Continued.

66

HOUSE-N

Io. 67

No. 12, R. 11, W. E. L. S.	9 00
No. 13, R. 11, W. E. L. S.	Five dollars and sixty-three cents
No. 14, R. 11, W. E. L. S.	Seven dollars and fifty cents
No. 15, R. 11, W. E. L. S.	Six dollars and seventy-five cents 6 75
No. 18, R. 11, W. E. L. S.	Seven dollars and fifty cents
No. 19, R. 11, W. E. L. S.	Seven dollars and fifty-nine cents 7 59
No. 20, R. 11 & 12, W. E. L. S.	Nine dollars and thirty-eight cents 9 33
No. 11, R. 12, W. E. L. S	9 00
No. 12, R. 12, W. E. L. S	Seven dollars and fifty cents
No. 13, R. 12, W. E. L. S.	Seven dollars and fifty cents 7 5)
No. 14, R. 12, W. E. L. S.	
No. 15, R. 12, W. E. L. S	Seven dollars and fifty cents
No. 16, R. 12, W. E. L. S	Five dollars and twenty-five cents 5 25
No. 17, R. 12, W. E. L. S.	Seven dollars and fifty cents
No. 18, R. 12, W. E. L. S.	Seven dollars and fifty cents
No. 19, R. 12, W. E. L. S	Seven dollars and fifty cents
No. 11, R. 13, W. E. L. S	Nine dollars
No. 12, R. 13, W. E. L. S.	Eight dollars and twenty-five cents 8 25
No. 13, R. 13, W. E. L. S.	90)
No. 14, R. 13, W. E. L. S	Seven dollars and fifty cents 7 50
No. 15, R. 13, W. E. L. S.	Seven dollars and fifty cents
No. 16, R. 13, W. E. L. S.	Seven dollars and fifty cents
No. 17, R. 13, W. E. L. S.	6 75

Townships.	Tax.		
No. 18, R. 13, W. E. L. S.	Six dollars and seventy-five cents	6 75	
No. 11, R. 14, W. E. L. S	Nine dollars	9 6 0	
No. 12, R. 14, W. E. L. S.	Seven dollars and fifty cents	7 50	
No. 13, R. 14, W. E. L. S.	Seven dollars and fifty cents	7 50	ŗ
No. 14, R. 14, W. E. L. S	Nine dollars	9 00	ć
No. 15, R. 14, W. E. L. S.	Six dollars and ninety cents	6 90	7
No. 16, R. 14, W. E. L. S	Seven dollars and eighty-seven cents	7 87	
No. 17, R. 14, W. E. L. S	Five dollars and twenty-five cents	5 25	
No. 11, R. 15, W. E. L. S.	Seven dollars and fifty cents	7 50	
No. 12, R. 15, W. E. L. S	Six dollars	6 00	-
No. 13, R. 15, W. E. L. S	Seven dollars and fifty cents	7 50	
No. 14, R. 15, W. E. L. S	Seven dollars and fifty cents	7 50	
No. 15, R. 15, W. E. L. S	Seven dollars and fifty cents	7 50	
No. 11, R. 16, W. E. L. S	Six dollars	6 00	
No. 12, R. 16, W. E. L. S	Six dollars	6 00	
No. 13, R. 16, W. E. L. S	Nine dollars and thirty-seven cents	9 37	
No. 14, R. 16, W. E. L. S.	Five dollars and twenty-five cents	5 25	

AROOSTOOK COUNTY PUBLIC LANDS-Continued.

No. 11, R. 17, W. E. L. S	One dollar and thirty-eight cents	1 38
No. 12, R. 17, W. E. L. S.	Six dollars	6 00
Total	Nine hundred six dollars and seventy-two cents	\$906 72

Towns. Tax. Baldwin One thousand seventy-seven dollars and eighty-seven \$1.077 87 cents Bridgton _____ Four thousand three hundred nineteen dollars and 4.319 83 eighty-three cents Brunswick Eleven thousand four hundred six dollars and forty-five 11.406 45 cents _____ Cape Elizabeth Two thousand six hundred fifty-six dollars and eighty-2.656 85 five cents Caseo _____ Eight hundred fifty-one dollars and thirty-eight cents___ 851 33 Cumberland _____ Three thousand one dollars and sixty-one cents-----3.001 61 Falmouth _____ Three thousand nine hundred twenty-seven dollars and 3.927 83 eighty-three cents Freeport _____ Four thousand twenty-five dollars and thirty cents-----4,025 30 Gorham Four thousand five hundred fifty-nine dollars and thirty-4.559 36 six cents Gray _____ One thousand six hundred sixty-six dollars and eight 1.666 08 cents -----Harpswell Two thousand four hundred eighty dollars and fifty seven cents 2.480 57 Harrison One thousand three hundred fourteen dollars and eighty 1.314 84 four cents Eight hundred twenty-five dollars and ninety-eight cents Naples _____ 825 98 New Gloucester Three thousand eight hundred fifteen dollars and eighty-3.815 81 one cents Nine hundred eighty-four dollars and thirty-nine cents____ North Yarmouth 984 39 Seven hundred thirty-eight dollars and thirty-seven cents 738 37 Otisfield One hundred sixty-four thousand five hundred forty-Portland seven dollars and forty-nine cents..... 164.547 49 Pownal Seven hundred ninety-five dollars and sixty-four cents 795 64

CUMBERLAND COUNTY.

Scarborough Three thousand three hundred ninety-five dollars and fifty-one cents 3,39 Sebago Five hundred twenty-two dollars and thirty cents 52	15 51 12 30
Sebago Five hundred twenty-two dollars and thirty cents 52	2 30
South Portland Nine thousand one hundred seventy-two dollars and ten cents 9.173	2 10
Standish Two thousand two hundred twenty-three dollars and ninety-six cents 2,22	3 96
Westbrook Thirteen thousand six hundred seventy-one dollars and twenty cents 13.67	1 20
Windham Three thousand two hundred ninety-nine dollars and ninety-seven cents 3.299	
Yarmouth Four thousand four hundred sixty-four dollars and thirty-five cents 4.46	
Total 4,10 Two hundred fifty thousand four hundred eighty-seven dollars and nineteen cents \$250,157	

Towns.	Tax.	
Avon	Five hundred one dollars and eighteen cents	\$ 501 18
Carthage	Four hundred seventy-one dollars and forty-nine cents	471 49
Chesterville	Seven hundred sixty-three dollars and five cents	763 05
Eustis	Six hundred twenty-three dollars and fifty-nine cents	6 23 59
Farmington Frœman	Five thousand six hundred eighty-nine dollars and sev- enty-two cents	$5,689 \ 72 \ 304 \ 52$
Industry	Three hundred thirty-one dollars and sixty-six cents	331 66
Jay Kingfield Madrid	Five thousand two hundred twenty-six dollars and forty- five cents	5,226 45 1,120 48 267 34
New Sharon	One thousand one hundred seventy-seven dollars and thirty-nine cents Five hundred forty-five dollars and twenty-five cents	1,177 39 545 25
Phillips	One thousand eight hundred thirty-three dollars and twenty-three cents	1,833 23 2,000 54
Salem	One hundred eighty-eight dollars and eighty cents	188 80
Strong	Eight hundred forty-eight dollars and ninety-two cents	848 92

FRANKLIN COUNTY.

72

e

HOUSE—No. 676.

Weld Seven hundred thirty-four dollars and forty-six cents 739	84 46
Wilton Two thousand eight hundred fifty-six dollars and seven- ty-two cents 2,850	56 72
Total Twenty-five thousand nine hundred dollars \$25,900	0 00

FRANKLIN COUNTY WILD LANDS.

Townships.	Tax.		
T. NO. 4, WASHINGTON PLANTATION, so called, part of, being lot 5, in the first range of lots in said township, containing one hundred nineteen acres, more or less	Eighty cents	\$ 80	
T. NO. 4. WASHINGTON PLANTATION, so called, part of, being lot 6, in the first range of lots in said township, containing one hundred eighteen acres, more or less	Eighty cents	80	Н
T. NO. 4, WASHINGTON PLANTATION, so called, part of, being lot 7, in the first range of lots in said township, containing one hundred seventeen acres, more or less	Seventy-nine cents	79	HOUSE
T. NO. 4, WASHINGTON PLANTATION, so called, part of, being lot 8, in the first range of lots in said township, containing one hundred sixteen acres, more or less	Seventy-eight cents	78	Ĵ−No.
T. NO. 4. WASHINGTON PLANTATION, so called, part of, being lot 9, in the first range of lots in said township, containing fifty acres, more or less	Thirty-three cents	33	676.
T. NO. 4, WASHINGTON PLANTATION, so called, part of, being lot 5, in the second range of lots in said township, containing one hundred sixty acres, more or less	One dollar and eight cents	1 08	
T. NO. 4, WASHINGTON PLANTATION, so called, part of, being lot 6, in the second range of lots in said township, containing one hundred sixty acres, more or less	One dollar and eight cents	1.08	
T. NO. 4, WASHINGTON PLANTATION, so called, part of, being lot 7, in the second range of lots in said township, containing one hundred sixty acres, more or less	One dollar and eight cents	1 08	
T. NO. 4, WASHINGTON PLANTATION, so called, part of, being lot 8, in the second range of lots in said township, containing one hundred sixty acres, more or less	One dollar and eight cents	1 08	

T. NO. 4, WASHINGTON PLANTATION, so called, part of, being lot 9, in the second range of lots in said township, containing one hundred sixty acres, more or less	One dollar and eight cents	1 08	
T. NO. 4. WASHINGTON PLANTATION, so called, part of, being lot 10, in the second range of lots in said township, containing forty-four acres, more or less	Twenty-nine cents	29	
T. NO. 4, WASHINGTON PLANTATION, so called, part of, being lot 5, in the third range of lots in said township, containing one hundred sixty acres, more or less	One dollar and eight cents	1 08	
T. NO. 4, WASHINGTON PLANTATION, so called, part of, being lot 6, in the third range of lots in said township, containing one hundred sixty acres, more or less	One dollar and eight cents	1 08	
T. NO. 4. WASHINGTON PLANTATION, so called, part of, being lot 7. in the third range of lots in said township, containing one hundred sixty acres, more or less	One dollar and eight cents	1 08	HOU
T. NO. 4. WASHINGTON PLANTATION, so called, part of, being lot 8. in the third range of lots in said township, containing one hundred sixty acres, more or less	One dollar and eight cents	1 08	SEN
T. NO. 4. WASHINGTON PLANTATION, so called, part of, being lot 9. in the third range of lots in said township, containing one hundred sixty acres, more or less	One dollar and eight cents	1 08	0. 676
T. NO. 4. WASHINGTON PLANTATION. so called, part of, being lot 10. in the third range of lots in said township, containing one hundred sixty acres, more or less	One dollar and eight cents	1 08	•
T. NO. 4. WASHINGTON PLANTATION. so called, part of, being lot 11, in the third range of lots in said township, containing twenty-eight acres, more or less	Nineteen cents	19	
SANDY RIVER PLANTATION, (formerly T. No. 2, R. 1, W. B. K. P.), containing twenty-three thousand forty acres, more or less	Two hundred seventy-six dollars and forty-eight cents	276 48	
RANGELEY PLANTATION, (formerly T. No. 3, R. 1, W. B. K. P.), containing thirty thousand six hundred sixty acres, more or less	Nine hundred nineteen dollars and eighty cents	919 80	

72

.

Townships.	Tax.		
T. NO. 4, R. 1, B. K. P., W. K. R., (Mt. Abram), part of, being a tract of land in the east part of said township, bounded and described as follows: Beginning at the southwest corner of T. No. 4, R. 2, B. K. P., W. K. R.; thence east along the south line of T. No. 4, R. 2, B. K. P., W. K. R., 6 miles to the northwest corner of the town of Kingfield to the north line of the Public Lot; thence west along the north line of the Public Lot 320 rods; thence east along the south line of the Public Lot 320 rods; thence east along the south line of the Public Lot 320 rods; thence east along the south line of the Public Lot 320 rods; thence east along the south line of the Public Lot 320 rods; thence south along the west line of the town of Kingfield; to the north line of the town of salem; thence west along the north line of the town of Salem 2 miles; thence in a direct line to the point begun at. Said described tract is reputed to be owned by R. L. Melcher, and contains thirteen thousand eight hundred ninety-six acres, more or less	Eighty-three dollars and thirty-eight cents	83 38	HOUSEN
T. NO. 4, R. 1, B. K. P., W. K. R., (Mt. Abram), part of, being a tract of land in the west part of said township bounded and described as follows: Beginning at the southwest corner of T. No. 4, R. 2, B. K. P., W. K. R.; thence in a direct line to a point in the north line of the town of Salem 2 miles west of the west line of the town of Salem 2 miles west of the west along the north line of the east line of the Public Lot 320 rods; thence west along the north line of the Public Lot 320 rods; thence south along the west line of the Public Lot 320 rods; thence west along the north line of the Public Lot 320 rods; thence west along the west line of the Public Lot 320 rods; thence west along the west line of the Public Lot 320 rods; thence south along the west line of the Public Lot 320 rods; thence south along the west line of the Public Lot 320 rods; thence west along the north line of Salem; thence west along the north line of the Farmer lot, so called; thence north along the east line of the Farmer lot 228 rods, more or less, to the orth line of the Farmer lot; thence west along the orth line of the farmer lot 220 rods. More or less, to the orth line of the farmer lot 220 rods, more or less, to the orth line of the farmer lot west along the other the town of Madrid; thence north along the east lines of the towns of Madrid and T. No. 1, R. 2, W. B. K. P., to the point begun at. Said described land is reputed to be owned by E. C. Burleigh, et als, and contains five thousand three hundred four acres, more or less.	Sixty-three dollars and sixty-four cents	63 64	o. 676.

٠.

76

 lot of land in the southwest corner of said township, bounded and described as follows: On the north by the Farmer lot, so called; on the east and south by the town of Salem; on the west by the town of Madrid. Said lot is reputed to be owned by the J. F. Prescott estate and contains two hundred fourteen acres, more or less	T. NO. 4, R. 1, B. K. P., W. K. R., (Mt. Abram), part of, being a tract of land in the southwest part of said township, bounded and described as follows: Beginning on the east line of the town of Madrid one mile north of the north line of the town of Madrid 223 rods, more or less; thence easterly along the south line of land said to be owned by E. C. Burleigh, et als, one mile; thence south 228 rods, more or less, to the north line of the town of Salem; thence west one mile, more or less, to the point begun at. Said land is reputed to be owned by one Farmer, and contains four hundred fifty-six acres, more or less.	Five dollars and forty-seven cents	5 47	
tract of land lying in the northeast part of said township on both sides of the Carrabasset river, bounded and described as follows: Beginning on the west line of T. N. 3, R. 2, B. K. P., W. K. R., on the Carrabasset river; thence north along the said west line of T. No. 3, R. 2, B. K. P., W. K. R., on the Carrabasset river; thence north along the said sets: thence west parallel to the north line of said T. No. 4, R. 2, B. K. P., W. K. R., 640 rods, more or less; thence southerly 500 rods, more or less; thence easterly 257 rods, more or less, to the west line of the Public Lot, numbered 2; thence north along the west line of the Public Lot, numbered 2, 320 rods, more or less, to the Carrabasset river; thence easterly along the Carrabasset river to the point of beginning. Said described land is reputed to be owned by Prouty & Miller and contains two thousand acres, more or less.	and described as follows: On the north by the Farmer lot, so called; on the east and south by the town of Salem; on the west by the town of Madrid. Said lot is reputed to be owned by the J. F. Prescott estate and contains two hundred fourteen acres,	Two dollars and fifty-seven cents	2 57	HOUS
	tract of land lying in the northeast part of said township on both sides of the Carrabasset river, bounded and described as follows: Beginning on the west line of T. N. 3, R. 2, B. K. P., W. K. R., on the Carrabasset river; thence north along the said west line of T. No. 3, R. 2, B. K. P., W. K. R., 180 rods, more or less; thence west parallel to the north line of said T. No. 4, R. 2, B. K. P., W. K. R., 640 rods, more or less; thence southerly 500 rods, more or less; thence easterly 527 rods, more or less, to the west line of the Public Lot, numbered 2; thence north along the west line of the Public Lot, numbered 2, 320 rods, more or less, to the Carrabasset river; thence easterly along the Carrabasset river to the point of beginning. Said described land is reputed to be owned by Prouty & Miller and contains two thousand			E—No. 676.
Forty-eight donars 48 00	acres, more or less	Forty-eight dollars	48 00	

.

 $\mathcal{L}_{\mathbf{a}}(\mathbf{b})$

.

٠

.

384

٠

Townships.	Tax.		
T. NO. 4, R. 2, B. K. P., W. K. R., (Crockertown), being the entire township, exclusive of the Public Lot and the 2,000-acre tract, so called, lying in the northeasterly part of said township, bounded and described as follows: On the north by the south line of T. No. 4, R. 3, B. K. P., W. K. R.; on the east by the west line of T. No. 3, R. 2, B. K. P., W. K. R.; on the south by the north line of T. No. 4, R. 3, B. K. P., W. K. R.; on the south by the west by the east line of township, with the exceptions noted, is reputed to be owned by the Grant Northern Paper Co. and contains twenty thousand forty acres, more or less.	Two hundred seventy dollars and fifty-four cents	270 54	HOUSE
T. NO. 4, R. 3, B. K. P., W. K. R., (Wyman), part of, bounded and described as follows: Beginning at the northwest corner of T. No. 4, R. 2, B. K. P., W. K. R.; thence east along the north line of said T. No. 4, R. 2, B. K. P., W. K. R., 1 mile, 283 rods, to the west line of the Public Lot; thence northerly along the west line of the Public Lot; thence northerly along the west line of the Public Lot; thence south line of the Public Lot; thence east along the north line of the Public Lot; thence east along the north line of the Public Lot; thence east along the north line of the Public Lot; and the State Lot, so called, 320 rods to the north line of T. No. 4, R. 2, P. K. P., W. K. R.; thence east along the north line of T. No. 4, R. 2, P. K. P., W. K. R.; thence east along the north line of T. No. 4, R. 2, P. K. P., W. K. R., 2 miles, 197 rods, to the west line of T. No. 3, R. 3, B. K. P., W. K. R.; thence north along said west line to the south line of Bigelow Plantation; thence west along the south line of said T. No. 1, R. 3, W. B. K. P., to the point of beginning. Said described land is reputed to be owned by Philbrick & Butler, et als, in common and undivided, and contains ten thousand two hundred acres, more or less.	One hundred sixty-eight dollars and thirty cents	163 30	E—No. 676.

T. NO. 4, R. 3, B. K. P., W. K. R., (Wyman), part of, being a lot of land in the south part of said township bounded and described as follows: Beginning at the southeast corner of the Public Lot on the south line of T. No. 4, R. 3, B. K. P., W. K. R., 2 miles, 277 rods, from the southwest corner of said township; thence north along the east line of the Public Lot, 320 rods; thence east 80 rods; thence south 320 rods to the town line; thence west along the town line, to the point of beginning. Said lot, known as the State lot, is reputed to be owned by S. W. Philbrick and con- tains one hundred sixty acres, more or less.	Two dollars and sixty-four cents	2 64	
T. D. R. 1, according to a survey and plan of said township made by A. M. Carter, in 1896. Said township is reputed to be owned by the Berlin Mills Co., and contains, exclusive of Public Lot, eighteen thousand five hundred forty acres, more or less	Three hundred seven dollars and forty-one cents	307 41	
T. NO. 1, R. 2, W. B. K. P., (Redington), according to a survey and plan of said township made and returned to the Land Office of the State of Maine by Thomas Sawyer, Jr., in 1835. Said town- ship is reputed to be owned by Lewis & Maxey, in common and undivided, and contains, exclusive of Public Lot, twenty-three thousand eight hundred seventy-six acres, more or less	Two hundred fifty dollars and seventy cents	250 70	HOUSE
DALLAS PLANTATION, (formerly T. No. 2, R. 2, W. B. K. P.), containing twenty-two thousand forty acres, more or less	Three hundred sixty-three dollars and sixty-six cents	36 3 6 6	No. (
COPLIN PLANTATION, (formerly T. No. 1, R. 3, W. B. K. P.), containing twenty-two thousand forty acres, more or less	Three hundred ninety-six dollars and seventy-two cents	396 72	676.
LANG PLANTATION, (formerly T. No. 2, R. 3, W. B. K. P.), containing twenty-two thousand forty acres, more or less	Two hundred sixty-four dollars and forty-eight cents	264 48	
T. NO. 3, R. 3, W. B. K. P., (Davis), according to a survey and plan of said township made by Neal & McKechnie, in 1811. Said township is reputed to be owned by Coe & Pingree, in common and undivided, and contains, exclusive of Public Lots, twenty thousand nine hundred twenty-five acres, more or less	Five hundred two dollars and twenty cents	502 20	

Townships.	Tax.	
T. NO. 3, R. 2, B. K. P., W. K. R., (Jerusalem), part of, being a tract of land in the southwest part of said township, being the same premises that were set off to K. Kershaw Treadwell in the partition of the said Jerusalem by Turner Buswell, Isaac W. Green and Albion P. Gordon, Commissioners appointed by the S. J. Court for Franklin County Registry of Deeds, in book 148, page 536. Said tract is reputed to be owned, in common and undivided, by Prouty & Miller, and contains, exclusive of Public Lot, four thousand two hundred sixty acres, more or less	One hundred two dollars and twenty-four cents	10? 24
T. NO. 3, R. 2, B. K. P., W. K. R., (Jerusalem), part of, being the entire township, with the exception of the Public Lot, the set- tlers' lots on the Carrabasset river and the Prouty & Miller tract, so called, in the southwest part of said township. Said township is reputed to be owned by Annie F. Clark, et als, in common and undivided, and contains seventeen thousand two hundred fifty-two acres, more or less	One hundred eighty-one dollars and fifteen cents	181 15
T. NO. 3, R. 2. B. K. P., W. K. R., (Jerusalem), part of, being lot 1 of the settlers' lots, according to a survey and plan of said lots made by Eleazar Coburn, in 1828. Said lot contains two hundred forty acres, more or less	Two dollars and fifty-two cents	2 52
T. NO. 3. R. 2, B. K. P., W. K. R., (Jerusalem), part of, being lot 2 of the settlers' lots, according to a survey and plan of said lots made by Eleazar Coburn, in 1828. Said lot contains one hundred twenty acres, more or less	One dollars and twenty-six cents	1 26
T. NO. 3, R. 2, B. K. P., W. K. R., (Jerusalem), part of, being lot 3 of the settlers' lots, according to a survey and plan of said lots made by Eleazar Coburn, in 1828. Said lot contains seventy acres, more or less	Seventy-three cents	73
T. NO. 3, R. 2, B. K. P., W. K. R., (Jerusalem), part of, being lot 4 of the settlers' lots, according to a survey and plan of said lots made by Eleazar Coburn, in 1828. Said lot contains seventy-four acres, more or less	Seventy-eight cents	78

03

HOUSE-No. 675

T. NO. 3, R. 2, B. K. P., W. K. R., (Jerusalem), part of, being lot 5 of the settlers' lots, according to a survey and plan of said lots made by Eleazar Coburn, in 1828. Said lot contains eighty-three acres, more or less	Eighty-seven cents	87	
T. NO. 3, R. 2, B. K. P., W. K. R., (Jerusalem), part of, being lot 6 of the settlers' lots, according to a survey and plan of said lots made by Eleazar Coburn, in 1828. Said lot contains ninety acres, more or less	Ninety-four cents	94	
T. NO. 3, R. 2, B. K. P., W. K. R., (Jerusalem), part of, being lot 7 of the settlers' lots, according to a survey and plan of said lots made by Eleazar Coburn, in 1828. Said lot contains one hundred twenty-two acres, more or less	One dollars and twenty-eight cents	1 28	
T. NO. 3, R. 2, B. K. P., W. K. R., (Jerusalem), part of, being lot 8 of the settlers' lots, according to a survey and plan of said lots made by Eleazar Coburn, in 1828. Said lot contains sixty-six acres, more or less	Sixty-nine cents	6 9	HOUS
T. NO. 3, R. 2, B. K. P., W. K. R., (Jerusalem), part of, being lot 9 of the settlers' lots, according to a survey and plan of said lots made by Eleazar Coburn, in 1828. Said lot contains thirty- eight acres, more or less	Forty cents	40	SE—No.
T. NO. 3, R. 2, B. K. P., W. K. R., (Jerusalem), part of, being lot 10 of the settlers' lots, according to a survey and plan of said lots made by Eleazar Coburn, in 1828. Said lot contains one hundred thirteen acres, more or less	One dollar and nineteen cents	1 19	. 676.
T. NO. 3, R. 2, B. K. P., W. K. R., (Jerusalem), part of, being lot 11 of the settlers' lots, according to a survey and plan of said lots made by Eleazar Coburn, in 1828. Said lot contains fifty- three acres, more or less	Fifty-six cents	56	
T. NO. 3, R. 2, B. K. P., W. K. R., (Jerusalem), part of, being lot 12 of the settlers' lots, according to a survey and plan of said lots made by Eleazar Coburn, in 1828. Said lot contains one hundred four acres, more or less.	One dollar and nine cents	1 09	
T. NO. 3, R. 2, B. K. P., W. K. R., (Jerusalem), part of, being lot 13 of the settlers' lots, according to a survey and plan of said lots made by Eleazar Coburn, in 1828. Said lot contains one hundred thirty-eight acres, more on less	One dollar and forty-five cents	1 45	

.

Townships.	Tax.	
T. NO. 3, R. 2, B. K. P., W. K. R., (Jerusalem), part of, being lot 14 of the settlers' lots, according to a survey and plan of said lots made by Eleazar Coburn, in 1828. Said lot contains one hundred thirty-nine acres, more or less	One dollar and forty-six cents	1 46
T. NO. 3, R. 2, B. K. P., W. K. R., (Jerusalem), part of, being lot 15 of the settlers' lots, according to a survey and plan of said lots made by Eleazar Coburn, in 1828. Said lot contains seventy- eight acres, more or less	Eighty-two cents	82
T. NO. 2, R. 4, W. B. K. P., (Tim Pond), according to a survey and plan of said township made and returned to the Land Office of the Commonwealth of Massachusetts by Ephraim Ballard, et al, in 1794. Said township is reputed to be owned by the Berlin Mills Co., and contains, exclusive of Public Lot, twenty-two thousand forty acres, more or less	Four hundred twenty-nine dollars and seventy-eight cents	429 78
F. NO. 3, R. 4, W. B. K. P., (Stetsontown), in common and un- divided, according to a survey and plan of said township made and returned to the Land Office of the Commonwealth of Massa- chusetts by Ephraim Ballard, et al, in 1794. Said township is reputed to be owned by the estate of George and Heirs of I. Stetson and contains, exclusive of Public Lot, twenty-two thou- sand two hundred ten acres, more or less	Two hundred thirty-three dollars and twenty-one cents	2 33 2 1
F. NO. 1, R. 5, W. B. K. P., (Jim Pond), according to a survey and plan of said township made and returned to the Land Office of the Commonwealth of Massachusetts by Ephraim Ballard, et al, in 1796. Said township is reputed to be owned by Viles & Good- win, in common and undivided, and contains, exclusive of Pub- lic Lot, twenty-one thousand eighty acres, more or less	One hundred twenty-six dollars and forty-eight cents	126 48

82

HOUSE-No. 676.

T. NO. 2, R. 5, W. B. K. P., (Alder Stream), according to a survey and plan of said township made and returned to the Land Office of the Commonwealth of Massachusetts by Ephraim Ballard, et ai, in 1796. Said township is reputed to be owned by Lawrence, Newhall & Page Co., and contains, exclusive of Public Lot, twenty-two thousand forty acres, more or less	Two hundred ninety-seven dollars and fifty-four cents	297 54	
T. NO. 3, R. 5, W. B. K. P., (Seven Ponds), according to a survey and plan of said township made and returned to the Land Office of the State of Maine by Charles V. Barker, in 1870. Said township is reputed to be owned by the Berlin Mills Co., and contains, exclusive of Public Lot, twenty-four thousand one hundred nineteen acres, more or less.	Five hundred six dollars and fifty cents	506 50	
T. NO. 1, R. 6, W. B. K. P., (Kibby), part of, being the south part of said township, bounded and described as follows: Beginning at the southeast corner of T. No. 2, R. 6, W. B. K. P., thence north along the east line of said T. No, 2, R. 6, W. B. K. P., about 1 mile to the south line of the Public Lot; thence east along the south line of the Public Lot 291 rods to the east line of the Public Lot; thence west along the north line of the Public Lot 291 rods to the east line of the Public Lot; thence west along the north line of the Public Lot; thence west along the north line of the Public Lot; thence west along the north line of the Public Lot; thence west along the north line of the Public Lot to the east line of T. No. 2, R. 6, W. B. K. P., 1 mile, 9 rods to the south line of T. No. 2, R. 6, W. B. K. P., 1 mile, 9 rods to the south line of T. No. 5, R. 6, B. K. P., W. K. R.; thence south line of T. No. 5, R. 6, B. K. P., W. K. R.; thence south line of T. No. 5, R. 6, B. K. P., W. K. R.; thence south line of T. No. 1, R. 5, W. B. K. P.; thence west along the north line of the public Lot 98 rods; thence continuing in the same direction easterly 2,046 rods to the west line of T. No. 5, R. 6, B. K. P., W. K. R.; thence southerly along the west line of townships 5, R. 6, B. K. P., W. K. R., and 4, R. 5, B. K. P., W. K. R., 3 miles, 9 rods, to the north line of townships 1, R. 5, W. B. K. P.; thence west along the north line of townships 1, R. 5, W. B. K. P.; and 2, R. 5, W. B. K. P. and 2, R. 5, W. B. K. P. and 2, R. 5, W. B. K. P.; and 2, R. 5, W. B. K. P. and 2, R. 5, W. B. K. P.; and 2, R. 5, W. B.	• One hundred thirty-five dollars	135 00	HOUSE—No. 676.

Townships.	Tax.	
T. NO. 1, R. 6, W. B. K. P., (Kibby), part of, being the "Half Mile Strip," so called, bounded and described as follows: Beginning on the east line of T. No. 1, R. 6, W. B. K. P., 3 miles, 9 rods from the southeast corner of said township; thence westerly 2,046 rods to the southeast corner of the Public Lot in the north half of said township; thence north along the east line of said Public Lot 137 rods to the northeast corner of said township; thence easterly 2,046 rods to the east line of said township; thence easterly 2,046 rods to the east line of said township; thence south along the east line of said township 137 rods to the point begun at. Said described tract is reputed to be owned by Eleanor and M. L. Woodruff, in common and undivided, and contains one thousand eight hundred thirty-six acres, more or less	• Thirty-three dollars and five cents	33 05
T. NO. 1, R. 6, W. B. K. P., (Kibby), part of, being the north part of said township, bounded and described as follows: Beginning on the east line of T. No. 2, R. 6, W. B. K. P., at the northwest corner of the Public Lot in the north half of said township, thence northerly along the east line of T. No. 2, R. 6, W. B. K. P., 814 rods, more or less, to the south line of T. No. 2, R. 7, W. B. K. P., sith rods, more or less, to the south line of T. No. 2, R. 7, W. B. K. P., and T. No. 1, R. 7, W. B. K. P., 2,144 rods to the west line of T. No. 5, R. 6, B. K. P., W. K. R., 814 rods, more or less; thence westerly 2,144 rods, to the point of beginning. Said described land is reputed to be owned by the Hollingsworth & Whitney Co., and contains, exclusive of Public Lot, eleven thousand eighty acres, more or less.	One hundred ninety-nine dollars and forty-four cents	199 44
T. NO. 2, R. 6, W. B. K. P., (Chain of Ponds), according to a survey and plan of said township made by A. M. Carter, in 1899. Said township is reputed to be owned by the Berlin Mills Co., and contains, exclusive of Public Lot, twenty-six thousand eight hundred thirty-nine acres, more or less	Three hundred sixty-two dollars and thirty-three cents	36 2 33

84

HOUSE-No. 676.

T. NO. 3, R. 6, W. B. K. P., (Massachusetts Gore), according to a survey and plan made by A. M. Carter, in 1898. Said township is reputed to be owned by the Berlin Mills Co., and contains exclusive of Public Lot, nine thousand acres, more or less		270 00
T. NO 1, R. 7, W. B. K. P., according to a survey and plan of said township made and returned to the Land Office of the Common- wealth of Massachusetts by John Neal, in 1812. Said township is reputed to be owned by Skinner, French & Co., and contains, exclusive of Public Lot, twenty thousand two hundred acres, more or less		833 30
T. NO. 2, R. 7, W. B. K. P., (Merrill Strip), according to a survey and plan made and returned to the Land Office of the Common- wealth of Massachusetts by John Neal, in 1812. Said township is reputed to be owned by the Isaac.H. Merrill estate and con- tains, exclusive of Public Lot, eight thousand nine hundred eighty-nine acres, more or less		107 87
T. NO. 1, R. 8, W. B. K. P., (Lowelltown), according to a survey and plan of said township made by Lewis Oakes, in 1900. Said town- ship is reputed to be owned by the Great Northern Paper Co., and contains, exclusive of Public Lot, twenty-one thousand eight hundred thirty acres, more or less		261 9 6
T. NO. 2, R. 8, W. B. K. P., (Beattie), according to a survey and plan made and returned to the Land Office of the Commonwealth of Massachusetts by John Neal, in 1812. Said township is re- puted to be owned by George Van Dyke and contains, exclusive of Public Lot, seven thousand acres, more or less	One hundred forty-seven dollars	147 00
GORE NORTH OF TOWNSHIPS NO. 2 AND 3, R. 6, W. B. K. P., (Coburn Gore). Said gore is reputed to be owned by the Coburn heirs and contains, exclusive of the Public Lot, five thousand acres, more or less	One hundred thirty-five dollars	135 00

١

•

1

HOUSE-No. 676.

%

Townships.	Tax.		
T. NO. 6, NORTH OF WELD, part of, being lots 8 to 18 inclusive, in the eleventh range of lots in said township; lots 8 to 18 inclu- sive in the twelfth range of lots in said township; lots 5 to 18, inclusive, in the thirteenth range of lots in said township; lots 5 to 18, inclusive, in the fourteenth range of lots in said town- ship; lots 5 to 18, inclusive, in the fifteenth range of lots in said township; lots 5 to 18, inclusive, in the stateenth range of lots in said township; lots 5 to 18, inclusive, in the stateenth range of lots in said township; lots 5 to 18, inclusive, in the seventeenth range of lots in said township; lots 5 to 18, inclusive, in the seventeenth range of lots in said township, according to a survey and plan of said township made by Joseph Norris, in 1820. Said lots are reputed to be owned by Geo. W. Blanchard & Son Co., and con- tain ten thousand eight hundred ten acres, more or less	Sixty-four dollars and eighty-six cents	64 86	HOUSE
T. NO. 6, NORTH OF WELD, part of, being lots 3, 10, 11, 14, and the south two-thirds part of lot 15, in the fifth range of lots in said township; lots 4, 5, 6, north half of lot 3 and the west half of lot 7, and lots 10, 11, 12, 14 and 15, in the sixth range of lots in said township; lots 3 to 14, inclusive, in the seventh range of lots in said township; lots 2 to 14, inclusive, in the eighth range of lots in said township; lots 2 to 14, inclusive, in the eighth range of lots in said township; lots 1 to 5, inclusive, and 9 to 14, in- clusive, and west half of lot 18, in the ninth range of lots in said township; also the west three-quarters part of lot 15 in said ninth range; lots 1 to 4, inclusive, 9, 10 and 11, and 14 to 17, inclu- sive, in the tenth range of lots in said township; lots 1 to 7, inclusive, in the eleventh range of lots in said township; lots 1 to 7, inclusive, in the twelfth range of lots in said township; lots 1 to 4, inclusive, in the fourteenth range of lots in said township; lots 1 to 4, inclusive, in the fifteenth range of lots in said township; the State Lot, so called, in the seveneenth and eighteenth ranges of lots in said township, lots 1 to a survey and plan of said township made by Joseph Norris, in 1820. Said lots are reputed to be owned by the Berlin Mills Co., and contain nine thousand nine hundred fifty-six acres, more or less	One hundred forty-nine dollars and twenty-five cents		E—No. 676.

78 2 25 2 40 - 1
2 40
2 49 14
HOUSE
No. 676
0 1 50
6 00
•
-

~

.

Tewnships.	Tax.	
T. NO. 6, NORTH OF WELD, part of, being lot 16 and the north third of lot 15 in the fifth range of lots in said township, accord- ing to a survey and plan of said township made by Joseph Nor- ris, in 1820. Said lot and part lot are reputed to be owned by Julia D. Pearson and contain one hundred forty acres, more or less	Two dollars and ten cents	2 10
F. NO. 6, NORTH OF WELD, part of, being lot 17 in the fifth range of lots in said township, according to a survey and plan of said township made by Joseph Norris, in 1820. Said lot contains one hundred six acres, more or less	One dollar and fifty-nine cents	1 59
P. NO. 6, NORTH OF WELD, part of, being lot 18 in the fifth range of lots in said township, according to a survey and plan of said township made by Joseph Norris, in 1820. Said lot contains one hundred six acres, more or less	One dollar and fifty-nine cents	1 59
P. NO. 6, NORTH OF WELD, part of, being lots 1 and 2 and the south half of lot 3 in the sixth range of lots in said township, according to a survey and plan of said township made by Joseph Norris, in 1820. Said lots are reputed to be owned by John A. Twaddle and contain two hundred fifty-two acres, more or less	Three dollars and seventy-eight cents	3 78
P. NO. 6, NORTH OF WELD, part of, being the east half of lot 7 in the sixth range of lots in said township, according to a sur- vey and plan of said township made by Joseph Norris, in 1820. Said half lot contains fifty acres, more or less	Seventy-five cents	75
C. NO. 6, NORTH OF WELD, part of, being lot 8 in the sixth range of lots in said township, according to a survey and plan of said township made by Joseph Norris, in 1820. Said lot contains one hundred ten acres, more or less	One dollar and sixty-five cents	1 65
NO. 6, NORTH OF WELD, part of, being lot 9 in the sixth range of lots in said township, according to a survey and plan of said township made by Joseph Norris, in 1820. Said lot contains one hundred acres, more or less	One dollar and fifty cents	1 50

88

T.	NO. 6, NORTH OF WELD, part of, being lots 16 and 17 in the sixth range of lots in said township; lots 15, 16, 18 and the north half of lot 17 in the seventh range of lots in said township; lot 25 in the eighth range of lots in said township; the east one- quarter part of lot 15 and the east half of lot 18 in the ninth range of lots in said township, according to a survey and plan of said township made by Joseph Norris, in 1820. Said lots and parts of lots are reputed to be owned by James Morrison and contain seven hundred fifty acres, more or less.	Eleven dollars and twenty-five cents	11 25	
т.	NO. 6. NORTH OF WELD, part of, being lot 18 in the sixth range of lots in said township, according to a survey and plan of said township made by Joseph Norris, in 1820. Said lot is reputed to be owned by C. E. Dodge and contains one hundred acres, more or less	One dollar and fifty cents	1 50	
т.	NO. 6, NORTH OF WELD, part of, being lots 1 and 2 in the seventh range of lots in said township, according to a survey and plan of said township made by Joseph Norris, in 1820. Said lots are reputed to be owned by I. D. Newman and contain two hundred acres, more or less	Three dollars	3 00	HOUSE
т.	NO. 6, NORTH OF WELD, part of, being the south half of lot 17 in the seventh range of lots in said township, according to a survey and plan of said township made by Joseph Norris, in 1820. Said half lot contains fifty-three acres, more or less	Eighty cents	80	SE—No.
т.	NO. 6, NORTH OF WELD, part of, being lot 1 in the eighth range of lots in said township, according to a survey and plan of said township made by Joseph Norris, in 1820. Said lot con- tains one hundred acres, more or less	One dollar and fifty cents	1 50	. 676.
т.	NO. 6, NORTH OF WELD, part of, being lot 16 in the eighth range of lots in said township, according to a survey and plan of said township made by Joseph Norris, in 1820. Said lot con- tains one hundred acres, more or less	One dollar and fifty cents	1. 20	
т.	NO. 6, NORTH OF WELD, part of, being lot 17 in the eighth range of lots in said township, according to a survey and plan of said township made by Joseph Norris, in 1820. Said lot con- tains one hundred acres, more or less	One dollar and fifty cents	1 50	
т.	NO. 6, NORTH OF WELD, part of, being the north half of lot 18 in the eighth range of lots in said township, according to a survey and plan of said township made by Joseph Norris, in 1820. Said half lot is reputed to be owned by the International Paper Co., and contains fifty acres, more or less	Seventy-five cents	75	68
	:			

Townships.	Tax.		
T. NO. 6, NORTH OF WELD, part of, being the south half of lot 18 in the eighth range of lots in said township, according to a survey and plan of said township made by Joseph Norris, in 1820. Said south half contains fifty acres, more or less	Seventy-five cents	75	
T. NO. 6, NORTH OF WELD, part of, being lot 16 in the ninth range of lots in said township, according to a survey and plan of said township made by Joseph Norris, in 1820. Said lot contains one hundred acres, more or less	One dollar and fifty cents	1 50	H
T. NO. 6, NORTH OF WELD, part of, being lot 17 in the ninth range of lots in said township, according to a survey and plan of said township made by Joseph Norris, in 1820. Said lot is reputed to be owned by G. G. Batchelder and contains one hundred six acres, more or less.	One dollar and fifty-nine cents	1 59	HOUSE
T. NO. 6, NORTH OF WELD, part of, being lot 5 in the tenth range of lots in said township, according to a survey and plan of said township made by Joseph Norris, in 1820. Said lot contains one hundred acres, more or less	One dollar and fifty cents	1 50	-No. 676.
T. NO. 6, NORTH OF WELD, part of, being lot 12 in the tenth range of lots in said township, according to a survey and plan of said township made by Joseph Norris, in 1820. Said lot contains one hundred acres, more or less	One dollar and fifty cents	1 50	
T. NO. 6, NORTH OF WELD, part of, being lot 13 in the tenth range of lots in said township, according to a survey and plan of said township made by Joseph Norris, in 1820. Said lot contains one hundred acres, more or less	One dollar and fifty cents	1 50	
T. NO. 6. NORTH OF WELD, part of, being lot 18 in the tenth range of lots in said township, according to a survey and plan of said township made by Joseph Norris, in 1820. Said lot is reputed to be owned by Frank W. Chick and contains one hundred acres, more or less	One dollar and fifty cents	1 50	

reputed to be owned by the Coburn Heirs and contains, exclu- sive of Public Lot, three thousand one hundred sixty-two acres, more or less Forty-five dollars and six cents 45 06	
GORE NORTH OF T. NO. 1 R. 8, W. B. K. P., part of, being a tract in the west part of said gore, in common and undivided, bound- ed and described as follows: On the east by land said to be owned by the Coburn Heirs: on the south by the north line of T. No. 1, R. 8, W. B. K. P., and T. No. 2, R. 8, W. B. K. P.; on the west and north by the height of land which is the boundary between Maine and the Dominion of Canada. Said described tract is reputed to be owned by T. U. Coe, et al, and contains, exclusive of Public Lot, five thousand three hundred sixty-nine acres, more or less	HOUSE-
T. E. according to a survey and plan of said township made by E. McMacy in 1904. Said township is reputed to be owned by the International Paper .Co., and contains seventeen thousand two hundred ninety-two acres, more or less One hundred forty-two dollars and sixty-six cents	—No. 676
PERKINS. (formerly Perkins Plantation), part of, being lot 4 in the first range of lots in said township. Said lot contains one hundred twenty acres, more or less	Ģ
PERKINS. (formerly Perkins Plantation), part of, being lot 3 in the first range of lots in said township. Said lot contains one hundred twenty-one acres, more or less One dollar and sixty-four cents 1 64	
PERKINS, (formerly Perkins Plantation), part of, being lot 2 in the first range of lots in said township. Said lot contains one hundred twenty-two acres, more or less One dollar and sixty-five cents 165	
PERKINS, (formerly Perkins Plantation), part of, being lot 1 in the first range of lots in said township. Said lot contains one hundred twenty-three acres, more or less	

Townships.	Tax.	
PERKINS, (formerly Perkins Plantation), part of, being lot 1 in the second range of lots in said township. Said lot contains one hundred sixty acres, more or less	Two dollars and sixteen cents	2 16
PERKINS, (formerly Perkins Plantation), part of, being lot 2 in the second range of lots in said township. Said lot contains one hundred sixty acres, more or less	Two dollars and sixteen cents	2 16
PERKINS, (formerly Perkins Plantation), part of, being lot 3 in the second range of lots in said township. Said lot contains one hundred sixty acres, more or less	Two dollars and forty cents	2 40
ERKINS, (formerly Perkins Plantation), part of, being lot 4 in the second range of lots in said township. Said lot contains one hundred sixty acres, more or less	Two dollars and sixteen cents	2 16
ERKINS, (formerly Perkins Plantation), part of, being lot 1 in the third range of lots in said township. Said lot contains one hundred sixty acres, more or less	Two dollars and sixteen cents	2 16
3RKINS, (formerly Perkins Plantation), part of, being lot 2 in the third range of lots in said township. Said lot contains one hundred sixty acres, more or less	Two dollars and sixteen cents	2 16
SRKINS, (formerly Perkins Plantation), part of, being lot 3 in the third range of lots in said township. Said lot contains one hundred sixty acres, more or less	Two dollars and sixteen cents	2 16
RKINS, (formerly Perkins Plantation), part of, being lot 4 in the third range of lots in said township. Said lot contains one hundred sixty acres, more or less	Two dollars and sixteen cents	2 16
SRKINS. (formerly Perkins Plantation), part of, being lot 1 in the fourth range of lots in said township. Said lot contains one hundred sixty acres, more or less	Two dollars and sixteen cents	2 16

.

92

DEDITING (Assure the Thinking Direction) must be held to be			
PERKINS, (formerly Perkins Plantation), part of, being lot 2 i the fourth range of lots in said township. Said lot contains or hundred sixty acres, more or less		4 80	
PERKINS, (formerly Perkins Plantation), part of, being lot 3 is the fourth range of lots in said township. Said lot contains or hundred sixty acres, more or less		2 16	
PERKINS, (formerly Perkins Plantation), part of, being lot 4 i the fourth range of lots in said township. Said lot contains or hundred sixty acres, more or less	le l	2 16	
PERKINS, (formerly Perkins Plantation), part of, being lot 5 the fourth range of lots in said township. Said lot contains or hundred sixty acres, more or less	ie in the second se	2 16	
PERKINS, (formerly Perkins Plantation), part of, being lot 6 i the fourth range of lots in said township. Said lot contains or hundred sixty acres, more or less		2 16	HOU
PERKINS, (formerly Perkins Plantation), part of, being lot 7 i the fourth range of lots in said township. Said lot contains or hundred sixty acres, more or less		2 16	SE_
PERKINS. (formerly Perkins Plantation), part of, being lot 1 if the fifth range of lots in said township. Said lot contains of hundred sixty acres, more or less	le l	2 16	No. 676
PERKINS, (formerly Perkins Plantation), part of, being lot 2 i the fifth range of lots in said township. Said lot contains or hundred sixty acres, more or less	e	2 16	6
PERKINS. (formerly Perkins Plantation), part of, being lot 3 i the fifth range of lots in said township. Said lot contains or hundred sixty acres, more or less	e	2 16	
PERKINS, (formerly Perkins Plantation), part of, being lot 4 i the fifth range of lots in said township. Said lot contains or hundred sixty acres, more or less		2 16	
PERKINS, (formerly Perkins Plantation), part of, being lot 5 i the fifth range of lots in said township. Said lot contains or	n	2 18	

•

Townships.	Tax. [
PERKINS, (formerly Perkins Plantation), part of, being lot 6 in the fifth range of lots in said township. Said lot contains one hundred sixty acres, more or less	Two dollars and sixteen cents	2 16
PERKINS, (formerly Perkins Plantation), part of, being lot 7 in the fifth range of lots in said township. Said lot contains one hundred sixty acres, more or less	Two dollars and sixteen cents	2 16
PERKINS, (formerly Perkins Plantation), part of, being lot 1 in the sixth range of lots in said township. Said lot contains one hundred sixty acres, more or less	Two dollars and sixteen cents	2 16
PERKINS. (formerly Perkins Plantation), part of, being lot 2 in the sixth range of lots in said township. Said lot contains one hundred sixty acres, more or less	Two dollars and sixteen cents	2 16
PERKINS, (formerly Perkins Plantation), part of, being lot 3 in the sixth range of lots in said township. Said lot contains one hundred sixty acres, more or less	Two dollars and sixteen cents	2 16
'ERKINS, (formerly Perkins Plantation), part of, being lot 4 in the sixth range of lots in said township. Said lot contains one hundred sixty acres, more or less	Two dollars and sixteen cents	2 16
PERKINS, (formerly Perkins Plantation), part of, being lot 5 in the sixth range of lots in said township. Said lot contains one hundred sixty acres, more or less	Two dollars and sixteen cents	2 16
PERKINS, (formerly Perkins Plantation), part of, being lot 6 in the sixth range of lots in said township. Said lot contains one hundred sixty acres, more or less	Two dollars and sixteen cents	2 16
PERKINS, (formerly Perkins Plantation), part of, being lot 7 in the sixth range of lots in said township. Said lot contains one hundred sixty acres, more or less	Two dollars and sixteen cents	2 16
Total	Eight thousand four hundred thirty-two dollars and ninety-one cents	\$8,432 91

٠

94

HOUSE-No. 676

Townships.	Tax.	
D, R. 1		
No. 1, R. 2, W. B. K. P	Nine dollars	9 00
No. 3, R. 3, W. B. K. P	Twenty-one dollars and sixty cents	21 60
No. 2, R. 4, W. B. K. P	Seventeen dollars and sixty-four cents	17 61
No. 3, R. 4, W. B. K. P	Nine dollars	
No. 1, R. 5, W. B. K. P	Four dollars and thirty-two cents	4 32
No. 2, R. 5, W. B. K. P	Twelve dollars	12 00
No. 3, R. 5, W. B. K. P	Nineteen dollars and fifty cents	19 50
Io. 1, R. 6, W. B. K. P., south part	Five dollars and twenty-five cents	5 25
Io. 1, R. 6, W. B. K. P., middle part	One dollars and thirty-seven cents	1 37
Io. 1, R. 6, W. B. K. P., north part	Eight dollars and twenty-five cents	8 25
No. 2, R. 6, W. B. K. P	Twelve dollars	12 00
Io. 3, R. 6, W. B. K. P	Eleven dollars and seventeen cents	11 17
Io. 1, R. 7, W. B. K. P		15 00
No. 2, R. 7, W. B. K. P	Four dollars and ten cents	4 10
No. 1, R. 8, W. B. K. P	Ten dollars and fifty cents	10 50
No. 4, R. 1, B. K. P	Seven dollars and twenty cents	7 20
No. 3, R. 2, B. K. P	Eight dollars and sixty-four cents	8 61

.

FRANKLIN COUNTY PUBLIC LANDS.

<u>5</u>6

Townships.	Tax.	
No. 4, R. 2, B. K. P	Eleven dollars and fifty-two cents	11 52
No. 4, R. 3, south one-half, B. K. P	Seven dollars and twenty cents	7 20
Tract north of No. 1, R. 8, W. B. K. P	Four dollars and ninety-three cents	4 93
No. 6, north of Weld, in southwest one-quarter	Four dollars and thirty-two cents	4 32
Total	Two hundred eighteen dollars and ninety-one cents	\$218 91

FRANKLIN COUNTY PUBLIC LANDS-Concluded.

Towns.	Tax.	
Amherst		\$243-31
Aurora	One hundred thirty-eight dollars and ninety-eight cents	138 98
Bluehill		
Brooklin	five cents Six hundred nine dollars and four cents	1,791 53 609 0
Brooksville	Eight hundred thirty-five dollars and eighty-two cents	835 83
Bucksport		
Castine		2,845 0
Cranberry Isles	cight cents Six hundred twenty-one dollars and fifty-three cents	$ \begin{array}{r} 1,657 \\ 621 \\ 5 \end{array} $
Deer Isle	One thousand two hundred fourteen dollars and six cents	1,214 0
Dedham	Three hundred four dollars and eighty-one cents	304 8
lastbrook	One hundred fifty-seven dollars and fifty-nine cents	157 5
Eden		
Ellsworth	forty-eight cents Six thousand fifty-eight dollars and sixty-three cents	$ \begin{array}{r} 19,159 \\ 6,058 \\ 6 \end{array} $
Franklin	One thousand forty dollars and ninety-seven cents	1 ,040 97
Jouldsboro	One thousand two dollars and forty-four cents	1,002 4
Hancock	Nine hundred thirty-three dollars and thirty-seven cents	933-37
sle au Haut	Two hundred forty dollars	240 0 0
Lamoine	Five hundred fifty-nine dollars and twenty-nine cents	559 29
Mariaville	One hundred fifty-four dollars and twenty-one cents	154 21

HANCOCK COUNTY.

HOUSE—No. 676.

Towns.	Tax.	
Mount Desert	Five thousand six hundred thirty-one dollars and forty	5.631 40
Orland	Eight hundred twenty-five dollars and sixty-nine cents	825 69
Otis	One hundred ten dollars and eighty-nine cents	110 89
Penobscot	Eight hundred three dollars and thirty-two cents	803 32
Sedgwick	Six hundred sixty dollars and seventy-three cents	66 0 73
Sorrento	Eight hundred twenty-two dollars and thirty-six cents	822 36
Southwest Harbor	One thousand two hundred twenty-one dollars and forty cents	1,221 40
Stonington	One thousand one hundred seventy-eight dollars and eighty-two cents	1,178 82
Sullivan	One thousand sixteen dollars and sixty-seven cents	1,016 67
Surry	Five hundred seventy-six dollars and four cents	576 04
Swan's Island	Four hundred dollars and eighty-one cents	400 81
Tremont	Seven hundred sixty-four dollars and fifty-three cents	764 53
Trenton	Four hundred five dollars and forty-two cents	405 42
Verona	Two hundred five dollars and seven cents	205 07
Waltham	Two hundred thirty-five dollars and thirty-two cents	235 32
Winter Harbor	One thousand four hundred ninety-nine dollars and fifty-nine cents	1,499 59
Long Island Pl.	Seventy-two dollars and twenty-eight cents	1,499 09 72 28
Total	Fifty-six thousand five dollars and five cents	\$56,005 0 5

HANCOCK COUNTY-Concluded.

HANCOCK COUNTY WILD LANDS.

Townships.	Tax.	
C. NO. 3, NORTH DIVISION, part of, being sections 16, 17, 18, 22, 23, 24, 25, 26, 31, 32, 33, 37, 38, 39, 43, 44, 45, and that part of section 27 not included in the Public Lot. Said sections are reputed to be owned by John Cassidy and contain eleven thousand forty acres, more or less.	One hundred thirty-two dollars and forty-eight cents	\$13 2 48
F. NO. 3, NORTH DIVISION, part of, being sections 13, 14, 15, 19, 20, 21, 29, 30, 35, 36, 40, 44, 42, 46, 47, 48, and that part of sections 25 and 34 not included in the Public Lot. Said sections are reputed to be owned by H. B. Morison and contain eleven thousand forty acres, more or less.	One hundred thirty-two dollars and forty-eight cents	132 48
F. NO. 4, NORTH DIVISION, part of, being sections 13, 14, 15, 16, 17, 18, 19, 20, 21, 22, 23, and 24 in said township. Said sections are reputed to be owned by H. F. Eaton & Sons and contain seven thousand nine hundred eighty-six acres, more or less	Ninety-five dollars and eighty-three cents	95 88
P. NO. 4, NORTH DIVISION, part of, being sections 25, 30, and the south half of sections 27 and 28 in said township, in common and undivided. Said sections are reputed to be owned by H. F. Eaton & Sons, et als, and contain one thousand eight hundred ninety-five acres, more or less	Twenty-two dollars and seventy-four cents	22 74
T. NO. 4, NORTH DIVISION, part of, being sections 26 and 29 in said township, in common and undivided. Said sections are reputed to be owned by F. H. Todd & Sons, et als, and con- tain one thousand two hundred ninety-nine acres, more or less.	Fifteen dollars and fifty-nine cents	15 59
P. NO. 4, NORTH DIVISION, part of, being sections 31, 32, 33, 37, 38, 39, 43, 44, and 45 in said township. Said sections are reputed to be owned by the Lester Dwinel estate and contain five thou- sand seven hundred twenty-seven acres, more or less	Sixty-eight dollars and seventy-two cents	68 72

EANCOCK COUNTY WILD LANDS-Continued.

Townships.	Tax.		
T. NO. 4, NORTH DIVISION, part of, being that part of section 34 not included in the Public Lot, all of sections 40 and 46 and the west half of sections 35, 41 and 47 in said township. Said described land is reputed to be owned by C. L. Hathaway and contains two thousand six hundred eighty-three acres, more or less	Thirty-two dollars and twenty cents	32 20	Н
T. NO. 4, NORTH DIVISION, part of, being sections 36, 42, 48, and the east half of sections 35, 41 and 47, in said township. Said sections are reputed to be owned by the Machias Lumber Co., and contain two thousand eight hundred thirty-four acres, more or less	Thirty-four dollars	34 00	OUSEN
TWO-MILE STRIP NORTH OF T. NO. 3, NORTH DIVISION, part of, being the east half of said strip, or lots 4, 5, 6, 10, 11 and 12. Said lots are reputed to be owned by John Cassidy and contain three thousand nine hundred twenty-two acres, more or less	Forty-one dollars and eighteen cents	41 18	Vo. 676.
TWO-MILE STRIP NORTH OF T. NO. 3, NORTH DIVISION, part of, being the west half of said strip, or lots 1, 2, 3, 7. 8 and 9. Said lots are reputed to be owned by H. B. Morison and con- tain three thousand nine hundred twenty-two acres, more or less	Forty-one dollars and eighteen cents	41 18	
STRIP NORTH OF T. NO. 4, NORTH DIVISION. Said strip is reputed to be owned by H. F. Eaton & Sons and contains eight thousand two hundred seven acres, more or less	Eighty-six dollars and eighteen cents	86 18	
T. NO. 7. SOUTH DIVISION, part of, being the north part of said township, containing, exclusive of Public Lot, eight thousand seven hundred twenty acres, more or less	Ninety-one dollars and fifty-six cents	91 56	


•

.

T. NO. 7, SOUTH DIVISION, part of, being the south part of said township, containing, exclusive of Public Lot, nine thousand two hundred twenty acres, more or less	Sixty-two dollars and twenty-three cents	62 23
PLANTATION NO. 8, (formerly T. No. 8, South Division), contain- ing nine thousand six hundred acres, more or less	Seventy-two dollars	72 00
T. NO. 9, SOUTH DIVISION, part of, in common and undivided, being the north part of said township, bounded and described as follows: Beginning at the northwest corner of T. No. 10, South Division; thence south along the west line of said town- ship to the north line of land said to be held by John E. Chap- man, as trustee; thence westerly along the north line of said land of Chapman to the east line of said Franklin to the south line of the town of Eastbrook; thence east along the south line of the town of Eastbrook; thence east along the south line of the town of Eastbrook and along the south line of T. No. 16, M. D., to the point begun at. Said land is reputed to be owned by Hannibal E. Hamlin, et al, and contains two thousand twenty-five acres, more or less.	Twelve dollars and fifteen cents	HOUSE-
T. NO. 9, SOUTH DIVISION, part of, being the south part of said township, bounded and described as follows: Beginning at the northeast corner of the town of Sullivan; thence west along the north line of Sullivan 328 rods; thence northerly 484 rods; thence westerly 160 rods, to the east line of the town of Frank- lin; thence north along the east line of the town of Franklin to the south line of land said to be owned by Hannibal E. Hamlin, et als; thence east along the south line of said Hamlin to the west line of T. No. 10, South Division; thence south along the west line of T. No. 10, South Division, to the point of begin- ning. Said described land is reputed to be held by John E. Chapman as trustee and contains three thousand two hundred thirty-five acres, more or less.		- No. 676. 19 41

HANCOCK COUNTY WILD LANDS-Continued.

Townships.	Tax.		
T. NO. 9, SOUTH DIVISION, part of, being a tract of land in the southwest part of said township, bounded and described as follows: Beginning at the southeast corner of the town of Franklin; thence east on the north line of the town of Sullivan 184 rods; thence northerly 484 rods, more or less; thence west 160 rods to the east line of the town of Franklin; thence south along the east line of said town of Franklin to the point of beginning, according to a survey and plan of said township made by G. E. Simpson, in 1883. Said land is reputed to be owned by E. P. Grimes, and contains five hundred acres, more or less	Three dollars	3 00	HOUSE-
T. NO. 10, SOUTH DIVISION, part of, being a tract of land, in common and undivided, in the northeast part of said township, bounded and described as follows: Beginning on the north line of T. No. 10, S. D., 334 rods, more or less, west from the north west corner of the Public Lot; thence east along said north line 334 rods, more or less, to the northwest corner of the Public Lot; thence south on the west line of said Public Lot about 160 rods to the southwest corner of said Public Lot; thence east along the south line of said Public Lot 300 rods, more or less, to the west line of the town of Cherryfield; thence south on said west line of the town of Cherryfield 400 rods, more or less, to the northeast corner of land said to be owned by Truman Leighton; thence west along the north line of said Leighton and on the north line of land said to be owned by F. W. Goodwin 1,134 rods, more or less, to the southeast corner of land said to be owned by A. Campbell & Co.; thence north 560 rods, more or less, to the point of beginning. Said tract is reputed to be owned by A. Campbell & Co.; et als, and contains three thousand three hundred thirty-two acres, more or less.	Twenty-four dollars and ninety-nine cents	24 99	-No. 676.



ю

HANCOCK COUNTY WILD LANDS-Continued.

.

Townships.	Tax.		
 T. NO. 10, SOUTH DIVISION, part of, being a tract of land lying in the northwest part of said township, bounded and described as follows: Beginning on the east line of T. No. 9, South Division, at the southwest corner of land said to be owned by A. L. Stewart & Sons; thence east 400 rods, more or less, to land said to be owned by W. M. Nash; thence south 320 rods, more or less, to land said to be owned by F. W. Goodwin; thence west along the north line of said Goodwin's land 400 rods, more or less, to the east line of T. No. 9, South Division; thence north on the east line of said township No. 9, South Division; thence north on the east line of said township No. 9, South Division, 320 rods, more or less, to the point of beginning. Said described tract is reputed to be owned by Gideon L. Joy, et als, and contains eight hundred acres, more of less. T. NO. 10, SOUTH DIVISION, part of, bounded and described as 	Six dollars	6 00	HOUSE-
follows: Beginning at the east line of township No. 9, South Division, at a point about 560 rods from the northeast corner of said township; thence east 1,681 rods, more or less, to the northwest corner of land said to be owned by M. L. Robinson; thence south along the west line of said Robinson's land and on the south line of land said to be owned by Truman Leighton 252 rods, more or less, to the west line of the town of Cherry- field; thence south along the west line of the town of Cherry- field; thence south along the west line of the town of Cherry- field to the north line of the town of Steuben; thence west along the north line of Steuben and of T. No. 7, South Division, 1,156 rods, more or less; to the east line of land said to be owned by E. P. Grimes; thence north along the east line of said Grimes 28 rods, more or less; thence west 16 rods, more or less; thence north 308 rods, more or less; along the east line of said Grimes; thence southeast 220 rods, more or less; thence north 988 rods, more or less, along the east line of said Grimes, to the north line of land said to be owned by E. P. Grimes, et al; thence west 544 rods along the north line of said Grimes' 184 thence south 28 rods, more or less; thence westerly 256 rods, more or less, to the west line of T. No. 10, S. D.; thence north			–No. 676.

along the township line 200 rods to the point of beginning, not including in said description the "Tilden Block," so called, the settlers' lots in the southeast part of said township on the Cherryfield road, the Freeman or "Hermitage Lot," so called, understood to be a Public Lot, and the Jacob Bailey lot of 30 acres, on the Cherryfield road, and the Dutton Camp Lot at the easterly end of Spring River Lake. Said described land is reputed to be owned by F. W. Goodwin and contains ten thou- sand two hundred forty-six acres, more or less	Seventy-six dollars and eighty-five cents	76 85	
T. NO. 10, SOUTH DIVISION, part of, being a tract of land in the east part of said township, bounded and described as follows: Beginning on the west line of the town of Cherryfield at the southeast corner of land said to be owned by A. Campbell & Co., et als, and at a point about 560 rods south of the south line of the town of Deblois; thence south on the west line of the town of Cherryfield 220 rods, more or less, to land said to be owned by F. W. Goodwin: thence west 72 rods, more or les [‡] , to the southeast corner of land said to be owned by M. L. Robinson; thence north along the east line of said Robinson's land 220 rods, more or less, to the south line of said Campbell, et als; thence east along the south line of said Campbell's land 72 rods, more or less, to the point of beginning. Said described land is reputed to be owned by Truman Leighton and contains one hundred acres, more or less	Seventy-five cents	. 75	HOUSE—No. (
T. NO. 10, SOUTH DIVISION, part of, being a tract of land lying in the northeast part of said township, bounded and described as follows: Beginning at the northwest corner of land said to be owned by Truman Leighton; thence south along the west line of said Leighton's land 220 rods, more or less; thence west 180 rods, more or less; thence north 220 rods, more or less, to south line of land said to be owned by A. Campbell, et als; thence east along the south line of said Campbell 180 rods to the point begun at. Said land is reputed to be owned by M. L. Robinson and contains two hundred sixty acres, more or less	One dollar and ninety-five cents	1 95	676.
T. NO. 10, SOUTH DIVISION, part of, being one of the settlers' lots, so called, in the southeast part of said township near the Cherryfield road. Said lot is reputed to be owned by Frank E. Small and contains one hundred fifty acres, more or less	One dollar and twelve cents	1 12	

* HANCOCK COUNTY WILD LANDS-Continued.

Townships.	Tax.		
T. NO. 10, SOUTH DIVISION, part of, being one of the settlers' lots, so called, in the southeast part of said township near the Cherryfield road. Said lot is reputed to be owned by George S. Downing and contains one hundred thirty-nine acres, more or less	One dollar and four cents	1 04	
T. NO. 10, SOUTH DIVISION, part of, being one of the settlers' lots, so called, in the southeast part of said township near the Cherryfield road. Said lot is reputed to be owned by Aaron T. Worster and contains fifty acres, more or less	Thirty-eight cents	88	H
T. NO. 10, SOUTH DIVISION, part of, being one of the settlers' lots, so called, in the southeast part of said township. Said lot is reputed to be owned by Hattie Worster and contains twenty- eight acres, more or less	Twenty-one cents	21	HOUSE-
T. NO. 10. SOUTH DIVISION, part of, being the "Tilden Block," so called, in common and undivided. Said lot lies near the center of the township and is bounded on all sides by land said to be owned by F. W. Goodwin. Said lot is reputed to b e owned by Campbell and Nash and contains two hundred sixty acres, more or less	One dollar and ninety-six cents	196	–No. 676.
T. NO. 10. SOUTH DIVISION, part of, being a lot of land lying near the center of said township, and at the westerly end of Spring River Lake, bounded on the north by Spring River Lake; on the east by land said to be owned by F. W. Goodwin; on the southerly side by the Cherryfield road and on the west by land said to be owned by F. W. Goodwin. Said lot is reputed to be owned by Jacob Bailey and contains thirty acres, more or less	• Twenty-two cents	22	
T. NO. 10. SOUTH DIVISION, part of, being a small lot of land reserved for a camp lot lying near the east end of Spring River Lake on the east side of Tunk Bridge. Said lot is reputed to be owned by Mary J. Dutton and contains ten acres, more or less	Eight cents	08	

ю

T. NO. 10, SOUTH DIVISION, part of, being a tract of land in the southwest corner of said township, bounded and described as follows: Beginning at the southwest corner of said township; thence running east on the line between said township and T. No. 7, South Division, 307 rods, more or less, to the west line of land said to be owned by E. P. Grimes; thence north 220 rods; thence west 307 rods, more or less, to the east line of T. No. 9, South Division; thence south along said east line of T. No. 9, South Division; 220 rods, more or less, to the point of beginning. Said described tract is reputed to be owned by E. P. Grimes and contains four hundred twenty-five acres, more or less Three	ee dollars and eighteen cents
T. NO. 10, SOUTH DIVISION, part of being a tract of land in the southwest part of said township, bounded and described as follows: Beginning on the west line of said township; thence east 307 rods, more or less, to the west line of land said to be owned by E. P. Grimes; thence north along the west line of said Grimes' land 340 rods, more or less; thence west 307 rods, more or less, to the west line of said township; thence east in the west line of said Grimes' land 340 rods, more or less; thence west 307 rods, more or less, to the west line of said Grimes' land 340 rods, more or less; thence south along the west line of said T. No. 10, S. D.; thence south along the goint of beginning. Said land is reputed to be owned by Eugene Danforth and contains six hundred fifty-four acres, more or less	r dollars and ninety-one cents
F. NO. 10, SOUTH DIVISION, part of, being a tract of land in the southwest part of said township bounded and described as follows: Beginning on the west line of T. No. 10, S. D., 560 rods from the southwest corner of said township and on the north line of land said to be owned by Bugene Danforth; thence east along the north line of said Danforth 400 rods; thence north 400 rods, more or less; thence west 400 rods, more or less, to the west line of T. No. 10, S. D.; thence south along the west line of said T. No. 10, S. D.; thence south along the west line of said T. No. 10, S. D.; towned by the Franklin Land, Mill & Water Co., and contains one thousand acres, more or less	en dollars and fifty cents

×. .

HANCOCK COUNTY WILD LANDS-Continued.

¥ •

٠

Townships.	Tax.		
T. NO. 10, SOUTH DIVISION, part of, being a tract of land lying in the west part of said township, bounded and described as follows: Beginning on the west line of said township at a point 960 rods from the southwest corner of said township and on the north line of land said to be owned by the Franklin Land, Mill & Water Co.; thence east along said north line 256 rods to the west line of land said to be owned by F. W. Good- win, et al; thence north along the west line of said Goodwin, et al, 200 rods, more or less; thence west 256 rods to the west line of T. No. 10, S. D.; thence south along said west line of T. No. 10, S. D., 200 rods, more or less, to the point begun at. Said described land is reputed to be owned by E. P. Grimes and contains three hundred twenty acres, more or less.	Two dollars and forty cents	2 40	HOUSE-
T. NO. 10, SOUTH DIVISION, part of, being a tract of land in the southwest part of said township bounded and described as follows: Beginning on the south line of said township 307 rods, more or less, from the southwest corner of said township; thence north 560 rods, more or less, to the south line of land said to be owned by the Franklin Land, Mill & Water Co.; thence east along the south line of said Franklin Land, Mill and Water Co. land 93 rods, more or less; thence north along the east line of said Franklin Land, Mill & Water Co., 400 rods, more or less, to the south line of said Goodwin's land 322 rods, more or less, to the west line of said Goodwin's land; thence south 760 rods, more or less; thence northwesterly 220 rods, more or less; thence south 308 rods; thence east 16 rods, more or less; thence south 308 rods; thence east 16 rods, more or less; thence west along said line to the point begun at. Said described land is reputed to be owned by E. P. Grimes and contains two thousand seven hundred fifty acres	Twenty dollars and sixty-two cents	20 62	—No. 676.

....

T. NO. 10, SOUTH DIVISION, part of, being a tract of land in the west part of said township, bounded and described as follows: Beginning on the north line of land said to be owned by the Franklin Land, Mill & Water Co. 256 rods, more or less, from the west line of said T. No. 10, S. D.; thence east following the course of the said company's north line 544 rods, more or less; thence north 228 rods, more or less; thence west 544 rods, more or less; thence south 228 rods, more or less, to the point begun at. Said described land is reputed to be owned, in common and undivided, by Grimes & Goodwin, and contains eight hundred acres, more or less.	Six dollars	6 0 0	
T. NO. 16, MIDDLE DIVISION, part of, being sections 1 and 2, in said township. Said sections are reputed to be owned by Whitcomb, Haynes & Co., and contain one thousand two hun- dred eighty acres, more or less	Seven dollars and sixty-eight cents	768	Н
T. NO. 16, MIDDLE DIVISION, part of, being sections 3, 4 and 7, with the exception of a fifty-acre lot in said section 7; north half of section 8; sections 11. 17 and 19, and the north half and southeast quarter of section 10; that part of the northeast quar- ter of section 22 and the southeast quarter of section 16 lying east of the Narragaagas river; sections 23, 25, 26, 37, 28, 29, 31, 32; the north half of section 33; sections 34 and 35, in common and rudivided. Said described land is reputed to be owned by A. Campbell & Co., et als, and contains eleven thousand four hun- dred seventy acres, more or less	Sixty-eight dollars and eighty-two cents	68 82	IOUSE-No. 676
T. NO. 16, MIDDLE DIVISION, part of, being sectison 5, 6 and 12, in said township, reputed to be owned by A. L. Stewart & Sons and containing one thousand nine hundred twenty acres, more or less	Bleven dollars and fifty-two cents	11 52	·
T. NO. 16, MIDDLE DIVISION, part of, being the south half of section 8; the southwest quarter of section 10; section 24; and that part of section 36 lying west of the Narragnagas river, all of said land being owned in common and undivided. Said land is reputed to be owned by Stewart & Wyman and contains one thousand two hundred twenty acres, more or less	Seven dollars and thirty-two cents	7 32	

٠

Į0

HANCOCK COUNTY WILD LANDS-Continued.

Townships.	Tax.		
T. NO. 16, MIDDLE DIVISION, part of, being the east part of section 13, section 14, south half of section 15, and that part of the south half of section 16 lying west of the Narraguagas river. the east part of section 20, all of section 21 and that part of the north half of section 22 lying west of the Narraguagas river. Said land is reputed to be owned by Jasper Wyman and contains two thousand seven hundred four acres, more or less	Sixteen dollars and twenty-two cents	16 22	
T. NO. 16, MIDDLE DIVISION, part of, being section 30 in said township, reputed to be owned by Jasper Wyman & Son and containing six hundred forty acres, more or less	Three dollars and eighty-four cents	3 84	HOU
T. NO. 16, MIDDLE DIVISION, part of, being that part of section 36 lying east of the Narraguagas river. Said land is reputed to be owned by W. M. Nash and contains five hundred forty acres, more or less	Three dollars and twenty-four cents	3 24	ÚSEN
T. NO. 16, MIDDLE DIVISION, part of, being section 18, the west part of section 20 and the south half of section 33. Said land is reputed to be owned by A. Campbell & Co., and contains one thousand four hundred acres, more or less	Eight dollars and forty cents	8 40	0. 676.
T. NO. 16, MIDDLE DIVISION, part of, being section 9 in said township, in common and undivided. Said section is reputed to be owned by the William Freeman estate, et al, and contains six hundred forty acres, more or less	Three dollars and eighty-four cents	3 84	
T. NO. 16, MIDDLE DIVISION, part of, being the west part of section 13 in said township, containing two hundred sixteen acres, more or less	One dollar and thirty cents	1 30	

4

~

	30	
One hundred fifteen dollars and ninety-two cents	115 92	
Ten dollars and seventy-four cents	10 74	HOUSE—N
	1 92	Vo. 676.
	Thirty cents One hundred fifteen dollars and ninety-two cents Ten dollars and seventy-four cents	Thirty cents

.

III

HANCOCK COUNTY WILD LANDS-Continued.

Townships.	Tax.		
T. NO. 22, M. D., part of, being a tract of land in the east part of said township, bounded and described as follows: Beginning on the east line of said township two miles, more or less, from the northeast corner of said township and on the south line of land said to be owned by A. Campbell, et als; thence west along the south line of A. Campbell & Co., et als, one mile and a half, more or less; thence south two miles and a half, more or less; thence east one and a half miles to the east line of T. No. 22, M. D.; thence north along said east line two miles, more or less, to the point begun at. Said land is reputed to be owned by G. R. Campbell & Co., and contains two thousand four hundred acres, more or less.	Fourteen dollars and forty cents	14 40	H(
T. NO. 22, M. D., part of, being a tract of land bounded and described as follows: Beginning at the southwest corner of the town of Beddington; thence north along said west line one mile and a half, to the south line of land said to be owned by; G. R. Campbell & Co.; thence west along the south line of said Campbell and ald filles, more or less; thence north along the west line of said Campbell two and a half miles, more or less, to the south line of said Campbell one-half mile, more or less, to the south line of said Campbell one-half mile, more or less, to the northeast corner of the Public Lot lying in the north half of said township; thence northerly along the west line of land of A. Campbell & Co. and A. Campbell & Co., et als, to the south line, more or less, to the east line of T. No. 28, M. D.; thence west along said south line four miles, more or less, to the east line of T. No. 21, M. D.; thence south along said east line six miles, more or less, to the north line, is more or less, to the point begun at, excepting from said description the Public Lots, in said township, of 960 acres. Said described land is reputed to be owned by Whitcomb, Haynes & Co., and contains, exclusive of Public Lots, seventeen thousand one hundred twenty acres, or public Lots, seventeen thousand one hundred twenty acres.	Due hundred two dollars and seventy-two cents	102 72	HOUSE—No. 675.

т. ∞	NO. 22, M. D., part of, being a lot of land lying on the east line of said township, being that parcel of land containing Chalk Pond. Said lot contains one hundred ninety-five acres, more or less	One dollar and three cents	1 03	
T.	NO. 28, M. D., part of, in common and undivided, being the "two-mile strip," so called, in the east part of said township, bounded and described as follows: On the north by the south line of T. No. 34, M. D.; on the east by the west line of T. No. 29, M. D.; on the south by the north line of T. No. 22, M. D.; on the west by land said to be owned by J. W. M. & F. C. Nash and by the Public Lots, not including in said description a ticket lot, so called, numbered 33 and containing 160 acres. Said described land is reputed to be owned by W. M. Nash, et als, and contains, exclusive of said ticket lot, seven thou- sand five hundred twenty acres, more or less	Seventy-eight dollars and ninety-six cents	78 96	
T.	NO. 28, M. D., part of, in common and undivided, being the half-mile strip, so called, in the east half of said township, bounded and described as follows: On the north by the south line of T. No. 34, M. D.; on the east by the two-mile strip, so called, and said to be owned by W. M. Nash, et als; on the south by the north line of T. No. 22, M. D.; on the west by land said to be owned by Whitcomb, Haynes & Co., not in- cluding in said description that part of the Public Lots that lie within the bounds of said half-mile strip here described. Said strip is reputed to be owned by J. W. M. & F. C. Nash and contains, exclusive of said Public Lots, one thousand six hundred acres, more or less.	Sixteen dollars and eighty cents	16 80	HOUSE—No. 676.
т.	NO. 28, M. D., part of, being the west part of said township, bounded and described as follows: On the north by the south line of T. No. 34, M. D.; on the east by the half-mile strip, so called, and said to be owned by J. W. M. & F. C. Nash; on the south by the north line of T. No. 22, M. D.; on the west by the east line of the town of Aurora. Said land is reputed to be owned by Whitcomb, Haynes & Co., and contains, exclusive of Public Lot, twelve thousand nine hundred nineteen acres, more or less	One hundred thirty-five dollars and sixty-five cents	135 65	

• --

HANCOCK COUNTY WILD LANDS-Continued.

Townships.	Tax.	
T. NO. 28, M. D., part of, being lot 33, a ticket lot, so called, in common and undivided, lying northeast of and cornering on the Public Lot that lies in the south half of said township. Said lot is reputed to be owned by Nichols & Campbell and contains one hundred sixty acres, more or less	One dollar and sixty-eight cents	1 68
T. NO. 32, M. D., part of, being a strip of land in the eastern part of the township, bounded and described as follows: Beginning at the southeast corner of the town of Greenfield; thence west along the south line of said Greenfield one and a half miles; thence south one mile; thence west 80 rods; thence south one mile; thence east 80 rods to the northwest corner of tleket lot. so called, numbered 19; thence 160 rods in the same direction along the north line of said ticket lot; thence south 160 rods along the north line of said ticket lot; thence south 160 rods along the south line of said ticket lot; thence south there miles and a half to the north line of the town of Amherst; thence east along the north line of freet Pond Plantation; itence north along the west line of said Great Pond Plantation; six miles, to the point of beginning, not including in said description the farm lots of B. F. Jackson and C. H. Jackson, in the north part of said described land. Said described land is reputed to be owned by R. B. Dunning and contains, exclusive of said farm lots, five thousand five hundred sixty acres, more or less	Forty-one dollars and seventy cents	41 70
T. NO. 32, M. D., part of, being a ticket lot, so called, numbered 19, in the northeast quarter of said township, bounded on the north, east and south by land said to be owned by R. B. Dun- ning and on the west by land said to be owned by Whitcomb, Haynes & Co., according to the plan of said township made by Rufus Putnam, in 1786. Said lot is reputed to be owned by Buzzell & Engel, in common and undivided, and contains one hundred sixty acres, more or less.	One dollar and twenty cents	1 20

T. NO. 32, M. D., part of, being a tract of land lying in the easy half of said township bounded and described as follows: Beginning on the south line of the town of Greenfield one and a half miles from the southeast corner of said town; thence south one mile; thence east 80 rods to the west line of ticket lot number 19; thence east 80 rods to the west line of said ticket lot 160 rods and in the same direction three miles and a half to the north line of the town of Amherst; thence west along the north line of the south line of freenfield; thence east along said center line of T. 32, M. D.; thence and a half miles to the center line of Greenfield; thence east along said south line of Greenfield; the point begun at, not including in said description the Public Lots and ticket lot number 28. Said descripted land is reputed to be owned by Whitcomb, Haynes & Co. and countains, with the exceptions noted, four thousand eight hundred acres, more or less.	36 00 H	
T. NO. 32, M. D., part of, being a ticket lot, numbered 23, in the east half of said township, bounded and described as follows: Beginning at the southeast corner of the Public Lot in the north half of said township; thence south 160 rods; thence west 160 rods; thence north 160 rods to the south line of the Public Lot; thence east along the south line of the Public Lot 160 rods to the point begun at. Said lot contains one hundred sixty acres, more or less One dollar and twenty cents	36 00 HOUSE No 1 20 676	
T. NO. 32, M. D., part of being the west half of said township, in common and undivided. Said west half is reputed to be owned by Henry Prentiss estate and contains eleven thousand two hundred acres, more or less	ූර 84 00	`
T. NO. 32, M. D., part of, being a farm lot in the northeast part of said township. Said lot is reputed to be owned by Benj. F. Jackson and contains one hundred acres, more or less Ninety cents	90	
T. NO. 32, M. D., part of, being a farm lot in the northeast part of said township. Said lot is reputed to be owned by M. W. Jack- son and contains one hundred acres, more or less	90	
GREAT POND PLANTATION, (formerly T. No. 33, M. D.), con- taining twenty-two thousand eighty acres, more or less	165 60	I

HANCOCK COUNTY WILD LANDS-Continued.

Townships.	Tax.		
T. NO. 34. MIDDLE DIVISION, part of, being a mile and a half strip in the north half of said township, in common and un- divided, bounded and described as follows: On the north by the south line of township No. 40, M. D.; on the east by the west line of township No. 35, M. D.; on the south by land said to be owned by A. Campbell, and W. M. Nash et als; on the west by the east line of Great Pond Plantation. Said land is reputed to be owned by Eugene Hale, et als, and contains five thousand seven hundred sixty acres, more or less	Sixty-nine dollars and twelve cents	69 12	Η
T. NO. 34, MIDDLE DIVISION, part of, being the south three- quarters of said township, in common and undivided, bounded and described as follows: On the north by land said to be owned by Eugene Hale, et als; on the north by the west line of township No. 35, M. D.; on the south by the north line of form- ship No. 35, M. D.; on the south by the east line of Great Pond Plantation; not including in the above description the ticket lots, so called, numbered 25, 34, 47 and 55, and the Public Lots, the ticket lots and the Public Lots being according to a plan of said township made by Rufus Putnam, in 1786, and recorded in the Land Office of the State of Maine, all of which ticket lots lie in three-quarters of said township, with the exceptions noted, is owned by A. Campbell, W. M. Nash, et als, and con- tains fifteen thousand five hundred twenty acres, more or less	One hundred eighty-six dollars and twenty-four cents	186 24	HOUSE,—No. 676.
T. NO. 34, MIDDLE DIVISION, part of, being a ticket lot, so called, numbered 25 and lying in the south half of said town- ship, according to a survey and plan of said township made and returned to the Land Office of the Commonwealth of Massa- chusetts by Rufus Putnam, in 1786. Said lot is reputed to be owned by A. Campbell & Co., and contains one hundred sixty acres, more or less-	One dollar and ninety-two cents	1 92	

 T. NO. 34, MIDDLE DIVISION, part of, being a ticket lot, so called, numbered 34 according to a survey and plan of said township made and returned to the Land office of the Commonwealth of Massachusetts by Rufus Putnam, in 1786. Said lot is reputed to be owned by Whitcomb, Haynes & Co., and contains three hundred twenty acres, more or less T. NO. 34, MIDDLE DIVISION, part of, being two ticket lots, so called, numbered 47 and 55, according to a survey and plan of said township made by Rufus Putnam, in 1786. Said lots are not township made by Rufus Putnam, in 1786. Said lots are not by Rufus Putnam, in 1786. Said lots are not by Rufus Putnam, in 1786. Said lots are not said township made by R	
called, numbered 47 and 55, according to a survey and plan of said township made by Rufus Putnam, in 1786. Said lots are	
reputed to be owned by J. W. M. Nash, et al, in common and undivided, and contain three hundred twenty acres, more or less Three dollars and eighty-four cents	
T. NO. 35, MIDDLE DIVISION, part of, being the east half of said township, in common and undivided. Said east half of said township is reputed to be owned by E. B. Curtis, et als, and contains, exclusive of Public Lot, ten thousand eight hundred eighty acres, more or less	HOUSE-
 T. NO. 35, MIDDLE DIVISION, part of, being a tract of land lying in the northwest part of said township, bounded and described as follows: On the north by the south line of township No. 4, M. D.; on the east by land said to be owned by E. B. Curtis, et als; on the south by land said to be owned by L. O'B. Holway, et al, and by the Public Lot; on the west by the east line of township No. 34, M. D. Said land is reputed to be owned by E. B. Curtis, et al, and contains three thousand eight hundred eighty-four acres, more or less Twenty-nine dollars and thirteen cents 	–No. 676.
T. NO. 35. MIDDLE DIVISION, part of, being a tract of land lying in the northwest part of said township, bounded and described as follows: On the north by land said to be owned by M. B. Curtis, et als; on the east by the Public Lot; on the south by land said to be owned by W. M. Nash; on the west by the east line of township No. 34, M. D. Said land is reputed to be owned by L. O'B. Holway, et al, in common and undivided, and	
contains six hundred forty acres, more or less Four dollars and eighty cents 48	

HANCOCK COUNTY WILD LANDS-Continued.

.

• .

Townships.	Tax.	
T. NO. 35, MIDDLE DIVISION, part of, being a tract of land lying in the west part of said township, bounded and described as follows: On the north by land said to be owned by L. O'B. Holway, et al, and by the Public Lot; on the east by land said to be owned by E. B. Curtis, et als; on the south by land said to be owned by A. Campbell & Co.; on the west by the east line of township No. 34, M. D. Said tract is reputed to be owned by W. M. Nash and contains three thousand three hun- dred sixty acres, more or less.	Seventeen dollars and sixty-four cents	17 64
T. NO. 35, MIDDLE DIVISION, part of, being a tract of land in the southwest part of said township, bounded and described as follows: On the north by land said to be owned by W. M. Nash; on the east by land said to be owned by E. B. Curtis, et als; on the south by the north line of township No. 29, M. D.; on the west by the east line of township No. 34, M. D. Said tract is reputed to be owned by A. Campbell & Co., and con- tains three thousand three hundred sixty acres, more or less	Seventeen dollars and sixty-four cents	17 64
T. NO. 39, MIDDLE DIVISION, part of, being a tract of land in the west part of said township, bounded and described as fol- lows: Beginning at the southwest corner of Grand Falls Plan- tation; thence east along the south line of Grand Falls Plana- tion one mile; thence south six miles, more or less, to the north line of Great Pond Plantation; thence west along the north line of Great Pond Plantation one mile to the east line of Green- field; thence north along the east line of Greenfield six miles, more or less, to the point begun at. Said described tract, known as the Farrar Strip, is reputed to be owned by Whitcomb, Haynes & Co., and contains three thousand eight hundred forty acres, more or less.	Thirty-one dollars and sixty-eight cents	31 6 3

811

HOUSE-No. 676.

t d F t b f f S c b C s F a	NO. 39, MIDDLE DIVISION, part of, being that part of said ownship lying east of the Farrar Strip, so called, bounded and lescribed as follows: On the north by the south line of Grand Palls Plantation; on the east by the west line of township No. 0, M. D.; on the south by the north line of Great Pond Plan- ation; on the west by the "Farrar Strip," so called, said to be owned by Whitcomb, Haynes & Co.; excluding from the oregoing description that part of lot 28 lying east of Buffalo Stream, so called; also lots 35, 36 and 51, in said township, said ots being shown upon a survey and plan of said township made by Rufus Putnam, in 1786, and returned by him to the Land Office of the Commonwealth of Massachusetts. The tract de 'uplic Lots, is reputed to be owned by John Cassidy & Son, not contains seventeen thousand three hundred forty acres, more or less	One hundred forty-three dollars and five cents	143 05	HOUSE
ly s L F r	NO. 39, MIDDLE DIVISION, part of, being that part of lot 23 ying east of Buffalo Stream, in said township, according to a purvey and plan of said township made and returned to the and Office of the Commonwealth of Massachusetts by Rufus 'utnam, in 1786. Said lot, known as the "Tannery Lot," is eputed to be owned by the Hancock Leather Co., and contains ne hundred acres, more or less	Three dollars	3 00	USE—No. 676
s n N t	10. 39, MIDDLE DIVISION, part of, being lots 35, 36 and 51, in the bail township, according to a survey and plan of said township made and returned to the Land Office of the Commonwealth of dassachusetts by Rufus Putnam, in 1786. Said lots are reputed to be owned by Dugene Hale, et als, in common and undivided, and contain eight hundred acres, more or less	Six dollars and sixty cents	6 60	76.
v 2 t f o i:	NO. 40. MIDDLE DIVISION, part of, being the entire township with the exception of 20 acres, deeded to the Darling heirs, said 00 acres being two small islands in Nicatous Lake and a small cract of land on the extreme point of the peninsula extending roun the north into said Nicatous Lake. Said township is worned, with the exceptions noted, by Jerome Butterfield, et al, n common and undivided, and contains twenty-two thousand ixty acres, more or less	Two hundred fifteen dollars and eight cents	215 08	

.

.

~

.

HANCOCK COUNTY WILD LANDS-Concluded.

Townships.	Tax.	
T. NO. 40, MIDDLE DIVISION, part of, being a small tract of land on the extreme point of the peninsula extending from the north into Nicatous Lake; also two small islands in said lake. Said land is reputed to be owned by the Darling heirs, and contains twenty acres, more or less.	Twenty cents	20
T. NO. 41, MIDDLE DIVISION, according to a survey and plan of said township made and returned to the Land Office of the Commonwealth of Massachusetts by Rufus Putnam, in 1786. Said township is reputed to be owned by the H. E. Prentiss estate, et als, in common and undivided, and contains twenty- two thousand eighty acres, more or less	Two hundred ninety-eight dollars and eight cents	298 03
BUTTER ISLAND. Said island is reputed to be owned by Harri- man Brothers and contains two hundred sixty acres, more or less	Eight dollars and forty cents	8 40
EAGLE ISLAND. Said island is reputed to be owned by E. C. Quinn and contains three hundred acres, more or less	Fifteen dollars	15 00
SPRUCE HEAD. Said island is reputed to be owned by Mrs. J. S. Eaton and contains two hundred forty acres, more or less	Two dollars and fifty-seven cents	2 57
BEAR ISLAND. Said island is reputed to be owned by Caroline W. Andrews and contains forty acres, more or less	Forty-three cents	43
BEACH ISLAND. Said island is reputed to be owned by Fred A. Carver and contains seventy-five acres, more or less	One dollar and eighty cents	1 80
HOG ISLAND. Said island is reputed to be owned by Fred A. Carver and contains seventy-five acres, more or less	Four dollars and eighty cents	4 80
BRADBURY'S ISLAND. Said island is reputed to be owned by J. M. Vogell and contains one hundred fifty acres, more or less	Three dollars and sixty cents	3 60

120

HOUSE-No. 676.

POND ISLAND, NEAR LITTLE DEER ISLE. Said island is re- puted to be owned by Fred A. Carver, and contains thirty-two acres, more or less	Sixty cents	6 0
WESTERN ISLAND. Said island is reputed to be owned by J. M. Vogell and contains twenty-seven acres, more or less	Sixty cents	60
LITTLE SPRUCE ISLAND. Said island is reputed to be owned by Freeman C. Leadbetter and contains forty acres, more or less	Seventy-five cents	75
MARSHALL'S ISLAND. Said island is reputed to be owned by M. D. Lane and contains eight hundred forty-three acres, more or less	Fifteen dollars	15 00
PICKERING'S ISLAND. Said island is reputed to be owned by Stacy B. Collins and contains three hundred acres, more or less	Nine dollars and ninety cents	9 90
Total	Three thousand two hundred thirty-four dollars and thirty-two cents	\$3,234 32

.

•

HOUSE,—No. 676.

121

.

.

Townships.	Tax.	
No. 3, North Division	Ten dollars and eight cents	\$10 08
No. 4, North Division	Ten dollars and eight cents	10 08
o. 7, South Division	Seventy-eight cents	7 8
0. 10	One dollar and ninety-two cents	1 92
o. 16, Middle Division	Four dollars and thirty-two cents	4 32
o. 22, Middle Division	Four dollars and thirty-two cents	4 32
o. 28, Middle Division	Eight dollars and sixty-four cents	8 64
o. 32, Middle Division	Five dollars and seventy-six cents	5 76
o. 34, Middle Division	Ten dollars and eight cents	10 08
9. 35, Middle Division	Four dollars and thirty-two cents	4 32
o. 39, Middle Division	Six dollars and forty-eight cents	6 4 8
o. 40, Middle Division	Seven dollars and ninety-two cents	792
o. 41, Middle Division	Eleven dollars and fifty-two cents	11 52
Total	Eighty-six dollars and twenty-two cents	\$86 22

•

HANCOCK COUNTY PUBLIC LANDS.

122

KENNEBEC COUNTY.

.

.

Towns.	Tax.	
lbion	One thousand one hundred thirty-nine dollars and twen-	\$1.13
ugusta	ty cents Twenty-two thousand five hundred eighty-eight dollars	1-0
elgrade	and twenty-four cents One thousand four hundred dollars and ninety-seven	22,58
enton	cents One thousand five hundred one dollars and sixty-eight	1,40
elsea	cents Six hundred ninety-six dollars and seventy-eight cents	1,50 69
lina	One thousand six hundred twenty-eight dollars and sixty-	
inton	four cents One thousand seven hundred fifty-three dollars and	1,62
armingdale	twenty-three cents One thousand six hundred forty dollars and twenty-	1,75
uyette	seven cents	1,64 67
urdiner	Eleven thousand twelve dollars and thirty-six cents	11,01
allowell	Four thousand four hundred seventy-eight dollars and	
tchfield	thirteen cents One thousand seventy-eight dollars and thirty-five cents	4,478 1,078
anchester	Eight hundred seventy-three dollars and fifty-four cents	87
onmouth	One thousand nine hundred sixty dollars and twenty-	
ount Vernon	Seven cents One thousand seven dollars and seventy-seven cents	1,960 1,000
ukland	Two thousand nine hundred eighty-five dollars and nine-	
ttston	teen cents One thousand four hundred six dollars and fourteen	2,98
andolph	cents	1,400 901

HOUSE-No. 676.

Tax. Towns. Readfield One thousand five hundred dollars and seventy-seven 1.500 77 cents Rome _____ Three hundred fourteen dollars and seventy-six cents____ 314 76 Sidney _____ One thousand two hundred fifty-three dollars and fifty-1,253 59 nine cents Vassalborough Three thousand one hundred thirty-one dollars and nine-3.131 96 ty-six cents Vienna Three hundred eighty-three dollars and seventy-nine 383 79 cents Waterville Eighteen thousand eight hundred sixty-seven dollars and 18.867 30 thirty cents Wayne Seven hundred four dollars and thirteen cents_____ 704 13 West Gardiner 925 14 Nine hundred twenty-five dollars and fourteen cents_____ 756 18 Seven hundred fifty-six dollars and eighteen cents..... Windsor Winslow Six thousand nine hundred nineteen dollars and twenty-6.919 23 three cents _____ Three thousand eight hundred eighty-six dollars and six-Winthrop _____ 3.886 67 ty-seven cents Forty-seven dollars and forty-five cents_____ 47 45 Unity Pl. _____ Ninety-seven thousand four hundred twenty-one dollars Total _____ \$97.421 31 and thirty-one cents

KENNEBEC COUNTY-Concluded.

HOUSE

-No.

Towns.	Tax.	
Appleton	Seven hundred fifty-one dollars and thirty-six cents Seven thousand one hundred eighty-one dollars and for-	\$751 36
Camden	ty-eight cents	7,181 48
Cushing	Three hundred eighty-seven dollars and thirty-three cents	387 33
Friendship	Six hundred ninety-six dollars and ten cents	6 96 10
Hope	Six hundred eleven dollars and seventy cents	611 70
Hurricane Isle	One hundred seventy-five dollars and fifty-nine cents	17 5 5 9
North Haven	Seven hundred eighty-two dollars and seventy-six cents	782 76
Rockland	Seventeen thousand sixty dollars and eighty-seven cents	17,060 87
Rockport	Four thousand one hundred fifty-four dollars and eighty-	4 154 00
South Thomaston	eight cents One thousand one hundred thirty-four dollars and twen-	4,154 88
St. George	One thousand two hundred eight dollars and twenty-	1,134 2 9
	eight cents	1,208 28
Thomaston	Three thousand eight hundred one dollars and eighty- eight cents	3.801 88
Union	One thousand five hundred thirty-two dollars and fifteen	.,
Vinalhaven	Two thousand one hundred ten dollars and twenty-one	1,532 15
Warren	cents Two thousand five hundred twenty-three dollars and	2,110 21
Washington	nine cents Eight hundred seventeen dollars and four cents	2,523 09 817 04

KNOX COUNTY.

HOUSE-No. 676.

Towns.	Tax.	
Criehaven Pl	Sixty dollars and ninety-two cents	60 92
Matinicus Isle Pl	One hundred sixteen dollars and sixty-eight cents	116 68
Muscle Ridge Pl.	One hundred five dollars	105 00
Total	Forty-five thousand two hundred eleven dollars and six- ty-one cents	\$45,211 61

•

•

KNOX COUNTY-Concluded.

Towns.	Tax.	
Alna	Four hundred ninety-eight dollars and ninety-three cents	\$498 93
Boothbay	One thousand eight hundred twelve dollars and thirty-	1 010 07
Boothbay Harbor	seven cents Two thousand eight hundred seven dollars and sixty-one	1,812 37
Bremen	cents Four hundred fourteen dollars and twenty-nine cents	2,807 61 414 29
Bristol	Two thousand six hundred thirty-seven dollars and thir-	0.007.00
Damariscotta	ty cents One thousand four hundred fifty-one dollars and six	2,637 30
Dresden	cents One thousand forty-six dollars and nine cents	1,451 06 1,046 09
Edgecomb	Five hundred sixty dollars and seventy-nine cents	560 79
Jefferson	One thousand two hundred eighty-six dollars and forty-	
Newcastle	two cents Two thousand forty-seven dollars and sixty-three cents	1,286 42 2,047 63
Nobleborough	Seven hundred thirty-one dollars and forty-five cents	731 45
Somerville	One hundred seventy-nine dollars and eight cents	179 08
Southport	One thousand one hundred forty-eight dollars and twen-	1 1 (2 . 2 .
Waldoboro	ty-six cents Three thousand two hundred ninety-nine dollars and	1,148 26
Westport	thirty-eight cents Two hundred seventy-four dollars and thirty-six cents	3,299 38 274 36

LINCOLN COUNTY.

HOUSE-No. 676.

LINCOLN COUNTY-Concluded.

Towns.	Tax.	
Whitefield	One thousand two hundred fifty dollars and fifty cents	1,250 50
Wiscasset Monhegan Pl	One thousand four hundred forty-six dollars and twenty- three cents One hundred fifteen dollars and seventy-four cents	1,446 23 115 74
Total	Twenty-three thousand seven dollars and forty-nine cents	

OXFORD COUNTY.		
Towns.	Tax.	
Albany		\$471 07
Andover	Seven hundred ninety-two dollars and twenty-nine cents	793 29
Bethel	five cents	2.853 65
Brownfield	Nine hundred forty-three dollars and fifty-one cents	943 51
BuckfieldByron	ty-three cents	1,267 93 290 37
Canton	Nine hundred eighty-five dollars and eighty cents	935-80
Denmark	One thousand two dollars and twenty-three cents	1,002 23
Dixfield Fryeburg Gilead	Two thousand three hundred ninety-seven dollars and thirty cents	$1,183 \ 09$ $2,397 \ 30$
Grafton		353-90 294-73
Greenwood		550 83
Hanover	Two hundred forty-three dollars and fifty-six cents	2 43 56
Hartford	Eight hundred seventy-two dollars and ninety-five cents	872 95
Hebron	One thousand one hundred twenty-nine dollars and sixty	677 75
Hiram	cents One thousand one hundred eighty-two dollars and ninety-	1,129 60
Lovell	- two cents	1,1 82 9 2

٠

OXFORD COUNTY.

HOUSE-No. 676.

Towns.	- Tax.	
Mason	One hundred fifty-eight dollars and fifty-six cents	158 56
Mexico	One thousand seven hundred eighty-three dollars and seventy-four cents Four hundred one dollars and seventy-seven cents	1,783 74 401 77
Norway Oxford	Three thousand nine hundred forty-seven dollars and fifty-nine cents	3,947 59
Paris	cents Four thousand two hundred seventy-four dollars and nine cents	1,445 04 4,274 09
Peru Porter	Seven hundred sixty-three dollars and five cents Seven hundred twelve dollars and seventy-one cents	763 05 712 71
Roxbury	Three hundred thirty-four dollars_and thirty-seven cents Nine thousand seven hundred forty-two dollars and seven	334 37
Stoneham	cents Three hundred thirty dollars and fifty-four cents	9,742 07 330 54
Stow	Four hundred fourteen dollars and twelve cents Eight hundred forty-one dollars and forty cents	414 12 841 40
Sweden	Five hundred four dollars and four cents	504 04
Upton	Three hundred sixty dollars and forty-four cents	360 44

OXFORD COUNTY-Concluded.

, 130

Waterford	Nine hundred twenty-three dollars and ninety-six cents	9 23 96
Woodstock	Eight hundred fifteen dollars and forty-three cents	$815 \ 43$
Milton Pl.	One hundred ninety-seven dollars and seventy cents	197 70
Total	Forty-five thousand four hundred seventy-four dollars and fifteen cents	\$45,474 15

OXFORD COUNTY WILD LANDS.

.

Townships.	Tax.		
FRYEBURG ACADEMY GRANT, part of, being lots 1, 2, 3, 4, 5 and 6, in the fifth range of lots in said grant; lots 4, 6 and 9 in the sixth range of lots in said grant; lots 7, 8, and the north half of lot 2 in the seventh range of lots in said grant; lot 4, in the eighth range of lots in said grant. Said lots are reputed to be owned by Mrs. Lucinda E. Bean and contain one thousand two hundred acres, more or less	Nineteen dollars and eighty cents	\$19 80	НОГ
FRYEBURG ACADEMY GRANT, part of, being lot 1, in the south- east corner of said grant. Said lot contains forty-nine acres, more or less	Eighty-one cents	81	JSE-]
FRYEBURG ACADEMY GRANT, part of, being lot 2 in the south- east part of said grant and lying immediately south of lot 2 in the fifth range of lots in said grant. Said lot contains twenty- one acres, more or less.	Thirty-five cents	35	No. 676.
FRYEBURG ACADEMY GRANT, part of, being lot 5, in the sixth range of lots in said grant. Said lot is reputed to be owned by F. B. Brooks and R. F. Cross, in common and undivided, and contains one hundred acres, more or less	One dollar and sixty-five cents	1 65	
FRYEBURG ACADEMY GRANT, part of, being lot 8, in the sixth range of lots in said grant. Said lot is reputed to be owned by Henry F. Stiles and contains one hundred fifty acres, more or less	Two dollars and forty-eight cents	2 48	
FRYEBURG ACADEMY GRANT, part of, being lot 1 in the seventh range of lots in said grant. Said lot is reputed to be owned by W. A. Farwell, et als, and contains eighty-eight acres, more or less	One dollar and forty-five cents	1 45	

	•		
FRYEBURG ACADEMY GRANT, part of, being lots 1, 2 and 3 and the gore easterly of lot 1, in the eighth range of lots in said township. Said described land is reputed to be owned by Hast- ings Brothers, et al, in common and undivided, and contains two hundred four acres, more or less	Three dollars and thirty-seven cents	3 37	
FRYEBURG ACADEMY GRANT, part of, being lot 7, in the fifth range of lots in said grant; lot 7 in the sixth range of lots in said grant. Said lots are reputed to be owned by Allison Brown and contain one hundred fifty acres, more or less	Two dollars and forty-eight cents	2 48	
FRYEBURG ACADEMY GRANT, part of, being lots 8 and 9 in the fifth range of lots in said grant. Said lots are reputed to be owned by the C. S. Edwards heirs and contain two hundred two acres, more or less	Three dollars and thirty-three cents	3 33	
FRYEBURG ACADEMY GRANT, part of, being lot 1 in the sixth range of lots in said grant. Said lot contains one hundred acres, more or less	One dollar and sixty-five cents	1 65	лоц
FRYEBURG ACADEMY GRANT, part of, being lot 2 in the sixth range of lots in said grant. Said lot contains one hundred acres, more or less	One dollar and sixty-five cents	1 65	U210-1
FRYEBURG ACADEMY GRANT, part of, being lot 3 in the sixth range of lots in said grant. Said lot contains one hundred acres, more or less	One dollar and sixty-five cents	165	No. 676
FRYEBURG ACADEMY GRANT, part of, being lot 3 in the seventh range of lots in said grant. Said lot contains one hundred acres, more or less	One dollar and sixty-five cents	1 65	Ģ
FRYEBURG ACADEMY GRANT, part of, being lot 4 in the seventh range of lots in said grant. Said lot contains one hundred acres, more or less	One dollar and sixty-five cents	165	
FRYEBURG ACADEMY GRANT, part of, being lot 5 in the seventh range of lots in said grant. Said lot contains one hundred acres, more or less	Oue dollar and sixty-five cents	1 65	
FRYEBURG ACADEMY GRANT, part of, heing lot 6 in the seventh range of lots in said grant. Said lot contains one hundred acres, more or less	One dollar and sixty-five cents	1 65	

• 1.

OXFORD COUNTY WILD LANDS-Continued.

~

.

Townships.	Tax.	
FRYEBURG ACADEMY GRANT, part of, being lot 9 in the seventh range of lots in said grant. Said lot contains one hundred acres, more or less	One dollar and sixty-five cents	1 65
FRYEBURG ACADEMY GRANT, part of, being the south half of lot 2 in the seventh range of lots in said grant. Said described land contains fifty acres, more or less	Eighty-three cents	83
RYEBURG ACADEMY GRANT, part of, being lot 5 in the eighth range of lots in said grant. Said lot contains one hundred acres, more or less	One dollar and sixty-five cents	1 65
RYEBURG ACADEMY GRANT, part of, being lot 6 in the eighth range of lots in said grant. Said lot contains one hundred fifty acres, more or less	One dollar and sixty-five cents	1 65
RYEBURG ACADEMY GRANT, part of, being lot 7 in the eighth range of lots in said grant. Said lot contains one hundred acres, more or less	One dollar and sixty-five cents	1 65
RYEBURG ACADEMY GRANT, part of, being lot 1 in the ninth range of lots in said grant. Said lot contains twelve acres, more or less	Twenty cents	2 0
RYEBURG ACADEMY GRANT, part of, being lot 2 in the ninth range of lots in said grant. Said lot contains thirty-six acres, more or less	Fifty-nine cents	59
SRYEBURG ACADEMY GRANT, part of, being lot 3 in the ninth range of lots in said grant. Said lot contains one hundred twelve acres, more or less	One dollar and fifty-one cents	1 51

FRYEBURG ACADEMY GRANT, part of, being lot 4 in the ninth range of lots in said grant. Said lot contains one hundred three acres, more or less	One dollar and thirty-nine cents	1 39	
T. A. NO. 1, (Riley), part of, being lots 1, 2, 3, 4, 5 and that part of lot 6 lying easterly of the height of land in the second range of lots in said township; lots 1, 2, 3, 4, 5, and that part of lot 6 lying easterly of the height of land in the third range of lots in said township; lots 1, 3, 4, 5, 6, and that part of lot 7 lying easterly of the height of land in the fourth range of lots in said township; lots 5, and 6 and that part of lots 7 lying easterly and southerly of the height of land in the furth range of lots in said township; lots 3, 4, 5, 6, 7, and that part of lot 7 lying easterly and southerly of the height of land in the fifth range of lots in said township; lots 3, 4, 5, 6, 7, and that part of lots 3 lying easterly and southerly of the height of land in the sixth range of lots in suid township; lots 1, 3, 4, 5, 6, 7, and that part of lots 3, that part of lots 6 not included in the Public Lot, and lots 7, 8 and 9 in the eight of lots in said township; lots 1, 2, 3, 4, 5, 6, 7, 8 and 9 in the Public Lot, and lots 7, 8 and 9 in the eight 0 in the eight 0 range of lots in said township; lots 1, 2, 3, 4, 5, 6, 7, 8 and 9 in the eight 0 range of lots in said township; lots 1, 2, 3, 4, 5, 6, 7, 8 and 9 in the eight 0 range of lots in said township; lots 1, 2, 3, 4, 5, 6, 7, 8 and 9 in the eight 0 range of lots in said township; lots 1, 2, 3, 4, 5, 6, 7, 8 and 9 in the eight 0 range of lots in said township; lots 1, 2, 3, 4, 5, 6, 7, 8 and 9 in the eight 0 range of lots in said township; lots 1, 2, 3, 4, 5, 6, 7, 8 and 9 in the eight 0 range of lots in said township; lots 1, 2, 3, 4, 5, 6, 7, 8 and 9 in the eight 0 range of lots in said township; lots 1, 2, 3, 4, 5, 6, 7, 8 and 9 in the eight 0 range of lots in said township; lots 1, 2, 3, 4, 5, 6, 7, 8 and 9 in the eight 0 range of lots in said township; lots 1, 2, 3, 4, 5, 6, 7, 8 and 9 in the eight 0 range of lots in said township; lots 1, 2, 3, 4, 5, 6, 7, 8 and 9 in the eight 0 range 0 lots in said township; lots 1, 2, 3, 4, 5, 6, 7, 8 and 9	Three hundred twelve dollars and eighty-eight cents	312 88	HOUSE—No. 676.
T. A, NO. 1, (Riley), part of, being lots 1, 2, 3, 4 and 5 in the first range of lots in said township, according to a survey and plan of said township made by E. McC. Macy, in 1905. Said lots are reputed to be owned by the International Paper Co., et als, in common and undivided, and contain one thousand five hundred twenty-two acres, more or less	Twenty dollars and fifty-five cents	20 55	

OXFORD COUNTY WILD LANDS-Continued.

Townships.	Tax.		
 T. A. NO. 1, (Riley), part of, being lots 6, 7, 8 and 9 in the first range of lots in said township; lots 7, 8 and 9 and that part of lot 6 that lies westerly of the height of land in the second range of lots in said township; lots 7, 8 and 9 and that part of lot 6 lying westerly of the height of land in the third range of lots in said township; lots 8, 9 and that part of lot 6 lying westerly of the height of land in the third range of lots in said township; lots 8, 9 and that part of lot 7 hat lies westerly of the height of land in the third range of lots in said township; lots 8, 9 and that part of lot 7 hat lies westerly of the height of land in the fourth range of lots in said township; lot 9 and that part of lot 8 lying westerly and northerly of the neight of land in the fourth range of lots in said township; lot 9 and that part of lot 8 lying westerly of the height of land in the sixth range of lots in said township; lot 9 and that part of lot 8 lying westerly of the height of land in the sixth range of lots in said township, according to a survey and plan of said township made by E. McC. Macy, in 1905. Said described land is reputed to be owned by the Geo. W. Blanchard & Son Co., and contains four thousand four hundred forty acres, more or less	Twenty-six dollars and sixty-four cents	26 64	HOUSE—No. 676.
T. A. NO. 1, (Kiley), part of, being lots 1 and 3 in the fifth range of lots in said township; lot 1 in the sixth range of lots in said township; the southwest quarter of lot 2 and the east half of lot 3 in the eighth range of lots in said township, according to a survey and plan of said township made by E. McC. Macy, 'n 1905. Said described land is reputed to be owned by the Alonzo Fifield estate and contains eight hundred forty-tive acres, more or less.		5 59 20 28	

 T. A, NO. 1, (Riley), part of, being lot 2 in the fifth range of lots in said township; the east half of lot 2 in the eighth range of lots in said township; the east half of lot 2 in the eighth range of lots in said township, according to a survey and plan of said township made by E. McC. Macy, in 1905. Said lots are reputed to be owned by S. N. Littlehale and contain six hundred sixty-six acres, more or less	15 93	-
T. A, NO. 1, (Riley), part of, being lot 4 in the fifth range of lots in said township, according to a survey and plan of said town- ship made by E. McC. Macy, in 1905. Said lot is reputed to be owned, in common and undivided, by the Alonzo Fifield estate, et al, and contains two hundred eighteen acres, more or less	5 23	
T. A. NO. 1. (Riley), part of, being lot 2 in the seventh range of lots in said township and the northwest quarter of lot 2 in the eighth range of lots in said township, according to a survey and plan of said township made by E. McC. Macy, in 1905. Said described land is reputed to be owned by J. A. Twaddle and contains two hundred eighty-one acres, more or less	3 80	HOUS
T. A. NO. 1. (Riley), part of, being lot 3 in the ninth range of lots in said township, according to a survey and plan of said town- ship made by E. McC. Macy, in 1905. Said lot is reputed to be owned by one Mason and contains two hundred twenty-two acres, more or less	3 00	E—No. 676
 T. A, NO. 1. (Riley), part of, being the north half of lot 9 in the thirteenth range of lots in said township, according to a survey and plan of said township made by E. McC. Macy, in 1905. Said described land is reputed to be owned by T. B. Estes and contains one hundred nineteen acres, more or less	1 ,61	Ğ.
T. A. NO. i. (Rilez), part of, being the south half of lot 9 in the thirteenth range of lots in said township, according to a sur- vey and plan of said township made by E. McC. Macy, in 1905. Said described land is reputed to be owned by Hastings Brothers and contains one hundred fourteen acres, more or less One dollar and fifty-four cents	1 54	
T. A, NO. 1, (Riley), part of, being lot 1 in the fifteenth range of lots in said township, according to a survey and plan of said township made by B. McC. Macy, in 1905. Said lot is reputed to be owned by one Chapman and contains one hundred forty- five acres, more or less	1 96	137

.

Townships.	Tax.	
C. A. NO. 1, (Riley), part of, being the east half of lot 2 in the fifteenth range of lots in said township, according to a survey and plan of said township made by E. McC. Macy, in 1905. Said described land contains fifty-five acres, more or less	Seventy-five cents	75
ANDOVER NORTH SURPLUS, part of, being lots 40, 41, 42, 47, 48, 49 and 50 in said surplus, according to a survey and plan of said surplus made by E. McC. Macy, in 1905. Said lots are reputed to be owned by the International Paper Co., and con- tain seven hundred fifty-eight acres, more or less	Ten dollars and twenty-three cents	10 23
ANDOVER NORTH SURPLUS, part of, being lots 22, 23 and 32 in 310d strp1 s, according to a surver and plan of said surplas made by E. McC. Macy, in 1905. Said lots are reputed to be owned by S. A. Abbott and contain three hundred sixteen acres, more or less	Four dollars and twenty-six cents	4 26
ANDOVER NORTH SURPLUS, part of, being lots 30 and 31 in said surplus, according to a survey and plan of said surplus made by E. McC. Macy, in 1905. Said lots are reputed to be owned by Mrs. C. P. Bartlett and contain two hundred six acres, more or less	' Two dollars and seventy-eight cents	2 78
ANDOVER NORTH SURPLUS, part of, being an irregular lot of land in said surplus lying easterly of and being bounded on the west by the Moody brook, so called; said described lot lying immediately north of lot 34 in said surplus, and being bounded on all sides by land said to be owned by the Umbagog Paper		
Co. Said lot is reputed to be owned by Charles and George Smith and contains eighty-one acres, more or less	One dollar and nine cents	1 09

OXFORD COUNTY WILD LANDS-Continued.

ANDOVER NORTH SURPLUS, part of, being a lot of land in the northwesterly corner of said surplus, bounded and described as follows: Beginning at the northeast corner of the town of Grafton, thence running southerly along the east line of said Grafton to the northwest corner of the Public Lot that lies in the northwest part of said Andover North Surplus; thence easterly along the north line of said Public Lot 160 rods, more		
or less, to the northeast corner of said 'Public Lot; thence east- erly in the same direction 84 rods, more or less; thence north- erly 25 rods to the road leading to the town of Upton; thence northwesterly along said road to the south line of C Surplus, so called; thence westerly along the south line of said C Sur- plus to the point of beginning, according to a survey and plan of said surplus made by E. McC. Macy, in 1905. Said described land is reputed to be owned by E. I. Brown and contains one hundred seventy-four acres, more or less.	Two dollars and thirty-five cents	2 35
ANDOVER NORTH SURPLUS, part of, being lot 24 in said sur- plus, according to a survey and plan of said surplus made by E. McC. Macy, in 1905. Said lot is reputed to be owned by D. A. Marston and contains one hundred fifteen acres, more or less	One dollar and fifty-five cents	HOUSE
ANDOVER NORTH SURPLUS, part of, being an irregular tract of land lying in the west part of said surplus, bounded and described as follows: Beginning at a point on the Andover and Upton road about 375 rods southeasterly from the point at carce such road croases the north line of said Andover. No ru Surplus; thence northerly 35 rods, more or less; thence east- erly 225 rods, more or less; thence southerly 96 rods, more or less; thence westerly 180 rods to the east side off said Andover and Upton road; thence northwesterly along said road to the point of beginning, being lot 7 in said surplus, according to a survey and plan of said surplus made by E. McC. Macy, in 1905. Said lot is reputed to be owned by Charles Chases and contains one hundred thirty-six acres, more or less.	One dollar and eighty-four cents	-No. 676. 1 84
ANDOVER NORTH SURPLUS, part of, being lots 43, 44, 45 and 46 in said surplus, according to a survey and plan of said sur- plus made by E. McC. Macy, in 1905. Said lots are reputed to be owned by the Umbagog Paper Co., and contain four hundred thirty-six acres, more or less	Four dollars and sixty-eight cents	4 68
· · · · · · · · · · · · · · · · · · ·		139

.

OXFORD COUNTY WILD LANDS-Continued.

-

Townships.	Tax.		
ANDOVER NORTH SURPLUS, part of, being a lot of land in the west part of said surplus bounded and described as follows: Beginning at the northwest corner of land said to be owned by R. L. Melcher; thence east along the north line of said Melcher 400 rods, more or less; thence northerly 169 rods, more or less; thence westerly 400 rods, more or less; thence southerly 164 rods, more or less; thence southwesterly 12 rods, more or less, to the point of beginning, according to a survey and plan of said Andover North Surplus made by E. McC. Macy, in 1905. Said described land is reputed to be owned by Charles Chase and contains four hundred twenty-three acres, more or less.	Five dollars and seventy-one cents	5 71	H
ANDOVER NORTH SURPLUS, part of, being a lot of land in the west part of said surplus bounded and described as fol- lows: Beginning at the northwest corner of land said to be owned by H. W. Dunn; thence east along the north line of said Dunn 400 rods, more or less; thence northwesterly 85 rods, more or less; thence northerly 87 rods, more or less; thence westerly 400 rods; thence southerly 87 rods, more or less; thence south- easterly 85 rods, more or less; to the point of beginning, accord- ing to a survey and plan of said surplus made by E. McC. Macy, In 1005. Said land is reputed to be owned by K. L. Mel- cher and contains four hundred thirty-two acres, more or less	Five dollars and eighty-three cents	5 83	HOUSE—No. 676.
ANDOVER NORTH SURPLUS, part of, being a lot of land in the west part of said surplus bounded and described as follows: Beginning at a point on the south line of said surplus 320 rods, more or less, from the southwest corner of said surplus; thence easterly along the south line of said surplus across the Andover and Upton road and the west branch of the Ellis river 400 rods, more or less; thence northwesterly 100 rods, more or less; thence westerly across the west branch of the Ellis river and the Andover and Upton road 400 rods, more or less; thence south- easterly 100 rods, more or less, to the point of beginning, accord- ing to a survey and plan of said surplus made by E. McC. Macy, in 1905. Said described land is reputed to be owned by H. W. Dunn and contains two hundred fifty-two acres, more or less -	Three dollars and forty cents	3 40	

ANDOVER NORTH SURPLUS, part of, being a tract of land in said surplus bounded and described as follows: Beginning at the northwest corner of the town of Byron: thence south along the west line of said town of Byron 640 rods, more or less, to the northeast corner of lot numbered 45 in said surplus; thence west along the north line of lots 45, 46, 47 and 48 in said surplus to the east line of lot 50; thence north along the east line of lot 50 to the north line of lot 50; thence west along the north line of lots 50, 30, 31 and 32 to the northwest corner of lot 32: thence south on the west line of lots 32 and 24 to the north line of the town of Andover: thence west along the north line of the town of Andover to the southeast corner of land said to be owned by H. W. Dunn; thence northerly along the east line of said Dunn, and along the east line of land said to be owned by R. L. Melcher and along the east line of land said to be owned by Charles Chase 441 rods, more or less, to the northeast corner of said Chase's land: thence west along said Chase's land 400 rods, more or less; thence southerly along the west line of said Chase's land and along the west line of said Melcher's land, and along the west line of said Dunn's land 448 rods, more or less, to the north line of Andover West Surplus: thence west on the north line of said Andover West Surplus 320 rods, more or less, to the east line of the town of Grafton: thence northerly along the east line of the town of Grafton to the southwest corner of the Public Lot that lies in the west part of said Andover North Surplus; thence easterly along the south line of the Public Lot 172 rods, more or less, to the southeast corner of said Public Lot; thence northerly along the east line of the Public Lot 320 rods, more or less, to the northeast corner of the Public Lot: thence easterly along the south line of land said to be owned by E. I. Brown 84 rods, more or less; thence northerly along the east line of said Brown's land 25 rods, more or less, to the Andover and Upton road; thence northerly along said road to the south line of C Surplus; thence easterly along the south line of said C Surplus and Township C to the point of beginning; excepting, however, from said description a lot of 81 acres said to be owned by Charles and George Smith. on the east side of the Moody brook and lying immediately north of lot 34; also excepting a lot of 136 acres lying on the east side of the Andover and Upton road in the northwest part of said surplus, and said to be owned by Charles Chase, according to a survey and plan of said surplus made by E. McC. Macy, in 1905. Said described land is reputed to be owned by the Umbagog Paper Co., and contains twelve thousand two hundred fourteen acres, more or less------

One hundred sixty-four dollars and eighty-nine cents____

OXFORD COUNTY WILD LANDS-Continued.

Townships.	Tax.		
ANDOVER WEST SURPLUS, part of, being the entire surplus with the exception of the north part of lots 1, 2 and 3 and the northeast part of lot 4 in the first range of lots in said surplus, (known as the Stoddard Lots), according to a survey and plan of said surplus made by E. McC. Macy, in 1905. Said described land, with the exception noted, is reputed to be owned by the Umbagog Paper Co., and contains six thousand two hundred fifty-two acres, more or less	Eighty-four dollars and forty cents	84 43	H
ANDOVER WEST SURPLUS, part of, being the north part of lots 1, 2 and 3 and the northeast part of lot 4 in the first range of lots in said surplus, and known as the Stoddard Lots, accord- ing to a survey and plan of said surplus made by <i>E</i> . McC. Macy, in 1905. Said described land is reputed to be owned by H. W. Dunn and contains one hundred sixty-four acres, more or less	Two dollars and twenty-one cents	2 21	OUSE—No.
TOWNSHIP C, in common and undivided, according to a survey and plan of said township made by John Peabody, in 1792. Said township is reputed to be owned by D. Pingree, et als, and contains, exclusive of Public Lot, twenty-six thousand eight hundred fifty-one acres, more or less	Six hundred four dollars and fifteen cents	60 4 15	676.
C SURPLUS, in common and undivided, according to a survey and plan of said township made by F G. Quincy, in 1894. Said sur- plus is reputed to be owned by D. Pingree, et als, and contains, exclusive of Public Lot, ten thousand three hundred acres, more or less	Two hundred forty-seven dollars and twenty cents	247 20	
T. NO. 4, R. 1, W. B. K. P., (Richardsontown), in common and un- divided, according to a survey and plan of said township made by J. W. Sewall, in 1886. Said township is reputed to be owned by Coe & Pingree and contains, exclusive of Public Lot, twenty- three thousand four hundred eighty acres, more or less	Four hundred ninety-three dollars and eight cents	493 08	

 K. P.), containing thirty thousand seven hundred thirty acremore or less C. NO. 4, R. 2, W. B. K. P., (Adamstown), according to a surve 	Five hundred ninety-nine dollars and twenty-four cents	5 9 9`
and plan of said township made and returned to the Lan Office of the State of Maine by Ephraim Ballard, et al, in 179 Said township is reputed to be owned by the Berlin Mills CC et als, in common and undivided, and contains, exclusive of Public Lot, twenty-two thousand eighty acres, more or less	ă 4. 	993
JNCOLN PLANTATION, (formerly T. No. 5, R. 2, W. B. K. P. according to a survey and plan of said plantation made b Daniel Barker, in 1875. Said plantation contains twenty-or thousand four hundred fifty-three acres, more or less	y le	450
C. NO. 4, R. 3, W. B. K. P., (Lower Cupsuptic), in common an undivided, according to a survey and plan of said townshi made by Noah Barker, in 1860. Said township is reputed be owned by Coe & Pingree and contains, exclusive of Publ Lot, twenty-one thousand acres, more or less		567
C. NO. 5, R. 3, W. B. K. P., (Parkertown), being the entire town ship, with the exception of the Public Lot and the State Lo so called, said State Lot being number 3 of the lots set off b John M. Wilson, et als, Commissioners appointed by the S preme Judicial Court for Oxford County, in 1849. Said town ship, with the exceptions noted, is reputed to be owned by th Berlin Mills Co., and contains twenty-two thousand three hu dred ninety-seven acres, more or less	t, y 1- 1- 1- 1- 1-	503
C. NO. 5, R. 3, W. B. K. P., (Parkertown), part of, being the Star Lot, so called, in common and undivided, being lot number 3 of the lot set off by John M. Wilson, et als, Commissionen appointed by the Supreme Judicial Court for Oxford Count, in 1849, according to the survey and plan of said lot recorde in the Oxford County Registry of Deeds. Said lot is repute to be owned by Coe & Pingree and contains three hundre twenty acres, more or less.	of 7. d d d	

HOUSE-

OXFORD COUNTY WILD LANDS-Continued.

×e

Townships.	Tax.	
F. NO. 4, R. 4, W. B. K. P., (Upper Cupsuptic), in common and undivided, according to a survey and plan of said township made by Ephraim Ballard, et al. Said township is reputed to be owned by Coe & Pingree and contains, exclusive of Public Lot, twenty-five thousand nine hundred eighty-seven acres, more or less	Five hundred six dollars and seventy-five cents	506 75
NO. 5, R. 4, W. B. K. P., (Lynchtown), being the entire town- ship with the exception of the Public Lot and the State Lot, so called, said State Lot being number 2 of the lots set off by John M. Wilson, et als, Commissioners appointed by the Su- preme Judicial Court for Oxford County, in 1849. Said town- ship, with the exceptions noted, is reputed to be owned by the Berlin Mills Co., and contains twenty-three thousand one hun- dred fifty-six acres, more or less	Four hundred sixteen dollars and eighty-one cents	416 81
NO. 5, R. 4, W. B. K. P., (Lynchtown), part of, being the State Lot, so called, in common and undivided, being lot number 2 of the lots set off by John M. Wilson, et als, Commissioners appointed by the Supreme Judicial Court for Oxford County, in 1849, according to a survey and plan of said lot recorded in the Oxford County Registry of Deeds. Said lot is reputed to be owned by Coe & Pingree and contains three hundred twenty acres, more or less	Five dollars and seventy-six cents	5 76
NO. 4, R. 5, W. B. K. P., (Oxbow), in common and undivided. Said township is reputed to be owned by the American Realty Co., et als, and contains, exclusive of Public Lot, nineteen thousand eight hundred forty-eight acres, more or less	Three hundred twelve dollars and sixty-one cents	312 61
. NO. 4, R. 6, W. B. K. P., (Bowmantown), in common and un- divided. Said township is reputed to be owned by the Ameri- can Realty Co., et als, and contains, exclusive of Public Lot, twenty-four thousand acres, more or less	Three hundred sixty dollars	360 09

144

HOUSE-No. 675.

 T. NO. 5, R. 5, W. B. K. P., (Parmachenee), according to a survey and plan of said township made by Ephraim Ballard, et al, in 1794. Said township is reputed to be owned by the Berlin Mills Co., and contains, exclusive of Public Lot, twenty-one thousand five hundred ninety-nine acres, more or less	Three hundred eighty-eight dollars and seventy-eight cents	388.78	
BATCHELDER'S GRANT, part of, being lots 5, 6, 17, 18, 26, 27 and 28, in what is known as the First Division of said grant. Said lots are reputed to be owned by Mrs. Lucinda E. Bean and contain seven hundred acres, more or less	Ten dollars and fifty cents	10 50	
BATCHELDER'S GRANT, part of, being the First Division of Batchelder's Grant, with the exception of lots 5, 6, 17, 18, 26, 27 and 28, said to be owned by Mrs. L. E. Bean. Said land is reputed to be owned by Hastings Brothers and contains, with the exception noted, two thousand three hundred seventy-six acres, more or less	Thirty-five dollars and sixty-four cents	35 64	HC
BATCHELDER'S GRANT, part of, being certain lots in what is known as the Second Division of said grant, as follows: Lots 1 to 5, inclusive, in the first range; the fractional lots 1 to 5, inclusive, lying northerly of said first range; lots 1 to 5, inclu- sive in the second range; lots 1 to 5, inclusive, in the third range; lots 1 to 5, inclusive, in the fourth range; lots 1 to 5, inclusive, in the fifth range; lots 1 to 5, inclusive, in the sixth range; lots 1 to 5, inclusive, in the fourth range; lots 1 to 5, inclusive, in the eighth range; lots 1 to 5, inclusive, in the ninth range; lots 2 to 5, inclusive, in the seventh range; lots 1 to 5, inclusive, in the eighth range; lots 1 to 5, inclusive, in the ninth range; lots 2 to 5, inclusive, in the tenth range; lots 1 to 5, inclusive, in the eighth range; lots 1 to 5, inclusive, in the twelfth range; lots 1, 2, 4 and 5 in the thirteenth range; lots 1 to 5, inclusive, in the fourteenth range; lots 1 to 5, inclusive, in the eighteenth range; lots 1 to 5, inclusive, in the fighteenth range; lots 1 to 5, inclusive, in the sixteenth range; lots 2, 3, 4 and 5 in the seventeenth range; lots 1 to 5, inclusive, in the eighteenth range; also the following lots in the south part of said Second Division, and not included in any range; lots 5, gore south of lot 5, lots are reputed to be owned by the Hastings Brothers and contain ten thousand two hun- dred six acces, more or less	One hundred fifty-three dollars and nine cents	153 09	HOUSE—No. 676.

I45

OXFORD COUNTY WILD LANDS-Concluded.

•

٠

Townships.	Tax.		
BATCHELDER'S GRANT, part of, being certain lots in what is known as the Second Division of said grant, as follows: Lot 1 in the tenth range; lot 3 in the thirteenth range; lot 1 in the seventeenth range; also the following lots in the south part of said Second Division, and not included in any range: lots 10, 21 and 22. Said lots contain five hundred ninety acres, more or less	Eight dollars and eighty-five cents	8 85	HOUSE-
Total acreage of Batchelder's Grant, 13,872. Total	Seven thousand four hundred thirty-seven dollars and eighty-two cents	\$7,437 82	–No. 676.

-

Townships.	Tax.	
C	Twenty-one dollars and sixty cents	\$21 60
No. 4, R. 1, W. B. K. P	Eighteen dollars and seventy-two cents	18 72
No. 4, R. 2, W. B. K. P	Forty-one dollars and seventy-six cents	41 76
No. 4, R. 3, W. B. K. P	Twenty-four dollars and forty-eight cents	⁻ 24 48
No. 5, R. 3, W. B. K. P	Twenty dollars and sixteen cents	20 16
No. 4, R. 4, W. B. K. P	Twenty-three dollars and four cents	2 3 04
No. 5, R. 4, W. B. K. P	Fifteen dollars and eighty-four cents	15 84
No. 4, R. 5, W. B. K. P	Thirteen dollars and sixty-eight cents	13 68
No. 5, R. 5, W. B. K. P	Ten dollars and sixty-three cents	10 63
No. 4, R. 6, W. B. K. P	Twelve dollars and forty-five cents	12 45
A, No. 1, (Riley)	Eleven dollars and fifty-two cents	11 52
Andover North Surplus	Five dollars and seventy-six cents	5 76
Surplus	Fourteen dollars and forty cents	14 40
Total	Two hundred thirty-four dollars and four cents	\$234 04

OXFORD COUNTY PUBLIC LANDS.

PENOBSCOT COUNTY.

•	Tax.	Towns.
\$ 2 29 31	Two hundred twenty-nine dollars and thirty-one cents	Alton
176 79	One hundred seventy-six dollars and seventy-nine cents	Argyle
57,249 04	Fifty-seven thousand two hundred forty-nine dollars and four cents	Bangor
790 40	Seven hundred ninety dollars and forty-six cents	Bradford
549 91	Five hundred forty-nine dollars and ninety-one cents	Bradley
6,003 49	Six thousand three dollars and forty-nine cents	Brewer
446 9 4	Four hundred forty-six dollars and ninety-four cents	Garlington
89 2 34	Eight hundred ninety-two dollars and thirty-five cents	Jarmel
361 10	Three hundred sixty-one dollars and sixteen cents	arroll
913 69	Nine hundred thirteen dollars and sixty-nine cents	barleston
219 34	Two hundred nineteen dollars and thirty-four cents	lhester
184 77	One hundred eighty-four dollars and seventy-seven cents	lifton
$1.356 \ 16$	One thousand three hundred fifty-six dollars and sixteen cents	orinna
1,350 10 1,319 82	One thousand three hundred nineteen dollars and eighty- two cents	Sorinth
,	Three thousand eight hundred sixty-three dollars and	Dexter
3,863 28 745 07	twenty-eight cents Seven hundred forty-five dollars and seven cents	Dixmont
507 03	Five hundred seven dollars and three cents	Addington
66 43	Sixty-six dollars and forty-three cents	Edinburg

148

-

HOUSE-No. 676.

EnfieldSeven hundred thirty-six dollars and forty-five cents736 45BtnaThree hundred ninety-five dollars and forty-six cents395 46ExeterNine hundred fifteen dollars and fifty-three cents395 46GarlandBight hundred fifteen dollars and fifty-three cents396 83GreenbushThree hundred ninety-dight dollars and six cents251 06GreenfieldOne hundred thirty-one dollars and six cents2300 85HampdenTwo hundred thirty-one dollars and seventy-eight cents.11.47 27HoldenOne hundred twenty-three dollars and seventy-three2.300 85HermonOne thousand three hundred dollars and seventy-three11.47 27HowlandEight hundred seventy-three dollars and twenty cents882 10HudsonThree hundred twenty-nine dollars and twenty cents832 20KingmanThree hundred twenty-four dollars and seventy cents837 07LagrangeSix hundred seventy-seven dollars and seventy cents584 70LagrangeSix hundred seventy-one dollars and seventy-six cents773 10LincolnSeven hundred thirty-four dollars and sevents587 07LeeThree hundred thirty-three dollars and sevents733 10LincolnSeven hundred thirty-four dollars and fifty-one cents733 10LincolnSeven hundred thirty-four dollars and fifty-one cents1.788 77LowellFifty-four dollars and fifty-one cents733 10LincolnSeven hundred teglity-four cents1.788 77Kattamisconti				
ExeterNine hundred fifteen dollars and fifty-three cents915 53GarlandEight hundred ninety-eight dollars and forty-three cents986 43GlenburnThree hundred ninety-eight dollars and forty-three cents390 83GreenbushTwo hundred fifty-one dollars and six cents251 06GreenfieldOne hundred thirty-one dollars and seventy-eight cents131 78HampdenTwo thousand three hundred dollars and eighty-five cents2,300 85HermonOne hundred seventy-three dollars and eighty-five cents2,300 85HowlandFour hundred seventy-three dollars and seventy-three1,147 27Four hundred seventy-three dollars and ten cents829 10HudsonThree hundred twenty-four dollars and ten cents332 20KenduskeagFive hundred twenty-four dollars and seventy cents524 70KingmanFour hundred seventy-seven dollars and seventy-six cents671 76LeeThree hundred tipty-seven dollars and seventy-six cents671 76LevantSevent hundred eighty-seven dollars and sevent cents337 07LowellOne hundred dipty-four cents733 10LowellOne thousand seven hundred eighty-eight dollars and1,588 77WathawamkengFour hundred twenty-two dollars and fifty cents121 54MattawamkengFour hundred twenty-two dollars and fifty cents54 84Sorthy-seven centsS1 54 8456 84MattawamkengFour hundred twenty-two dollars and fifty cents54 84Sorthy-seven centsS1 54 8456 84Mattawamken	Enfield	Seven hundred thirty-six dollars and forty-five cents	736 45	
GarlandEight hundred ninety-eight dollars and forty-three cents898 43GlenburnThree hundred ninety dollars and eighty-three cents309 83GreenbushTwo hundred fifty-one dollars and six cents251 06GreenfieldOne hundred thirty-one dollars and seventy-eight cents181 78HampdenTwo thousand three hundred forty-seven dollars and eighty-five cents2,300 85HermonOne thousand one hundred forty-seven dollars and twen ty-seven cents1,147 27HowlandEight hundred twenty-three dollars and twenty-three cents473 73HowlandEight hundred twenty-nine dollars and twenty cents829 10HudsonThree hundred thirty-two dollars and twenty cents524 70KingmanFour hundred seventy-four dollars and seventy cents524 70KingmanFour hundred seventy-seven dollars and seventy cents524 70LeeThree hundred twenty-four dollars and seventy-seven.671 76LevantSix hundred seventy-seven dollars and seventy-six cents737 31LowellOne thousand seven hundred eighty-eight dollars and seventy-seven cents733 10LincolnOne thousand seven hundred eighty-four cents733 12MattamiscontisFifty-four dollars and eighty-four cents1,738 77 Two hundred twenty-seven cents1,738 77 Two hundred twenty-seven centsMattawamkeagFour hundred twenty-two dollars and fifty cents54 84MattawamkeagFour hundred twenty-four dollars and fifty cents54 54MattawamkeagFour hundred twenty-two dollars and fifty cents<	Etna	Three hundred ninety-five dollars and forty-six cents	395 46	
GlenburnThree hundred ninety dollars and eighty-three cents300 83GreenbushTwo hundred fifty-one dollars and six cents251 06GreenfieldOne hundred thirty-one dollars and six cents251 06GreenfieldOne hundred thirty-one dollars and seventy-eight cents.131 78HampdenTwo thousand three hundred dollars and eighty-five cents2,300 85HermonOne thousand one hundred forty-seven dollars and twenty ty-seven cents1,147 27HowlandFour hundred seventy-three dollars and texenty-three centis1,147 27HowlandFive hundred twenty-nine dollars and texenty cents829 10HudsonThree hundred thirty-two dollars and twenty cents829 10KingmanThree hundred twenty-four dollars and seventy cents524 70KingmanFour hundred seventy-seven dollars and seventy cents524 70LagrangeSix hundred seventy-one dollars and seventy-six cents671 76LincolnSeven hundred thirty-three dollars and seventy-six cents733 10LowellOne thousand seven hundred eighty-eight dollars and seventy-seven cents1,738 77MattamiscontisFifty-four dollars and eighty-four cents54 84MattawamkeagFour hundred twenty-two dollars and fifty cents54 84So 88Sevenfy-five dollars and fifty cents54 84	Exeter	Nine hundred fifteen dollars and fifty-three cents	915 53	
GreenbushTwo hundred fifty-one dollars and six cents251 06GreenfieldOne hundred thirty-one dollars and seventy-eight cents131 78HampdenTwo thousand three hundred dollars and eighty-five cents2,300 85HermonOne thousand one hundred forty-seven dollars and twenty-tyree cents1,147 27HoldenFour hundred seventy-three dollars and ten cents473 73HowlandEight hundred twenty-nine dollars and ten cents829 10HudsonThree hundred twenty-four dollars and ten cents524 70KingmanFour hundred seventy-seven dollars and seventy cents524 70KingmanFour hundred seventy-seven dollars and seventy-six cents.671 76LeeThree hundred thirty-three dollars and seventy-six cents733 10One thousand seven hundred eighty-seven dollars and seven cents387 07LevantSeven hundred thirty-three dollars and ten cents733 10One thousand seven hundred eighty-seight dollars and1,788 77LowellTwo hundred eighteen dollars and eighty-four cents218 51MattamiscontisFour hundred twenty-two dollars and fifty cents	Garland	Eight hundred ninety-eight dollars and forty-three cents	898 4 3	
GreenfieldOne hundred thirty-one dollars and seventy-eight cents.181 78HampdenTwo thousand three hundred dollars and eighty-five cents2,300 85HermonOne thousand one hundred forty-seven dollars and twenty-three cents1,147 27HodenToor hundred seventy-three dollars and twenty-three cents1,147 27HowlandEight hundred twenty-nine dollars and ten cents.829 10HudsonThree hundred twenty-four dollars and ten cents.332 20KenduskeagFive hundred twenty-four dollars and seventy cents524 70KingmanFour hundred seventy-seven dollars and seventy cents524 70LagrangeSix hundred seventy-one dollars and seventy-six cents671 76LeeThree hundred thirty-three dollars and sevent cents337 07LevantSeven hundred thirty-three dollars and ten cents733 10LincolnOne thousand seven hundred eighty-eight dollars and seven ty-seven cents1,188 77LowellTwo hundred tighty-four cents1,188 77MattamiscontisFifty-four dollars and eighty-four cents1,285 17MattawamkeagFour hundred twenty-two dollars and fifty cents248 50MaxfieldNinety-five dollars and thirty-eight cents54 84	Glenburn	Three hundred ninety dollars and eighty-three cents	390 83	
HampdenTwo thousand three hundred dollars and eighty-five cents2,300 85HermonOne thousand one hundred forty-seven dollars and twen- ty-seven cents1,147 27HowlandFour hundred seventy-three dollars and seventy-three cents473 73HudsonEight hundred twenty-nine dollars and ten cents332 20KenduskeagFive hundred twenty-four dollars and seventy cents524 70KingmanFour hundred seventy-seven dollars and eighty-one cents477 81LagrangeSix hundred seventy-one dollars and seventy-six cents671 76LeeThree hundred thirty-three dollars and seventy-six cents387 07LevantSeven hundred thirty-three dollars and ten cents733 10LincolnOne thousand seven hundred eighty-four cents733 10LincolnSeven hundred eighteen dollars and fifty-one cents215 51MattamiscontisFifty-four dollars and eighty-four cents215 51MattawamkeagFour hundred twenty-two dollars and fifty cents422 50MaxfieldNinety-five dollars and thirty-eight cents422 50	Greenbush	Two hundred fifty-one dollars and six cents	251 06	
HermonOne thousand one hundred forty-seven dollars and twen- ty-seven cents1,147 27HoldenFour hundred seventy-three dollars and seventy-three cents473 73HowlandEight hundred twenty-nine dollars and ten cents829 10HudsonThree hundred thirty-two dollars and twenty cents332 20KenduskeagFive hundred twenty-four dollars and seventy cents524 70KingmanFour hundred seventy-seven dollars and seventy cents524 70KingmanFour hundred seventy-one dollars and seventy cents671 76LeeThree hundred seventy-one dollars and seventy-six cents671 76LeeThree hundred eighty-seven dollars and ten cents337 07LevantSeven hundred thirty-three dollars and ten cents733 10LincolnOne thousand seven hundred eighty-eight dollars and seventy-seven cents1,788 77LowellTwo hundred eighteen dollars and eighty-four cents215 51MattamiscontisFifty-four dollars and eighty-four cents64 84MattawamkeagFour hundred twenty-two dollars and fifty cents64 84MattawamkeagNinety-five dollars and thirty-eight cents65 88	Greenfield	One hundred thirty-one dollars and seventy-eight cents	131 78	
Holdenty-seven cents1,147 27HowlandFour hundred seventy-three dollars and seventy-three dollars and ten cents473 73HowlandEight hundred twenty-nine dollars and ten cents829 10HudsonThree hundred thirty-two dollars and twenty cents332 20KenduskeagFive hundred twenty-four dollars and seventy cents524 70KingmanFour hundred seventy-seven dollars and eighty-one cents477 81LagrangeSix hundred seventy-seven dollars and seventy-six cents671 76LeeThree hundred thirty-three dollars and seventy-six cents671 76LevantSeven hundred thirty-three dollars and ten cents333 10LincolnOne thousand seven hundred eighty-eight dollars and sevent1,788 77LowellTwo hundred twenty-four dollars and fifty-one cents218 51MattamiscontisFifty-four dollars and eighty-four cents54 84MattawamkeagFour hundred twenty-two dollars and fifty cents54 84MattawamkeagNinety-five dollars and thirty-eight cents54 83	Hampden	Two thousand three hundred dollars and eighty-five cents	2,300 85	
HoldenFour hundred seventy-three dollars and seventy-three cents473 73 Eight hundred twenty-nine dollars and ten centsHowlandFour hundred twenty-nine dollars and ten cents829 10HudsonThree hundred thirty-two dollars and twenty cents332 20KenduskeagFive hundred twenty-four dollars and seventy cents524 70KingmanFour hundred seventy-seven dollars and eighty-one cents477 81LagrangeSix hundred seventy-one dollars and seventy-six cents671 76LeeThree hundred thirty-three dollars and seven cents387 07LevantSeven hundred thirty-three dollars and ten cents733 10LincolnOne thousand seven hundred eighty-eight dollars and seventy-seven cents1,788 77LowellTwo hundred eighty-four cents218 51MattamiscontisFifty-four dollars and eighty-four cents54 84MattawamkeagFour hundred twenty-two dollars and fifty cents54 84MaxfieldNinety-five dollars and thirty-eight cents54 83	Hermon		1 147 97	
HowlandEight hundred twenty-nine dollars and ten cents.829 10HudsonThree hundred twenty-nine dollars and twenty cents.332 20KenduskeagThree hundred thirty-two dollars and twenty cents.524 70KingmanFour hundred seventy-four dollars and seventy cents.524 70KingmanSix hundred seventy-seven dollars and seventy cents.671 76LeeThree hundred eighty-seven dollars and seventy-six cents.837 07LevantSeven hundred thirty-three dollars and ten cents.733 10LincolnOne thousand seven hundred eighty-eight dollars and seventy-seven cents1,783 77LowellTwo hundred eighty-four cents.218 51MattamiscontisFifty-four dollars and eighty-four cents.54 84MattawamkeagFour hundred twenty-two dollars and fifty cents.54 84MaxfieldNinety-five dollars and thirty-eight cents.95 38	Holden	Four hundred seventy-three dollars and seventy-three	-,	
KenduskeagFive hundred twenty-four dollars and seventy cents	Howland			
KingmanFour hundred seventy-seven dollars and eighty-one cents477 81LagrangeSix hundred seventy-one dollars and seventy-six cents671 76LeeThree hundred eighty-seven dollars and seven cents387 07LevantSeven hundred thirty-three dollars and ten cents733 10LincolnOne thousand seven hundred eighty-eight dollars and1,783 77LowellTwo hundred eighteen dollars and fifty-one cents218 51MattamiscontisFifty-four dollars and eighty-four cents54 84MattawamkeagFour hundred twenty-two dollars and fifty cents	Hudson	Three hundred thirty-two dollars and twenty cents	332 20	
Lagrange Six hundred seventy-one dollars and seventy-six cents 671 76 Lee Three hundred eighty-seven dollars and seven cents 387 07 Levant Seven hundred thirty-three dollars and ten cents 733 10 Lincoln One thousand seven hundred eighty-eight dollars and fifty-one cents 733 10 Lowell Two hundred eighty-four cents 213 51 Mattamiscontis Fifty-four dollars and eighty-four cents	Kenduskeag	Five hundred twenty-four dollars and seventy cents	524 70	
Lee Three hundred eighty-seven dollars and seven cents	Kingman	Four hundred seventy-seven dollars and eighty-one cents	477 81	
Levant Seven hundred thirty-three dollars and ten cents	Lagrange	Six hundred seventy-one dollars and seventy-six cents	671 76	
Lincoln One thousand seven hundred eighty-eight dollars and seventy-seven cents 1,783 77 Lowell Two hundred eighty-four dollars and fifty-one cents 218 51 Mattamiscontis Fifty-four dollars and eighty-four cents 54 84 Mattawamkeag Four hundred twenty-two dollars and fifty cents 422 50 Maxfield Ninety-five dollars and thirty-eight cents 95 38	Lee	Three hundred eighty-seven dollars and seven cents	387 07	
Lowell seventy-seven cents 1,783 77 Mattamiscontis Two hundred eighteen dollars and fifty-one cents 218 51 Mattawamkeag Fifty-four dollars and eighty-four cents 54 84 Maxfield Ninety-five dollars and thirty-eight cents 422 50 Seventy-five dollars and thirty-eight cents 95 38	Levant	Seven hundred thirty-three dollars and ten cents	733 10	
Lowell Two hundred eighteen dollars and fifty-one cents 218 51 Mattamiscontis Fifty-four dollars and eighty-four cents 54 84 Mattawamkeag Four hundred twenty-two dollars and fifty cents 422 50 Maxfield Ninety-five dollars and thirty-eight cents 95 38	Lincoln		1 200 122	
Mattawamkeag Four hundred twenty-two dollars and fifty cents	Lowell			
Maxfield Ninety-five dollars and thirty-eight cents 95 38	Mattamiscontis	Fifty-four dollars and eighty-four cents	54 84	
	Mattawamkeag	Four hundred twenty-two dollars and fifty cents	422 50	
Medway One hundred eighty-two dollars and forty-seven cents 182 47	Maxfield	Ninety-five dollars and thirty-eight cents	95 38	
	Medway	One hundred eighty-two dollars and forty-seven cents	182 47	-13

·

،

Towns. Tax. Milford _____ One thousand three hundred ninety-five dollars and twenty-four cents _____ 1.395 24 Millinocket Two thousand six hundred four dollars and thirty-eight cents 2,604 38 Mount Chase Two hundred five dollars and nine cents 205 09 Newburgh Eight hundred two dollars and forty-eight cents_____ 802 48 Newport _____ Two thousand one hundred thirty-three dollars and ninetv-four cents 2,133 94 Old Town Six thousand two hundred one dollars and thirty-six cents 6.201 36 Orono Three thousand two hundred seventy dollars and sixtythree cents _____ 3,270 63 Orrington One thousand two hundred fifty-one dollars and ninetyfive cents 1,251 95 Passadumkeag Two hundred eighty-seven dollars and eighty-four cents__ 287 84 Patten One thousand seven hundred ninety-eight dollars and ninety-two cents 1,798 92 Plymouth _____ Five hundred thirty-seven dollars and sixty-one cents___ 537 61 Prentiss Two hundred ninety-five dollars and eighteen cents_____ 295 18 Springfield _____ Three hundred fifty-three dollars and twenty-seven cents 353 27 Stetson _____ Six hundred forty-six dollars and four cents..... 646 04 Veazie Eight hundred fifty-three dollars and sixty-one cents____ 853 61 Winn _____ Four hundred ninety-four dollars and twenty-one cents ... 494 21 Woodville One hundred seventy-four dollars and ninety-eight cents 174 98 Total One hundred thirteen thousand five hundred forty-two dollars and thirty-eight cents______\$113,542 38 .

PENOBSCOT COUNTY-Concluded.

PENOBSCOT COUNTY WILD LANDS.

Townships.	Tax.		
T. NO. 3, R. 1, N. B. P. P., part of, being the east part of said township, as shown by the survey of D. Barker, made in 1859, exclusive of two farms, known as the True farm and the Mal- lett farm, respectively. Said east part of said township, with the exceptions noted, is said to be owned by the Maine Timber- land Co., and contains fourteen thousand two hundred eighty acres, more or less	One hundred thirty-nine dollars and twenty-three cents	\$139 23	
T. NO. 3, R. 1, N. B. P. P., part of, being the True farm, so called, in the northeast part of said township. Said farm is reputed to be owned by C. M. True and contains two hundred acres, more or less	One dollar and ninety-five cents	1 95	HOUS
T. NO. 3, R. 1, N. B. P. P., part of, being the Mallett farm, so called, in the northeast part of said township. Said farm is reputed to be owned by I. J. Mallett and contains two hundred acres, more or less	One dollar and ninety-five cents	1 95	SE—No.
T. NO. 3, R. 1, N. B. P. P., part of, being the west part of said township, as shown by the survey of D. Barker, made in 1859. Said west part is reputed to be owned by Tabor D. Bailey and contains, exclusive of Public Lot, ten thousand six hundred fifty-nine acres, more or less	Ninety-five dollars and ninety-three cents	95 93	676.
LAKEVILLE PLANTATION, (formerly T. No. 4, R. 1, N. B. P. P.), containing thirty-seven thousand acres, more or less	Four hundred sixteen dollars and twenty-five cents	416 25	
T. NO. 5, R. 1, N. B. P. P., in common and undivided, according to a survey and plan of said township made and returned to the Land Office of the State of Maine by Lore Alfred, in 1846. Said township is reputed to be owned by Henry F. Eaton & Sons and contains eleven thousand twenty acres, more or less	Ninety dollars and ninety-two cents	90 92	

T. NO. 2, R. 9, N. W. P., part of, being a tract of land in the north part of said township, bounded and described as follows: Begin- ning at the northwest corner of the Public Lot; thence west along the north line of land of one Rice 320 rods to the east line of the "Ware Tract." so called; thence north along the east line of said "Ware Tract." two miles, more or less, to land said to be owned by the William B. Hayford estate; thence east along the line of said Hayford land one mile; thence east along the line of said Hayford land two miles, more or less, to the point begun at. Said land is reputed to be owned by C. P. Webber and contains one thousand two hundred eighty acres, more or less.	Eleven dollars and fifty-two cents	11 52	
T. NO. 2, R. 9. N. W. P., part of, being a tract of land in the west part of said township, bounded and described as follows: Beginning at the southeast corner of T. No. 3, R. 9, N. W. P., thence north along the east line of said T. No. 3, R. 9, N. W. P., six miles, more or less, to land said to be owned by the William B. Hayford estate; thence east along the south line of said land of the Hayford estate 767 rods, to land said to be owned by C. P. Webber; thence south along the west line of said Web- ber's land and land said to be owned by one Rice six miles, more or less, to the north line of said T. No. 2, R. 8, N. W. P., 790 rods to the point begun at. Said tract, known as the "Ware Tract." is reputed to be owned by C. P. Webber, et als, in common and undivided, and contains nine thousand three hun- dred and thirty-six acres, more or less.	Fighty-four dollars and two cents	84 02	HOUSE-No. 676.

.

.

Townships.	Tax.		
T. NO. 2, R. 9, N. W. P., part of, being a tract of land in the south- east part of said township, bounded and described as follows: Beginning on the south line of said township and on the east line of the "Ware Tract." so called, 700 rods east of the south- west corner of said township; thence north along the east line of the "Ware Tract." so called, four miles, more or less, to the south line of land said to be owned by C. P. Webber; thence east along said south line 320 rods to the west line of the Public Lots; thence south along said west line 320 rods to the south line of the Public Lots; thence east along the said south line of Public Lots 480 rods and thence in the same direction to the west line of the town of Woodville; thence south along the west line of the town of Woodville to the north line of the town of Chester; thence west along the north line of Chester and T. No. 2, R. 8, N. W. P., to the point begun at. Said land is reputed to be owned by one Rice and contains ten thousand two hundred forty acres, more or less	Ninety-two dollars and sixteen cents	92 16	HOUSE—No. 676.
P. NO. 3, R. 9, N. W. P., part of, (easterly division), being that part of said township that was set off by order of the Supreme Judicial Court of Penobscot County to Newall Ware, et als, according to a survey and plan of said township made by Rufus Gilmore, et als, in 1841, and recorded in Penobscot Registry of Deeds, volume 131, page 345. Said land is reputed to be owned by Charles P. Webber, et als, in common and undivided, and contains nine thousand four hundred fifty-six acres, more or			
less	Eighty-five dollars and ten cents	85 10	

I 54

.

	NO. 3, R. 9, N. W. P., part of, (middle division), being that part of said township that was set off by order of the Supreme Judicial Court for Penobscot County to James Hunnewell, according to a survey and plan of said township made by Rufus Gilmore, et als, in 1841, and recorded in Penobscot County Registry of Deeds, volume 131, page 345. Said land is reputed to be owned by Sprague Adams' estate, et als, in common and undivided, and contains eleven thousand seven acres, more or less			
т.	NO. 3, R. 9, N. W. P., part of, (westerly division), being that part of said township that was set off by order of the Supreme Judicial Court for Penobscot County to Fiske, et als, according to a survey and plan of said township made by Rufus Gilmore, et als, in 1841, and recorded in the Penobscot County Registry of Deeds, volume 131, page 345. Said land is reputed to be owned by John Cassidy and contains twelve thousand nine hundred three acres, more or less.	Ninety-nine dollars and six cents	99 06	HOUSE
		One hundred six dollars and forty-five cents	106 45	SD
5	NO. 1. R. 6. W. E. L. S., part of, being the entire township, in common and undivided, according to a survey and plan of said township made and returned to the Land Office of the State of Maine by Lore Alfred, et als, in 1846, not, however, including in said description a section of about one square mile in the south west part of said township, said to be owned by Charles J. Hathaway. Said township, exclusive of the section noted, is reputed to be owned by the American Realty Co., et als, and contains twenty-one thousand four hundred acres, more or less	One hundred seventy-six dollars and fifty-five cents	176 55	3E—No. 676.
1	NO. 1. R. 6. W. E. L. S., part of, being a tract of land in the southwest part of said township, bounded and described as follows: On the north and east by land said to be owned by the American Realty Co., et als; on the south by the north line of Medway; on the west by the east line of T. No. 1, R. 7, W. E. L. S. Said tract is reputed to be owned by Charles J. Hathaway and contains six hundred acres, more or less	Four dollars and ninety-five cents	4 95	

Townships.	Tax.	
T. NO. 2, R. 6, W. E. L. S., (Herseytown), being the entire town- ship with the exception of lot 132. Said township, with the exception noted, is reputed to be owned by the Summit Lum- ber Co., and contains twenty-four thousand six hundred eighty acres, more or less	Four hundred forty-four dollars and twenty-four cents	444 24
T. NO. 2, R. 6, W. E. L. S., (Herseytown), part of, being lot 132, in said township. Said lot is reputed to be owned by Thomas Lawlor and contains one hundred sixty-three acres, more or less	Two dollars and ninety-three cents	2 93
STACEYVILLE PLANTATION, (formerly T. No. 3, R. 6, W. E. L. S.), containing twenty-one thousand acres, more or less	Three hundred fifteen dollars	315 00
T. NO. 6, R. 6, W. E. L. S., part of, being the west half and the northeast quarter of said township, less a strip off the south part of the northeast quarter, containing 1,388 acres, according to a survey and plan of said township made by R. M. Nason, in 1894. Said described land is reputed to be owned by the estate of George and heirs of I. Stetson, et als, in common and undivided, and contains, exclusive of Public Lot, fifteen thou- sand three hundred thirty acres, more or less	One hundred twenty-six dollars and forty-seven cents	126 47
T. NO. 6. R. 6, W. E. L. S., part of, being the southeast quarter of said township and a strip off the south part of the northeast quarter containing 1,388 acres, according to a survey and plan of said township made by R. M. Nason, in 1894. Said described land is reputed to be owned by the Eastern Land Co., and con- tains, exclusive of Public Lot, six thousand eight hundred finety-eight acres, more or less	Fifty-six dollars and ninety-one cents	56 91

•

156

HOUSE-No. 676.

C. NO. 7, R. 6, W. E. L. S., in common and undivided, according to a survey and plan of said township made and returned to the Land Office of the State of Maine by Joseph L. Kelsey, et al in 1832. Said township is reputed to be owned by F. A. Powers et als, and contains, exclusive of Public Lot, twenty-two thou sand one hundred fifteen acres, more or less.		232 21
F. NO. 8. R. 6. W. E. L. S., part of, being the north half of said township, according to a survey and plan made and returned to the Land Office of the State of Maine by Joseph C. Norris in 1826. Said north half is said to be owned by the E. G. Dum estate, et als, in common and undivided, and contains, exclusiv of Public Lot, eleven thousand forty acres, more or less		140 76
F. NO. S. R. 6, W. E. L. S., part of, being the south half of said township, according to a survey and plan of said township made and returned to the Land Office of the State of Maine by Joseph C. Norris, in 1326. Said south half is reputed to b owned by Dr. T. U. Coe, et als, in common and undivided, and contains, exclusive of Public Lot, eleven thousand forty acres		
more or less	One hundred forty dollars and seventy-six cents	140 76

.

1

.

HOUSE-No. 676.

Townships.	Tax.		
T. A, R. 7, W. E. L. S., part of, being a tract of land in the east half of said township bounded and described as follows: Com- mencing at the northeast corner of said township at a cedar post, thence running north 71 degrees west on the north line of said township two miles, 195 rods, to a cedar post; thence south 18 degrees west seven miles, 115 rods, to a cedar post on the south line of said township; thence on said south line 84 degrees east to the southeast corner of said township, at a birch post; thence on the east line of said township north 19 degrees, 30 minutes east, six miles, 256 rods, more or less, to the northeast corner of said township, the place of beginning, excepting therefrom the Fiske lot, so called, in the northeast quarter of said township; also excepting all the land (contain- ing 50 acres, more or less), lying east of the east branch of the Penobscot river; also excepting all of lot 9, excepting that part of said lot deeded by James F. Kimball to Garrett Schenck, et als, recorded in Penobscot Registry of Deeds, volume 758, page 206; also excepting a Public Lot in the south part of said township, ship; also excepting a Dublic Lot in the south part of said township tract, with the exceptions noted, is reputed to be owned by the Great Northern Paper Co., and contains nine thousand six hum- dred sixty-four acres, more or less.	Six hundred dollars	600 00	HOUSE-No. 676.
T. A. R. 7, W. E. L. S., part of, being part of lot 9 in the east part of said township as described in the deed of James F. Kimball to Freeman W. Powers, et als, and recorded in the Penobscot County Registry of Deeds, volume 758, page 237, said lot being delineated on a plan of said township made from a survey by John C. Hutchinson and Joseph Lobley, in 1900. Said part of lot 9 here described is reputed to be owned by Freeman W. Powers, et als, and contains five hundred ninety acres, more or less	Ten dollars and thirty-two cents	10 32	

.

т.	A, R. 7, W. E. L. S., part of, being the Fiske lot, so called, bounded and described as follows: Beginning at the northeast corner of the Public Lot in the northeast quarter of said town- ship and on the east line of same; thence north 71 degrees west, along the north line of the Public Lot, 160 rods; thence north 19 degrees east 104 rods; thence south 71 degrees west l60 rods to the east line of said township; thence south along the town line to the point of beginning, said lot being shown on a plan		
	of said township made from a survey by John C. Hutchinson and Joseph Lobley, in 1900. Said lot is reputed to be owned by Melvin A. Fiske and contains one hundred four acres, more or less	One dollar and eighty-seven cents	1 87
T.	A, R. 7, W. E. L. S., part of, being all of that part of said town- ship lying east of the East Branch of the Penobscot river in said township, according to the division of said township by John C. Hutchinson and Joseph Lobley, in 1900. Said lot is reputed to be owned by Eugenia A. Powers and contains fifty acres,		
	more or less	Ninety cents	90
		· · ·	<u> </u>

•

.

T. A. R. 7. W. E. L. S., part of, being a tract of land in the west part of said township bounded and described as follows: Beginning at a cedar stake on the north line of said township two miles 195 rods from the northeast corner of said township; thence along the north line of said township; north 7.1 degrees west 1.094 rods to the north west corner of said township; thence south 4 degrees west, 1.313 rods along the line between said township A. R. 7, and T. No. 3. Indian Purelase; thence south 86 degreeses east, 531 rods along the line between said township A. R. 7, and Hopkins Academy Grant; thence north 86 degrees west, three miles, 59 rods on the line between said township A. R. 7, and Hopkins Academy Grant; thence south 19 degrees west, the miles, 59 rods on the line between said township A. R. 7, and Hopkins Academy Grant; thence south 19 degrees west, 159 rods to the southwest corner of said town ship; thence south 84 degrees cast along the south line of said township A. R. 7, the division line as run between the east and west part of said township by John C. Hutchinson and Joseph Lobley, in 1900; thence along said division line north 18 degreeses east, 7 miles, 115 rods to the point of beginning, excepting from said description the Rice farm, so called, of 70 acres, on the west branch of the Penobscot river, and the Engenin Powers lot, so called, of 100 acres. Said described tract is according to a division of said township made by John C. Hutchinson and Josept Lobley, in 1900, mills while he exceptions noted, is reputed to be owned by Charles P. Webber, et als, in network as reputed to be owned by Charles P. Webber, et als, in	Townships.	Tax.	
acres, more or less	Beginning at a cedar stake on the north line of said township two miles 195 rods from the northeast corner of said township; thence along the north line of said township north 71 degrees west 1.094 rods to the northwest corner of said township; thence south 4 degrees west, 1.313 rods along the line between said township A, R, 7, and T. No. 3. Indian Purchase; thence south 86 degrees east, 531 rods along the line between said township A, R, 7, and Hopkins Academy Grant; thence south 18 degrees, 30 minutes west, three miles, 153 rods along the line between said township A, R, 7, and Hopkins Academy Grant; thence north 86 degrees west, three miles, 59 rods on the line between said township A, R, 7, and Hopkins Academy Grant; thence north 86 degrees west, three miles, 59 rods on the line between said township A, R, 7, and Hopkins Academy Grant; thence south 19 degrees west, 152 rods to the southwest corner of said town- ship; thence south 34 degrees east along the south line of said township A, R, 7, to the division line as run between the east and west part of said township by John C. Hutchinson and Joseph Lobley, in 1900; thence along said division line north 18 degrees east, 7 miles, 115 rods to the point of beginning, excepting from said description the Rice farm, so called, of 70 acres, on the west branch of the Prenobscot river, and the Eugenia Powers lot, so called, of 100 neres. Said described tract is according to a division of said township made by John C. Hutchinson and Joseph Lobley, in 1900, and, with the exceptions noted, is reputed to be owned by Charles P. Webber, et als, in common and undivided, and contains ten thousand ninety-nine	One bundred fifty one dollars and forty-pine cents	—No. 676.

т. ⊭	A. R. 7, W. E. L. S., part of, being a lot of land in the west part of said township, formerly owned by Engenia Powers, bounded and described as follows: Begrinning at the mouth of Schoodic stream; thence running north 50 degrees west 100 rods along the west branch of the Penobscot river; thence northerly 165 rods; thence north 45 degrees east 70 rods to the bank of Schoodic stream; thence south 6 degrees west along the bank of Schoodic stream; thence to the point begun at. Said lot is reputed to be owned by the Great Northern Paper Co., and contains one hundred acres, more or less	One dollar and fifty cents	1 50	
т.	A. R. 7, W. E. L. S., part of, being a lot of land in the west part of said township, bounded and described as follows: Com- mencing on the north shore of the west branch of the Penobscot river; thence north 19 degrees east 150 rods; thence north 71 degrees west 70 rods; thence south 19 degrees west 186 rods to the west branch of the Penobscot river; thence down the north shore of the west branch of the Penobscot river to the point begun at, according to a survey of said township made by John C. Hutchinson and Joseph Lobley, in 1900. Said described land, known as the Rice farm, is reputed to be owned by the Great Northern Paper Co., and contains seventy acres, more or less	Two dollars and ten cents	2 10	HOUSE—]
т.	NO. 1, R. 7, W. E. L. S., (Grindstone), part of, being the entire township with the exception of a tract of land lying on both sides of the east branch of the Penobscot river and south of the B. & A. R., containing about 640 acres. Said township, with the exception noted, is reputed to be owned, in common and undivided, by J. P. & C. P. Webber, et als, and contains, exclusive of Public Lot, twenty thousand nine hundred sixteen acres, more or less.	Three hundred thirteen dollars and seventy-four cents	313 74	No. 676.
т.	NO. 1, R. 7, W. E. L. S., (Grindstone), part of, being a tract of land lying on both sides of the east branch of the Penobscot river and south of the B. & A. R. R. Said lot is reputed to be owned by the Umbagog Paper Co., and contains six hundred forty acres, more or less	Nine dollars and sixty cents	9 60	

T. NO. 2, R. 7, W. E. L. S., (Soldiertown), part of, being lots 1, 3. 6. 3. 9, 10, 13, 14, 15, 17, 20, 21, 22, 23, 24, 26, 27, 28, 29, 30, 31, 33, 34, 38, 117 and 118, according to a survey and plan of said township made and returned to the Land Office of the State of Maine by Joseph L. Kelsey, in 1829. Said lots are reputed to be owned by Herbert J. Banton, et als, in common and undivided, and contain sixteen thousand eight hundred twenty-five acres, more or less Two hundred fifty-two dollars and thirty-eight cents_____ 252 38 T. NO. 2, R. 7, W. E. L. S., (Soldiertown), part of, being lots 36, 48, and gore in the north part of lot 60. Said land is reputed to be owned by J. W. Cassidy and contains five hundred eightythree acres, more or less Eight dollars and seventy-five cents T. NO. 2, R. 7, W. E. L. S., (Soldiertown), part of, being lot 105, in said township, according to a survey and plan of said township made and returned to the Land Office of the State of Maine by Joseph L. Kelsey, in 1829. Said lot is reputed to be owned by P. T. Dugan, et al, in common and undivided, and contains Three dollars two hundred acres, more of less_____ T. NO. 2, R. 7, W. E. L. S., (Soldiertown), part of, being lot 2 in said township, according to a survey and plan of said township made and returned to the Land Office of the State of Maine by Joseph L. Kelsey, in 1829. Said lot is reputed to be owned by Chas. P. Hazelton, et als, in common and undivided, and contains two hundred acres, more or less Three dollars

Townships.

PENOBSCOT COUNTY WILD LANDS-Continued.

Tax.

162

HOUSE- $-N_0$. 676.

8 75

3 00

T. NO. 2, R. 7, W. E. L. S., (Soldiertown), part of, being lots 106, 116 and 120, in said township, according to a survey and plan of said township made and returned to the Land Office of the State of Maine by Joseph L. Kelsey, in 1829. Said lots are reputed to be owned by S. C. Leslie, Jr., and contain five hundred ninety- three acres, more or less	Eight dollars and ninety cents	8 90	
T. NO. 2, R. 7, W. E. L. S., (Soldiertown), part of, being lots 73, 95, 107 and 115, according to a survey and plan of said township made and returned to the Land Office of the State of Maine by Joseph L. Kelsey, in 1829. Said lots are reputed to be owned by Leslie & Fisher and contain seven hundred eighty-nine acres, more or less	Eleven dollars and eighty-three cents	11 83	
T. NO. 2, R. 7, W. E. L. S., (Soldiertown), part of, being lot 83, in said township, according to a survey and plan of said township made and returned to the Land Office of the State of Maine by Joseph L. Kelsey, in 1829. Said lot is reputed to be owned by the estate of Job Lord and contains two hundred acres, more or less	Three dollars	3 00	HOUSE
T. NO. 2, R. 7, W. E. L. S., (Soldiertown), part of, being lot 32 in said township, according to a survey and plan of said township made and returned to the Land Office of the State of Maine by Joseph L. Kelsey, in 1829. Said lot is reputed to be owned by M. C. Pierce and contains two hundred acres, more or less	Three dollars	3 00	No. 676.
T. NO. 2, R. 7, W. E. L. S., (Soldiertown), part of, being lot 35, in said township, according to a survey and plan of said township made and returned to the Land Office of the State of Maine by Joseph L. Kelsey, in 1829. Said lot is reputed to be owned by Alvin J. Saunders, et al, in common and undivided, and con- tains two hundred acres, more or less	Three dollars	3 00	
T. NO. 2, R. 7, W. E. L. S., (Soldiertown), part of, being lots 11, 12, 85, 90 and 97, in said township, according to a survey and plan of said township made and returned to the Land Office of the State of Maine by Joseph L. Kelsey, in 1829. Said lots are reputed to be owned by Charles P. Webber and contain one thousand eighty-two acres, more or less		16 2 3	

and the second second

•

Townships.	Tax.		
T. NO. 2, R. 7, W. E. L. S., (Soldiertown), part of, being lots 4, 5, 16, 18, 19, 37, 39, 49, 51, 61, 51 and 86, in said township, according to a survey and plan of said township made and returned to the Land Office of the State of Maine by Joseph L. Kelsey, in 1829. Said lots are reputed to be owned by the estates of Wilson Crosby and T. N. Egery, in common and undivided, and contain two thousand four hundred forty-five acres, more or less	Thirty-six dollars and sixty-seven cents	36 67	_
T. NO. 3, R. 7, W. E. L. S., part of, being the north part of said township bounded and described as follows: On the north by the south line of township No. 4, R. 7, W. E. L. S.; on the east by the west line of Stacyville Plantation; on the south by the Ware Strip, so called, said to be owned by Simon B. Gates; on the west by the east line of T. No. 3, R. 8, W. E. L. S., accord- ing to a survey and plan of said township made by Noah Barker, in 1863. Said tract is reputed to be owned by James Adams, et als, in common and undivided, and contains ten thousand one hundred forty-seven acres, more or less	One hundred six dollars and fifty-four cents	106 54	HOUSE—No. 676
T. NO. 3, R. 7, W. E. L. S., part of, being a tract of land near the center part of said township, bounded and described as fol- lows: Beginning on the east line of T. No. 3, R. 8, W. E. L. S.; thence south along said line three-quarters of a mile, more or less, to the north line of land said to be owned by W. G. Crosby heirs; thence east along said north line 1,040 rods, more or less; thence south 368 rods, more or less; thence east 220 rods, more or less; thence north 296 rods, more or less, to the north line of land said to be owned by the Crosby heirs; thence east along said north line 500 rods, more or less, to the west line of 5tacyville one mile, more or less, to the south line of land said to be owned by James Adams, et als; thence west along said south line to the point begun at. Said land is reputed to be owned by Simon B. Gates, and contains three thousand nine nundred one acres, more or less-	Forty dollars and ninety-six cents	40.96	

T. NO. 3, R. 7, W. E. L. S., part of, being a tract of land in the south part of said township, bounded and described as follows: Beginning at the southwest corner of Stacyville Plantation; thence north along the west line of said plantation, to the south line of land said to be owned by S. B. Gates; thence west along said south line 800 rods, more or less; thence south 200 rods, more or less; thence south 200 rods, more or less; thence south 200 rods, more or less; thence west along said south line 1,040 rods, more or less, to the east line of T. No. 3, R. 8, W. E. L. S.; thence south along said east line to the north line 1,040 rods, more or less, that line along said south line 1,040 rods, more or less, the east line of the north line of T. No. 2, R. 7, W. E. L. S.; thence east along said north line to the point begun at. Said described land is reputed to be owned by the W. G. Crosby heirs and contains, exclusive of l'ublic Lot, seven thousand eight hundred ninety-two acres, more or less.	82 8 7	
T. NO. 4, R. 7, W. E. L. S., part of, being the northeast quarter of said township, according to a survey and plan of said town- ship made and returned to the Land Office of the State of Maine by Isaac S. Small, in 1836. Said quarter is reputed to be owned by the American Realty Co., and contains, exclusive of Public lot, five thousand seven hundred ninety-eight acres, more or less	6 0 88	HOUSE_
T. NO. 4, R. 7, W. E. L. S., part of, being the northwest quarter of said township, according to a survey and plan of said town- ship made and returned to the Land Office of the State of Maine by Isaac S. Small, in 1836. Said northwest quarter is reputed to be owned by J. P. & C. P. Webber and contains, exclusive of Public Lot, five thousand seven hundred ninety-nine acres, mor- or less	73 94	-No. 676.
T. NO. 4, R. 7, W. E. L. S., part of, being the south half of said township, according to a survey and plan of said south half made and returned to the Land Office of the State of Maine by Isaac S. Small, in 1836. Said south half is reputed to be owned by D. Pingree, et als, and contains, exclusive of Public Lot, eleven thousand five hundred ninety-seven acres, more or less	86 98	

Townships.	Tax.		
T. NO. 5, R. 7, W. E. L. S., part of, being the northeast quarter of said township, according to a survey and plan of said township made by J. & J. C. Norris, in 1826. Said quarter is reputed to be owned by J. P. & C. P. Webber and contains, exclusive of Public Lot, five thousand five hundred ten acres, more or less	Forty-nine dollars and fifty-nine cents	4 9 59	
T. NO. 5, R. 7, W. E. L. S., part of, being the northwest quarter of said township, according to a survey and plan of said quarter township made and returned to the Land Office of the State of Maine by William Dwelley, Jr., in 1848. Said quarter is reputed to be owned by the Maine Timberland Co., et als, and con- tains, exclusive of Public Lot, five thousand five hundred twen- ty-eight acres, more or less.	Forty-nine dollars and seventy-five cents	49 75	HOUSE-
T. NO. 5, R. 7, W. E. L. S., part of, being the south half of said township, according to a survey and plan of said township made and returned to the Land Office of the State of Maine by J. & J. C. Norris, in 1826. Said south half is reputed to be owned by J. P. & C. P. Webber and contains, exclusive of Pub- lic Lot, eleven thousand fifty-two acres, more or less	Ninety-nine dollars and eighteen cents	99 18	-No. 676.
T. NO. 6, R. 7, W. E. L. S., part of, being the entire township, in common and undivided, with the following exceptions: A lot of land lying in the northeast part of said township containing 720 acres and said to be owned by N. M. Jones, et als; also a lot of land lying in the northwest part of said township, known as "Seboeis Farm," containing 320 acres, and said to be owned by the Palmer Co.; also a lot of land in the southeast corner of said township of 160 acres and said to be owned by Ted Crom- mett; according to a survey and plan of said township made by Fred. Fisk. Said township, with the exceptions noted, is reputed to be owned by the Caleb Holyoke estate, et als, and contains, exclusive of Public Lot, twenty thousand eight hun- dred forty acres, more or less	One hundred eighty-seven dollars and fifty-six cents	187 56	

	0. 6, R. 7, W. E. L. S., part of, being a lot of land in the north-			
to Sa	st part of said township, in common and undivided, according a survey and plan of said township made by Fred. Fisk. id lot is reputed to be owned by N. M. Jones, et als, and con- ins seven hundred twenty acres, more or less	Six dollars and forty-eight cents	648	
we ing Sa	0 6, R. 7, W. E. L. S., part of, being a lot of land in the north- est part of said township, known as "Seboeis Farm," accord- g to a survey and plan of said township made by Fred. Fisk. id lot is reputed to be owned by the Palmer Co., and con- ins three hundred twenty acres, more or less	Two dollars and eighty-eight cents	2 88	
eas Be the 160 ro- eas Sa	D. 6. R. 7, W. E. L. S., part of, being a lot of land in the south- st corner of said township, bounded and described as follows: ginning at the southwest corner of T. No. 6, R. 6, W. E. L. S.: ence north along the west line of T. No. 6, R. 6, W. E. L. S.; ords, more or less; thence west 160 rods; thence south 160 ds to the north line of T. No. 5, R. 7, W. E. L. S.; thence st along the said north line 160 rods to the point begun at, id lot is reputed to be owned by Ted Crommett and contains be hundred sixty acres, more or less.	One dollar and forty-four cents	1 44	HOUSE-
10, see pa co pa an Of Sa als	O. 7, R. 7, W. E. L. S., part of, being sections 3, 4, 5, 6, 7, 8, 9, , 11, 16, 17, 18, 19 and 20, and the west half of section 21; also ctions 29, 30 and 31; also the east part of section 2, being that irt that was set off to Richard Davis, as shown by plan re- rded in the Penobscot County Registry of Deeds, volume 334, ggs 32. The foregoing description is according to a survey hd plan of said township made and returned to the Land fice of the State of Maine by David Haynes, et als, in 1346, id land is reputed to be owned by F. H. & K. Holyoke, et s, in common and undivided, and contains eleven thousand he hundred twenty acres, more or less.	One hundred eight dollars and forty-two cents	105 42	-No. 676.
th su La 184 di	O. 7. R. 7, W. E. L. S., part of, being sections 1, 12, 32, 33, and e west part of section 2, in said township, according to a rrvey and plan of said township made and returned to the and Office of the State of Maine by David Haynes, et als, in 46. Said land is reputed to be owned, in common and un- vided, by the J. H. & St. John Smith heirs and contains three ousand six hundred acres, more or less	Thirty-five dollars and ten cents	85 10	

•

.

•

Townships.	Tax.		
T. NO. 7, R. 7, W. E. L. S., part of, being sections 13, 14, 15, 23, 26, 28, 34, and the east half of section 21, in said township, according to a survey and plan of said township made and returned to the Land Office of the State of Maine by David Haynes, et als. in 1846. Said land is reputed to be owned by the Harriet S. Griswold estate and contains four thousand four hundred eighty acres, more or less.	Forty-three dollars and sixty-eight cents	4 3 6 8	НО
T. NO. 7, R. 7, W. E. L. S., part of, being that part of section 22 that lies west of the outlet of Grand Lake and north of Snow- shoe Lake, according to a survey and plan of said township made and returned to the Land Office of the State of Maine by David Haynes, et als, in 1846. Said part of said section con- tains four hundred twenty acres, more or less	Four dollars and ten cents	4 10	USE-No.
T. NO. 7, R. 7, W. E. L. S., part of, being sections 27, 35 and 36, and that part of section 22 that lies east of the outlet of Grand Lake and east of Snowshoe Lake, according to a survey and plan of said township made and returned to the Land Office of the State of Maine by David Haynes, et als, in 1846. Said land is reputed to be owned by L. A. Buzzell, et als, in common and undivided, and contains two thousand four hundred sixty acres, more or less	Twenty-three dollars and ninety-nine cents	23 9 9	676.
T. NO. 8, R. 7, W. E. L. S., part of, being the north half of said township, with the exception of the north half of section 9, according to a survey and plan of said township made and returned to the Land Office of the State of Maine by Joseph L. Kelsey, in 1832. Said north half, with the exception noted, is reputed to be owned by D. Pingree, et als, in common and un- divided, and contains ten thousand seven hundred twenty-two acres, more or less	One hundred four dollars and fifty-four cents	104 54	

⁴ T. NO. 8, R. 7, W. E. L. S., part of, being the north half of section 9, in said township, according to a survey and plan of said township made and returned to the Land Office of the State of Maine by Joseph L. Kelsey, in 1322. Said half section is reputed to be owned by the estate of Harriet S. Griswold and contains three hundred acres, more or less	Two dollars and ninety-two cents	2 9 2	
T. NO. S. R. 7, W. E. L. S., part of, being the southeast quarter of said township, according to a survey and plan of said township made and returned to the Land Office of the State of Maine by Joseph L. Kelsey, in 1832. Said southeast quarter is reputed to be owned by James Adams, et als, in common and undivided, and contains five thousand eight hundred eighty acres, more or less		57 33	
r. NO. 8, R. 7, W. E. L. S., part of, being the southwest quarter of said township, according to a survey and plan of said township made and returned to the Land Office of the State of Maine by Joseph L. Kelsey, in 1832. Said southwest quarter is reputed to be owned by Lester Dwinel estate, et als, in common and un- divided, and contains, exclusive of Public Lot, four thousand eight hundred eighty acres, more or less		36 6 0	HOUSE-I
EAST PART HOPKINS ACADEMY GRANT, in common and un- divided, according to a survey and plan of said grant made and returned to the Land Office of the State of Maine by David Haynes, in 1846. Said east part is reputed to be owned by the Eastern Land Co., and contains, exclusive of l'ublic Lot, six thousand five hundred acres, more or less		58 50	-No. 676.
WEST PART HOPKINS ACADEMY GRANT, in common and un- divided, according to a survey and plan of said grant made and returned to the Land Office of the State of Maine by David Haynes. in 1846. Said west part is reputed to be owned by T. U. Coe, et al, and contains, exclusive of Public Lot, five thou- sand nine hundred twenty acres, more or less		6 2 16	

•

Townships.	Tax.		
T. NO. 8, R. 8, W. E. L. S., in common and undivided, according to a survey and plan of said township made and returned to the Land Office of the State of Maine by David Haynes, in 1846. Said township is reputed to be owned by the S. F. Hersey estate, et als, and contains twenty-one thousand eighty acres, more or less	Two hundred fifty-two dollars and ninety-six cents	252 96	Н
T. A. RANGES 8 AND 9, W. E. L. S., ("Long A"), according to a survey and plan made and returned to the Land Office of the State of Maine by Joseph Norris, in 1827. Said township is reputed to be owned by Coffin & Pierce, in common and un- divided, and contains seventeen thousand fifty-five acres, more or less	One hundred fifty-three dollars and fifty cents	153 50	HOUSE-N
VEAZIE GORE, so called, according to a survey and plan of said gore made and returned to the Land Office of the State of Maine by Joseph Norris, in 1827. Said gore is reputed to be owned by Coffin & Pierce and contains one thousand acres, more or less	Nine dollars	9 00	6, 676.
T. NO. 3, INDIAN PURCHASE, part of, being lots 4, 5, 6, 8, 11, 14, 15, 16, 18, 21, 25, 20, 31, 32, 33, 34, 35, 37, 38, 39, 40, 41, 47, 54, 55, 57, 66 and 74, according to a survey and plan of said township made and returned to the Land Office of the State of Maine by Isaac S. Small, in 1836. Said lots are reputed to be owned by the Indian Township Syndicate, in common and undivided, and contain five thousand six hundred acres, more or less	Fifty dollars and forty cents	50 4 0	
T. NO. 3, INDIAN PURCHASE, part of, being lots 12, 27, 28, 36 and 46, in said township, according to a survey and plan of said township made and returned to the Land Office of the State of Manne by Isaac S. Small, in 1836. Said lots are reputed to be owned, in common and undivided, by the Indian Township Syndicate, et als, and contain one thousand acres, more or less	Nine dollars	9 00	

T. NO. 3, INDIAN PURCHASE, part of, being lots 1, 2, 13, 43, 5 and 65, according to a survey and plan of said township mad- and returned to the Land Office of the State of Maine by Isaa S. Small, in 1836. Said lots are reputed to be owned by the Indian Township Syndicate, et als, in common and undivided and contain one thousand two hundred acres, nore or less	0 0 0	10 80	
T. NO. 3, INDIAN PURCHASE, part of, being lots 3, 9, 19, 20, 22 23, 24, 26, 30, 44, 56, 64 and 68, according to a survey and plan o said township made and returned to the Land Office of the State of Maine by Isaac S. Small, in 1836. Said lots are reputed to be owned by H. E. Prentiss, et als, in common and undivided and contain two thousand six hundred acres, more or less	f e l	23 40	
T. NO. 3, INDIAN PURCHASE, part of, being lots 93, 94, 95, 96, 97 98, 99, 100, 101, 102, 103, 104, 105, 106, 107, 108, 109, 110, 111, 112, 113 114, 115, 116, 117, 118, 119, 120, 121, 122, 123, 124, 125, 126, 127 and 128 according to a survey and plan of said township made and returned to the Land Office of the State of Maine by Isaac S Sunall, in 1836. Said lots are reputed to be owned by the Apple ton estate, et als and contain seven thousand two hundred access more or less		64 80	HOUSE_
T. NO. 3. INDIAN PURCHASE, part of, being lots 7, 17, 45 and 67 according to a survey and plan of said township made and returned to the Land Office of the State of Maine by Isaac S Small, in 1836. Said lots are reputed to be owned by H. E Prentiss and contain eight hundred acres, more or less	1	7 20	-No. 676.
T. NO. 3, INDIAN PURCHASE, part of, being lot 10, according to a survey and plan of said township made and returned to the Land Office of the State of Maine by Isaac S. Small, in 1836 Said lot is reputed to be owned by F. A. Gilbert and contains two hundred acres, more or less		1 80	
T. NO. 3, INDIAN PURCHASE, part of, being lot 42, according to a survey and plan of said township made and returned to the Land Office of the State of Maine by Isaac S. Small, in 1836 Said lot contains two hundred acres, more or less		1 80	·

171

.

Townships.	Tax.		
T. NO. 4, INDIAN PURCHASE, part of, being lots 5, 27, 28, 29, 37, 43, 44, 46, 51, 52, 53, 55, 56, 57, 59, 60, 64, 66, 73, 74, 82, 99, 100 and 101, according to a survey and plan of said township made and returned to the Land Office of the State of Maine by Isaac S. Small, Jr., in 1836. Said lots are reputed to be owned by the Indian Township Syndicate, in common and undivided, and contain four thousand eight hundred acres, more or less	Fifty dollars and forty cents	50 40	
T. NO. 4, INDIAN PURCHASE, part of, being lots 1, 2, 3, 4, 6, 7, 8, 9, 10, 11, 12, 13, 14, 15, 16, 17, 18, 19, 20, 21, 22, 23, 24, 25, 26, 35, 38, 49, 50, 54, 55, 61, 62, 63, 65, 67, 68, 60, 75, 76, 77, 78, 79, 80, 83, 54, 86, 87, 88, 89, 90, 91, 92, 93, 94, 95, 96, 97, 95, 102, 104, 105, 107, 108, 110, 111, 112 and 113. Said lots are according to a survey and plan of said township made and returned to the Land Office of the State of Maine by Isaac S. Small, Jr., in 1836. Said lots are reputed to be owned by the H. E. Prentiss heirs and contain thirteen thousand six hundred acres, more or less	One hundred forty-two dollars and eighty cents	142 80	HOUSE-No.
T. NO. 4, INDIAN PURCHASE, part of, being lot 32, according to a survey and plan of said township made and returned to the Land Office of the State of Maine by Isaac S. Small, Jr., in 1836. Said lot contains two hundred acres, more or less	Two dollars and ten cents	2 10	676.
T. NO. 4, INDIAN PURCHASE, part of, being lot 33, according to a survey and plan of said township made and returned to the Land Office of the State of Maine by Isaac S. Small, Jr., in 1836. Said lot contains two hundred acres, more or less	Two dollars and ten cents	2 10	
T. NO. 4, INDIAN PURCHASE, part of, being lot 45, according to a survey and plan of said township made and returned to the Land Office of the State of Maine by Isaac S. Small, Jr., in 1836. Said lot contains two hundred acres, more or less	Two dollars and ten cents	2 16	

C. NO. 4, INDIAN PURCHASE, part of, being lot 70, according to a survey and plan of said township made and returned to the Land Office of the State of Maine by Isaac S. Small, Jr., in 1836. Said lot contains two hundred acres, more or less	Two dollars and ten cents	2 10	
C. NO. 4, INDIAN PURCHASE, part of, being lot 106, according to a survey and plan of said township made and returned to the Land Office of the State of Maine by Isaac S. Small, Jr., in 1836. Said lot contains two hundred acres, more or less	Two dollars and ten cents	2 10	
C. NO. 4, INDIAN PURCHASE, part of, being lot 109, according to a survey and plan of said township made and returned to the Land Office of the State of Maine by Isaac S. Small, Jr., in 1836. Said lot contains two hundred acres, more or less	• Two dollars and ten cents	2 10	
C. NO. 4, INDIAN PURCHASE, part of, being lot 36, according to a survey and plan of said township made and returned to the Land Office of the State of Maine by Isaac S. Small, Jr., in 1836. Said lot is reputed to be owned by the heirs of H. Niles and contains two hundred acres, more or less	Two dollars and ten cents	2 10	HOUSE
F. NO. 4, INDIAN PURCHASE, part of, being lot 31, according to a survey and plan of said township made and returned to the Land Office of the State of Maine by Isaac S. Small, Jr., in 1836. Said lot is reputed to be owned by Hathaway & Whittier and contains two hundred acres, more or less	Two dollars and ten cents	2 10	I-No. 676
C. NO. 4, INDIAN PURCHASE, part of, being lot 85, according to a survey and plan of said township made and returned to the Land Office of the State of Maine by Isaac S. Small, Jr., in 1836. Said lot is reputed to be owned by the George Dillingham estate and contains two hundred acres, more or less			ġ
F. NO. 4, INDIAN PURCHASE, part of, being lot 39, according to a survey and plan of said township made and returned to the Land Office of the State of Maine by Isaac S. Small, Jr., in 1836. Said lot contains two hundred acres, more or less	Two dollars and ten cents	2 10 2 10	
P. NO. 4. INDIAN PURCHASE, part of, being lot 42, according to a survey and plan of said township made and returned to the Land Office of the State of Maine by Isaac S. Small, Jr., in 1836. Said lot contains two hundred acres, more or less			
	Two dollars and ten cents	2 10	173

Townships.	Tax.		
T. NO. 4, INDIAN PURCHASE, part of, being lot 30, according to a survey and plan of said township made and returned to the Land Office of the State of Maine by Isaac S. Small, Jr., in 1836. Said lot contains two hundred acres, more or less	Two dollars and ten cents	2 10	
T. NO. 1, R. 8, W. E. L. S., part of, being that part of said township that lies easterly of Millinocket Lake and Millinocket stream and southerly of Big Smith brook, not including the Public Lots, numbered 1, 2 and 3. Said tract is reputed to be owned by E. J. Murch and contains seven thousand six hundred acres, more or less	Forty-five dollars and sixty cents	45 6 0	HOI
T. NO. 1, R. 8, W. E. L. S., part of, being a tract of land, in com- mon and undivided, in the west and south part of said town- ship, bounded and described as follows: On the north by Milli- nocket lake; on the east by Millinocket stream; on the south by Big Smith brook and by the north line of T. No. 3, Indian Purchase; on the west by the east line of T. No. 1, R. 9, W. E. L. S., excepting a lot on the shore of Millinocket Lake, contain- ing 75 acres, and formerly known as the Stevens Farm. Said described tract is reputed to be owned by J. P. Bass, et als, and contains three thousand three hundred forty-five acres, more or less	Thirty-five dollars and twelve cents	35 12	JSE-No. 676.
T. NO. 1, R. 8, W. E. L. S., part of, being a lot of land on the shore of Millinocket Lake, about 21-2 miles from the carry, formerly known as the Stevens Farm. Said lot is reputed to be owned by Louis P. Church and contains seventy-five acres, more or less	• Two dollars and twenty-five cents	2 2 5	

т.	NO. 2, R. 8, W. E. L. S., part of, being the north half of said township, in common and undivided, according to a survey and plan of said township made and returned to the Land Office of the State of Maine by David Haynes, et als, in 1846. Said north half is reputed to be owned by the Harriet S. Griswold estate, et al, and contains, exclusive of Public Lot, eleven thousand twenty acres, more or less	One hundred fifteen dollars and seventy-one cents	115 71	
т.	NO. 2, R. 8, W. E. L. S., part of, being the south half of said township, in common and undivided, according to a survey and plan of said township made and returned to the Land Office of the State of Maine by David Haynes, et als, in 1846. Said south half is reputed to be owned by John Cassidy, et als, and contains, exclusive of Public Lot, eleven thousand twenty acres, more or less	Eighty-two dollars and sixty-five cents	82 65	
т.	NO. 3, R. 8, W. E. L. S., part of, being the east half of said township, in common and undivided, according to a survey and plan of said east half made and returned to the Land Office of the State of Maine by Charles K. Eddy, et als, in 1846. Said east half is reputed to be owned by the estate of Caleb Holyoke, et al, and contains eleven thousand twenty acres, more or less	One hundred seven dollars and forty-five cents	107 45	HOUSE
т.	NO. 3, R. 8, W. E. L. S., part of, being the west half of said township, in common and undivided, according to a survey and plan of said township made and returned to the Land Office of the State of Maine by Joseph L. Kelsey, in 1835. Said west half is reputed to be owned by the estate of Geo. and heirs of I. Stetson and contains eleven thousand twenty acres, more or less	One hundred seven dollars and forty-four cents	107 44	No. 676.
T.	NO. 4, R. 8, W. E. L. S., part of, being sections 4, 5, 6, 7, 8, 9, 16, 17, 18, 25, 26, 27, 28, 29, 30, 31, 32, 33, 34, 35 and 36, in common and undivided, according to a survey and plan of said township made and returned to the Land Office of the State of Maine by Peter Moulton, in 1836. Said sections are reputed to be owned by the American Realty Co., et als, and contain thirteen thousand seven hundred differ truthere acres, more or less	Fifty-one dollars and fifty cents	51 50	
т.	17, 18, 25, 26, 27, 28, 29, 30, 31, 32, 33, 34, 35 and 36, in common and undivided, according to a survey and plan of said township made and returned to the Land Office of the State of Maine by Peter Moulton, in 1836. Said sections are reputed to be owned	Fifty-one dollars and fifty cents	51 50	

.

Townships.	Tax.	
T. NO. 4, R. 8, W. E. L. S., part of, being sections 1, 2, 3, 10, 11, 12, 13, 14, 15, 19, 20, 21, 24, and the east part of section 23, in common and undivided, according to a survey and plan of said township made and returned to the Land Office of the State of Maine by Peter Moulton, in 1836. Said sections are reputed to be owned by the American Realty Co., et als, and contain eight thousand seven hundred eighty-eight acres, more or less	Thirty-nine dollars and fifty-five cents	39 55
T. NO. 5, R. 8, W. E. L. S., in common and undivided, according to a survey and plan of said township made and returned to the Land Office of the State of Maine by John Webber, et als, in 1832. Said township is reputed to be owned by the Caleb Holyoke estate, et als, and contains, exclusive of Public Lot, twenty-two thousand five hundred twenty acres, more or less-	Eighty-four dollars and forty-five cents	84 45
T. NO. 6, R. 8, W. E. L. S., part of, being the northeast quarter of said township, according to a survey and plan of said town- ship made and returned to the Land Office of the State of Maine by Ira D. Eastman, in 1899. Said quarter is reputed to be owned by the Moses Giddings estate and contains, exclusive of Public Lot, five thousand five hundred ten acres, more or less	Fifty-seven dollars and eighty-five cents	57 85
T. NO. 6, R. 8, W. E. L. S., part of, being the southeast quarter of said township, according to a survey and plan of said township made and returned to the Land Office of the State of Maine by Ira D. Eastman, in 1899. Said quarter is reputed to be owned by Tabor D. Bailey and contains, exclusive of Public Lot, five thousand five hundred ten acres, more or less	Thirty-seven dollars and nineteen cents	37 19

 T. NO. 7, R. 8, W. E. L. S., part of, being the north half of said township, in common and undivided, according to a survey and plan of said township made and returned to the Land Office of the State of Maine by Noah Barker, in 1849. Said north half is reputed to be owned by the Lester Dwinel estate, et als, and contrains, exclusive of Public Lot, ten thousand seven hundred twenty acres, more or less	т. 53	NO. 6, R. 8, \mathbf{W} , E. L. S., part of, being the west half of said township, in common and undivided, according to a survey and plan of said township made and returned to the Land Office of the State of Maine by Ira D. Eastman, in 1899. Said west half is reputed to be owned by D. Pingree, et al, and contains, exclusive of Public Lot, eleven thousand twenty acres, more or less	Eighty-two dollars and sixty-five cents	82 65
township, in common and undivided, according to a survey and plan of said township made and returned to the Land Office of the State of Maine by Noah Barker, in 1849. Said south half is reputed to be owned by the H. F. Eaton heirs, et als, and con- tains, exclusive of a Public Lot of 250 acres, in the southwest quarter, ten thousand nine hundred seventy acres, more or less	Υ Γ .	township, in common and undivided, according to a survey and plan of said township made and returned to the Land Office of the State of Maine by Noah Barker, in 1849, Said north half is reputed to be owned by the Lester Dwinel estate, et als, and contains, exclusive of Public Lot, ten thousand seven hundred	One hundred twenty dollars and sixty cents	120 6 0
	т	township, in common and undivided, according to a survey and plan of said township made and returned to the Land Office of the State of Maine by Noah Barker, in 1849. Said south half is reputed to be owned by the H. F. Eaton heirs, et als, and con- tains, exclusive of a l'ublic Lot of 250 acres, in the southwest	One hundred thirty-one dollars and sixty-four cents	131 64


-

•

HOUSE-No. 676.

PENOBSCOT COUNTY WILD LANDS-Continued.			
Townships.	Tax.		
T. NO. 1, NORTH DIVISION, (formerly Summit Plantation), part of, being a tract of land in the north and southwest part of said township, bounded and described as follows: Beginning at the southeast corner of the town of Lowell; thence west along the south line of Lowell six miles, more or less, to the east line of the town of Greenbush; thence south along the east line of the town of Greenbush; thence ast along the north line of the town of Greenfield; thence east along the north line of the town of Greenfield; thence east along the north line of the town of Greenfield; thence east along the north 420 rods, more or less; thence east 20 rods; thence north 430 rods, more or less; thence east 20 rods; more or less; thence north 320 rods, more or less; thence east two miles, more or less, to the west line of T. No. 2, North Division, (Grand Falls Plantation); thence north along said west line three miles, more or less, to be owned by M. L. Lord; 50 acres, said to be owned by M. S. Arthur; also excepting the Public Lots in said township. Said described land is reputed to be owned by the B. B. Thatcher estate, et als, in common and undivided, and contains sixteen thousand six hundred sixty-two acres, more or less;	One hundred thirty-seven dollars and forty-six cents	137 46	HOUSENo. 676.
T. NO. 1. NORTH DIVISION, (formerly Summit Plantation), part of, being a lot of land in the northeast part of said township, bounded and described as follows: Beginning on the north line of said township one mile west from the northeast corner of said township; thence south 100 rods, more or less; thence west s0 rods; thence north 100 rods; thence east along the north line of said township to the point of beginning. Said lot is reputed to be owned by E. C. Lord and contains fifty acres, more or less	Forty-one cents	41	

.



PENOBSCOT COUNTY WILD LANDS-Continued.

Townships.	Tax.		
T. NO. 1, NORTH DIVISION, (formerly Summit Plantation), part of, being a tract of land in the southeast part of said township, bounded and described as follows: Beginning at a point on the east line of said township three miles from the northeast corner of said township; thence west two miles, more or less; thence south one mile, more or less; thence west one mile, more or less; thence south 481 rods, more or less; thence east 160 rods, more or less; thence north 160 rods, more or less; thence east 277 rods, more or less; thence north 159 rods, more or less; thence east 43 rods, more or less; to the east line of said township; thence north along said east line 322 rods, to the point of beginning. Said described land is reputed to be owned by the Lester Dwinel estate, et als, in common and undivided, and contains two thousand three hundred fifty-seven acres, more or less	Nineteen dollars and forty-five cents	19 45	HOUSE—No. 6
T. NO. 1. NORTH DIVISION, (formerly Summit Plantation), part of, being a tract of land in the southeast part of said township, bounded and described as follows: Beginning at the south- east corner of said township; thence north along the west line of Grand Falls Plantation, 480 rods, more or less; thence east 320 rods, more or less; thence south 320 rods, more or less; thence west 320 rods, more or less; thence south 108 rods, more or less; thence west 67 rods, more or less; thence north 108 rods, more or less; thence west 74 rods, more or less; thence south 108 rods, more or less; thence west 77 rods, more or less; thence south 52 rods, more or less, to the north line of the town of Greenfield; thence east along the north line of the town of Greenfield 880 rods, more or less, to the point of beginning. Said described land is reputed to be owned by the Lester Dwinel estate, et als, and contains one thousand four hundred twenty-three acres.	Eleven dollars and seventy-four cents	11 74	676.

PENOBSCOT COUNTY WILD LANDS-Continued.

Townships.	Tax.	and A. H. Dansen and H. C. ang	
T. NO. 1, NORTH DIVISION, (formerly Summit Plantation), part of, being a tract of land in the southeast part of said township, bounded and described as follows: Beginning on the east line of said township 480 rods from the southeast corner of said township; thence west 320 rods, more or less; thence south 235 rods; thence northwest 150 rods, more or less; thence west 136 rods, more or less; thence north 100 rods, more or less; thence east 43 rods, more or less; thence north 162 rods, more or less; thence east 386 rods, more or less, to the east line of said town- ship; thence south 159 rods, to the point of beginning. Said described land is reputed to be owned by Stanley P. Dennett, et als, and contains six hundred twenty-eight acres, more or less	Five dollars and eighteen cents	5 18	HOUSE
T. NO. 1, NORTH DIVISION, (formerly Summit Plantation), part of, beginning at a point on the east line of land said to be owned by B. B. Thatcher, et als, and 52 rods north of the south line of said township; thence north along said east line 108 rods, more or less; thence east 77 rods, more or less; thence north 160 rods, more or less; thence east 277 rods, more or less; thence south 84 rods, more or less; thence southeast 119 rods, more or less; thence west 25 rods, more or less; thence south 108 rods, more or less; thence west 67 rods, more or less; thence north 108 rods, more or less; thence west 74 rods, more or less; thence south 108 rods; thence west 77 rods, more or less, to the point begun at. Said described land is reputed to be owned by Stanley P. Dennett, et als, and contains three hundred			E—No. 676.
	Three dollars and twenty-six cents	3 26	

PENOBSCOT COUNTY WILD LANDS-Concluded.

Townships.	Tax.		
T. NO. 1, NORTH DIVISION, (formerly Summit Plantation), part of, being a lot of land in the southeast part of said township, bounded and described as follows: Beginning at a point one mile west of the east line and one-half mile north of the south line of said township; thence north 94 rods, more or less; thence northwesterly 150 rods, more or less; thence west 136 rods, more or less; thence south 143 rods, more or less; thence southeast 119 rods, more or less; thence east 107 rods, more or less, to the point of beginning. Said described land is reputed to be owned by C. A. Gray and contains two hundred thirty- seven acres, more or less.	One dollar and ninety-six cents	1 96	HOUSE—No. 67
GRAND FALLS PLANTATION, (formerly township No. 2, North Division), containing twenty-two thousand eighty acres, more or less	One hundred ninety-eight dollars and seventy-two cents Nine thousand two hundred sixty-three dollars and twenty-seven cents	108 72 \$9,263 27	

Townships.	Tax.	
No. 1, R. 6, W. E. L. S	Six dollars and seventy-five cents	\$6 75
No. 2, R. 6, W. E. L. S	Sixteen dollars and fifty cents	1 6 50
No. 6, R. 6, W. E. L. S	Five dollars and forty-eight cents	5 48
No. 7, R. 6, W. E. L. S.	Nine dollars	9 00
No. 8, R. 6, W. E. L. S	Ten dollars and eighty cents	10 80
A, R. 7, W. E. L. S., in northeast part	Four dollars and ninety-seven cents	4 97
A, R. 7, W. E. L. S., in south part	Nine dollars and sixty cents	9 60
No. 1, R. 7, W. E. L. S	Thirteen dollars and fifty cents	13 50
No. 2, R. 7, W. E. L. S	Twelve dollars and ninety-six cents	12 96
No. 3, R. 7, W. E. L. S	Nine dollars	9 00
No. 4, R. 7, W. E. L. S	Seven dollars and fifty cents	7 50
No. 5, R. 7, W. E. L. S	Seven dollars and twelve cents	7 12
No. 6, R. 7, W. E. L. S	Seven dollars and fifty cents	7 50
No. 7, R. 7, W. E. L. S.	Seven dollars and ninety-two cents	7 93
No. 8, R. 7, W. E. L. S	Seven dollars and fifty cents	7 50
A, R. 8 and 9, W. E. L. S	Five dollars and forty cents	5 40
No. 1, R. 8, W. E. L. S.	Three dollars and twenty-four cents	3 21
No. 2, R. 8, W. E. L. S	Seven dollars and twenty cents	7 20

PENOBSCOT COUNTY PUBLIC LANDS.

.

· · · · · ·

Townships.	Tax.	
No. 3, R. 8, W. E. L. S	Eight dollars and nine cents	8 09
No. 4, R. 8, W. E. L. S	Three dollars	3 00
No. 5, R. 8, W. E. L. S.	Three dollars	3 00
No. 6, R. 8, W. E. L. S	Six dollars	6 00
o. 7, R. 8, W. E. L. S.	Seven dollars and eighty-seven cents	7 87
o. 8, R. 8, W. E. L. S.	Ten dollars and fifty cents	10 50
o. 4, Indian Purchase, W. E. L. S	Nine dollars	9 00
0. 3, R. 1, N. B. P. P.	Seven dollars and fifty cents	7 50
0. 5, R. 1, N. B. P. P.	Two dollars and seventy cents	2 70
o. 2, R. 8, N. W. P	Twelve dollars and ninety-six cents	12 96
o. 2, R. 9, N. W. P.	Seven dollars and twenty cents	7 20
o. 3, R. 9, N. W. P	Seven dollars and twenty cents	7 20
opkins Academy Grant	Three dollars and thirty cents	3 30
Total	Two hundred forty dollars and twenty-six cents	\$240 26

•

PENOBSCOT COUNTY PUBLIC LANDS-Concluded.

PISCATAQUIS COUNTY.

Тоwия.	'fax.	
Abbot	Five hundred nineteen dollars and fifty-four cents	\$519 54
Atkinson	Four hundred sixty-five dollars and thirty-two cents	465-32
Blanchard	Two hundred forty-one dollars and twenty-three cents	241 23
Brownville	One thousand five hundred ninety-eight dollars and twelve cents	1,598 12 3,012 75
oxcroft	Two thousand four hundred thirty-six dollars and eighty- three cents	2,436 83 1,471 07
uilford	Two thousand forty-two dollars and sixty cents	2,042 60
edford	Two hundred seventy-eight dollars and fifteen cents	27 8 15
(ilo	Two thousand nine hundred seventy-seven dollars and forty-three cents	2,977 43 773 87 326 13
arkman	Seven hundred dollars and fifty-five cents	700 55
angerville	One thousand six hundred and twenty dollars and nine- ty-five cents	1,620 95 526 15
hirley	Two hundred sixty-two dollars and fifteen cents	262 15

Towns.	Tax.	
Wellington	Three hundred seventy-seven dollars and eleven cents	377 11
Williamsburg	One hundred fifty-five dollars and thirty-seven cents	155 37
Willimantic	Two hundred forty-six dollars and six cents	246 06
Total	Twenty thousand thirty-one dollars and thirty-eight cents	\$20,031 38

÷

PISCATAQUIS COUNTY-Concluded.

PISCATAQUIS COUNTY WILD LANDS.

Townships.	Tax.		
LAKEVIEW PLANTATION, (formerly T. No. 4, R. 8, N. W. P.), containing twenty-six thousand two hundred seventy acres, more or less	Four hundred seventy-two dollars and eighty-six cents	\$472 86	
BARNARD PLANTATION, (formerly T. No. 6, R. 8, N. W. P.), containing fourteen thousand five hundred eighty-four acres, more or less	One hundred thirty-one dollars and twenty-five cents	131 25	
BOWERBANK PLANTATION, (formerly T. No. 7, R. 8, N. W. P.), containing twenty-two thousand forty acres, more or less	Four hundred twenty-nine dollars and seventy-eight cents	429 78	нон
T. NO. 4, R. 9, N. W. P., in common and undivided, according to a survey and plan of said township made and returned to the Land Office of the State of Maine by Silas Holman, et al, in 1822. Said township is reputed to be owned by the Charles Stetson estate, et als, and contains twenty-two thousand eighty acres, more or less	Two hundred ninety-eight dollars and eight cents	208 08	HOUSE-No.
T. NO. 5, R. 9, N. W. P., part of, being the east part of said town- ship, bounded and described as follows: Beginning at the northeast corner of the town of Brownville, thence west along the north line of the town of Brownville 962 rods; thence north 480 rods, more or less, to the south line of the Public Lots; thence east along the south line of said Public Lots 160 rods; thence north along the south line of said Public Lots 160 rods; thence west along the north line of the Public Lots 160 rods; thence north 972 rods, more or less, to the south line of T. B, K. 10, W. E. L. S.; thence east along said south line 962 rods to the west line of T. No. 4, R. 9, N. W. P.; thence south along said west line 1,932 rods to the point of beginning. Said described land contains eleven thousand one hundred thirty-six acres,			676.
more or less	One hundred fifty dollars and thirty-three cents	150 33	


.

Townships.	Tax.		
T. NO. 5, R. 9, N. W. P., part of, being the west part of said town-ship, bounded and described as follows: Beginning at the northwest corner of the town of Brownville; thence east along the north line of Brownville 800 rods, more or less; thence north 480 rods, more or less, to the south line of the Public Lot; thence west along said south line 100 rods; thence north along the west line of said Public Lots 160 rods; thence enorth 972 rods, more or less, to the south line of T. B. R. 10, W. E. L. S.; thence west along the south lines of B. R. 10, and B. R. 11, W. E. L. S.; so point of beginning; excepting from said description the Snow Lot, so called now said to be owned by A. F. Arbo. Said described land is reputed to be owned by the Piscataquis Irom Works and contains, with the exception noted, nine thousand eighty acres, more or less.	One hundred twenty-two dollars and fifty-eight cents	122 58	HOUSEN
T. NO. 5, R. 9, N. W. P., part of, being the Snow lot, so called, in the southwest part of said township, bounded and described as follows: Beginning on the south line of said township at the road leading to Katahdin Iron Works; thence east- erly on the town line 150 rods; thence northerly at right angles with the south line of said town 60 rods; thence west- erly and parallel to the south line 150 rods to the aforesaid road; thence north 24 degrees west 70.5 rods by said road; thence south 86 degrees west 9 rods by said road; thence north 41 degrees west 23 rods by said road; thence south 17 degrees west 139 rods to the south line of said township; thence south 85 degrees east 94 rods on said town line to the point of beginning. Said lot is reputed to be owned by A. F. Arbo and contains one hundred ten acres, more or less		1 48	0. 676.

T. NO. 6, R. 9, N. W. P., part of, being the entire township with the exception of the Mixer Truct, so called, in the southeast part of said township. Said described part of said township is reputed to be owned by the Piscataquis Iron Works and con tains, exclusive of Public Lots, twenty-one thousand six hun dred uinety-seven acres, more or less		292 91	
T. N. 6, R. 9, N. W. P., part of, being the Mixer Tract, so called in the southeast part of said township, bounded and described as follows: Beginning at the southwest corner of T. No. 5 R. 9, N. W. P.; thence north along the west line of said T. No 5, R. 9, N. W. P., 480 rods, more or less; thence west 1,080 rods more or less; thence south 480 rods, more or less, to the south line of said township; thence east along said south line 1,080 rods, more or less, to the point begun at. Said tract contains exclusive of Public Lot, three thousand forty acres, more or less		41 04	HOI
T. NO. 7. R. 9. N. W. P., in common and undivided, according to a survey and plan of said township made and returned to the Land Office of the State of Maine by Silas Holman, in 1822 Said township is reputed to be owned by the H. F. Eaton estate and contains twenty thousand six hundred fifty acres, more on less	Two hundred seventy-eight dollars and seventy-seven	278 77)USE—No. 676
FLLIOTTSVILLE PLANTATION, (formerly T. No. 8, R. 9, N. W P.). containing thirty-one thousand six hundred fifty acres more or less		356 06	6.

,

•



T. NO. 3, R. 5, B. K. P. E. K. R., (Little Squaw), part of, being tract of land in the northwest part of sold township, bounde, and described as follows: On the north by the south line o township No. 2, R. 6, B. K. P., E. K. R.; on the east by law said to be owned by the Great Northern Paper Co.; on th south by land said to be owned by F. H. Appleton, et als on the west by the east line of township No. 2, K. 5, B. K. P. E. K. R.; according to a survey and plan of said township mad by Calvin S. Doughty in 1849 and recorded in Piscataqui County Registry of Deeds, plan book, page 53. Said tract i reputed to be owned by J. S. & F. T. Bradstreet and contain four thousand acres, more or less	60 00	
T. NO. 3, R. 5, B. K. P., E. K. R., (Little Squaw), part of, being tract of land in the southwest part of said township, bounde and described as follows: On the north by land said to b owned by J. S. & F. T. Bradstreet and by land said to b owned by J. S. & F. T. Bradstreet and by land said to b owned by the Great Northern Paper Co., on the east by lan said to be owned by Dr. C. C. Hall, et als, and by the wes line of the Public Lot; on the south by the north line of th town of Shirley; on the west by the east line of T. No. 2, K. B. K. P., E. K. R., according to a survey and plan of sait township made by Calvin S. Doughty in 1849 and recorded i Piscataquis Country Registry of Deeds, plan book, page 53. Sait tract is reputed to be owned by F. H. Appleton, et als, in cour mon and undivided, and contains seven thousand seven hundre acres, more or less	115 67	HOUSE—No. 676.
T. NO. 2, R. 6, B. K. P., E. K. R., (Big Squaw). Said township i reputed to be owned by the M. G. Shaw Lumber Co., and con tains, exclusive of Public Lot, nineteen thousand four hundre twenty-five acres, more or less	349 6 5	
T. NO. 1, R. 9, W. E. L. S., in common and undivided, accordin to a survey and plan of said township made and returned t the Land Office of the State of Maine by Joseph Norris, i 1827. Said township is reputed to be owned by the S. F. Herse estate, ef al, and contains, exclusive of Public Lot, twenty-tw thousand forty acres, more or less.	181 83	

•

161

.

.

.

Townships.	Tax.		
T. NO. 2, R. 9, W. E. L. S., in common and undivided, according to a survey and plan of said township made and returned to the Land Office of the State of Maine by Joseph L. Kelsey, et al, in 1832. Said township is reputed to be owned by the S. F. Hersey estate, et als, and contains, exclusive of Public Lot, twenty-two thousand forty acres, more or less	Two hundred fourteen dollars and eighty-nine cents	214 89	HOUSE-
T. NO. 3, R. 9, W. E. L. S., (Mt. Katahdin), in common and un- divided, according to a survey and plan of said township made and returned to the Land Office of the State of Maine by Joseph Norris, in 1827. Said township is reputed to be owned by the S. H. Blake estate, et als, and contains, exclusive of Public Lot, twenty-two thousand forty acres, more or less	One hundred sixty-five dollars and thirty cents	165-30	No. 676.
T. NO. 4, R. 9, W. E. L. S., according to a survey and plan of said township made and returned to the Land Office of the State of Maine by Zebulon Bradley, in 1833. Said township is reputed to be owned by the Katahdin Pulp & Paper Co., and contains, exclusive of Public Lot, twenty-two thousand forty acres, more or less	One hundred eighty-one dollars and eighty-three cents	181 8 3	
T. NO. 5, R. 9, W. E. L. S., in common and undivided, according to a survey and plan of said township made and returned to the Land Office of the State of Maine by John Webber, et al, in 1832. Said township is reputed to be owned by P. A. Strick- land, et als, and contains, exclusive of Public Lot, twenty-two thousand seventeen acres, more or less	One hundred thirty-two dollars and ten cents	132 10	

Т. 13	NO. 6. R. 9, W. E. L. S., (Trout Brook Town), part of, being sections 1 to 12, inclusive; also the north part of sections 13 and 14, and sections 15, 16, 17, 18, 21, 22, 23, 24, 27, 28, 29, 30, 33, 34, 35 and 36, or five-sixths part of said township, according to a survey and plan of said township made and returned to the Land Office of the State of Maine by Isaac S. Small, et als, in 1834. Said five-sixths part described is reputed to be owned by the Katahdin Pulp & Paper Co., and contains nineteen thou- sand six hundred ninety-one acres, more or less	Two hundred fifty-one dollars and six cents	251 06	
т.	NO. 6, R. 9, W. E. L. S., (Trout Brook Town), part of, being the south part of sections 13 and 14, and that part of section 19 not included in the Public Lot, 20, 26, 31 and 32, in said town- ship, or one-sixth of said township, according to a survey and plan of said township made and returned to the Land Office of the State of Maine by Isaac S. Small, et als, in 1834. Said one-sixth part described is reputed to be owned by the Umba- gog Paper Co., and contains three thousand nine hundred thirty-eight acres, more or less	Thirty-five dollars and forty-four cents	35 44	HOUSE
т.	NO. 7, R. 9, W. E. L. S., part of, being the east half of said township, in common and undivided, according to a survey and plan of said township made and returned to the Land Office of the State of Maine by David Haynes, in 1849. Said east half is reputed to be owned by the Thomas W. Baldwin estate, et als, and contains, exclusive of Public Lot, ten thousand nine hundred ninety-eight acres, more or less	One hundred sixty-four dollars and ninety-seven cents	164 97	SE—No. 676
т.	NO. 7, R. 9, W. E. L. S., part of, being the southwest quarter of said township, in common and undivided, according to a sur- vey and plan of said township made and returned to the Land Office of the State of Maine by David Haynes, in 1849. Said southwest quarter is reputed to be owned by the estate of Arad Thompson, et als, and contains five thousand seven hundred forty-nine acres, more or less.	Sixty-eight dollars and ninety-nine cents	6 8 9 9	

•

.

`

Ŧ

Townships.	Tax.	
T. NO. 7, R. 9, W E. L. S., part of, being the northwest quarter of said township, according to a survey and plan of said township made and returned to the Land Office of the State of Maine by David Haynes, in 1849. Said northwest quarter is reputed to be owned by Tabor D. Bailey and contains, exclusive of Public Lot, five thousand two hundred forty-nine acres, more or less	Sixty-two dollars and ninety-nine cents	62 99
F. NO. 8, R. 9, W. E. L. S., in common and undivided, according to a survey and plan of said township made and returned to the Land Office of the State of Maine by John Webber, et al, in 1832. Said township is reputed to be owned by the Boynton Land Co., et als, and contains, exclusive of Public Lot, twenty- one thousand nine hundred ninety-eight acres, more or less	Two hundred sixty-three dollars and ninety-seven cents	263 97
T. NO. 9, R. 9, W. E. L. S., in common and undivided, according to a survey and plan of said township made and returned to the Land Office of the State of Maine by Isaac S. Small, et al, in 1848. Said township is reputed to be owned by D. Pingree, et als, and contains, exclusive of Public Lot, twenty-one thou- sand nine hundred sixty-nine acres, more or less	Two hundred forty-seven dollars and fifteen cents	247 15
T. NO. 10, R. 9, W. E. L. S., in common and undivided, according to a survey and plan of said township made and returned to the Land Office of the State of Maine by Isaac S. Small, in 1848. Said township is reputed to be owned by D. Pingree, et als, and contains, exclusive of Public Lot, twenty-three thousand forty-eight acres, more or less	Two hundred forty-two dollars	242 00
T. A, R. 10, W. E. L. S., in common and undivided, according to a survey and plan of said township made and returned to the Land Office of the State of Maine by Caleb Leavitt, in 1834. Said township is reputed to be owned by John Cassidy, et al, and contains, exclusive of Public Lot, twenty-two thousand forty acres, more or less	One hundred eighty-one dollars and eighty-three cents	1 81 8 3

194

HOUSE-No. 676.

T. B. R. 10, W. E. L. S., in common and undivided, according to a survey and plan of said township made and returned to the Land Office of the State of Maine by Joseph Norris, in 1827, not including in said description the Philbrook farm, so called, in said township, containing 288 acres. Said township, with the exception noted, contains, exclusive of Public Lot, sixteen thousand one hundred thirty-six acres, more or less	One hundred thirty-three dollars and twelve cents	133 12	
T. B, R. 10, W. E. L. S., part of, being the Philbrook Farm, so called, in said township. Said farm is reputed to be owned by F. H. Drummond and contains two hundred eighty-eight acres, more or less	Two dollars and fifty-nine cents	2 59	
T. NO. 1, R. 10, W. E. L. S., in common and undivided, according to a survey and plan of said township made and returned to the Land Office of the State of Maine by Joseph Norris, in 1827. Said township is reputed to be owned by James Adams, et als, and contans, exclusive of l'ublic Lot, twenty-two thousand forty acres, more or less	Two hundred thirty-one dollars and forty-two cents	231 42	HOUSE
T. NO. 2, R. 10, W. E. L. S., in common and undivided, according to a survey and plan of said township made and returned to the Land Office of the State of Maine by Josep'n Norris, in 1827. Said township is reputed to be owned by the Great Northern Paper Co., et als, and contains, exclusive of Public Lot, twenty- two thousand forty acres, more or less	Two hundred forty-seven dollars and ninety-five cents	247 95	3E—No. 676
T. NO. 3, R. 10, W. E. L. S., in common and undivided, according to a survey and plan of said township made and returned to the Land Office of the State of Maine by Joseph Norris, in 1827. Said township is reputed to be owned by D. Pingree, et als, and contains, exclusive of Public Lot, twenty-two thousand forty acres, more or less	Two hundred forty-seven dollars and ninety-five cents	24 7 95	<u>6</u>
T. NO. 4, R. 10, W. E. L. S., part of, being the north half of said township, in common and undivided, according to a survey and plan of said township made and returned to the Land Office of the State of Maine by John Webber, et al, in 1832. Said north half is reputed to be owned by the Charles V. Lord estate and contains, exclusive of Public Lot, ten thousand five hundred eighty-five acres, more or less	One hundred nineteen dollars and eight cents	119 08	
ive nultured eighty-ive acres, more or less		118 08	<u>_</u>

•

Townships.	Tax.	
T. NO. 4, R. 10, W. E. L. S., part of, being the south half of said township, according to a survey and plan of said township made and returned to the Land Office of the State of Maine by John Webber, et al, in 1332. Said half township is reputed to be owned by J. P. Bass, et als, and contains, exclusive of Public Lot, eleven thousand six hundred fifty-five acres, more or less	One hundred thirty-one dollars and twelve cents	131 12
T. NO. 5, R. 10, W. E. L. S., part of, being the east half of said township, according to a survey and plan of said township made and returned to the Land Office of the State of Maine by E. Stewart, in 1839. Said east half is reputed to be owned by the estate of S. P. Strickland and contains, exclusive of Public Lot, eleven thousand forty-three acres, more or less	One hundred forty dollars and eighty cents	140 8 0
T. NO. 5, R. 10, W. E. L. S., part of, being the southwest quarter of said township, according to a survey and plan of said town- ship made and returned to the Land Office of the State of Maine by E. Stewart, in 1839. Said southwest quarter is re- puted to be owned by the Katahdin Pulp & Paper Co., and contains, exclusive of Public Lot, five thousand five hundred ten acres, more or less	Forty-nine dollars and fifty-nine cents	49 59
T. NO. 5, R. 10, W. E. L. S., part of, being the northwest quarter of said township, in common and undivided, according to a survey and plan of said township made and returned to the Land Office of the State of Maine by E. Stewart, in 1839. Said northwest quarter is reputed to be owned by J. P. & C. P. Webber, et als, and contains, exclusive of Public Lot, five thousand seven hundred thirty-two acres, more or less	Seventy-three dollars and eight cents	73 0 8

961

HOUSE-No. 676.

T. NO. 6, R. 10, W. E. L. S., in common and undivided, according to a survey and plan of said township made and returned to the Land Office of the State of Maine by Zebulon Bradley, in 1833. Said township is reputed to be owned by the Moses Gid- dings estate, et als, and contains, exclusive of Public Lot, twenty-two thousand seven hundred twenty-nine acres, more or less	Two hundred seventy-two dollars and seventy-five cents	27 2 75	
T. NO. 7, R. 10, W. E. L. S., in common and undivided, according to a survey and plan of said township made and returned to the Land Office of the State of Maine by Zebulon Bradley, et al, in 1839. Said township is reputed to be owned by the East- ern Land Co., et als, and contains, exclusive of Public Lot, twenty-three thousand four hundred eighty-nine acres, more or less	One hundred ninety-three dollars and seventy-eight cents	193 78	
T. NO. 8, R. 10, W. E. L. S., in common and undivided, according to a survey and plan of said township made and returned to the Land Office of the State of Maine by Zebulon Bradley, et al, in 1833. Said township is reputed to be owned by D. Pin- gree, et als, and contans, exclusive of Public Lot, twenty-two thousand seven hundred sixty acres, more or less	Two hundred seventy-three dollars and twelve cents	273 12	HOUSE-
T. NO. 9, R. 10, W. E. L. S., in common and undivided, according to a survey and plan of said township made and returned to the Land Office of the State of Maine by Isaac S. Small, in 1848. Said township is reputed to be owned by D. Pingree, et als, and contains, exclusive of Public Lot, twenty-two thousand nine hundred eighty-seven acres, more or less	Two hundred forty-one dollars and thirty-seven cents	241 37	-No. 676.
T. NO. 10, R. 10, W. E. L. S., in common and undivided, according to a survey and plan of said township made and returned to the Land Office of the State or Maine by Isaac S. Small, et al, in 1548. Said township is reputed to be owned by D. Pingree, et als, and contains, exclusive of Public Lot, twenty-four thou- sand three hundred ninety-three acres, more or less	Two hundred ninety-two dollars and seventy-two cents	2 9 2 72	
T. A, R. 11, W. E. L. S., in common and undivided, according to a survey and plan of said township made and returned to the Land Office of the State of Maine by Joseph Norris, in 1827. Said township is reputed to be owned by John Cassidy, et als, and contains, exclusive of Public Lot, twenty-three thousand one hundred six acres, more or less	Two hundred seventy-seven dollars and twenty-seven cents	277 27	197

.

x

Townships.	Tax.		
T. B. R. 11, W. E. L. S., part of, being sections 1, 2, 3, 4, 5, 9, 10, 11, 14, 16, 17, 18, 19 and lot 21, and that part of 20 not included in the Public Lot, according to a survey and plan of said town- ship made and returned to the Land Office of the State of Maine by D. Parker. Said sections are reputed to be owned by the Harriet S. Griswold estate, et als, and contain eight thousand five hundred seventy-seven acres, more or less	One hundred twenty-eight dollars and sixty-six cents	128 6 6	
T. B. R. 11, W. E. L. S., part of, being section 7 in said township, in common and undivided, according to a survey and plan of said township made and returned to the Land Office of the State of Maine by D. Parker. Said section is reputed to be owned by F. H. Drummond, et als, and contains six hundred torty acres, more or less	Nine dollars and sixty cents	9 60	
T. B. R. 11, W. E. L. S., part of, being sections 13, 15, 24, 25, 31, and the north half of section 8, in common and undivided, according to a survey and plan of said township made and returned to the Land Office of the State of Maine by D. Parker. Said sec- tions are reputed to be owned by J. H. Smith, et als, and con- tain three thousand three hundred thirty acres, more or less	Forty-nine dollars and ninety-five cents	49 9 5	
T. B. R. 11, W. E. L. S., part of, being sections 22, west half of 23, 26, 27, 28, 29, 30, 32, 33, 34, 35 and 36, A, B, C, D, E and F, in common and undivided, according to a survey and plan of said township made and returned to the Land Office of the State of Maine, by D. Parker. Said sections are reputed to be owned by the estate of Harriet S. Griswold, et als, and contain thirteen thousand one hundred eighty-three acres, more or less	One hundred ninety-seven dollars and seventy-five cents	197 75	
T. NO. 1, R. 11, W. E. L. S., in common and undivided, according to a survey and plan of said township made and returned to the Land Office of the State of Maine by Joseph Norris, in 1827. Said township is reputed to be owned by J. P. Bass, et als, and contains, exclusive of Public Lot, twenty-two thousand forty acres, more or less	Two hundred forty-seven dollars and ninety-five cents	247 95	

861

•

Т.	NO. 2. R. 11, W; E. L. S., (Rainbow Town), part of, being sections 1, 2, 3, 7, 9, 10, 11, 13, 14, 15, 16, 19, 20, 21, 22, 26, 26, 27, 28, 20, 30, 31, 32, 33, 34, 35 and 36, in common and undivided, according to a survey and plan of said township made and returned to the Land Office of the State of Maine by Zebulon Bradley, in 1842. Said sections are reputed to be owned by A. W. Benson, et als, and contain seventeen thousand four hundred thirty-three acres, more or less	Two hundred sixty-one dollars and fifty cents	2 61 50	
т.	NO. 2, R. 11, W. E. L. S., (Rainbow Town), part of, being sec- tions 4, 5, 6, 12, 17, 23 and 24, in common and undivided, accord- ing to a survey and plan of said township made and returned to the Land Office of the State of Maine by Zebulon Bradley, in 1842. Said sections are reputed to be owned by the heirs of C. G. Sterns and contain four thousand six hundred seven acres, more or less	Sixty-nine dollars and eleven cents	6 9 11	Н
T.	NO. 3, R. 11, W. E. L. S., in common and undivided, according to a survey and plan of said township made and returned to the Land Office of the State of Maine by Joseph Norris, in 1827. Said township is reputed to be owned by Frances P. Hallett, et als, and contains, exclusive of Public Lot, twenty-three thou- sand acres, more or less	Two hundred fifty-eight dollars and seventy-five cents	258 7 5	HOUSE—No.
т.	NO. 4, R. 11, W. E. L. S., part of, being the west and northeast parts of said township, bounded and described as follows: Beginning at the northwest corner of T. No. 3, R. 11, W. E. L. S.; thence east along the north line of said township three miles. 48 rods; thence north three miles; thence east three niles to the west line of T. No. 4, R. 10, W. E. L. S.; thence north along said west line three miles, 264 rods to the south line of T. No. 5, R. 11, W. E. L. S.; thence west along said south line of T. No. 5, R. 11, W. E. L. S.; thence west along said south line six miles and 48 rods, to the east line of T. No. 4, R. 12, W. E. L. S.; thence south along said east line six miles, 264 rods to the point of beginning. Said tract is reputed to be owned by J. Hopkins Smith, et als, and contains, exclusive of Public Lot, twenty thousand one hundred three acres, more or less	Two hundred seventy-one dollars and thirty-nine cents	271 39	o. 676.

.

.

HOUSE ż 676

66I

-

.

٠

Townships.	Tax.		
T. NO. 4, R. 11, W. E. L. S., part of, being a tract of land in the southeast part of said township, bounded and described as follows: Beginning at the southeast corner of said township; thence west along the south line of said township three miles; thence north 336 rods; thence east one mile; thence south 80 rods; thence east two miles, to the east line of said township; thence south along the east line of said township to the point of beginning. Said tract is reputed to be owned by Rosalie Waterman and contains one thousand six hundred ninety-six acres, more or less.	Twenty-two dollars and ninety cents	22 90	HOU
T. NO. 4, R. 11, W. E. L. S., part of, being a tract of land in the southeast part of said township, bounded and described as follows: Beginning on the east line of said township 256 rods from the southeast corner thereof and on the north line of land said to be owned by Rosalie Waterman; thence west along said north line two miles; thence north 80 rods; thence west one mile to the east line of land said to be owned by J. Hop- kins Smith, et als; thence north along the east line of said Smith, et als; thence south along said east line 527 rods to the point of beginning. Said tract is reputed to be owned by Engel & McNulty, in common and undivided, and contains three thousand two acres, more or less	Forty dollars and fifty-three cents	40 53	SE—No. 676.
T. NO. 4, R. 11, W. E. L. S., part of, being a tract of land in the southeast part of said township, bounded and described as follows: Beginning at a pont on the east line of said township 783 rods from the southeast corner of said township and on the north line of land said to be owned by Engel & McNulty; thence west along said north line three miles; thence north 177 rods; thence east three miles to the east line of said township; thence south along said east line 177 rods, to the point of beginning. Said tract is reputed to be owned by Laura A. McNulty and contains one thousand sixty-two acres, more or less.	Fourteen dollars and thirty-four cents	14 34	

4

T. NO. 5, R. 11, W. E. L. S., in common and undivided, according to a survey and plan of said township made and returned to the Land Office of the State of Maine by William P. Parrott, et als, in 1840. Said township is reputed to be owned by the Boynton Land Co., et als, and contains, exclusive of Public Lot, twenty-two thousand three hundred eighty-three acres, more or less		302 17	
T. NO. 6, R. 11, W. E. L. S., in common and undivided, according to a survey and plan of said township made and returned to the Land Office of the State of Maine by William P. Parrott, et al, in 1840. Said township is reputed to be owned by the Prentiss estate and contains, exclusive of Public Lot, twenty- two thousand forty acres, more or less	Two hundred sixty-four dollars and forty-eight cents	264 48	
T. NO. 7, R. 11, W. E. L. S., in common and undivided, according to a survey and plan of said township made and returned to the Land Office of the State of Maine by William P. Parrott, et al, in 1840. Said township is reputed to be owned by the S. H. Blake estate, et als, and contains, exclusive of Public Lot, twenty-two thousand eight hundred three acres, more or less	Two hundred seventy-three dollars and sixty-four cents	273 64	HOUSE-
⁷⁰ . NO. 8, R. 11, W. E. L. S., part of, being a tract of land in the north part of said township, bounded and described as follows: Beginning at the northwest corner of T. No. 8, R. 10, W. E. L. S.; thence south along the west line of said T. No. 8, R. 10, to the north line of land said to be owned by D. Pingree, et als; thence west along said north line to the east line of section number 7 in said township No. 8, R. 11, W. E. L. S.; thence north along the east line of said section 7 and thence in the same direction 252 rods, more or less; thence west 480 rods, more or less, to the west line of said township; thence north along said west line to the point of beginning. Said tract is reputed to be owned by Engel & Lumbert, in common and undivided, and contains five thousand seven hundred ninety-nine acres, more or less.	Sixty dollars and eighty-nine cents		No. 676.

Townships.	Tax.		
 T. NO. S. R. 11, W. E. L. S., part of, being the south three-quarters of said township, bounded and described as follows: Beginning at the southwest corner of T. No. 8, R. 10, W. E. L. S.; thence north along the west line of said township No. 8, R. 10, W. E. L. S., to the south line of land said to be owned by Engel & Lumbert; thence west along the said south line to the east line of section 7; thence north along the east line of section 7; thence north along the east line of section 7; thence north along the east line of section 7; thence north along the east line of section 7; thence north line of said section; thence north in the same direction 252 rods, more or less; thence west 480 rods, more or less, to the west line of said township; thence south along said west line to the north line of T. No. 7, R. 11, W. E. L. S.; thence east along said north line to the point of beginning. Said tract is reputed to be owned by D. Pingree, et als, and contains, exclusive of Public Lot, sixteen thousand three hundred ninety-five acres, more or less. T. NO. 9, R. 11, W. E. L. S., part of, being the north half of sauge. 	One hundred ninety-six dollars and seventy-four cents	196 74	HOUSE—No. 676.
township, in common and undivided, according to a survey and plan of said township made and returned to the Land Office of the State of Maine by Noah Barker, in 1848. Said half town- ship is reputed to be owned by the Fish River Lumber Co., and contains, exclusive of Public Lot, eleven thousand one hundred acres, more or less	One hundred thirty-three dollars and twenty cents	18 3 20	
T. NO. 9, R. 11, W. E. L. S., part of, being the south half of said township, in common and undivided, according to a survey and plan of said township made and returned to the Land Office of the State of Maine by Noah Barker, in 1848. Said half town- ship is reputed to be owned by D. Pingree, et als, and contains, exclusive of Public Lot, eleven thousand one hundred acres, more or less	One hundred thirty-three dollars and twenty cents	13 3 20	

.

•

4. NO. 10, P. 11, W. E. L. S., according to a survey and plan of said township made and returned to the Land Office of the State of Maine by Noah Barker, in 1848. Said township is reputed to be owned by the American Realty Co., et al, and contains twenty-two thousand seven hundred sixty acres, more or less		238 08
T. NO. 7, R. 10, N. W. P., (Bowdoin College East), part of, being the east five-eighths part of said township, according to a sur- vey and plan of said township made by Louis Oakes, et als, a committee appointed by the Supreme Judicial Court for Piscataquis County for the partition of said township. Said east part is reputed to be owned by the Moosehead Investment Co., and contains fourteen thousand four hundred acres, more or less		194 40
T. NO. 7, R. 10, N. W. P., (Bowdoin College East), part of, being the west three-eighths of said township, in common and undivided, according to a survey and plan of said township made by Louis Oakes, et als, a committee appointed by the Supreme Judicial Court for Piscataquis County for the partition of said township. Said west part is reputed to be owned by the Hinck- lev heirs, et als, and contains, exclusive of Public Lot, seven thousand six hundred eighty acres, more or less	One hundred three dollars and sixty-eight cents	10 3 6 8
T. NO. S. R. 10, N. W. P., (Bowdoin College West), part of, being the east three-eighths part of said township, in common and undivided, according to a survey and plan of said township made by Louis Oakes, et als, a committee appointed by the Supreme Judicial Court for Piscataquis County for the par- tition of said township. Said east part is reputed to be owned by the Hinckley heirs, et als, and contains eight thousand six hundred forty acres, more or less	One hundred twenty-nine dollars and sixty cents	129 60

.

Townships.	Tax.		
T. NO. 8, R. 10, N. W. P., (Bowdoin College West), part of, being the west five-eighths part of said township, according to a sur- vey and plan of said township made by Louis Oakes, et als, a committee appointed by the Supreme Judicial Court for Pis- cataquis County for the partition of said township. Said west part is reputed to be owned by the Moosehead Investment Co., and contains, exclusive of Public Lot, thirteen thousand four hundred forty acres, more or less-	Two hundred one dollars and sixty cents	201 60	HOUS
T. A. R. 12, W. E. L. S., part of, being the north part of said town- ship, being that part set off to Wesleyan Academy, according to a survey and plan of said tract made and returned to the Land Office of the State of Maine by Hiram Rockwood, in 1831. Said tract is reputed to be owned by J. S. & F. T. Bradstreet and contains, exclusive of Public Lot, eleven thousand forty acres, more or less	One has beed forte sine dellars and four conta	149 04	E—No. 676
T. A. R. 12, W. E. L. S., part of, being the south part of said town- ship, in common and undivided, according to a survey and plan of said south part made and returned to the Land Office of the State of Maine by Joseph Norris, in 1827. Said south part is reputed to be owned by the estate of Harriet S. Griswold, et als, and contains, exclusive of Public Lot, thirteen thousand seven hundred seventy-five acres, more or less	One hundred forty-nine dollars and four cents One hundred eighty-five dollars and ninety-six cents	149 04 185 96	
T. NO. 1, R. 12, W. E. L. S., part of, being the north two-thirds part of said township, in common and undivided, according to a survey and plan of said township made and returned to the Land Office of the State of Maine by Joseph Norris, in 1827. Said two-thirds is reputed to be owned by the Great Northern Paper Co., et als, and contains, exclusive of Public Lot, four- teen thousand seven hundred twenty acres, more or less	One hundred seventy-six dollars and sixty-four cents	176 64	

T. NO. 1, R. 12, W. E. L. S., part of, being the south one-third part of said township, according to a survey and plan of said township made and returned to the Land Office of the State of Maine by Zebulon Bradley, et als, in 1843. Said one-third is reputed to be owned by J. S. & F. T. Bradstreet and contains, exclusive of Public Lot, seven thousand three hundred sixty acres, more or less	Ninety-three dollars and eighty-four cents	93 84	
T. NO. 2, R. 12, W. E. L. S., part of, being sections 1, 2, that part of section 7 lying west of Black brook, sections 28, 29, 30, 31, 36 and the west half of section 34, known as the "Neally Lots," according to a survey and plan of said township made by Edwin and Thomas Rose. Said sections are reputed to be owned by John Cassidy and contain five thousand one hundred fifty-six acres, more or less.	Sixty-nine dollars and sixty-one cents	69 61	Ť
T. NO. 2, R. 12, W. E. L. S., part of, being sections 4, 5, 6, 10, 11 and 12, in common and undivided, known as the "Pickering Lots," according to a survey and plan of said township made by Edwin and Thomas Rose. Said sections are reputed to be owned by the heirs of H. E. Prentiss, et als, and contain three thousand eight hundred sixteen acres, more or less	Fifty-one dollars and fifty-two cents	51 62	IOUSE]
T. NO. 2, R. 12, W. E. L. S., part of, being sections 3, that part of section 7 lying east of Black brook, sections 8, 9, 13, 14, 15, 16, 17, 18, 19, 20, 21, 22, 23, 24, 25, 26, 27, 32 and 33, in common and un- divided, known as the "Clark Lots," according to a survey and plan of said township made by Edwin and Thomas Rose. Said sections are reputed to be owned by John Cassidy, et als, and contain thirteen thousand sixty-eight acres, more or less	One hundred seventy-six dollars and forty-two cents	1 76 42	No. 676.
T. NO. 3, R. 12, W. E. L. S., part of, being the east half of said township, according to a survey and plan of said township made and returned to the Land Office of the State of Maine by Edwin Rose, in 1834. Said half is reputed to be owned by J. P. & C. P. Webber and contains, exclusive of Public Lot, eleven thousand twenty acres, more or less.	One hundred twenty-three dollars and ninety-seven cents	123 97	

•

Townships.	Tax.		
 T. NO. 3, R. 12, W. E. L. S., part of, being the west half of said township, according to a survey and plan of said township made and returned to the Land Office of the State of Maine by Edwin Rose, in 1834. Said half is reputed to be owned by F. H. Appleton, et al, and contains, exclusive of Public Lot, eleven thousand twenty acres, more or less. 	No. One hundred fifteen dollars and seventy-one cents	115 71	HOUSE-
T. NO. 4, R. 12, W. E. L. S., part of, being sections 4, 5, 6, 10, 11, 12, 16, 17, 18, 21, 22, 23, 26, 27, 28, 31, 32 and 33, according to a survey and plan of said township made and returned to the Land Office of the State of Maine by Caleb Leavitt, et als, in 1835. Said sections are reputed to be owned by Abbie P. Godfrey, et als, and contain, in common and undivided, exclusive of Public Lot, eleven thousand seventy-two acres, more or less.	One hundred sixteen dollars and twenty-six cents	116 26	-No. 676.
T. NO. 4, R. 12, W. E. L. S., part of, being sections 2, 3, 7, 8, 9, 13, 14, 15, 19, 20, 24, 25, 29, 30, 34, 35, 36, 37 and 38, and that part of section 1 not included in the Public Lot. Said sections are reputed to be owned by the Great Northern Paper Co., and contain ten thousand eight hundred fifty-two acres, more or less	One hundred sixty-two dollars and seventy-eight cents	162 78	
T. NO. 5, R. 12, W. E. L. S., in common and undivided, according to a survey and plan of said township made and returned to the Land Office of the State of Maine by William P. Parrott, et al, in 1840. Said township is reputed to be owned by the Hinckley heirs, et als, and contains, exclusive of Public Lot, twenty-three thousand three hundred thirty-seven acres, more or less	Three hundred fifteen dollars and five cents	315 05	

.

.

.

.

5
5
HOUSE
E—No.
676.
3
2

Townships.	Tax.	
T. NO. 9, R. 12, W. E. L. S., part of, being the south half of said township, in common and undivided, according to a survey and plan of said township made and returned to the Land Office of the State of Maine by R. B. Tarbox, et als, in 1849. Said south half is reputed to be owned by D. Pingree, et als, and contains ten thousand six hundred ninety-two acres, more or less		128 30
T. NO. 10, R. 12, W. E. L. S., in common and undivided, according to a survey and plan of said township made and returned to the Land Office of the State of Maine by Noah Barker, in 1847, not including the Heron Lake Dam Lot, so called. Said town- ship is reputed to be owned by the S. F. Hersey estate, et als, and contains, exclusive of Public Lot, twenty-one thousand two hundred seventy-six acres, more or less	Two hundred twenty-three dollars and forty cents	2 23 40
T. NO. 10, R. 12, W. E. L. S., part of, being a tract of land situated in the southeast corner of the west one-half of said township and on the Allegash river. Said lot, known as the Heron Lake Dam Lot, contains seven hundred fourteen acres, more or less	Seven dollars and fifty cents	7 50
T. A, R. 13, W. E. L. S., with the exception of the Sawyer Farm, so called, according to a survey and plan of said township made by William P. Oakes, in 1399. Said township is reputed to be owned by the Hollingsworth & Whitney Co., and contains, exclusive of Public Lot, twenty-one thousand seven hundred twenty acres, more or less	Four hundred seven dollars and twenty-five cents	40 7 25

۰

.

т. 14	A, R. 13, W. E. L. S., part of, being a farm and the buildings thereon, situated in the northwest corner of said township, bounded and described as follows: Beginning at the northwest corner of said township; thence east along the north line of said township 320 rods; thence south 160 rods; thence west 320 rods to the west line of said township; thence north along said west line 160 rods, to the point of beginning. Said described tract is reputed to be owned by C. L. Sawyer and contains three hundred twenty acres, more or less.	Twenty-eight dollars and eighty cents	28 80	
т.	A 2, RANGES 13 AND 14, W. E. L. S., part of, in common and undivided, being a tract of land lying in the east part of said township, known as the Baker Mountain Tract, and bounded and described as follows: On the north by the south line of township A, R. 13, W. E. L. S.; on the east by the west line of the Public Lots; on the south by the north line of townships 7, R. 10, and 8, R. 10, N. W. P.; on the west by land said to be owned by S. R. Prentiss, et als. Said tract is reputed to be owned by J. P. & C. P. Webber, et als, and contains two thousand six hundred ninety-five acres, more or less	Thirty-seven dollars and thirty-six cents	37 36	HOUSE
Т	A 2. RANGES 13 AND 14, W. E. L. S., part of, in common and undivided, bounded and described as follows: On the north by the south line of townships A, R. 13, and A, R. 14, W. E. L. S.; on the east by land said to be owned by J. P. & C. P. Webber, et als; on the south by the north line of township 8, R. 10, N. W. P., and the town of Greenville; on the west by Moosehead Lake, not including in said description two shore lots on Moosehead Lake of 100 acres and 82 acres, respectively. Said tract is reputed to be owned by S. R. Prentiss, et als, and contains fourteen thousand two hundred seventy acres, more or less	One hundred ninety-two dollars and sixty-four cents	192 64	⊊—No. 676.
т	A 2. RANGES 13 AND 14, W. E. L. S., part of, being a shore lot on Moosehead Lake. in the southwest part of said township. Said lot is reputed to be owned by the Burnt Jacket Camp Club and contains one hundred acres, more or less.	One dollar and fifty cents	1 50	

Townships.	Tax.		
T. A 2, RANGES 13 AND 14, W. E. L. S., part of, being a shore lot on Moosehead Lake at the end of the point north of Beaver Cove. Said lot is reputed to be owned by Charles B. Dunn and contains eighty-two acres, more or less	One dollar and twenty-three ceuts	1 23	
T. NO. 1, R. 13, W. E. L. S., part of, being sections 1, 2, 3, 7, 8, 9, 13, 14, 19, 20, 21, 22, 23, 24, 25, 26, 27, 29, 30, 31, 32, 33, 34, 35 and 36, in common and undivided, according to a survey and plan of said township made and returned to the Land Office of the State of Maine by Isaac S, Small in 1842. Said sections are reputed to be owned by the H. W. & Eliza A. Bradbury estate and contain fourteen thousand nine hundred acres, more or less	Two hundred forty-five dollars and eighty-five cents	245 85	
T. NO. 1, R. 13, W. E. L. S., part of, being sections 4, 5, 10, 11, 16 and 17, in said township, according to a survey and plan of said township made and returned to the Land Office of the State of Maine by Isaac S. Small, in 1842. Said sections are reputed to be owned by C. F. Woodard and contain three thousand eight hundred twenty-eight acres, more or less	Fifty-one dollars and sixty-eight cents	51 68	
T. NO. 1, R. 13, W. E. L. S., part of, being sections 6, 12 and 18, in common and undivided, according to a survey and plan of said township made and returned to the Land Office of the State of Maine by Isaac S. Small, in 1842. Said sections are reputed to be owned by the Bradley Land & Lumber Co., et al, and con- tain one thousand eight hundred fifty-two acres, more or less.	Thirty dollars and fifty-six cents	30 56	

T. NO. 2, R. 13, W. E. L. S., part of, being that part of said town- ship that lies westerly and southerly of Ragged Lake and Ragged stream, according to a survey and plan of said town- ship made and returned to the Land Office of the State of Maine by Joseph L. Kelsey, in 1831. Said described land is reputed to be owned by the Great Northern Paper Co., and contains thir- teen thousand eight hundred forty acres, more or less	One hundred eighty-six dollars and eighty-four cents	186 84
T. NO. 2, R. 13, W. E. L. S., part of, being that part of said town- ship that lies easterly and northerly of Ragged Lake and stream, according to a survey and plan of said township made and returned to the Land Office of the State of Maine by Joseph L. Kelsey, in 1831. Said described land is reputed to be owned by T. U. Coe and contains five thousand one hundred eighty-one acres, more or less	Sixty-nine dollars and ninety-four cents	6 9 94
T. NO. 2, R. 13, W. E. L. S., part of, being the large island in Ragged Lake, in common and undivided, according to a survey and plan of said township made and returned to the Land Office of the State of Maine by Joseph L. Kelsey, in 1831. Said island is reputed to be owned by the Great Northern Paper Co., et al, and contains ninety-five acres, more or less	One dollar and forty-two cents	HOUSE- 1 4?
T. NO. 3, R. 13, W. E. L. S., in common and undivided, according to a survey and plan of said township made and returned to the Land Office of the State of Maine by Joseph L. Kelsey, in 1831. Said township is reputed to be owned by the Boynton Land Co., et als, and contains, exclusive of Public Lot, twenty- two thousand forty acres, more or less	Two hundred eighty-one dollars and one cent	-No. 676 281 01
F. NO. 4, R. 13, W. E. L. S., in common and undivided, according to a survey and plan of said township made and returned to the Land Office of the State of Maine by Caleb Leavitt, et al, in 1835. Said township is reputed to be owned by the Great Northern Paper Co., et als, and contains, exclusive of Public Lot, twenty-one thousand five hundred ninety-two acres, more or less	Two hundred ninety-one dollars and fifty-six cents	291 56

211

.

Townships.	Tax.		
T. NO. 5, R. 13, W. E. L. S., (Chesuncook), part of, being the tract of land conveyed by the State of Maine to the Maine Female Seminary, in common and undivided, according to a survey and plan of said township made and returned to the Land Office of the State of Maine by Mark Barker. Said tract is reputed to be owned by D. Pingree, et al, and contains three thousand nine hundred ninety-three acres, more or less	Fifty-three dollars and ninety-one cents	53 91	H
T. NO. 5, R. 13, W. E. L. S., (Chesuncook), part of, being the entire township, in common and undivided, not including the Maine Female Seminary Grant and the settlers' lots at the head of Chesuncook Lake, according to a survey and plan of said town- ship made and returned to the Land Office of the State of Maine by D. Barker, in 1859. Said township, with the exceptions noted, is reputed to be owned by John Cassidy, et als, and contains fourteen thousand four hundred nineteen acres, more or less	One hundred seventy-three dollars and three cents	173 03	DUSE—No.
T. NO. 5, R. 13, W. E. L. S., (Chesuncook), part of, being lot A of the settlers' lots, so called, according to a survey and plan of said township made and returned to the Land Office of the State of Maine by D. Barker, in 1859. Said lot contains one hundred fifty-four acres, more or less	Two dollars and thirty-one cents	2 31	676.
T. NO. 5. R. 13, W. E. L. S., (Chesuncook), part of, being lot B of the settlers' lots, so called, according to a survey and plan of said township made and returned to the Land Office of the State of Maine by D. Barker, in 1559. Said lot contains one hundred fifty-one acres, more or less.	Two dollars and twenty-six cents	2 26	
T. NO. 5. R. 13, W. E. L. S., (Chesuncook), part of, being lot C of the settlers' lots, so called, according to a survey and plan of said township made and returned to the Land Office of the State of Maine by D. Barker, in 1859. Said lot contains one hundred ninety-two acres, more or less	Two dollars and eighty-eight cents	2 88	

т	2. NO. 5, R. 13, W. E. L. S., (Chesuncook), part of, being lot D of the settlers' lots, so called, according to a survey and plan of said township made and returned to the Land Office of the State of Maine by D. Barker, in 1859. Said lot contains one hundred seventy-four acres, more or less	Two dollars and sixty-one cents	2 61	
т	NO. 5, R. 13, W. E. L. S., (Chesuncook), part of, being lot F of the settlers' lots, so called, according to a survey and plan of said township made and returned to the Land Office of the State of Maine by D. Barker, in 1859. Said lot contains one hundred forty-seven acres, more or less	Two dollars and twenty-one cents	2 21	
т	NO. 5, R. 13, W. E. L. S., (Chesuncook), part of, being lot G of the settlers' lots, so called, according to a survey and plan of said township made and returned to the Land Office of the State of Maine by D. Barker, in 1859. Said lot contains one hundred fifty-one acres, more or less	Two dollars and twenty-seven cents	2 27	HOUSE
T	NO. 5, R. 13, W. E. L. S., (Chesuncook), part of, being lot H of the settlers' lots, so called, according to a survey and plan of said township made and returned to the Land Office of the State of Maine by D. Barker, in 1859. Said lot contains one hundred sixty-four acres, more or less	Two dollars and forty-six cents	2 46	SE-No
т	NO. 5, R. 13, W. E. L. S., part of, being lot E of the settlers' lots, so called, according to a survey and plan of said lot made and returned to the Land Office of the State of Maine by D. Barker, in 1859. Said lot contains one hundred acres, more or less	One dollar and fifty cents	1 50), 676.
т	NO. 5, R. 13, W. E. L. S., part of, being lot I of the settlers' lots, so called, according to a survey and plan of said lot made by D. Barker, in 1859. Said lot contains one hundred fifty-five acres, more or less	Two dollars and thirty-three cents	2 33	
т	NO: 6, R. 13, W. E. L. S., in common and undivided, according to a survey and plan of said township made and returned to the Land Office of the State of Maine by William P. Parrott, et al, in 1840. Said township is reputed to be owned by John Cassidy, and contains, exclusive of Public Lot, twenty-one thousand nine hundred eighty-three acres, more or less	Two hundred ninety-six dollars and seventy-eight cents	296 78	
		· · · · · · · · · · · · · · · · · · ·		213

.

.

Ś

Townships.	Tax.		
T. NO. 7, R. 13, W. E. L. S., in common and undivided, according to a survey and plan of said township made and returned to the Land Office of the State of Maine by William P. Parrott, et al, in 1840. Said township is reputed to be owned by D. Pingree, et als, and contains, exclusive of Public Lot, twenty- three thousand two hundred seventy-two acres, more or less	Two hundred ninety-six dollars and seventy-three cents	296 73	
T. NO. 8, R. 13, W. E. L. S., (Eagle Lake), in common and un- divided, according to a survey and plan of said township made and returned to the Land Office of the State of Maine by Wil- liam P. Parrott, et al, in 1840. Said township is reputed to be owned by D. Pingree, et als, and contains, exclusive of Public Lot, twenty-two thousand eight hundred thirty-five acres, more or less	Two hundred ninety-one dollars and fifteen cents	291 15	HOUSE-
T. NO. 9, R. 13, W. E. L. S., in common and undivided, according to a survey and plan of said township made and returned to the Land Office of the State of Maine by Noah Barker, in 1847. Said township is reputed to be owned by D. Pingree, et als, and contains, exclusive of Public Lot, twenty-two thousand three hundred eighty-three acres, more or less	• Two hundred sixty-eight dollars and sixty cents	268 60	- <u>N</u> 0, 070.
T. NO. 10, R. 13, W. E. L. S., part of, being the south half and the northeast quarter, in common and undivided, according to a survey and plan of said township made and returned to the Land Office of the State of Maine by Noah Barker, in 1847. Said described land is reputed to be owned by the American Realty Co., et als, and contains, exclusive of Public Lot, sixteen thou- sand six hundred eighty-nine acres, more or less	One hundred seventy-five dollars and twenty-four cents	175 24	
T. NO. 10, R. 13. W. E. L. S., part of, being the northwest quarter of said township, in common and undivided, according to a survey and plan of said township made by Noah Barker, in 1847. Said described land is reputed to be owned by the estate of George and heirs of I. Stetson, et al. and contains, exclusive of Public Lot, five thousand five hundred sixty-three acres, more or less.	Fifty-eight dollars and forty-one cents	• 58 41	

•

T. A. R. 14, W. E. L. S. (Luly Bay), with the exception of lot 1, according to a survey and plan of said township made by Kob- ert Scammon, in 1837. Stild township is reputed to be owned by the Hollingsworth & Whitney Co., and contains, exclusive of Public Lot, eighteen thousand four acres, more or less	according to a survey and plan of said township made by Rob- ert Scammon, in 1837. Said township is reputed to be owned by the Hollingsworth & Whitney Co., and contains, exclusive of Public Lot, eighteen thousand four acres, more or less
of said township, according to a survey and plan of said township, according to a survey and plan of said township, in common and undivided, bounded and described as follows: Beginning on the east slore of Spencer Bay in Moosehead Lake at the north line of A, R, 14, W, E, L, S.; thence and not be south line of A, R, 14, W, E, L, S.; thence south along the south line of	of said township, according to a survey and plan of said town- ship made by Robert Scammon, in 1837. Said lot is reputed to be owned by C. L. Sawyer and contains one hundred sixty acres,
part of said township, in common and undivided, bounded and described as follows: Beginning on the east shore of Spencer Bay in Moosehead Lake at the north line of A, R. 14, M, Y. E. L. S.; thence enst along the north line of A, R. 14, and A, R. 13, to the west line of T. No. 1, R. 13, W. E. L. S.; thence north along said west line to the south line of Land said to be owned by the Bradbury to the shore of Spencer Bay; thence south along the south line of Land Spencer Bay to the point of beginning. Said described land is reputed to be owned by William Stanford Stevens, et als, and contains eleven thousand three hundred five acres, more or less	more or less
described as follows: Beginning on Moosehead Lake at the south line of Day's Academy Grant; thence easterly along the of said Day's Academy Grant; thence north along said east line two miles, 296 rods, to the south line of Middlesex Canal, W. E. L. S.; thence east along said south line seven miles, 64 rods, to the south line of X, R. 14, W. E. L. S.; thence east along said south line 380 rods to the west line of T. No. 1, R. 13, W. E. L. S.; thence south along said west line to the north line of land said to be owned by William S. Stevens, et als; thence westerly along said north line to the shore of Spencer Bay; thence along the shore of Spencer Bay and Moosehead Lake to the point of beginning. Said described land is reputed to be owned by the Bradbury estate, et als, and contains, exclusive of Public Lot,	part of said township, in common and undivided, bounded and described as follows: Beginning on the east shore of Spencer Bay in Moosehead Lake at the north line of A, R. 14, W, E. L. S.; thence east along the north line of A, R. 14, and A, R. 13, to the west line of T. No. 1, R. 13, W. E. L. S.; thence north along said west line to the south line of land said to be owned by the Bradbury estate; thence west along the south line of said Bradbury to the shore of Spencer Bay; thence south along the shore of said Spencer Bay to the point of beginning. Said described land is reputed to be owned by William Stanford Stevens, et als, and contains eleven thousand three hundred five acres, more or less
	described as follows: Beginning on Moosehead Lake at the south line of Day's Academy Grant; thence easterly along the of said Day's Academy Grant; thence north along said east line two miles, 296 rods, to the south line of Middlesex Canal, W. E. L. S.; thence east along said south line seven miles, 64 rods, to the south line 300 rods to the west line of T. No. 1, R. 13, W. E. L. S.; thence south along said west line of T. No. 1, R. 13, W. E. L. S.; thence south along said west line of T. No. 1, R. 13, W. E. L. S.; thence south along said west line to the north line of land said to be owned by William S. Stevens, et als; thence westerly along said north line to the shore of Spencer Bay; thence along the shore of Spencer Bay and Moosehead Lake to the point of beginning. Said described land is reputed to be owned by the Bradbury estate, et als, and contains, exclusive of Public Lot,

Townships.	Tax.		
X, R. 14, W. E. L. S., according to a survey and plan of said town- ship made and returned to the Land Office of the State of Maine by Joseph L. Kelsey, in 1831. Said tract is reputed to be owned by John Cassidy and contains, exclusive of Public Lot, five thousand seven hundred fifty-four acres, more or less	Eighty-six dollars and thirty-one cents	86 31	HO
'T. NO. 3, RANGES 14 AND 15, W. E. L. S., part of, being the east part of said township, in common and undivided, according to a survey and plan of said township made and returned to the Land Office of the State of Maine by Josiah Spaulding, et als, in 1845. Said east part is reputed to be owned by Abbie P. God- frey, et als, and contains, exclusive of Public Lot, seventeen thousand nine hundred twenty-eight acres, more or less	'Two hundred forty-two dollars and three cents	242 03	USE-No.
T. NO. 3. RANGES 14 AND 15. W. E. L. S., part of, being a tract of land lying in the northeast part of the west part of said town- ship, in common and undivided, bounded and described as fol- lows: On the north by the south line of township 4, R. 14, W. E. L. S.; on the east, south and west by land said to be owned by F. H. and M. S. Appleton. Said tract is reputed to be owned by John Ross, et als, and contains one thousand eight hundred fifty-six acres, more or less.	Twenty-seven dollars and eighty-four cents	27 84	676.
T. NO. 3, RANGES 14 AND 15, W. E. L. S., part of, being a tract of land lying in the southeast part of the west part of said town- ship, in common and undivided, bounded and described as fol- lows: On the north by the Public Lot; on the east by the west line of the east part of said township; on the south and west by land said to be owned by F. H. and M. S. Appleton. Said tract is reputed to be owned by John Ross, et als, and contains two thousand seven hundred twenty-five acres, more or less	Forty dollars and eighty-eight cents	40 88	

PISCATAQUIS COUNTY WILD LANDS-Continued.

-

T. NO. 3, RANGES 14 AND 15, W. E. L. S., part of, being a tract of land lying in the northwest part of the west part of said township, in common and undivided, bounded and described as follows: On the north, east and south by land said to be owned by F. H. and M. S. Appleton; on the west by the east line of township known as Seboomook. Said tract is reputed to be owned by John Ross, et als, and contains one thousand three hundred ninety-two acres, more or less		20 85	
T. NO. 3, RANGES 14 AND 15, W. E. L. S., part of, being the entire west part of the township, in common and undivided, with the exception of three tracts described as follows: A tract lying in the northeast part of the said west part and containing 1,856 acres; a tract lying in the southeast part of said west part and containing 2,725 acres; and a tract lying in the northwest part of said west part and containing 1,392 acres. Said west part of said township, with the exceptions noted, is reputed to be owned by John Ross, et als, and contains, exclusive of Public Lot, seventeen thousand two hundred sixteen acres, more or less		258 24	HOU
T. NO. 4. R. 14. W. E. L. S., part of, being the southeast quarter of said township, in common and undivided, according to a sur- vey and plan of said township made and returned to the Land Office of the State of Maine by Zebulon Bradley, et al., in 1833, Said southeast quarter is reputed to be owned by John Cassidy, et als, and contains, exclusive of Public Lot, six thousand two hundred fourteen acres, more or less		8 3 89	SE-No.
T. NO. 4, R. 147W. E. L. S., part of, being the north half and the southwest quarter of said township, according to a survey and plan of said township made and returned to the Land Office of the State of Maine by Zebulon Bradley, et al. in 1833. Said three-quarters is reputed to be owned by P. A. Strickland and contains, exclusive of Public Lot, eighteen thousand six hun- dred forty-one acres, more or less		251 66	676.
]		

PISCATAQUIS COUNTY WILD LANDS-Continued.

Townships.	Tax.		
T. NO. 5, R. 14, W. E. L. S., in common and undivided, according to a survey and plan of said township made by Josiah Spauld- ing, et als, in 1845. Said township is reputed to be owned by P. A. Strickland and contains, exclusive of Public Lot, twenty- one thousand seven hundred seventy-three acres, more or less	Two hundred ninety-three dollars and ninety-four cents	293-94	HOUS
T. NO. 6, R. 14, W. E. L. S., part of, being the north half of said township, in common and undivided, according to a survey and plan of said township made and returned to the Land Office of the State of Maine by R. B. Tarbox, et als, in 1849. Said north half is reputed to be owned by John Cassidy, and contains, exclusive of Public Lot, eleven thousand three hundred eighty- nine acres, more or less	One hundred forty-five dollars and twenty-one cents	145 21	E—No. 676
T. NO. 6, R. 14, W. E. L. S., part of, being the south half of said township, in common and undivided, according to a survey and plan of said township made and returned to the Land Office of the State of Maine by R. B. Tarbox, et als, in 1849. Said south half is reputed to be owned by Chas. P. Stetson, et als, and con- tains, exclusive of Public Lot, eleven thousand three hundred eighty-nine acres, more or less	One hundred forty-five dollars and twenty-one cents	145 21	<u>.</u>
T. NO. 7, R. 14, W. E. L. S., part of, being the west half and the northeast quarter of said township, in common and undivided, according to a survey and plan of said township made and returned to the Land Office of the State of Maine by William P. Parrott, in 1841. Said three-quarters is reputed to be owned by D. Pingree, et als, and contains, exclusive of Public Lot, seventeen thousand nine hundred eighty-four acres, more or less	Two hundred forty-two dollars and seventy-eight cents	243-78	

T. NO. 7, R. 14, W. E. L. S., part of, being the southeast quarter of said township, in common and undivided, according to a survey and plan of said township made and returned to the Land Office of the State of Maine by William P. Parrott, in 1841. Said quarter is reputed to be owned by D. Pingree, et als, and contains, exclusive of Public Lot, five thousand nine hun- dred ninety-five acres, more or less.	Seventy-six dollars and forty-four cents	76 44	
T. NO. 8, R. 14, W. E. L. S., in common and undivided, according to a survey and plan of said township made and returned to the Land Office of the State of Maine by William P. Parrott, in 1841. Said township is reputed to be owned by D. Pingree, et als, and contains, exclusive of Public Lot, twenty-two thou- sand eight hundred twenty acres, more or less	Two hundred seventy-three dollars and eighty-four cents	273 84	
T. NO. 9, R. 14, W. E. L. S., in common and undivided, according to a survey and plan of said township made and returned to the Land Office of the State of Maine by Isaac S. Small, et als, in 1848. Said township is reputed to be owned by the Bradley Land Co., et als, and contains, exclusive of Public Lot, twenty- two thousand five hundred fifty-eight acres, more or less	Two hundred seventy dollars and seventy cents	270 70	HOUSE
T. NO. 10, R. 14, W. E. L. S., in common and undivided, according to a survey and plan of said township made and returned to the Land Office of the State of Maine by Isaac S. Small, et als, in 1848. Said township is reputed to be owned by the estate of George and heirs of I. Stetson, et als, and contains. exclusive of Public Lot, twenty-three thousand one hundred twenty-three acres, more or less.	Two hundred forty-two dollars and seventy-nine cents		—No. 676
SUGAR ISLAND, situated in Moosehead Lake, according to a survey and plan of said island made and returned to the Land Office of the State of Maine by Joseph Norris, in 1827. Said island contains five thousand four hundred thirty-two acres, more or less	One hundred ninety-five dollars and fifty-five cents	242 79 195 55	
DEER ISLAND, situated in Moosehead Lake. according to a survey and plan of said island made and returned to the Land Office of the State of Maine by Joseph Norris, in 1827. Said island contains two thousand two hundred forty-two acres. more or less	Eighty dollars and seventy-one cents	80 71	

PISCATAQUIS COUNTY WILD LANDS-Continued.

Townships.	Tax.	
MIDDLESEX CANAL, so called, being one of the two townships of land conveyed by deed of the Land Agent of the Common- wealth of Massachusetts to the proprietors of the Middlesex Canal and lying east of Moosehead Lake, according to the sur- vey and plan of said township made by Andrew Strong and Eben Greenleaf, in September, 1816, said deed being recorded in the Land Office of the State of Maine, volume 5, page 99. Said township is reputed to be owned by the estate of George and heirs of I. Stetson, and contains, exclusive of Public Lot, twenty-two thousand eighty acres, more or less	Three hundred sixty-four dollars and thirty-two cents	364 32
DAY'S ACADEMY, so called, part of, being the tract of land con- veyed by the deed of the Land Agent of the Commonwealth of Massachusetts to Day's Academy, December 14, 1816, and re- corded in the Land Office of the State of Maine, volume 4, page 139, excepting a lot of 50 acres near the south line of said town- ship said to be owned by the Hajoalmean Club; also a lot of 89 acres situated on Moosehead Lake in the northwest part of said township; also a lot of land of 380 acres situated on Kineo Bay and Moosehead Lake in the western part of said township, said to be owned by the Kineo Co. Said tract, with the excep- tions noted, is reputed to be owned by the Hollingsworth & Whitney Co., and contains, exclusive of Public Lot, fourteen thousand seven hundred fifty-two acres, more or less	Three hundred nine dollars and seventy-nine cents	304 32 309 79
DAY'S ACADEMY, so called, part of, being a lot in the south part of said township, bounded and described as follows: On the north and east by land of the Hollingsworth & Whitney Co.; on the south by the south line of said Day's Academy Grant; on the west by land of Hollingsworth & Whitney Co. Said lot is reputed to be owned by the Hajoalmean Club and contains fifty acres, more or less.	One dollar and five cents	1 05
DAY'S ACADEMY, so called, part of, being a lot in the northwest part of said township, on the shore of Moosehead Lake. Said lot is reputed to be owned by Frank Smith and Levi Folsom and contains eighty-nine acres, more or less	One dollar and eighty-seven cents	1 87

DAY'S ACADEMY, so called, part of, being a lot in the west part of said township on the shore of Moosehead Lake, bounded and described as follows: Beginning on the east shore of Kineo Bay; thence north 44 degrees east 385 rods; thence north 46 degrees west 201 rods to the shore of Moosehead Lake; thence south along said shore of Moosehead Lake to the point of begin- ning, according to a survey and plan of said lot made by Wil- liam P. Oakes, in 1898. Said described lot is reputed to be owned by the Kineo Co., and contains 380 acres, more or less		7 98	
T. NO. 4. R. 15, W. E. L. S., in common and undivided, according to a survey and plan of said township made and returned to the Land Office of the State of Maine by Zebulon Bradley, et al, in 1833. Said township is reputed to be owned by John Cassidy, et als, and contains, exclusive of Public Lot, twenty thousand four hundred sixty-five acres, more or less	Two hundred seventy-six dollars and twenty-eight cents	276 28	Ξ
T. NO. 5, R. 15, W. E. L. S., part of, being the south half and the northeast quarter of said township, in common and undivided, according to a survey and plan of said township made and returned to the Land Office of the State of Maine by Zebulon Bradley, in 1843. Said south half and northeast quarter is re- puted to be owned by the Harriet S. Griswold estate, et als, and contains, exclusive of Public Lot, sixteen thousand three hundred eighty-nine acres, more or less.	One bundred seventy-two dollars and nine cents	172 09	IOUSE—No
T. NO. 5, R. 15, W. E. L. S., part of, being the northwest quarter of said township, in common and undivided, according to a survey and plan of said township made and returned to the Land Office of the State of Maine by Zebulon Bradley, in 1843. Said northwest quarter is reputed to be owned by D. Pingree, et als, and contains, exclusive of Public Lot, five thousand four hundred sixty-three acres, more or less	Fifty-seven dollars and thirty-six cents	57 36). 676.
T. NO. 6, R. 15, W. E. L. S., in common and undivided, according to a survey and plan of said township made and returned to the Land Office of the State of Maine by William P. Parrott, in 1841. Said township is reputed to be owned by D. Pingree, et als, and contains, exclusive of Public Lot, twenty-two thou- sand six hundred fifty acres, more or less	Two hundred eighty-eight dollars and four cents	288 04	

PISCATAQUIS COUNTY WILD LANDS-Concluded.

Townships.	Tax.		
T. NO. 7, R. 15, W. E. L. S., part of, being the east part of said township, in common and undivided, according to a survey and plan of said township made and returned to the Land Office of the State of Maine by William Dwelley, Jr., in 1851. Said east part is reputed to be owned by James H. Smith, et als, and contains, exclusive of Public Lot, eleven thousand seven hundred eighty-eight acres, more or less.	One hundred fifty-nine dollars and fourte e n cents	159 14	HOU
T. NO. 7, R. 15, W. E. L. S., part of, being the west part of said township, in common and undivided, according to a survey and plan of said township made and returned to the Land Office of the State of Maine by William Dwelley, Jr., in 1851. Said west part is reputed to be owned by the estate of George and heirs of I. Stetson, et als, and contains, exclusive of Public Lot, eleven thousand three hundred sixty-eight acres, more or less	One hundred thirty-six dollars and forty-two cents	136 42	ISE—No. 676.
T. NO. 8, R. 15, W. E. L. S., in common and undivided, according to a survey and plan of said township made and returned to the Land Office of the State of Maine by William P. Parrott, in 1851. Said township is reputed to be owned by the estate of George and heirs of 1. Stetson, et als, and contains, exclusive of Public Lot, twenty-two thousand seven hundred twenty-two acres, more or less	Two hundred fifty-five dollars and sixty-two cents	2 55 62	6.
T. NO. 9, R. 15, W. E. L. S., in common and undivided, according to a survey and plan of said township made and returned to the Land Office of the State of Maine by Isaac S. Small, et al, in 1848. Said township is reputed to be owned by the estate of George and heirs of I. Stetson, et als, and contains, exclusive of Public Lot, twenty-two thousand nine hundred fifty acres, more or less	Two hundred fifty-eight dollars and eighteen cents	258-18	

T. NO. 10, R. 15, W. E. L. S., in common and undivided, according to a survey and plan of said township made and returned to the Land Office of the State of Maine by Isaac S. Small, in 1848. Said township is reputed to be owned by D. Pingree, et als, and contains, exclusive of Public Lot, twenty-two thousand two hundred ninety acres, more or less.	Two hundred thirty-four dollars and four cents	234 04
MOOSE ISLAND, situated in Moosehead Lake, according to a survey and plan of said island made and returned to the Land Office of the State of Maine by Joseph Norris, in 1837. Said island contains three bundred acres, more or less	Nine dollars	9 0 0
K1NEO, so called, being the peninsula extending into Moosehead Lake from the east side of said lake and lying immediately westerly and contiguous to Day's Academy Grant, according to a survey and plan of said Kineo made and returned to the Land Office of the State of Maine by Joseph Norris, in 1827. Said Kineo contains one thousand one hundred fifty acres, more or less	Four hundred fifty dollars	450 00 U
FARM ISLAND, situated in Moosehead Lake, according to a survey and plan of said island made and returned to the Land Office of the State of Maine by Joseph Norris, in 1827, Said island contains five hundred acres, more or less	Fifteen dlolars	
KINGSBURY PLANTATION, (formerly township No. 3, R. 2, B. K. P., E. K. R.), containing twenty-four thousand acres, more or less	Two hundred eighty-eight dollars	0. 288-00 07
Total	Twenty-five thousand nine hundred sixty dollars and ninety cents	\$25,960 90

Townships.	Tax.		
No. 3, R. 5, B. P. E. K. R	Five dollars and seventy-six cents	\$ 5 76	
No. 2, R. 6, B. P. E. K. R.	Fifteen dollars and eighty-four cents	15 84	
No. 1, R. 9, W. E. L. S.	Six dollars and forty-eight cents	6 48	
No. 2, R. 9, W. E. L. 8	Eight dollars and twenty-five cents	8 25	! !
No. 3, R. 9, W. E. L. S.	Six dollars	6 00	Õ
No. 4, R. 9, W. E. L. S	Six dollars and seventy-five cents	6 75	g
No. 5, R. 9, W. E. L. S.	Four dollars and fifty cents	4 50	ਜ਼ਿ
No. 6, R. 9, W. E. L. S	Six dollars	6 00	1
No. 7, R. 9, W. E. L. S.	Twelve dollars	12 00	0
No. 8, R. 9, W. E. L. S	Ten dollars and fifty cents	10 50	67
No. 9, R. 9, W. E. L. S	Nine dollars and seventy-five cents	9 75	ġ.
No. 10, R. 9, W. E. L. S.	Nine dollars	9 00	
A, R. 10, W. E. L. S.	Six dollars and forty-eight cents	6 48	
B, R. 10, W. E. L. S.	Five dollars and ten cents	$5 \ 10$	
No. 1, R. 10, W. E. L. S	Eight dollars and sixty-four cents	8 64	
No. 2, R. 10, W. E. L. S.	Nine dollars and thirty-six cents	9 36	
No. 3, R. 10, W. E. L. S.	Nine dollars and thirty-six cents	9 3 6	
No. 4, R. 10, W. E. L. S.	Nine dollars and seventy-five cents	9 75	

PISCATAQUIS COUNTY PUBLIC LANDS.

•

No. 5, R. 10, W. E. L. S.		10 50	
No. 6, R. 10, W. E. L. S.	Ten dollars and fifty cents	10 50	
No. 7, R. 10, W. E. I. S.	Six dollars and seventy-five cents	6 75	
No. 8, R. 10, W. E. L. S.	Ten dollars and fifty cents	10 50	
No. 9, R. 10, W. E. L. S.	Nine dollars	9-00	
No. 10, R. 10, W. E. L. S	Ten dollars and fifty cents	10 50	
A, R. 11, W. E. L. S	Ten dollars and fifty cents	10 50	
B, R. 11, W. E. L. S	Thirteen dollars and fifty cents	13 50	
No. 1, R. 11, W. E. L. S	Nine dollars and seventy-five cents	9 75	H
No. 2, R. 11, W. E. L. S	Twelve dollars and ninety-six cents	1 2 9 6	HOUS
No. 3, R. 11, W. E. L. S.	Nine dollars and seventy-five cents	9 75	- SI
No. 4, R. 11, W. E. L. S.	Twelve dollars	12 00	щ
No. 5, R. 11, W. E. L. S	Twelve dollars	12 00	-2
No. 6, R. 11, W. E. L. S	Ten dollars and fifty cents	10 50	<u>.</u>
No. 7, R. 11, W. E. L. S	Ten dollars and fifty cents	10 50	676.
No. 8, R. 11, W. E. L. S.	Ten dollars and fifty cents	10 50	
No. 9, R. 11, W. E. L. S.	Ten dollars and fifty cents	10 50	
No. 10, R. 11, W. E. L. S.	Nine dollars	9 00	
A, R. 12, W. E. L. S	Eleven dollars and fifty-two cents	11 52	
No. 1, R. 12, W. E. L. S.	Ten dollars and eight cents	10 0 8	
No. 2, R. 12, W. E. L. S.	Eleven dollars and fifty-two cents	11 52	
No. 3, R. 12, W. E. L. S.	Eight dollars and sixty-four cents	8 64	
No. 4, R. 12, W. E. L. S	Eleven dollars and twenty-five cents	$11 \ 25$	12

Townships.	Tax.	
No. 5, R. 12, W. E. L. S	Twelve dollars	- 12 00
No. 6, R. 12, W. E. L. S	Ten dollars and fifty cents	10 50
No. 7, R. 12, W. E. L. S.	Ten dollars and fifty cents	- 10 50
No. 8, R. 12, W. E. L. S	Sixteen dollars and fifty cents	- 16 50
No. 9, R. 12, W. E. L. S	Nine dollars	- 9 00
No. 10, R. 12, W. E. L. S	Nine dollars	- 9 00
A, R. 13, W. E. L. S	Eighteen dollars	- 18 00
A 2, R. 13 and 14, W. E. L. S	Eight dollars and seventy-five cents	. 875
No. 1, R. 13, W. E. L. S.	Thirteen dollars and fifty cents	- 13 50
No. 2, R. 13, W. E. L. S	Twelve dollars	- 12 00
No. 3, R. 13, W. E. L. S	Eleven dollars and twenty-five cents	- 11 25
No. 4, R. 13, W. E. L. S.	Twelve dollars	- 12 00
No. 5, R. 13, W. E. L. S	Ten dollars and fifty cents	- 10 50
No. 6, R. 13, W. E. L. S.	Twelve dollars	- 12 00
No. 7, R. 13. W. E. L. S.	Eleven dollars and twenty-five cents	. 11 25
No. 8, R. 13, W. E. L. S.	Eleven dollars and twenty-five cents	- 11 25
No. 9, R. 13, W. E. L. S.	Ten dollars and fifty cents	- 10 50
No. 10, R. 13, W. E. L. S.	Nine dollars	- 9 00

PISCATAQUIS COUNTY PUBLIC LANDS-Continued.

A, R. 14, W. E. L. S	Twenty-two dollars and fifty cents	22 50	
No. 1, R. 14, W. E. L. S.	Ten dollars and eighty cents	10 80	
Middlesex Canal, W. E. L. S	Fourteen dollars and forty cents	14 40	
No. 3, R. 14 and 15, W. E. L. S., east half	Ten dollars and thirty-one cents	10 31	
No. 3, R. 14 and 15, W. E. L. S., west half	Twelve dollars and ninety-six cents	12 96	
No. 4, R. 14, W. E. L. S	Twelve dollars	12 00	
No. 5, R. 14, W. E. L. S	Twelve dollars	12 00	
No. 6, R. 14, W. E. L. S	Twelve dollars	12 00	h
No. 7, R. 14, W. E. L. S	Twelve dollars	12 00	ē
No. 8, R. 14, W. E. L. S.	Ten dollars and fifty cents	10 50	C U
No. 9, R. 14, W. E. L. S.	Ten dollars and fifty cents	10 50	- Ĭ
No. 10, R. 14, W. E. L. 8	Nine dollars	9 00	
X, R. 14, W. E. L. S	Three dollars and thirty-eight cents	3 38	ó
Day's Academy, R. 15, W. E. L. S	Nine dollars and thirty-six cents	9 26	07
No. 4, R. 15, W. E. L. S	Twelve dollars	12 00	ġ.
No. 5, R. 15, W. E. L. S	Nine dollars	9 00	
No. 6, R. 15, W. E. L. S	Eleven dollars and twenty-five cents	11 2 5	
No. 7, R. 15, W. E. L. S.	Ten dollars and fifty cents	10 50	
No. 8, R. 15, W. E. L. S	Nine dollars and seventy-five cents	9 75	
No. 9, R. 15, W. E. L. S.	Nine dollars and seventy-five cents	9 75	
No. 10, R. 15, W. E. L. S	Nine dollars	9 00	

•

•

Townships.	Tax.	
No. 4, R. 9, N. W. P	Eleven dollars and seventy-six cents	11 76
No. 5, R. 9, N. W. P.	Seven dollars and sixty-eight cents	768
No. 6, R. 9, N. W. P	Eleven dollars and fifty-two cents	.1 52
No. 7, R. 9, N. W. P.	Twelve dollars	12 00
No. 7, R. 10, Bowdoin College East, N. W. P	Eleven dollars and fifty-two cents	11 52
No. 8, R. 10, Bowdoin College West, N. W. P.	Twelve dollars and ninety-six cents	12 96
Total		\$899 64

PISCATAQUIS COUNTY PUBLIC LANDS-Concluded.

Towns.	Tax.	
Arrowsic	One hundred ninety-four dollars and sixty-three cents	\$194 63
Bath	Twenty-two thousand fifty-one dollars and three cents	22,051 03
Bowdoin	Nine hundred twenty-two dollars and thirteen cents	922 1 3
Bowdoinham	One thousand six hundred forty-eight dollars and two cents Eight hundred one dollars and fifty-eight cents	1,648 0 2 801 58
erkins	One hundred twenty-four dollars and forty-eight cents	124 48
lippsburg	One thousand two hundred sixty dollars and eighty-three cents	1,2 60 8 3
ichmondopsham	Two thousand nine hundred ninety-five dollars and eighty-one cents Three thousand six hundred one dollars and thirty cents	2,995 81 3,601 30
Vest Bath	Four hundred ninety-one dollars and fifty-nine cents	491 59
Voolwich	One thousand twenty eight dollars and thirty cents	1.028 3)
Total	Thirty-five thousand one hundred nineteen dollars and seventy cents	\$35,119 70

SAGADAHOC COUNTY.

Towns.	Tax.	
Anson	Two thousand two hundred forty-three dollars and sixty- seven cents	\$2,243 67
Athens	Nine hundred twenty-seven dollars and forty cents	927 40
Bingham	Eight hundred fifty-nine dollars and ninety-eight cents	859 98
Cambridge	Three hundred eighty-six dollars and ninety-two cents	386 92
Canaan	Nine hundred four dollars and sixty-five cents	904 65
Concord	Two hundred forty-seven dollars and seventy-one cents	247 71
Cornville	Nine hundred sixty dollars and ninety-nine cents	9 6 0 -99
Detroit	Four hundred seventy-two dollars and sixty-five cents	472 65
Embden	Seven hundred ninety-seven dollars and eighty-five cents	797 85
Faisfield	Four thousand nine hundred ninety dollars and two	
Harmony	cents Six hundred ninety-nine dollars and ninety-six cents	4,990 02 699 96
Hartland	One thousand four hundred forty-six dollars and seven-	
Madison	ty-six cents Five thousand four hundred ninety-five dollars and	1,446 76
Mercer	eighteen cents Five hundred nine dollars and seventy-six cents	5,495 18 509 76
Moscow	Three hundred eighty-one dollars and seventy-seven cents	381 77
New Portland	Eight hundred seventeen dollars and fifty-six cents	817 56
Norridgewock	One thousand seven hundred fifty-six dollars and nine- teen cents	1,756 19

SOMERSET COUNTY.

Palmyra	One thousand forty-one dollars and ninety-five cents	1,941
Pittsfield	Four thousand five hundred forty-nine dollars and fifty-	
Ripley	six cents Four hundred twenty-nine dollars and sixty-two cents	$1,549 \\ 429$
St. Albans	One thousand two hundred twenty-two dollars and	1 000
Skowhegan	eighty cents Eleven thousand one hundred ninety-eight dollars and	1,222
Smithfield	thirty-three cents Four hundred sixty dollars and eighty-two cents	$11,198 \\ 460$
Solon	One thousand one hundred forty-five dollars and seventy-	7 145
Starks	eight cents Seven hundred two dollars and three cents	$1,145 \\ 702$
Brighton P1	Two hundred fifteen dollars and eighty-one cents	215
Carratunk Pl	Two hundred ninety-two dollars and sixty-eight cents	292
Total	Forty-five thousand one hundred fifty-eight dollars and forty cents	

SOMERSET COUNTY WILD LANDS.

Townships.	Tax.	
LEXINGTON PLANTATION, (formerly T. No. 2, R. 1, B. K. P., W. K. R.), containing twenty-two thousand forty acres, more or less	Two hundred forty-seven dollars and ninety-five cents	\$247 95
PLEASANT RIDGE PLANTATION, (formerly T. No. 1, R. 2, B. K. P., W. K. R.), containing thirteen thousand four hundred thirty-six acres, more or less	One hundred eighty-one dollars and forty cents	18 1 40
HIGHLAND PLANTATION, (formerly T. No. 2, R. 2, B. K. P., W. K. R.), containing twenty-two thousand forty acres, more or less	Two hundred fourteen dollars and ninety cents	214 90
CARRYING PLACE PLANTATION, (formerly T. No. 1, R. 3, B. K. P., W. K. R.), containing eight thousand eight hundred eighty-three acres, more or less	One hundred six dollars and fifty-seven cents	106 57
T. NO. 2, R. 3, B. K. P., W. K. R., (Carrying Place Town), part of, being sections 1, 2, 3, 4, 6, 7, 8, 9, 10 and 15, according to a survey and plan of said township made by A. D. Murray, in 1880. Said sections are reputed to be owned by Boston, Lanigan & Haines and contain six thousand four hundred acres, more or less	Sixty-seven dollars and twenty-one cents	67 21
T. NO. 2, R. 3, B. K. P., W. K. R., (Carrying Place Town), part of, being sections 11, 12, 13, 14, 16, 17, 19, 21, and sections 3 and 4, Range 5, according to a survey and plan of said township made by A. D. Murray, In 1880. Said sections are reputed to be owned by the Berlin Mills Co., and contain six thousand four hundred acres, more or less	Ninety-six dollars	96 -00
T. NO. 2, R. 3, B. K. P., W. K. R., (Carrying Place Town), part of, being sections 5, 20 and 22, and sections 1, 2, 5 and 6, Kange 5, in said township, according to a survey and plan of said town- ship made by A. D. Murray, in 1880. Said sections are reputed to be owned by Viles & Goodwin, et al, in common and un- divided, and contain four thousand two hundred seventy-two acres, more or less	Forty-four dollars and eighty-six cents	44 8 6

232

HOUSE—No. 676.

 T. NO. 2, R. 3, B. K. P., W. K. R., (Carrying Place Town), part of, being section 18 in said township, according to a survey and plan of said township made by A. D. Murray, in 1880. Said section is reputed to be owned by G. B. Fairgrieve and contains six hundred forty acres, more or less T. NO. 2, R. 3, B. K. P., W. K. R., (Carrying Place Town), part of, being lots 23 and 24, in said township, according to a survey and plan of said township made by A. D. Murray, in 1880. Said lots are reputed to be owned by Boston, Lanigan & Haines and contain seven hundred sixty-eight acres, more or less 	Six dollars and seventy-two cents	6 72 8 07	
T. NO. 2, R. 3, B. K. P., W. K. R., (Carrying Place Town), part of, being a tract of land in the southeast corner of sail township, bounded and described as follows: On the north by lots 23 and 24; on the east by the east line of said township; on the south by the south line of said township; on the west by the stream that is the outlet of Middle Carry pond, according to a survey and plan of said township made by A. D. Murray, in 1880. Said tract is reputed to be owned by the hers of Oliver Moul- ton and contains four hundred acres, more or less	Four dollars and twenty cents	4 20 HOUSE	
T. NO. 2, R. 3, B. K. P., W. K. R., (Carrying Place Town), part of, being a tract of land called the Sandy Stream Tract, bounded and described as follows: On the north by lots 22 and 23; on the east by the stream that is the outlet of Middle Carry pond; on the south by the south line of said township; on the west by section 21. Said tract is reputed to be owned by Bartlett & Plummer and contains nine hundred forty-two acres, more or less	Nine dollars and ninety cents	-No. 676. 9 90	
T. NO. 2, R. 3, B. K. P., W. K. R., (Carrying Place Town), part of, being the mile and a half strip, so called, in the west part of said township, bounded and described as follows: On the north by the Public Lot; on the east by the west lines of sections 2, 3, 4, 5 and 6, range 5; on the south by the north line of T. No. 2, R. 2, B. K. P., W. K. R.; on the west by the east line of T. No. 3, R. 3, B. K. P., W. K. R., according to a survey and plan of said township made by A. D. Murray, in 1880. Said described land is reputed to be owned by the Franklin & Somerset Land & Lumber Co., and contains five thousand six- teen acres, more or less.	Fifty-two dollars and sixty-seven cents	52 ft '	
	Fuly-two dollars and sixty-seven cents		

Townships.	Tax.	
DEAD RIVER PLANTATION, (formerly T. No. 3, R. 3, B. K. P., W. K. R.), containing twenty-two thousand forty acres, more or less	Two hundred forty-seven dollars and ninety-five cents	247 95
BIGELOW PLANTATION, (formerly T. No. 4, R. 3, B. K. P., W. K. R., north part), containing eleven thousand one hundred forty-four acres, more or less	Two hundred seventeen dollars and thirty-one cents	217-31
T. NO. 1, R. 4, B. K. P., W. K. R., (Bowtown), in common and undivided, according to a survey and plan of said township made and returned to the Land Office of the State of Maine by Harris Garcelon, et als, in 1849. Said township is reputed to be owned by J. Gray & Sons, et al, and contains, exclusive of Public Lot, seventeen thousand twenty acres, more or less	Two hundred fifty-five dollars and thirty cents	255-30
F. NO. 2, R. 4, B. K. P., W. K. R., (Pierce Ponds), part of, being the east half of said township, according to a survey and plan of said township made by Lewis Oakes, in 1901. Said east half is reputed to be owned by the Great Northern Paper Co., and contains, exclusive of Public Lot, twelve thousand two hun- dred fifty-eight acres, more or less	One hundred ten dollars and thirty-two cents	110-32
T. NO. 2, R. 4, B. K. P., W. K. R., (Pierce Ponds), part of, being the southwest part of said township, in common and undivided, according to a survey and plan of said township made and returned to the Land Office of the State of Maine by Harris Garcelon, et als, in 1849. Said southwest part, known as the Black Brook Tract, is reputed to be owned by the Franklin of a survey and plan of a state ord for the state of		
& Somerset Land & Lumber Co., et al, and contains five thou- sand seven hundred sixty acres, more or less	Eighty-six dollars and forty cents	86-40

SOMERSET COUNTY WILD LANDS-Continued.

f. NO. 2, R. 4, B. K. P., W. K. R., (Pierce Ponds), part of, being the northwest part of said township, according to a sur- vey and plan of said township made and returned to the Land Office of the State of Maine by Harris Garcelon, et als, in 1849. Said northwest part, known as the Basin Tract, is reputed to be owned by the Franklin & Somerset Land & Lumber Co., and contains, exclusive of Public Lot, six thousand four hun- dred ninety-seven acres, more or less	Seventy-three dollars and nine cents	73 09	
T. NO. 3, R. 4, B. K. P., W. K. R., part of, being the north part of said township, in common and undivided, according to a sur- vey and plan of said township made and returned to the Land Office of the State of Maine by John Pierce, et als, in 1847. Said north part is reputed to be owned by E. P. Page, et als, and contains, exclusive of Public Lot, eleven thousand six hun- dred sixty acres, more or less.	One hundred forty-eight dollars and sixty-seven cents	148 67	H(
T. NO. 3, R. 4, B. K. P., W. K. R., part of, being the south part of said township, with the exception of a section of one square mile in the southwest corner of said township, according to a survey and plan of said township made and returned to the Land Office of the State of Maine by John Pierce, et als, in 1847. Said south part, with the exception noted, and with the exception of the Public Lot, is reputed to be owned by the Franklin & Somerset Land & Lumber Co., and contains, exclu- sive of Public Lot, eleven thousand seven hundred forty acres, more or less	One hundred fourteen dollars and forty-six cents	114 46	HOUSE—No. 676
T. NO. 3, R. 4, B. K. P., W. K. R., part of, being a section of one square mile in the southwest corner of said township, in com- mon and undivided, according to a survey and plan of said township made and returned to the Land Office of the State of Maine by John Pierce, et als, in 1847. Said section is reputed to be owned by E. P. Viles, et als, and contains six hundred forty acres, more or less	Six dollars and twenty-four cents	6 24	.5
FLAGSTAFF PLANTATION, (formerly township No. 4, R. 4, B. K. P., W. K. R.), containing twenty thousand acres, more or less	Two hundred fifty-five dollars	255 00	

SOMERSET COUNTY WILD LANDS-Continued.

Townships.	Tax.	
WEST FORKS PLANTATION, (formerly T. No. 1, R. 5, B. K. P., W. K. R.), containing twenty-nine thousand nine hundred fifty acres, more or less	Two hundred ninety-two dollars and one cent	2 9 ? 01
F. NO. 2, R. 5, B. K. P., W. K. R., (Lower Enchanted Tract), part of, being the east two-thirds part of the east half of said town- ship. Said part of said tract is reputed to be owned by the estate of William B. Snow and contains seven thousand one hundred twenty acres, more or less	Forty-eight dollars and six cents	48 06
¹ . NO. 2, R. 5, B. K. P., W. K. R., part of, being the west half of said township, known as the Stony Brook Tract; also the west one-third part of the east half of said township. Said parts of said township are reputed to be owned by the J. Manchester Haynes estate and contain, exclusive of Public Lot, fourteen thousand two hundred forty acres, more or less	Two hundred thirteen dollars and sixty cents	213 6 0
C. NO. 3, R. 5, B. K. P., W. K. R., part of, being that part of said township that lies east of Big Spencer pond, Little Spencer stream, and easterly and northerly of Big Spencer stream and Dead river, and known as the 8,000-acre tract, according to a survey and plan of said township made and returned to the Land Office of the State of Maine by S. F. Webster, et als, in 1960 Sold tractile returned to the or word by the J. Mershertor		
1850. Said tract is reputed to be owned by the J. Manchester Haynes estate and contains eight thousand thirty acres, more or less	Sixty-six dollars and twenty-five cents	66 25

T. NO. 3, R. 5, B. K. P., W. K. R., part of, being lots 1, 2, 3, 6, 7, 11, 12, situated in that part of said township, known as the Pratt Tract, according to a survey and plan of said Pratt Tract made by J. R. Viles, et als, Commissioners appointed by the Supreme Judicial Court for Somerset County, in 1897. Said lots are reputed to be owned by Boston, Lanigan & Haines and contain one thousand nine hundred fifty-three acres, more or less	Forty-three dollars and ninety-four cents	43 91	
T. NO. 3, R. 5, B. K. P., W. K. R., part of, being lots 4, 8, 9, 13, 14, 16, 17, 18, 19, 21, 22, 23, 24, 26, 27, 28, 29, 31, 32, 33, 34, 36, 37, 38 and 41; also all the land lying between the east line of lots 37 and 38 and Little Spencer stream; also the south half of lots 5, 10, 15 and 20, situated in that part of said township known as the Pratt Tract, according to a survey and plan of said Pratt Tract made by J. R. Viles, et als, Commissioners appointed by the Supreme Judicial Court for Somerset County, in 1897. Said lots are reputed to be owned by the Coburn heirs and contain eight thousand four hundred sixty acres, more or less.	Two hundred fifty-three dollars and eighty cents	253 8 0	HOUSE
T. NO. 3, R. 5, B. K. P., W. K. R., part of, being lots 25 and 30, situated in that part of said township known as the Pratt Tract, according to a survey and plan of said Pratt Tract made by J. R. Viles, et als, Commissioners appointed by the Supreme Judicial Court for Somerset County, in 1897. Said lots are reputed to be owned by Hammond V. Hayes and contain six hundred seventeen acres, more or less.	Eighteen dollars and fifty-one cents	18 51	SE—No. 67
T. NO. 3, R. 5, B. K. P., W. K. R., part of, being that part of said township lying south of Big Spencer stream and known as the Pray Tract. in common and undivided, according to a survey and plan of said township made and returned to the Land Office of the State of Maine by S. F. Webster, et als, in 1850. Said Pray Tract is reputed to be owned by Lawrence Brothers, et als, and contains, exclusive of Public Lot, three thousand six hundred forty acres, more or less.	Fifty-four dollars and sixty cents	54 60	6.

•

SOMERSET COUNTY WILD LANDS-Continued.

Townships.	Tax.		
T. NO. 4, R. 5, B. K. P., W. K. R., part of, (King & Bartlett), being a tract of land in the northeast part of said township, bounded and described as follows: Beginning at the northeast corner of said township, thence south along the east line of said township to the north line of the Public Lot in the north part of said township; thence west along the north line of said l'ublic Lot 220 rods, more or less, to the west line of the Pub- lic Lot; thence south along said west line 160 rods, more or less, to the southwest corner of said Public Lot; thence west 140 rods, more or less, to the west line of land said to be owned by Boston, Lanigan & Haines; thence south along said west line to Big Spencer stream; thence northerly along Big Spencer stream to the south line of T. No. 5, R. 6, B. K. P., W. K. R.; thence east along said south line to the point of beginning. Said described land is reputed to be owned by the Coburn heirs and contains four thousand five hundred sixty-eight acres, more or less.	Forty-seven dollars and ninety-nine cents	47 99	HOUSE-No.
T. NO. 4, R. 5, B. K. P., W. K. R., part of, being a tract of land in the east part of said township, bounded and described as follows: Beginning on the east line of said township at the southeast corner of the Public Lot; thence west along the south line of the Public Lot 320 rods; thence in the same direction 140 rods to the east line of land said to be owned by the Coburn heirs; thence south along said east line to Big Spencer stream; thence southeasterly along said Big Spencer stream to the east line of said township; thence north along the east line of said township 484 rods, more or less, to the south line of land said to be owned by the Coburn heirs; thence westerly along said south line 320 rods, to the west line of said Coburn land; thence north along said west line 340 rods; thence easterly 320 rods to the east line of said township; thence northerly along said east line 30 rods, more or less, to the point begun at. Said described land is reputed to be owned by Boston, Lanigan & Haines, in common and undivided, and contains one thousand one hundred			o. 676.
seventy acros, more or less.	Twelve dollars and twenty-eight cents	1 2 28	

T. NO. 4, R. 5, B. K. P., W. K. R., part of, being a tract of land in the east part of said township, bounded and described as follows: Beginning on the east line of said township 30 rods, more or less, south of the southeast corner of the Public Lot that lies in the north part of said township; thence west 320 rods; thence south 340 rods; thence east 320 rods, to the east line of said township; thence north along said east line to the point begun at. Said described tract is reputed to be owned by the Coburn heirs and contains six hundred eighty-eight acres, more or less	Seven dollars and twenty-two cents	7 .2	
T. NO. 4, R. 5, B. K. P., W. K. R., part of, (Number 10), being a tract of land in the southeast part of said township, bounded and described as follows: Beginning on the east line of said township at the northeast corner of the Public Lot that lies in the southeast corner of said township; thence west along the north line of said Public Lot 160 rods; thence south along the west line of said Public Lot 320 rods to the south line of said township; thence west along said south line two and a half miles, more or less, to the center line of said township; thence southeasterly along said Big Spencer stream to the east line of said township; the center line of said downship; the east line of said township; the center line of said township; the cos south along the east line of said township; the cos south along the east line of said township; the cos morth along said center lines, no said township; the south along the east line of said township; the cos south along the east line of said township; the south along the east line of said township; the cos south along the east line of said township; the south along the east line of said township; the coburn heirs, et als, in common and undivided, and contains four thousand tive hundred fifty-two acres, more	· · ·		HOUSE-No.
or less T. NO. 4, R. 5, B. K. P., W. K. R., part of, being the west part of said township, in common and undivided, bounded and described as follows: On the east by Big Spencer stream and the center line of said township; on the south by the north line of township No. 4, R. 4, B. K. P., W. K. R.; on the west by the east line of township SNO. 1, R. 5, W. B. K. P., and T. 1, R. 6, W. B. K. P.; on the north by the south line of township No. 5, R. 6, B. K. P., W. K. R. Said west part is reputed to be owned by Forrest Goodwin, et als, and contains, exclusive of Public Lot, twelve thousand five hundred ten acres, more or less		47 78 75 06	676.

SOMERSET COUNTY WILD LANDS--Continued.

Townships.	Tax.		
T. NO. 1, R. 6, B. K. P., W. K. R., part of, being the east part of said township, known as the Chase Stream Tract, in common and undivided, according to a survey and plan of said tract made and returned to the Land Office of the State of Maine by John Pierce, in 1838. Said east part is reputed to be owned by S. W. Philbrick, et als, and contains, exclusive of Public Lot, twelve thousand seven hundred twenty-two acres, more or less	One hundred fourteen dollars and fifty cents	114 50	HC
T. NO. I. R. 6, B. K. P., W. K. R., part of, being the west part of said township, known as the 10,000-acre tract, in common and undivided, according to a survey and plan of said township made and returned to the Land Office of the State of Maine by Abner Bradbury, et als, in 1845. Said tract is reputed to be owned by the Coburn leirs, et al, and contains, exclusive of Public Lot, ten thousand seven hundred fifty-eight acres, more or less	Ninety-six dollars and eighty-two cents	96 82)USE-No.
T. NO. 2, R. 6, B. K. P., W. K. R., part of, known as the Cold Stream Tract, in common and undivided, and being that part of said township that lies east of the Canada Road, according to a survey and plan of said township made and returned to the Land Office of the State of Maine by David White, et als, in 1844. Said east part is reputed to be owned by the Augusta Lumber Co., et als, and contains, exclusive of Public Lot, thir- teen thousand forty acres, more or less	One hundred seventeen dollars and thirty-six cents	117 36	676.
T. NO. 2, R. 6, B. K. P., W. K. R., part of, known as the Johnson Mountain Tract, and being the part of said township lying west of the Canada Road, according to a survey and plan of said township made and returned to the Land Office of the State of Maine by David White, et als, in 1844. Said west part is re- puted to be owned by the J. Manchester Haynes estate and contains, exclusive of Public Lot, ten thousand acres, more or less	One hundred ninety-five dollars	195 00	

т. 16	NO. 3, R. 6, B. K. P., W. K. R. (Upper Enchanted Township), part of, being the south half of said township, according to a survey and plan of said township made and returned to the Land Office of the State of Maine by S. F. Weston, et als, in 1850. Said south half is reputed to be owned by Lawrence Bros. & Co., and contains, exclusive of Public Lot, eleven thousand twenty acres, more or less.	Two hundred fourteen dollars and eighty-nine cents	214 89	
т.	NO. 3, R. 6, B. K. P., W. K. R., (Upper Enchanted Township), part of, being the north half of said township, according to a survey and plan of said township made and returned to the Land Office of the State of Maine by S. F. Weston, et als, in 1850. Said north half is reputed to be owned by the Coburn heirs and contains, exclusive of Public Lot, eleven thousand twenty acres, more or less	One hundred seven dollars and forty-four cents	107 41	Н
T.	NO. 4. R. 6, B. K. P., W. K. R., (Hobbstown), in common and undivided, according to a survey and plan of said township made and returned to the Land Office of the State of Maine by William R. Flint, et als, in 1840. Said township is reputed to be owned by the United Box Board & Paper Co., et als, and contains, exclusive of Public Lot, twenty-two thousand forty acres, more or less	One hundred ninety-eight dollars and thirty-six cents	198-36	HOUSE-N
т.	NO. 5. R. 6, B. K. P., W. K. R., according to a survey and plan of said township made and returned to the Land Office of the state of Maine by S. F. Weston, et als, in 1850. Said township is reputed to be owned by the J. Manchester Haynes estate and contains, exclusive of Public Lot, twenty-two thousand forty acres, more or less	Two hundred sixty-four dollars and forty-eight cents	261-48	-No. 676.
T.	NO. 1, R. 7, B. K. P., W. K. R., (Sapling Township), part of, being lots 1, 2, 4, 5, 7, 12, 15, 16, 18, 23, 24, 26, 28, 30, 37, 40, 45, 46, 48, 50, 52, 53, 54, 55, 56, 57, 58, 59, 60, 61, 62, 64, 66, 67, 69, 75 and 77, and that part of lot 27 lying west of Bog stream, according to a survey and plan of said township made and returned to the Land Office of the State of Maine by William R. Flint, et als, in 1845. Said lots are reputed to be owned by the G. H. New- hall estate and contain eight thousand two hundred fourteen acres, more or less	Nincty-eight dollars and fifty-seven cents	98-57	

•

SOMERSET COUNTY WILD LANDS-Continued.

Townships.	Тях.		
T. NO. 1, R. 7, B. K. P., W. K. R., (Sapling Township), part of, being lots 3, 6, 8, 9, 10, 11, 13, 14, 17, 19, 20, 21, 22, 25, 29, 31, 32, 33, 34, that part of lot 35 not included in the Public Lot, 36, 38, 41, 42, 43, 44, 47, 49, 51, 63, 65, 68, 74, 76, and that part of lot 27 lying east of Bog stream, according to a survey and plan of said township made and returned to the Land Office of the State of Maine by William R. Flint, et als, in 1845. Said lots are reputed to be owned by V. R. Connor and contain six thousand nine hundred fifty-nine acres, more or less.	Eighty-three dollars and fifty-one cents	83 51	HOUSE-
T. NO. 1, R. 7, B. K. P., W. K. R., (Sapling Township), part of, being lot 70, in said township, according to a survey and plan of said township made and returned to the Land Office of the State of Maine by William R. Flint, et als, in 1845. Said lot is reputed to be owned by Michael Marr and contains five hundred forty acres, more or less	Six dollars and forty-eight cents	6 48	–No. 676.
T. NO. 2, R. 7, B. K. P., W. K. R., (Misery Town), according to a survey and plan of said township made and returned to the Land Office of the State of Maine by John Pierce, et als, in 1847. Said township is reputed to be owned by the Hollings- worth & Whitney Co., and contains, exclusive of Public Lot, twenty-one thousand nine hundred sixty-three acres, more or less	Two hundred ninety-six dollars and fifty cents	29 3-50	·
T. NO. 3, R. 7, B. K. P., W. K. R., (Parlin Pond), according to a survey and plan of said township made and returned to the Land Office of the State of Maine by John Pierce, et als, in 1847. Said township is reputed to be owned by the J. Man- chester Haynes estate and contains, exclusive of Public Lot, fourteen thousand six hundred acres, more or less	Two hundred eighty-four dollars and seventy cents	284 70	

T. NO. 4, R. 7, B. K. P., W. K. R., according to a survey and plan of said township made and returned to the Land Office of the State of Maine by John Pierce, et als, in 1847. Said township is reputed to be owned by J. S. & F. T. Bradstreet and con- tains, exclusive of Public Lot, fifteen thousand one hundred forty-four acres, more or less	One hundred eighty-one dollars and seventy-three cents 181 73	
T. NO. 5, R. 7, B. K. P., W. K. R., according to a survey and plan of said township made and returned to the Land Office of the State of Maine by John Pierce, et als, in 187. Said township is reputed to be owned by Lawrence Bros., and contains, ex- clusive of Public Lot, fifteen thousand seven hundred forty- four acres, more or less	One hundred forty-one dollars and seventy cents	
T. NO. 6. R. 7. B. K. P., W. K. R., (Appleton), in common and un- divided, according to a survey and plan of said township made and returned to the Land Office of the State of Maine by S. F. Weston, et al, in 1850. Said township is reputed to be owned by F. H. Appleton, et al, and contains, exclusive of Public Lot, fourteen thousand eight hundred sixty-six acres, more or less	Two hundred dollars and sixty-nine cents 200 69	HOUSE
GORE NORTH OF T. NOS. 1, 2 AND 3, RANGE 7, B. K. P., W. K. R., according to a survey and plan of said gore made and returned to the Land Office of the State of Maine by Eleazar Coburn, in 1834. Said gore is reputed to be owned by the J. Manchester Haynes estate and contains two thousand eight hundred eighty acres, more or less	Thirty-four dollars and fifty-six cents 34 56	SE—No.
MAYFIELD PLANTATION, (formerly T. No. 2, R. 2, B. K. P., E. K. R.), containing twenty-one thousand acres, more or less	Two hundred ninety-nine dollars and twenty-five cents 299-25	676.
T. NO. 2, R. 3, B. K. P., E. K. R., (Bald Mountain), part of, in common and undivided, being sections 1, 2, 3, 5, 6, 7, 11, 12, 13, 17, 18, 19, 23, 24, 25 and 29, and that part of the Saco Tract, so called, that lies in the southwest corner of said township, according to a survey and plan of said township made by F. H. Colby, in 1902. Said sections are reputed to be owned by Apple- ton & Bradstreet and contain eleven thousand five hundred twenty acres, more or less.	Two hundred forty-one dollars and ninety-two cents 241 92	·
T. NO. 2, R. 3, B. K. P., E. K. R., (Bald Mountain), part of, being sections 4, 8, 9, 10, 14, 15, 16 and 22, according to a survey and plan of said township made by F. H. Colby, in 1902. Said sec- tions are reputed to be owned by F. H. Appleton and contain five thousand two hundred eighty acres, more or less	Fifty-five dollars and forty-four cents 55 44	
ive thousand two initiated eighty actes, more of resservent	This are donars and forty tool conts	243

SOMERSET COUNTY WILD LANDS--Continued.


Townships.	Tax.	<u></u>
T. NO. 2, R. 3, B. K. P., E. K. R., (Bald Mountain), part of, being sections 20, 21, 26, 27, 28, 30, 31 and 32, according to a sur- vey and plan of said township made by F. H. Colby, in 1002, Said sections are reputed to be owned by F. T. Bradstreet and contain five thousand two hundred eighty acres, more or less	One hundred fifty-eight dollars and forty cents 155	40 HC
THE FORKS PLANTATION, (formerly T. No. 1, R. 4, B. K. P., E. K. R.), containing twenty-two thousand forty acres, more or less		JUSE
T. NO. 2, R. 4, B. K. P., E. K. R., (East Moxie), part of, being sections 35, 86, 37, 38, 39, 40, 41, 42, 43 and 44; also the eighty-rod strip south of sections 35, 36, 37, 38 and 39, according to a survey and plan of said township made by F. H. Colby, in 1002. Said sections are reputed to be owned by the American Realty Co., and contain seven thousand nine hundred acres, more or less	Two hundred sixty-four dollars and forty-eight cents	⁴⁵
T. NO. 2, R. 4, B. K. P., E. K. R., (East Moxie), part of, being sec- tions 2, 3, 4, 7, 8, 9, 11, 12, 13, 14, 15, 16, 17, 18, 19, and that part of sections 1, 5, 6 and 10 not included in the Public Lots, according to a survey and plan of said township made by F. H. Colby, in 1902. Said sections are reputed to be owned by the Great Northern Paper Co., and contain nine thousand seven hundred eighty-four acres, more or less.	One hundred seventeen dollars and forty-one cents 117	41 \$
T. NO. 2, R. 4, B. K. P., E. K. R., (East Moxie), part of, being the John Fisk Strip, of the Mile Strip, so called, with the exception of 960 acres out of the north part of said strip, in common and undivided, according to a plan of said strip recorded in the Somerset County Registry of Deeds plan book. Said strip is reputed to be owned by Thomas W. Baldwin, et als, and con- tains three thousand two hundred thirty-four acres, more or less	Thirty-three dollars and ninety-five cents	95

tra mo on sot lan by lan	2. R. 4, B. K. P., E. K. R., (East Moxie), part of, being a ct of land in the northeast corner of said township, in com- n and undivided, bounded and described as follows: On the relib by the south line of T. No. 2, R. 5, B. K. P., E. K. R.; the east by the west line of the town of Shirley; on the trib by the north line of the "Mile Strip," so called, and by d said to be owned by the American Realty Co. Said d is reputed to be owned by C. C. Hall, et al, and contains the hundred sixty acres, more or less	Eleven dollars and fifty-two cents	11 52	
mo of Pa Ba R,	5. 2, R. 4, B. K. P., E. K. R., (East Moxie), part of, in com- n and undivided, being a tract of land in the southeast part said township, bounded and described as follows: On the 'th and west by land said to be owned by the Great Northern per Co.; on the east by land said to be owned by Thomas W. Idwin, et als; on the south by the north line of township 2, 3, B. K. P., E. K. R. Said tract is reputed to be owned by C. Hall, et al, and contains one thousand acres, more or less	Seven dollars and fifty cents	7-50	HOUSE
div ret Br: the	. J. R. 5, B. K. P., E. K. R., (Moxie Gore), in common and un- ided, according to a survey and plan of said gore made and urned to the Land Office of the State of Maine by Abner adbury, et al, in 1845. Said gore is reputed to be owned by Coburn heirs, et als, and contains, exclusive of Public Lot, elve thousand two hundred forty acres, more or less	Four hundred forty dollars and sixty-four cents	440-64	-No.
73 t siv pla the to	2, R. 5, B. K. P., E. K. R., (Squaretown), part of, being lots to 101, inclusive; lots 103 to 113, inclusive; lots 116 to 144, inclu- e; also lots 37, 49, 50, 61 and 62, according to a survey and an of said township made and returned to the Land Office of State of Maine by John Pierce, in 1338. Said lots are reputed be owned by Joshua Gray & Sons and contain eleven thou- ad eight hundred forty acres, more or less	One hundred seventy-seven dollars and sixty cents	177-69	676.

SOMERSET COUNTY WILD LANDS-Continued.

Townships.	Tax.		
T. NO. 2, R. 5, B. K. P., E. K. R., (Squaretown), part of, in com- mon and undivided, being the south half of said township, with the exception of lots 37, 49, 50, 61 and 62, according to a survey and plan of said township made and returned to the Land Office of the State of Maine by John Pierce, in 1838. Said lots are reputed to be owned by F. H. Appleton, et als, and contain, exclusive of Public Lots, ten thousand two hundred forty acres, more or less	One hundred fifty-three dollars and sixty cents	153 6')	HOUSE
T. NO. 1, R. 6, B. K. P., E. K. R., (Indian Stream Town), part of, being the north part of said township, bounded and described as follows: On the north and west by Indian pond: on the east by the west line of township No. 2, R. 6, B. K. P., E. K. R.; on the south by a line run from Jonah S. Longley's upper high landing to the east line of said township by J. Smith Spaulding in 1862. Said tract is reputed to be owned by the heirs of Oliver Moulton and contains one thousand one hundred fifty acres, more or less	Seventeen dollars and twenty-five cents	17 25	-No. 676.
T. NO. 1, R. 6, B. K. P., E. K. R., (Indian Stream Town), part of, being the south part of said township, bounded and described as follows: On the north by a line run from Jonah S. Long-ley's upper high landing to the east line of said township by J. Smith Spaulding in 1862: on the east by the west line of township 2, R. 6, B. K. P., E. K. R.; on the south by the north line of township 2, R. 5, B. K. P., E. K. R.; on the west by the Kennebec river. Said land is reputed to be owned by J. Gray & Son and contains, exclusive of Public Lot, nine thousand one hundred acres, more or less	One hundred twenty-two dollars and eighty-five cents	122 85	

. .



SOMERSET COUNTY WILD LANDS-Continued.

Townships.	Tax.		
T. NO. 1, R. 1, N. B. K. P., (Taunton & Raynham), part of, being lots 6, 7, 9, 10 and 11 in the first range of lots in said township; lots 9, 10 and 11 in the second range of lots in said township; lots 9, 10 and 11 in the second range of lots in said township; lots 1, 7, 8, 9 and 10 and that part of lot 11 lying west and north of the western outlet of Moosehead Lake, in the third range of lots in said township; lots 1, 2 and 3 in the fourth range of lots in said township; lots 1, 2, 3, 4 and 5 in the fifth range of lots in said township, with the exception of 112 acres; in lots 1 and 2 in said range deeded to Martin Munster; lots 1, 2, 3, 4 and 5 in the sixth range of lots in said township made and returned to the Land Office of the State of Maine by William R. Flint, et als. Said lots are reputed to be owned by the estate of J. Manchester Haynes and contain four thousand eight hundred thirty-eight acres, more or less	Seventy-two dollars and fifty-seven cents	72 57	HOUSE-
T. NO. 1, R. 1, N. B. K. P., (Taunton & Raynham), part of, being lot 8 in the first range; lots 6, 7 and 8 in the second range of lots in said township; lot 7 in the fifth range of lots in said town- ship; lots 7 and 8 in the sixth range of lots in said township, according to a survey and plan of said township made and returned to the Land Office of the State of Maine by William R. Flint, et als. Said lots are reputed to be owned by Boston, Lanigan & Haines and contain one thousand two hundred sixty acres, more or less	Nineteen dollars and fifty cents	19 50	–No. 676.
T. NO. 1, R. 1, N. B. K. P., (Taunton & Raynham), part of, being lot 12 and that part of lot 13 lying west of the western outlet of Moosehead Lake in the second range of lots in said township, according to a survey and plan of said township made and returned to the Land Office of the State of Maine by William R. Flint, et als. Said lots are reputed to be owned by D. T. Sanders and contain two hundred thirteen acres, more or less	Three dollars and nineteen cents	3 19	

2,18

т.	NO. 1, R. 1, N. B. K. P., (Taunton & Raynham), part of, being a lot of land in lots 1 and 2 in the fifth range of lots in said township. Said lot is reputed to be owned by Martin Munster and contains one hundred twelve acres, more or less	One dollars and sixty-eight cents	1 68	
т.	NO. 1, R. 1, N. B. K. P., (Taunton & Raynham), part of, being lot 13 in the first range of lots in said township, according to a survey and plan of said township made and returned to the Land Office of the State of Maine by Wm. R. Flint, et als. Said lot is reputed to be owned by the Kineo Co., and contains sixty- eight acres, more or less	One dollar and two cents	1 02	
т.	NO. 1, R. 1, N. B. K. P., part of the Sand Bar Tract, so called, bounded and described as follows: Beginning on the shore of Moosehead Lake on the south line of said Sand Bar Tract; thence west 157 rods to the southeast corner of Taunton & Rayn- ham Tract, so called; thence north along the east line of Taun- or & Raynham Tract lol rods; thence east 157 rods to the shore of Moosehead Lake; thence south along the shore of said lake to the point begun at. Said land is reputed to be owned by E. G. Masterman and contains one hundred acres, more or less	One dollar and fifty cents	1 50	HOUSE-
т.	NO. 1, R. 1, N. B. K. P., part of the Sand Bar Tract, so called, bounded and described as follows: On the northerly side by the old Dutton farm, so called; on the east by Moosehead Lake; on the south by the old Sand Bar farm, so called; on the west- erly side by Moosehead Lake. Said described tract is reputed to be owned by John Lamb and contains one hundred forty acres, more or less	Two dollars and sixteen cents	2 16	—No. 676.
т.	NO. 1, R. 1, N. B. K. P., (Rockwood Strip), part of, being lot 1 in said strip, and lying north of Moose river, according to a survey and plan of said strip made by Lewis Oakes, in 1899, and recorded in Somerset County Registry of Deeds. Said lot is reputed to be owned by E. P. Page and contains one hundred eighty-eight acres, more or less.	Two dollars and eighty-two cents	2 5 2	

SOMERSET COUNTY WILD LANDS-Continued.

.

Townships.	Tax.		
T. NO. 1, R. 1, N. B. K. P., (Rockwood Strip), part of, being a lot of land in said strip lying south of lot 1, north of Moose river and bounded on the north by land said to be owned by E. P. Page; on the east and south by Moose river; on the west by land said to be owned by Octave Claire. Said lot is reputed to be owned by John Raspberry and contains eleven acres, more or less	Seventeen cents	17	ОН
T. NO. 1, R. 1, N. B. K. P., (Rockwood Strip), part of, being lot 2, north of Moose river, according to a survey and plan of said strip made by Lewis Oakes, in 1899, and recorded in the Somerset County Registry of Deeds. Said lot is reputed to be owned by Octave Claire and contains ninety-five acres, more or less	One dollar and forty-two cents	1 42	USE—N
T. NO. 1, R. 1, N. B. K. P., (Rockwood Strip), part of, being lot 3, north of Moose river, according to a survey and plan of said strip made by Lewis Oakes, in 1899, and recorded in the Somer- set County Registry of Deeds. Said lot is reputed to be owned by Vedal Gilblair and contains two hundred thirty-six acres, more or less	Three dollars and fifty-four cents	3 54	io. 676.
T. NO. 1, R. 1, N. B. K. P., (Rockwood Strip), part of, being lot 4, north of Moose river, according to a survey and plan of said strip made by Lewis Oakes, in 1899, and recorded in the Somer- set County Registry of Deeds. Said lot is reputed to be owned by Felix Butler and contains one hundred five acres. more or less	One dollars and fifty-seven cents	1 57	
T. NO. 1, R. 1, N. B. K. P., (Rockwood Strip), part of, being lot 5, north of Moose river, according to a survey and plan of said strip made by Lewis Oakes, in 1899, and recorded in the Somer- set County Registry of Deeds. Said lot is reputed to be owned by John Baker and contains ninety-seven acres, more or less	One dollar and forty-five cents	145	

•

250

T. NO. 1. R. 1. N. B. K. P., (Rockwood Strip), part of, being lot 6, north of Moose river, according to a survey and plan of said strip made by Lewis Oakes, in 1899, and recorded in the Somer- set County Registry of Deeds. Said lot is reputed to be owned by George Richards and contains eighty-three acres, more or			
less	One dollar and twenty-five cents	1 25	
Γ. NO. 1, R. 1, N. B. K. P., (Rockwood Strip), part of, being lot 1, south of Moose river, according to a survey and plan of said strip made by Lewis Oakes, in 1899, and recorded in the Somer- set County Registry of Deeds. Said lot is reputed to be owned by John Calder and contains seventy-three acres, more or less		1 10	
T. NO. 1. R. 1, N. B. K. P., (Rockwood Strip), part of, being lot 2, south of Moose river, according to a survey and plan of said strip made by Lewis Oakes, in 1899, and recorded in the Somer- set County Registry of Deeds. Said lot is reputed to be owned by S. Gaudet and contains seventy-seven acres, more or less		1 15	HOUS
T. NO. 1, R. 1, N. B. K. P., (Rockwood Strip), part of, being lot 3, south of Moose river, according to a survey and plan of said strip made by Lewis Oakes, in 1899, and recorded in the Somer- set County Registry of Deeds. Said lot is reputed to be owned by L. Murray and contains thirty-six acres, more or less		54	USE—N
T. NO. 1, R. F. N. B. K. P., (Rockwood Strip), part of, being lots 4, 5 and 6, south of Moose river, according to a survey and plan of said strip made by Lewis Oakes, in 1899, and recorded in the Somerset County Registry of Deeds. Said lots are reputed to be owned by Alfred Parent and contain one hundred thirty- three acres, more or less		200	lo. 676.
T. NO. 1, R. 1, N. B. K. P., (Rockwood Strip), part of, being lot 7, south of Moose river, according to a survey and plan of said strip made by Lewis Oakes, in 1899, and recorded in the Somer- set County Registry of Deeds. Said lot is reputed to be owned by Silas Willer and contains eighty-two acres, more or less		1 23	
T. NO. 1, R. 1, N. B. K. P., (Rockwood Strip), part of, being lot 8, south of Moose river, according to a survey and plan of said strip made by Lewis Oakes, in 1899, and recorded in the Somer- set County Registry of Deeds. Said lot is reputed to be owned by Henry Willer and contains eighty-two acres, more or less		1 23	
			25I

•

Townships.	Tax.		
T. NO. 1, R. 1, N. B. K. P., (Rockwood Strip), part of, being lot 9, south of Moose river, according to a survey and plan of said strip made by Lewis Oakes, in 1899, and recorded in the Somer- set County Registry of Deeds. Said lot is reputed to be owned by Vedal King and contains eighty acres, more or less	One dollar and twenty cents	1 20	-
T. NO. 1, R. 1, N. B. K. P., (Rockwood Strip), part of, being lot 10, south and east of Moose river, according to a survey and plan of said strip made by Lewis Oakes, in 1899, and recorded in the Somerset County Registry of Deeds. Said lot is reputed to be owned by E. P. Page and contains eighty-five acres, more or less	One dollar and twenty-eight cents	1 28	HOUSE-
T. NO. 1, R. 1, N. B. K. P., (Rockwood Strip), part of, being lot A, south of Moose river and bordering on Moosehead Lake, according to a survey and plan of said strip made by Lewis Oakes, in 1899, and recorded in the Somerset County Registry of Deeds. Said lot is reputed to be owned by Fred Calder and contains fifty acres, more or less.	Seventy-five cents	7 5	-No. 676.
T. NO. 1, R. 1, N. B. K. P., (Rockwood Strip), part of, being a tract of land in the southeast part of said strip, bounded and de- scribed as follows: Beginning on the shore of Moosehead Lake at the southeast corner of said strip; thence west along the south line of said strip to the south line of the settlers' lots, as surveyed by Lewis Oakes, in 1899; thence easterly and east- erly along the southerly and easterly lines of said settlers' lots numbered 9, 8, 7, 6, 5, 4, 3, and 2 to the west line of lot 1; thence south along the west line of lot to the westerly line of lot A; thence southwesterly, southeasterly and northeasterly along the shore of said lake to the point of beginning. Said described land is re- puted to be owned by the Coburn heirs and contains four hun-			
dred acres, more or less	Six dollars	6 00	

NO. 1, R. 1, N. B. K. P., (Rockwood Strip), part of, being lots 26, 27, 29 and that part of lot 25 lying south of Brassua lake and east of Moose river, according to a survey and plan of said lots made and returned to the Land Office of the State of Maine by Hiram Rockwood, in 1829. Said lots are reputed to be owned by the Coburn heirs and contain nine hundred fifty acres, more or less	Fourteen dollars and eighty-five cents	14 85	
NO. 1, R. 1, N. B. K. P., (Rockwood Strip), part of, being lot 33, in common and undivided, according to a survey and plan of said strip made and returned to the Land Office of the State of Maine by Hiram Rockwood, in 1829. Said lot is reputed to be owned by S. W. Philbrick, et als, and contains two hundred seventy-six acres, more or less	Four dollars and fourteen cents	4 14	
NO. 1, R. 1, N. B. K. P., (Rockwood Strip), part of, being lot 34, according to a survey and plan of said strip made and re- turned to the Land Office of the State of Maine by Hiram Rock- wood, in 1829, Said lot is reputed to be owned by E. P. Page and contains one hundred acres, more or less	One dollar and fifty cents	1 50	HOUSE
NO. 1. R. 1. N. B. K. P., (Rockwood Strip), part of, being that part of lot 25 lying southerly of Brassua Lake and westerly of Moose river, according to a survey and plan of said strip made by Hiram Rockwood, in 1829. Said described land is reputed to be owned by N. Totman & Sons and contains twenty acres, more or less	Thirty cents	30	—No. 676
NO. 1, R. 1, N. B. K. P., (Rockwood Strip), part of, being lot 41, according to a survey and plan of said strip made by Hiram Rockwood, in 1829. Said lot is reputed to be owned by the Coburn heirs and contains two hundred five acres, more or less	Three dollars and seven cents	3 07	6.

.

Townships.	Tax.	
T. NO. 2, R. 1, N. B. K. P., (Sandwich Academy) Grant), being the entire township, with the exception of one hundred acres in the northeast part of said township, said to be owned by Wil- liam Totman, according to a survey and plan of said township made and returned to the Land Office of the State of Maine by Wm. R. Flint, et als, in 1846. Said township, with the ex- ception noted, is reputed to be owned by the Coburn heirs and contains, exclusive of Public Lot, eleven thousand four hun- dred twenty acres, more or less	Two hundred thirty-nine dollars and eighty-two cents	239 8:
T. NO. 2, R. 1, N. B. K. P., (Sandwich Academy Grant), part of, being that part of lots 2 and 3 lying west of Moose river; also that part of lot 4 lying east of Tom Fletcher brock, all in the first range of lots in said township, according to a survey and plan of said township made and returned to the Land Office of the State of Maine by William R. Flint, et als, in 1846. Said described land is reputed to be owned by William H. Totman and contains one hundred acres, more or less.	Two dollars and ten cents	2 10
F. NO. 2, R. 1, N. B. K. P., (Rockwood Strip), part of, being all that part of said strip lying west and south of Tom Fletcher brook; also that part of said strip lying east of Moose river, according to a survey and plan of said strip made and returned to the Land Office of the State of Maine by Hiram Rockwood, in 1829. Said described land is reputed to be owned by the Coburn heirs and contains three thousand acres, more or less	One hundred eight dollars	108 00

.

		1 44		
1	. NO. 2, R. 1, N. B. K. P., (Rockwood Strip), part of, being all that part of said strip lying between Tom Fletcher brook on the west and Brassua pond and Moose river on the east, accord- ing to a survey and plan of said strip made and returned to the Land Office of the State of Maine by Hiram Rockwood, in 1829. Said described land is reputed to be owned by N. Totman & Sons and contains one thousand four hundred sixty-nine acres, more or less	Fifty-two dollars and eighty-eight cents	52 88	
т.	NO. 3, R. 1, W. B. K. P., (Long Pond Township), part of, being sections 1, 7, 8, 9, 10, 11, 12, 13, 14, 15, 16, 17, 18, 19, 20, 21, 22, 23, 24, 25, 26, and that part of sections 27, 28 and 39, not included in the farm lots, so called; also sections 32, 36, 38, 141, 142, 143, 144, 29, 30 and 34, according to a survey and plan of said township made and returned to the Land Office of the State of Maine by Joseph L. Kelsey, in 1831; the farm lots, so called, in sec- tions 27, 28 and 39 being shown by a survey and plan of said farm lots made by Lewis Oakes, in September, 1902, and record- ed in the Somerset County Registry of Deeds plan book. Said sections, with the exceptions noted, are reputed to be owned by Boston, Lanigan & Haines and contain sixteen thousand seven hundred twenty-nine acres, more or less	Two hundred sixty-three dollars and forty-eight cents	263-48	HOUSE-
T.	. NO. 3, R. 1, N. B. K. P., (Long Pond Township), part of, being sections 31, 33, 35, 133, 139 and 140, according to a survey and plan of said township made and returned to the Land Office of the State of Maine by Joseph L. Kelsey, in 1831. Said sec- tions are reputed to be owned by E. P. Page and contain three thousand three hundred fifteen acres, more or less	Fifty-five dollars	55-00	-No. 676.
Т.	NO. 3, R. 1, N. B. K. P., (Long Pond Township), part of, being the farm lot, so called, lying in section 39 in said township, according to a survey and plan of said farm lot made by Lewis Oakes, in September, 1902, and recorded in the Somerset County Registry of Deeds plan book. Said lot contains one hundred acres, more or less	One doflar and sixty-five cents	1.65	•

/

.

Townships.	Tax.		
T. NO. 3, R. 1, N. B. K. P., (Long Pond Township), part of, being lot 1 of the farm lots, so called, lying in section 27 in said town- ship, according to a survey and plan of said farm lots made by Lewis Oakes, in September, 1992, and recorded in the Somer- set County Registry of Deeds plan book. Said lot contains fifty-five acres, more or less	Ninety-one cents	91	•
T. NO. 3, R. 1, N. B. K. P., (Long Pond Township), part of, being lot 2 of the farm lots, so called, lying in section 27 in said town- ship, according to a survey and plan of said farm lots made by Lewis Oakes, in September, 1902, and recorded in the Somer- set County Registry of Deeds plan book. Said lot contains seventy-eight acres, more or less	One dollar and twenty-nine cents	1 29	IOUSE-
T. NO. 3, R. 1, N. B. K. P., (Long Pond Township), part of, being lot 3 of the farm lots, so called, lying in section 27 in said town- ship, according to a survey and plan of said lots made by Lewis Oakes, in September, 1992, and recorded in the Somerset County Registry of Deeds plan book. Said lot contains sev- enty-five acres, more or less.	One dollar and twenty-four cents	1 24	No. 676.
T. NO. 3, R. 1, N. B. K. P., (Long Pond Township), part of, being lot 4 of the farm lots, so called, lying in section 27 in said town- ship, according to a survey and plan of said farm lots made by Lewis Oakes, in September, 1902, and recorded in the Somer- set County Registry of Deeds plan book. Said lot contains one hundred seven acres, more or less	One dollar and seventy-six cents	1 76	
T. NO. 3, R. 1, N. B. K. P., (Long Pond Township), part of, being tot 5 of the farm lots, so called, lying in section 28 in said town- ship, according to a survey and plan of said farm lot made by Lewis Oakes, in September, 1902, and recorded in the Somer- set County Registry of Deeds plan book. Said lot contains one hundred six acres, more or less	One dollar and seventy-five cents	1 75	

P. NO. 3, R. 1, N. B. K. P., (Long Pond Township), part of, being lot 6 of the farm lots, so called, lying in section 28 in said town- ship, according to a survey and plan of said farm lots made by Lewis Oakes, in September, 1902, and recorded in the Somer- set County Registry of Deeds plan book. Said lot contains one hundred sixteen acres, more or less	One dollar and ninety-one cents	1 91
P. NO. 3, R. 1, N. B. K. P., (Long Pond Township), part of, being lot 7 of the farm lots, so called, lying in section 28 in said town- ship, according to a survey and plan of said farm lots made by Lewis Oakes, in September, 1902, and recorded in the Somer- set County Registry of Deeds plan book. Said lot contains one hundred three acres, more or less	One dollar and seventy cents	1 70
LACKMAN PLANTATION, (formerly T. No. 4, R. 1, N. B. K. P.). containing twenty-two thousand forty acres, more or less	Four hundred sixty-two dollars and eighty-four cents	462 84
F. NO. 5. R. 1. N. B. K. P., (Attean Pond), according to a survey and plan of said township made and returned to the Land Office of the State of Maine by William R. Flint, et als, in 1846. Said township is reputed to be owned by the Coburn heirs, et als, in common and undivided, and contains, exclusive of Pub- lic Lot, twenty-four thousand seven hundred thirty-one acres, more or less	Five hundred nineteen dollars and thirty-five cents	519-35
C. NO. 6, R. 1, N. B. K. P., (Holeb), part of, being the entire town- ship with the exception of 117 acres said to be owned by the Canadian Pacific Railroad, and Birch Island, said to be owned by C. S. Cook, according to a survey and plan of said township made and returned to the Land Office of the State of Maine by Benjamin Waterhouse, in 1835. Said township is reputed to be owned by the Great Northern Paper Co., and contains, exclu- sive of Public Lot, twenty-three thousand two hundred sev- enty-three acres, more or less	Two hundred forty-four dollars and thirty-seven cents	244 37
T. NO. 6, R. 1, N. B. K. P., part of, being a lot of land said to be owned by the Canadian Pacific Railroad. Said lot contains one hundred seventeen acres, more or less	One dollar and seventy-six cents	1 76
NO. 6, R. 1, N. B. K. P., part of, being Birch Island, so called, in Holeb pond. Said island is reputed to be owned by C. S. Cook and contains ten acres, more or less	Fifteen cents	15

Townships.	Tax.		
 T. NO. 1, R. 2, N. B. K. P., (Tomhegan), part of, being a tract of land in the north part of said township, bounded and described as follows: Beginning at the northeast corner of the Public Lot in said township; thence east along the south line of townships No. 2, R. 3, N. B. K. P., No. 1, R. 3, N. B. K. P., and T. "Big W," so called, 9 miles, 103 rods, to the west shore of Moosehead Lake; thence southerly and westerly by the shore of said lake to the northeast corner of land said to be owned by Sarah J. Wiggin; thence west along the north line of land of said Sarah J. Wiggin; thence west along the north line of said Public Lot; thence north along the east line of said Public Lot 300 rods, to the point of beginning, according to a survey and plan of said township made by Isaac H. Green, Forrest H. Colby and Louis Oakes, Commissioners appointed by the described land is reputed to be owned by the Coburn heirs and contains five thousand two hundred six acres, more or less. T. NO. 1, R. 2, N. B. K. P., (Tomhegan), part of, being a tract of land in the north part of said township, bounded and described as follows: Beginning on the east line of the Public Lot in said township 300 rods, so the north line of said township, thence east along the south line of said township; thence the of the said township, the of land said to be owned by the Coburn heirs and contains five thousand two hundred six acres, more or less. T. NO. 1, R. 2, N. B. K. P., (Tomhegan), part of, being a tract of land in the north part of said township, bounded and described as follows: Beginning on the east line of the Public Lot in said township 300 rods south of the north line of said Public Lot, which line is also the north line of said Bradley 4 miles, 197 rods, to the east line of the Public Lot; thence west along the north line of said Bradley 4 miles, 197 rods, to the east line of the Public Lot; thence the of beginning, according to a survey and plan of said township, made by Isaac H. Green, Forrest H. Colby and Lo	Seventy-eight dollars and nine cents Eleven dollars and fifty-eight cents	75 09	HOUSE—No. 676.

T. NO. 1, R. 2, N. B. K. P., (Tomhegan), part of, being a tract of land in the north part of said township, bounded and described as follows: Beginning on the east line of the Public Lot in said township 3803-5 rods south of the north line of the Public Lot, which north line is also the north line of said township; thence east along the south line of land said to be owned by Sarah J. Wiggin 4 miles 197 rods, to the west shore of Moosehead Lake; thence southerly along the shore of said lake to the northeast corner of land said to be owned by William B. Bradley; thence west along the north line of said William B. Bradley 4 miles, 186 rods, to the east line of the Public Lot; thence north along the east line of the Public Lot 894-5 rods, to the point of beginning, according to a survey and plan of said township made by Isaac H. Green, Forrest H. Colby and Louis Oakes, Commissioners appointed by the Supreme Judicial Court for Somerset County in 1905, for the partition of said township, said plan being recorded in the office of the Clerk HOUSEof Courts for said county. Said described land is reputed to be owned by George P. Bradley and contains eight hundred twenty-six acres, more or less_____ Twelve dollars and thirty-nine cents_____ 12 39 T. NO. 1, R. 2, N. B. K. P., (Tomhegan), part of, being a tract of land in the north half of said township, bounded and described as follows: Beginning on the east line of the Public Lot in said township 470 2-5 rods, more or less, south of the north line of said Public Lot, which north line is also the north line of No. 676. said township: thence east along the south line of land said to be owned by George P. Bradley 4 miles, 186 rods, to the west shore of Moosehead Lake; thence southerly and westerly along the shore of said lake to the northeast corner of land said to be owned by Minnie A. Bradley; thence west along the north line of said Minute A. Bradley, land 4 miles, 6 rods, to the east line of T. No. 2, R. 2, N. B. K. P., thence north along the east line of T. No. 2, R. 2, N. B. K. P., 15735 rods to the south line of the Public Lot: thence east ont he south line of the Public Lot 250 rods, more or less, to the southeast corner of said Pub-lic Lot; thence north on the east line of said Public Lot 178 3-5 rods, to the point of beginning, according to a survey and plan of said township made by Isaac H. Green, Forrest H. Colby and Louis Oakes, Commissioners appointed by the Supreme Judicial Court for Somerset County in 1905, for the partition of said township, said plan being recorded in the office of the Clerk of Courts for said county. Said described land is re-puted to be owned by William B. Bradley and contains two 259 thousand eight hundred sixty-one acres, more or less-----Forty-two dollars and ninety-two cents-----42 92

Townships. Tax. T. NO. 1, R. 2, N. B. K. P., (Tomhegan), part of, being a tract of land in the center and south part of said township, bounded and described as follows: Beginning on the east line of T. No. 2, R. 2, N. B. K. P., 1573-5 rods south of the southwest corner of the l'ublic Lot in said township; thence east on the north line of land said to be owned by William B. Bradley 4 miles, 6 rods, to the west shore of Moosehead Lake; thence ESE southerly along the shore of said lake to the north line of the Rockwood Strip, so called; thence west along the north line of said Rockwood Strip 4 miles, 82 rods, to the east shore of Brassua pond: thence northwesterly along the shore of said No. pond to the east line of T. No. 2. R. 2. N. B. K. P.: thence north 1 along the east line of said T. No. 2, R. 2, N. B. K. P., 2 miles, 512-5 rods, to the point of beginning, according to a survey and plan of said township made by Isaac H. Green, Forrest 676 H. Colby and Louis Oakes, Commissioners appointed by the Supreme Judicial Court for Somerset County in 1905, for the partition of said township, said plan being recorded in the office of the Clerk of Courts for said county. Said described land is reputed to be owned by Minnie A. Bradley and contains eleven thousand one hundred sixty acres, more or less----One hundred sixty-seven dollars and forty cents_____ 167 40 T. NO. 2, R. 2, N. B. K. P., (Brassua), part of, being lots 1 to 31. inclusive, also lots 35, 37, 38, 39, 40, 41, 42, 43, 44, 45, 46, 47, 48, 49, 50, 51, 52, 53, 54, 55, 58, 59, 60, 61, 62, 63 and 64, according to a survey and plan of said township made and returned to the Land Office of the State of Maine by William R. Flint, et als, in 1840. Said lots are reputed to be owned by the estate of J. Manchester Haynes and contain twenty thousand eight hundred forty-Two hundred fifty dollars and twelve cents------250 12 three acres, more or less

SOMERSET COUNTY WILD LANDS-Continued.

г.	NO. 2, R. 2, N. B. K. P., (Brassua), part of, being lots 32, 33 and 34, according to a survey and plan of said township made and returned to the Land Office of the State of Maine by Wil- liam R. Flint, et als, in 1840. Said lots are reputed to be owned by E. P. Page and contain one thousand ninety-seven acres, more or less	Nine dollars and eighty-seven cents	987	
г.	NO. 3, R. 2, N. B. K. P., (Thorndike), according to a survey and plan of said township made and returned to the Land Office of the State of Maine by John Pierce, et als, in 1845. Said township is reputed to be owned by the Coburn heirs, et als, in common and undivided, and contains, exclusive of Pub- lic Lot, twenty-two thousand seven hundred sixteen acres, more			
	or less	Five hundred eleven dollars and eleven cents	511 11	
	OOSE RIVER PLANTATION, (formerly T. No. 4, R. 2, N. B. K. 1'.), containing twenty-four the sand four hundred twenty acres, more or less	Four hundred thirty-nine dollars and fifty-six cents	439 56	HOUSE
DF	ENNISTOWN PLANTATION, (formerly T. No. 5, R. 2, N. B. K. P.), containing twenty-two thousand forty acres, more or less	Three bundred thirty dollars and sixty cents	3 30 6 0	JSE-
	NO. 6, R. 2, N. B. K. P., (Forsyth), according to a survey and plan of said township made and returned to the Land Office of the State of Maine by John Neal, et al, in 1811-12. Said town- ship is reputed to be owned by the Great Northern Paper Co., and contains, exclusive of Public Lot, twenty thousand four handred six acres, more or less	Two hundred forty-four dollars and eighty-seven cents	244 87	-No. 676.
В.	W. N. B. K. P., part of, being section 9 with the exception of that part lying north and east of Carry brook, also that part of sections 15 and 21 not included in the Public Lot, according to a survey and plan of said township made by Lewis Oakes, in 1896. Said lot and parts of lots are reputed to be owned by the M. G. Shaw Lumber Co., and contain one thousand five hundred forty-six acres, more or less	Twenty-three dollars and nineteen cents	23 19	
	minuren fore, ora acres, more er resourcementerenterenterenterenterenterenterent	Twenty-three donars and minoteen contastitisticistic	60 10	

.

Townships.	Tax.	
B.G.W.N.B.K.P., part of, being sections 7, 8, 13, 14, 19, 20, the north half of section 13, north half of section 13, north half of section 12, not including the cottage lots in said section 12; also that part of section 6 not included in the college lots. Said sections are reputed to be owned by the Coburn heirs and contain five thousand two hundred ninety-five acres, more or less	Seventy-nine dollars and forty-five cents	79 45
BIG W. N. B. K. P., part of, being sections 10, 11, 16, 17, the south half of sections 12 and 18, and that part of section 5 not in- cluded in the cottage lots. Said sections are reputed to be owned by Boston, Lanigan & Haines and contain four thou- sand two hundred forty acres, more or less	Sixty-three dollars and sixty-three cents	63 63
BIG W, N. B. K. P., part of, being lot 1 of the cottage lots in said township, according to a survey and plan of said township made by Lewis Oakes, in 1896. Said lot contains seven acres, more or less	Twenty-one cents	21
BIG W, N. B. K. P., part of, being lot 2 of the cottage lots, in said township, according to a survey and plan of said township made by Lewis Oakes, in 1896. Said lot contains seven acres, more or less	Twenty-one cents	21
BIG W. N. B. K. P., part of, being lot 3 of the cottage lots in said township, according to a survey and plan of said township made by Lewis Oakes, in 1896. Said lot contains seven acres, more or less	• Twenty-one cents	21
BIG W, N. B. K. P., part of, being lot 4 of the cottage lots in said township, according to a survey and plan of said township made by Lewis Oakes, in 1896. Said lot contains six acres, more or less	Eighteen cents	18
31G W. N. B. K. P., part of, being lot 5 of the cottage lots in said township, according to a survey and plan of said township made by Lewis Oakes, in 1896. Said lot contains seven acres, more or less	Twenty-one cents	21

.

262

B 1G W, N. B. K. P., part of, being lot 6 of the cottage lots in said township, according to a survey and plan of said township made by Lewis Oakes, in 1896. Said lot contains six acres, more or less	Eighteen cents	18	
BIG W. N. B. K. P., part of, being lot 8 of the cottage lots in said township, according to a survey and plan of said township made by Lewis Oakes, in 1896. Said lot contains six acres, more or less	Eighteen cents	18	
BIG W, N. B. K. P., part of, being lot 23 of the cottage lots in said township, according to a survey and plan of said township made by Lewis Oakes, in 1896. Said lot contains eight acres, more or less	Twenty-four cents	24	
BIG W, N. B. K. P., part of, being lots 7, 9, 11, 13, 15 and 17 of the cottage lots in said township, according to a survey and plan of said township made by Lewis Oakes, in 1896. Said lots are reputed to be owned by E. Milliken and contain forty- two acres, more or less.	One dollar and twenty-six cents	1 26	
BIG W. N. B. K. P., part of, being lots 19, 21, 25 and 27 of the cottage lots in said township, according to a survey and plan of said township made by Lewis Oakes, in 1896. Said lots are reputed to be owned by the M. G. Shaw Lumber Co., and contain twenty-seven acres, more or less	Eighty-oue cents	81	
BIG W. N. B. K. P., part of, being lots 29, 31, 33, 35, 37, 39, 41 and 43 of the cottage lots in said township, according to a survey and plan of said township made by Lewis Oakes, in 1896. Said lots are reputed to be owned by the Coburn heirs, et als, in common and undivided, and contain forty-one acres, more or	· · ·	51	
less BIG W. N. B. K. P., part of, being a lot of land with buildings thereon in the north part of section 9 in said township, bounded and described as follows: On the west by Carry brook; on the north by the south line of Seboomook, N. B. K. P.; on the east by a cottage lot said to be owned by William Dudley; on the south by Mooschead Lake and Carry brook. Said lot is	One dollar and twenty-six cents	1 26	
reputed to be owned by Martin P. Colbath and contains one hundred acres, more or less	Twelve dollars	12 00	

•

Townships.	Tax.		
BIG W. N. B. K. P., part of, being a cottage lot lying in the extreme northeast part of said Big W, east of and bounded on the west by land said to be owned by Martin P. Colbath and on the east and south by Moosehead Lake. Said lot contains one acre, more or less	Thirty cents	30	H
LITTLE W, N. B. K. P., in common and undivided, according to a survey and plan of said township made and returned to the Land Office of the State of Maine by Caleb Leavitt, in 1833. Said township is reputed to be owned by E. P. Page, et als, and contains, exclusive of Public Lot, two thousand nine hun- dred twenty acres, more or less	Seventy dollars and eight cents	70 08	DUSE-N
T. NO. 1, R. 3, N. B. K. P., (Middlesex Canal Grant), part of, being sections 5, 6, 11, 12, 18, and the north part of section 24 in said township, according to a survey and plan of said township made and returned to the Land Office of the State of Maine by Caleb Leavitt, in 1859. Said sections, known as the Evans Tract, are reputed to be owned, in common and undivided, by Coe & Pingree and contain four thousand one hundred twenty- seven acres, more or less.	Thirty dollars and ninety-five cents	80 9 5	lo. 676.
T. NO. 1, R. 3, N. B. K. P., (Middlesex Canal Grant), part of, being sections 1, 2, 3, 4, 7, 8, that part of section 10 not included in the Public Lot, 13, 14, 15, 16, 17, 19, 20, 21, 22, 23, the south part of section 24, 25, 26, 27, 28, 29, 30, 31, 32, 33, 34, 35 and 36, in said township, according to a survey and plan of said grant made made and returned to the Land Office of the State of Maine by Caleb Leavitt, in 1850. Said sections are reputed to be owned, in common and undivided, by the Sarah J. Bradley estate, et als, and contain seventeen thousand two hundred thirty-six acres, more or less	One hundred eighty dollars and ninety-eight cents	180 98	

T. NO. 2, R. 3, N. B. K. P., (Soldier Town), part of, being lots 1 to 58, inclusive, with the exception of lot 32, a Public Lot, also lots 65, 67, 69, 70, 71, 81 and 93, according to a survey and plan of said township made and returned to the Land Office of the State of Maine by John Webber, in 1833. Said lots are reputed to be owned by Haines & Soper and contain thirteen thousand one hundred fifty-nine acres, more or less		138 17	
T. NO. 2, R. 3, N. B. K. P., (Soldier Town), part of, being lots 61, 62, 63, 64, 73, 74, 75, 76, 77, 78, 79, 80, 85, 86, 87, 88, 89, 90, 91, 92, 97, 99, 100, 101, 102, 103, 104, 109, 110, 111, 112, 113, 114, 121, 122, 123, 125, 126 and 127, according to a survey and plan of said township made and returned to the Land Office of the State of Maine by John Webber, in 1833. Said lots are reputed to be owned by Haines, Soper & Co., and contain eight thousand four hun- dred three acres, more or less.	Eighty-eight dollars and twenty-three cents	85 23	Н
T. NO. 2, R. 3, N. B. K. P., (Soldier Town), part of, being lots 59, 60, 72, 83, 84, 94, 95, 96, 105, 107, 108, 115, 116, 117, 118, 119, 120, 128, 129, 130, 131 and 132, according to a survey and plan of said township made and returned to the Land Office of the State of Maine by John Webber, in 1833. Said lots are reputed to be owned by F. W. Goodwin, et als, and contain four thousand three hundred ninety-three acres, more or less	Forty-six dollars and thirteen cents	46 13	OUSE—N
T. NO. 2, R. 3, N. B. K. P., (Soldier Town), part of, being lot 82, in common and undivided, according to a survey and plan of said township made and returned to the Land Office of the State of Maine by John Webber, in 1833. Said lot contains two hundred acres, more or less	Two dollars and ten cents	2 10	0. 676.
T. NO. 2, R. 3, N. B. K. P., (Soldier Town), part of, being lot 98 in said township, according to a survey and plan of said town- ship made and returned to the Land Office of the State of Maine by John Webber, in 1833. Said lot contains one hundred ninety-three acres, more or less	Two dollars and three cents	2 03	
T. NO. 2, R. 3, N. B. K. P., (Soldier Town), part of, being lot 106, according to a survey and plan of said township made and returned to the Land Office of the State of Maine by John Webber, in 1833. Said lot contains two hundred acres, more or less	Two dollars and ten cents	2 10	

.

.

.

.

.

· Townships.	Tax.		
T. NO. 3, R. 3, N. B. K. P., (Alder Brook), part of, being the east half of said township, in common and undivided, according to a survey and plan of said township made and returned to the Land Office of the State of Maine by D. Barker, in 1844. Said east half is reputed to be owned by John Cassidy, et al, and contains, exclusive of Public Lot, ten thousand nine hundred sixty acres, more or less.	One hundred thirty-nine dollars and seventy-four cents	139 74	L
T. NO. 3, R. 3, N. B. K. P., (Alder Brook), part of, being the west half of said township, in common and undivided, according to a survey and plan of said township made and returned to the Land Office of the State of Maine by D. Barker, in 1844. Said west half is reputed to be owned by John Cassidy, et al, and contains, exclusive of Public Lot, eleven thousand six hundred eighty acres, more or less.	One hundred forty-eight dollars and ninety-two cents	148 93	HOUSE-
T. NO. 4, R. 3, N. B. K. P., (Bald Mountain), in common and un- divided, according to a survey and plan of said township made and returned to the Land Office of the State of Maine by John Neal, et al, in 1811-12. Said township is reputed to be owned by the H. F. Eaton heirs, et als, and contains, exclusive of Public Lot, twenty-two thousand forty acres, more or less	Two hundred thirty-one dollars and forty-two cents	231 42	No. 676.
T. NO. 5, R. 3, N. B. K. P., (Sandy Bay), being the entire town- ship) with the exception of lots 1, range 4; 4, 5 and 6, range 9; 4, 5, 6 and 7, range 10; 4, 5 and 6, range 11; also a lot in the extreme northwest corner of said township on the Canada road. Said township, with the exceptions noted, is reputed to be owned by the estate of J. Manchester Haynes and contains, exclusive of Public Lot, fifteen thousand seven hundred twenty-three acres, more or less.	Two hundred thirty-five dollars and eighty-four cents	235 84	
T. NO. 5, R. 3, N. B. K. P., (Sandy Bay), part of, being lot 1, range 4, in Sau township Said lot contains one hundred acres, more v ⁽¹⁾ Res	One dollar and fifty cents	1 50	

266

T. NO 5, R. 3, N. B K. P., (Sandy Bay), part of, being lot 4, range 9, in said township. Said lot contains one hundred acres, more or less	One dollar and fifty cents	1 50
T. NO. 5, R. 3, N. B. K. P., (Sandy Bay), part of, being lot 5, range 9, in said township. Said lot contains one hundred acres, more or less	One dollar and fifty cents	1 50
T. NO. 5, R. 3, N. B. K. P., (Sandy Bay), part of, being lot 6, range 9, in said township. Said lot contains one hundred acres, more or less	One dollar and fifty cents	1 50
T. NO. 5, R. 3, N. B. K. P., (Sandy Bay), part of, being lot 4, range 10, in said township. Said lot contains one hundred acres, more or less	One dollar and fifty cents	1 50 🞞
T. NO. 5, R. 3, N. B. K. P., (Sandy Bay), part of, being lot 5, range 10, in said township. Said lot contains one hundred acres, more or less	One dollar and fifty cents	150 HOU 150 SE
T. NO. 5, R. 3, N. B. K. P., (Sandy Bay), part of, being lot 6, range 10, in said township. Said lot contains one hundred acres, more or less	One dollar and fifty cents	
T. NO. 5, R. 3, N. B. K. P., (Sandy Bay), part of, being lot 7, range 10, in said township. Said lot contains one hundred acres, more or less	One dollar and fifty cents	0. 1 50 676.
T. NO. 5, R. 3, N. B. K. P., (Sandy Bay), part of, being lot 4, range 11. in said township. Said lot contains one hundred acres, more or less	One dollar and fifty cents	1 50
T. NO. 5, R. 3, N. B. K. P., (Sandy Bay), part of, being lot 5, range 11, in said township. Said lot contains one hundred acres, more or less	One dollar and fifty cents	• 1 50
T. NO. 5, R. 3, N. B. K. P., (Sandy Bay), part of, being lot 6, range 11, in said township. Said lot contains one hundred acres, more or less	One dollar and fifty cents	1 50
T. NO. 5. R. 3, N. B. K. P., (Sandy Bay), part of, being lot 5, range 12, in said township. Said lot contains one hundred acres, more or less	One dollar and fifty cents	
		67

	-	
Tax.		
One dollar and fifty cents	1 50	HOI
One dollar and thirty-two cents	1 32	JSE-
One hundred ninety-eight dollars and thirty-five cents	198 35	-No. 676.
Two hundred sixty-four dollars and forty-seven cents	264 47	
Three hundred thirty dollars	330 00	
	One dollar and fifty cents One dollar and thirty-two cents One hundred ninety-eight dollars and thirty-five cents Two hundred sixty-four dollars and forty-seven cents	One dollar and fifty cents

C. NO. 3, R. 4, N. B. K. P., (Hammond), in common and undivided,			
according to a survey and plan of said township made and returned to the Land Office of the State of Maine by John Neal, et al, in 1811-12. Said township is reputed to be owned by John Cassidy, et als, and contains, exclusive of Public Lot, twenty- two thousand forty acres, more or less	Two hundred ninety-seven dollars and fifty-four cents	297 54	
C. NO. 4, R. 4, N. B. K. P., (Prentiss), according to a survey and plan of said township made and returned to the Land Office of the State of Maine by John Neal, et al, in 1811-12. Said township is reputed to be owned by the Great Northern Paper Co., and contains, exclusive of Public Lot, seventeen thousand			
six hundred sixty-one acres, more or less	Two hundred eleven dollars and ninety-two cents	21 1 92	
C. NO. 5, R. 4, N. B. K. P. Said township is reputed to be owned by Charles W. Mullen and contains three thousand six hundred acres, more or less	Seventy dollars and twenty cents	70 20 H	+ +)
C. NO. 3, R. 5, N. B. K. P., (Dole Brook), in common and undivided, according to a survey and plan of said township made and returned to the Land Office of the State of Maine by John Neal, et al, in 1811-12. Said township is reputed to be owned by the Great Northern Paper Co., et al, and contains, exclusive of Public Lot, twenty-two thousand forty acres, more or less	Two hundred sixty-four dollars and forty-eight cents	264 48 N	
C. NO. 4, R. 5, N. B. K. P., in common and uudivided, according to a survey and plan of said township made and returned to the Land Office of the State of Maine by John Neal, et al, in 1811-12. Said township is reputed to be owned by Charles R. Holden, et als, and contains, exclusive of Public Lot, fifteen thousand four hundred ninety-two acres, more or less	Three hundred two dollars and eight cents	0. 676. 302 08	
C. NO. 4, R. 16, W. E. L. S., (Elm Stream), in common and un- divided, according to a survey and plan of said township made and returned to the Land Office of the State of Maine by Zeb- lon Bradley, et al, in 1833. Said township is reputed to be owned by John Cassidy, et als, and contains, exclusive of Public Lot, seventeen thousand two hundred nineteen acres, more or loss.	One hundred fouty two dollars and four conts	149.04	
lon Bradley, et al. in 1833. Said township is reputed to be	One hundred forty-two dollars and four cents	142 04	

• · · ·

· · · · · · · · · · · · · · · · · · ·	·		
Townships.	Tax.		
T. NO. 5, R. 16, W. E. L. S., part of, being the east half of said township, in common and undivided, according to a survey and plan of said township made and returned to the Land Office of the State of Maine by Daniel Barker, in 1862. Said east half is reputed to be owned by the Great Northern Paper Co., et als, and contains, exclusive of Public Lot, ten thousand eight hundred thirty-three acres, more or less	One hundred five dollars and sixty-two cents	105 62	HOU
T. NO. 5, R. 16, W. E. L. S., part of, being the west half of said township, in common and undivided, according to a survey and plan of said township made and returned to the Land Office of the State of Maine by Daniel Barker, in 1862. Said west half is reputed to be owned by the estate of George and the heirs of I. Stetson and contains, exclusive of Public Lot, ten thousand eight hundred thirty-two acres, more or less	One hundred five dollars and sixty-one cents	105 61	SE—No. (
T. NO. 6, R. 16, W. E. L. S., part of, being the southeast quarter of said township, in common and undivided, according to a survey and plan of said township made and returned to the Land Office of the State of Maine by Daniel Barker, in 1862. Said quarter is reputed to be owned by Charles W. Mullen, et als, and contains, exclusive of Public Lot, five thousand seven hundred twenty-three acres, more or less	Fifty-one dollars and fifty-one cents	51 51	676.
T. NO. 6, R. 16, W. E. L. S., part of, being the west half and the northeast quarter, in common and undivided, according to a survey and plan of said township made and returned to the Land Office of the State of Maine by Daniel Barker, in 1862. Said west half and northeast quarter are reputed to be owned by the estate of George and heirs of I. Stetson, et als, and contain, exclusive of Public Lot, seventeen thousand one hun- dred seventy acres, more or less	One hundred sixty-seven dollars and forty-one cents	167 41	

.

•

'n	NO. 7, R. 16, W. E. L. S., in common and undivided, according to a survey and plan of said township made and returned to the Land Office of the State of Maine by William P. Parrott, in 1841. Said township is reputed to be owned by the S. H. Blake estate, et als, and contains, exclusive of Public Lot, twenty-three thousand seven hundred forty-five acres, more or less	Two hundred thirteen dollars and seventy-one cents	213 71	
т	. NO. 8, R. 16, W. E. L. S., according to a survey and plan of said township made and returned to the Land Office of the State of Maine by William P. Parrott, in 1841. Said township is reputed to be owned by the S. H. Blake estate and contains, exclusive of Public Lot, twenty-three thousand one hundred eighteen acres, more or less	Two hundred eight dollars and six cents	205 06	
Т	. NO. 9, R. 16, W. E. L. S., according to a survey and plan of said township made and returned to the Land Office of the State of Maine by Isaac S. Small, et al, in 1850. Said township is re- puted to be owned by the estate of George and heirs of I. Stet- son and contains, exclusive of Public Lot, twenty-three thou- sand five hundred forty-two acres, more or less	Two hundred eleven dollars and eighty-eight cents	211 88	HOUSE-
т	. NO. 10, R. 16, W. E. L. S., in common and undivided, according to a survey and plan of said township made and returned to the Land Office of the State of Maine by Isaac S. Small, et al, in 1850. Said township is reputed to be owned by D. Pingree, et als, and contains exclusive of Public Lot, twenty-two thou- sand three hundred sixty-six acres, more or less	Two hundred one dollars and twenty-nine cents	201 29	–No. 676
т	. NO. 4, R. 17, W. E. L. S., according to a survey and plan of said township made and returned to the Land Office of the State of Maine by Zebulon Bradley, et al, in 1833. Said township is reputed to be owned by the Great Northern Paper Co., and contains, exclusive of Public Lot, twenty-two thousand four hundred sixty-five acres, more or less	Two hundred sixty-nine dollars and fifty-eight cents	269 58	
Т	. NO. 5, R. 17, W. E. L. S., in common and undivided, according to a survey and plan of said township made and returned to the Land Office of the State of Maine by Daniel Barker, in 1862. Said township is reputed to be owned by the Great North- ern Paper Co., et als, and contains, exclusive of Public Lot, twenty-one thousand fifty-six acres, more or less	Two hundred twenty-one dollars and eight cents	221 08	
~		·		271

Townships.	Tax.		
T. NO. 6, R. 17, W. E. L. S., part of, being the north half of said township, according to a survey and plan of said township made and returned to the Land Office of the State of Maine by Daniel Barker, in 1862. Said north half is reputed to be owned by the Great Northern Paper Co., and contains, exclusive of Public Lot, eleven thousand two hundred forty-one acres, more or less	One hundred one dollars and seventeen cents	101 17	HOL
T. NO. 6, R. 17, W. E. L. S., part of, being the south half of said township, in common and undivided, with the exception of a 1,545-acre tract of land lying in the northeast part of said south half, according to a survey and plan of said township made and returned to the Land Office of the State of Maine by Daniel Barker, in 1862. Said south half is reputed to be owned by A. A. & E. C. Burleigh, et als, and contains, exclusive of Public Lot, nine thousand six hundred ninety-six acres, more or less	• One hundred one dollars and eighty-one cents	101 81	JSE—No. 67
T. NO. 6, R. 17, W. E. L. S., part of, being a tract of laud lying in the northeast part of the south half of said township, accord- ing to a survey and plan of said township made and returned to the Land Office of the State of Maine by Daniel Barker, in 1862. Said tract is reputed to be owned by the Great Northern Paper Co., and contains one thousand five hundred forty-five acres, more or less	Sixteen dollars and twenty-two cents	16 22	76.
T. NO. 7, R. 17, W. E. L. S., in common and undivided, according to a survey and plan of said township made and returned to the Land Office of the State of Maine by Isaac S. Small, et al. in 1850. Said township is reputed to be owned by the H. E. Prentiss estate, et als, and contains, exclusive of Public Lot. twenty-two thousand eight hundred sixty-six acres, more or less	Two hundred seventy-four dollars and forty cents	2 74 <u>4</u> 9	

			·	
•	NO. 8, 18, 17, W. E. L. S., according to a survey and plan of said township made and returned to the Land Office of the State of Maine by Isaac S. Small, et al, in 1850. Said township is re- puted to be owned by the estate of George and heirs of 1. Stet- son and contains, exclusive of Public Lot, twenty-one thousand one hundred sixty-five acres, more or less	One hundred ninety dollars and forty-eight cents	190 48	
•	NO. 9, R. 17, W. E. L. S., in common and undivided, according to a survey and plan of said township made and returned to the Land Office of the State of Maine by Isaac S. Small, et al, in 1850. Said township is reputed to be owned by the H. F. Eaton estate, et als, and contains, exclusive of Public Lot, twenty-three thousand two hundred ninety-six acres, more or less	One hundred ninety-two dollars and twenty cents	192 20	
	NO. 10, R. 17, W. E. L. S., (Big 10), part of, being the entire town- ship, with the exception of a tract of land three miles square in the southeast corner of said township, as surveyed and set off from said township by W. D. Dana, in 1863, and recorded in the State of Maine Land Office. Said township, with the exception noted, was surveyed and a plan of same returned to the Land Office of the State of Maine by Isaac S. Small, et al. in 1850, and contains, with the exception noted, and exclusive of Public Lot, twenty-six thousand five hundred ninety-six acres, more or less	Two hundred ninetcen dollars and forty-five cents	219 45	HOUSE—No.
e.	NO. 10, R. 17, W. E. L. S., (Big 10), part of, being a tract of land known as the Waterville College Grant, three miles square in the southeast corner of said township, according to a survey and plan of said tract made and returned to the Laud Office of the State of Maine by W. D. Dana, in 1863. Said tract is reputed to be owned by Rosalie Wateruan and contains five thousand seven hundred sixty acres, more or less	Fifty-one dollars and eighty-five cents	51 85	No. 676.
r.	NO. 4, R. 18, W. E. L. S., (Constock), according to a survey and plan of said township made and returned to the Land Office of the State of Maine by Zebulon Bradley, et al, in 1833. Said township is reputed to be owned by the Great Northern Paper Co., and contains, exclusive of Public Lot, twenty-six thousand three hundred seventy-nine acres, more or less	Three hundred sixteen dollars and fifty-five cents	316 55	· ·
				27

Townships.	Tax.	
T. NO. 5, R. 18, W. E. L. S., according to a survey and plan of said township made and returned to the Land Office of the State of Maine by Isaac S. Small, et al, in 1850. Said township is re- puted to be owned by the Great Northern Paper Co., and con- tains, exclusive of Public Lot, twenty-one thousand three hun- dred fifty-five acres, more or less.	Two hundred eight dollars and twenty-four cents	208 24
C. NO. 6, R. 18, W. E. L. S., in common and undivided, according to a survey and plan of said township made and returned to the Land Office of the State of Maine by Isaac S. Small, et al, in 1850. Said township is reputed to be owned by Charles W. Mullen, et als, and contains, exclusive of Public Lot, twenty- two thoasand six hundred ninety-one acres, more or less	Two hundred thirty-eight dollars and thirty cents	238 30
T. NO. 7, R. 18, W. E. L. S., in common and undivided, according to a survey and plan of said township made and returned to the Land Office of the State of Maine by Isaac S. Small, in 1850. Said township is reputed to be owned by James Adams, et als, and contains, exclusive of Public Lot, twenty-three thousand three lundred forty-three acrees, more or less	Two hundred twenty-seven dollars and sixty cents	227 60
P. NO. 8, R. 18, W. E. L. S., in common and undivided, according to a survey and plan of said township made and returned to the Land Office of the State of Maine by Isaac S. Small, et al, in 1854. Said township is reputed to be owned by the American Realty Co., et al, and contains, exclusive of Public Lot, twenty- two thousand eight hundred eighty-three acres, more or less	One hundred eighty-eight dollars and seventy-eight cents	188 78
P. NO. 9, R. 18, W. E. L. S., in common and undivided, according to a survey and plan of said township made and returned to the Land Office of the State of Maine by Isaac S. Small, in 1850. Said township is reputed to be owned by the American Realty Co., et als, and contains, exclusive of Public Lot, fourteen thou- said nine hundred fifty-three acres, more or less	• One hundred twelve dollars and fifteen cents	112 15

T. NO. 5, R. 19, W. E. L. S., in common and undivided, according to a survey and plan of said township made and returned to the Land Office of the State of Maine by Isaac S. Small, in 1850 Said township is reputed to be owned by the Great Northern Paper Co., et als, and contains, exclusive of Public Lot, fifteer thousand nine hundred seventy-four acres, more or less		155 75	
T. NO. 6, R. 19, W. E. L. S., (Big 6), according to a survey and plan of said township made and returned to the Land Office of the State of Maine by Isaac S. Small, et al, in 1850. Said township is reputed to be owned by G. F. Underwood and contains, ex clusive of Public Lot, twenty-five thousand eight hundred sev- enty-nine acres, more or less.		232 91	
T. NO. 7, R. 19, W. E. L. S., according to a survey and plan of said township made and returned to the Land Office of the State of Maine by 'saac S. Small, in 1850. Said township is reputed to be owned by the S. H. Blake estate and contains, exclusive of Public Lot, twenty-three thousand one hundred ninety-five acress more or less		208-75	HOUSE-
T. NO. 8, R. 19, W. E. L. S., in common and undivided, according to a survey and plan of said township made and returned to the Land Office of the State of Maine by Isaac S. Small, et al. in 1850. Said township is reputed to be owned by S. R. Prentiss, et als, and contains, exclusive of Public Lot, ten thousand two hundred ninety-three acres, more or less		92-6 4	-No. 676
T. NO. 5, R. 20, W. E. L. S., according to a survey and plan of said township made and returned to the Land Office of the State of Maine by Isaac S. Small, in 1850. Said township is reputed to be owned by the Great Northern Paper Co., and contains, ex- clusive of Public Lot, twenty thousand nine hundred sixty acres, more or less		188 64	
Total	Twenty-one thousand five hundred seventy-one dollars and six cents	\$21,571 06	

275

.

.

Townships.	Tax.	
No. 2, R. 3, B. K. P., E. K. R.	Six dollars and ninety cents	\$6 90
No. 2, R. 4, B. K. P., E. K. R	Ten dollars and fifteen cents	10 15
No. 1, R. 5, B. K. P., E. K. R.	Sixteen dollars and sixty cents	16 60
No. 2, R. 5, B. K. P., E. K. R.	Thirteen dollars	13 00
Jo. 1, R. 6, B. K. P., E. K. R.	Six dollars and forty cents	6 40
No. 2, R. 3, B. K. P., W. K. R	Eight dollars and sixty-seven cents	8 67
Jo. 1, R. 4, B. K. P., W. K. R.	Ten dollars and sixty cents	10 60
No. 2, R. 4, B. K. P., W. K. R	Eight dollars and sixty-six cents	8 65
No. 3, R. 4, B. K. P., W. K. R.	Nine dollars and forty-two cents	942
No. 2, R. 5, B. K. P., W. K. R.	Nine dollars and thirty-six cents	9 36
No. 3, R. 5, B. K. P., W. K. R	Seventcen dollars and twenty-eight cents	17 28
No. 4, R. 5, B. K. P., W. K. R.	Six dollars and fifty cents	6 50
Jo. 1, R. 6, B. K. P., W. K. R.	Seven dollars and sixty-five cents	7 65
No. 2, R. 6, B. K. P., W. K. R	Eleven dollars and fifty-five cents	11 55
No. 3, R. 6, B. K. P., W. K. R.	Twelve dollars and twenty-five cents	12 25
No. 4, R. 6, B. K. P., W. K. R	Seven dollars and twenty-two cents	7 22
No. 5, R. 6, B. K. P., W. K. R.	Ten dollars and twelve cents	10 12
No. 1, R. 7, B. K. P., W. K. R.	Seven dollars and twenty-two cents	7 22

SOMERSET COUNTY PUBLIC LANDS.

276

HOUSE-No. 676.

No. 2, R. 7, B. K. P., W. K. R.	Eleven dollars and fifty-seven cents	11 57
No. 3, R. 7, B. K. P., W. K. R.	Thirteen dollars	13 00
No. 4, R. 7, B. K. P., W. K. R.	Six dollars and sixty-five cents	6 65
No. 5, R. 7, B. K. P., W. K. R.	Four dollars and ninety-five cents	4 95
No. 6, R. 7, B. K. P., W. K. R.	Eight dollars and sixty-seven cents	8 67
No. 1, R. 1, N. B. K. P	Seven dollars and eighteen cents	7 18
No. 1, R. 1, N. B. K. P., Rockwood Strip	Two dollars and seventy two cents	2 72
No. 2, R. 1, N. B. K. P., Rockwood Strip	Three dollars and ninety-five cents	3 95
No. 2, R. 1, N. B. K. P.	Twenty-one dollars and thirty-eight cents	21 38
No. 3, R. 1, N. B. K. P	Fourteen dollars and twenty-seven cents.	14 27
No. 5, R. 1, N. B. K. P	Eighteen dollars and seventy-five cents	18 75
No. 6, R. 1, N. B. K. P	Nine dollars	9 00
No. 1, R. 2, N. B. K. P	Thirteen dollars and fifty-two cents	13 52
No. 2, R. 2, N. B. K. P	Ten dollars and fifty cents	10 50
No. 3, R. 2, N. B. K. P	Twenty dollars and eighteen cents.	20 18
No. 6, R. 2, N. B. K. P	Ten dollars and fifty cents	10-50
Little W, R. 3, N. B. K. P	Three dollars and forty cents	3 40
Big W, R. 3, N. B. K. P	Six dollars and fifty cents	6.50
No. 1, R. 3, N. B. K. P	Seven dollars and twenty-one cents.	7 21
No. 2, R. 3, N. B. K. P	Eight dollars and sixty-five cents	8 65
No. 3, R. 3, N. B. K. P	Ten dollars and eighty cents	10 80
No. 4, R. 3, N. B. K. P	Nine dollars	9 00

-

Townships.	Tax.	
No. 5, R. 3, N. B. K. P	Thirteen dollars	13 00
eboomook, R. 4, N. B. K. P	Seven dollars and twenty cents	7 20
Io. 1, R. 4, N. B. K. P	Ten dollars and ten cents	10 10
No. 2, R. 4, N. B. K. P	Ten dollars and ten cents	10 10
Io. 3, R. 4, N. B. K. P	Eleven dollars and fifty-five cents	11 55
To. 4, R. 4, N. B. K. P	Seven dollars and five cents	7 05
Ko. 5, R. 4, N. B. K. P	Two dollars and eighty-two cents	2 82
Vo. 3, R. 5, N. B. K. P	Ten dollars and fifty-two cents	10 52
o. 4, R. 5, N. B. K. P	Twelve dollars and sixty-five cents	12 65
o. 4, R. 16, W. E. L. S	Six dollars and sixty-seven cents	6 67
0. 5, R. 16, W. E. L. S.	Eight dollars and twenty-eight cents	8 28
o. 6, R. 16, W. E. L. S.	Eight dollars and twenty-eight cents	8 28
o. 7, R. 16, W. E. L. S	Seven dollars and fifty-two cents	7 52
o. 8, R. 16, W. E. L. S	Seven dollars and fifty-two cents	7 52
o. 9, R. 16, W. E. L. S	Seven dollars and fifty-two cents	
o. 10, R. 16, W. E. L. S.	Seven dollars and fifty-two cents	7 52
o. 4, R. 17, W. E. L. S.	Ten dollars and fifty-five cents	10 55
o. 5, R. 17, W. E. L. S.	Nine dollars	9 00

SOMERSET COUNTY PUBLIC LANDS-Concluded.

•

No. 6, R. 17, W. E. L. S.	Eight dollars and twenty-eight cents	8 28
No. 7, R. 17, W. E. L. S.	Ten dollars and fifty-two cents	10 52
No. 8, R. 17, W. E. L. S.	Seven dollars and fifty-two cents	7 52
No. 9, R. 17, W. E. L. S.	Six dollars and seventy-seven cents	6 77
No. 10, R. 17, W. E. L. S	Six dollars and seventy-seven cents	6 77
No. 4, R. 18, W. E. L. S.	Ten dollars and fifty-two cents	10 52
No. 5, R. 18, W. E. L. S	Eight dollars and twenty-five cents	8 25
No. 6, R. 18, W. E. L. S.	Nine dollars and two cents	9 03
No. 7, R. 18, W. E. L. S.	Eight dollars and twenty-eight cents	8 2 8
No. 8, R. 18, W. E. L. S.	Six dollars and seventy-eight cents	6 78
No. 9, R. 18, W. E. L. S.	Four dollars and eighteen cents	4 18
No. 5, R. 19, W. E. L. S.	Six dollars and ten cents	6 10
No. 6, R. 19, W. E. L. S.	Seven dollars and fifty-two cents	7 52
No. 7, R. 19, W. E. L. S	Seven dollars and fifty-two cents	7 52
No. 8, R. 19, W. E. L. S.	Three dollars and seventy-seven cents	3 77
No. 5, R. 20, W. E. L. S.	Seven dollars and twenty-two cents	7 22
Total	Six hundred seventy-eight dollars and eighty-seven cents	\$678 8 7

•

Towns.	Tax.	
BelfastBelmont	Eight thousand three hundred seventy-four dollars and twenty cents	\$8,374 20 307 87
Brooks	Eight hundred fourteen dollars and seventy-seven cuts	814 77
Burnham	Six hundred ninety-six dollars and seventy-one cents	696 71
Frankfort	Eight hundred ninety-five dollars and twenty-four cents	895 24
Freedom	Four hundred ninety-seven dollars and forty-seven cents	497 47
Islesborough	Two thousand seven hundred forty-one dollars and forty- nine cents Four hundred thirty-one dollars and twenty-seven cents	2,741 49 431 27
Knox	Five hundred seventy-three dollars and fifteen cents	573 15
Liberty	Six hundred fifteen dollars and ninety cents	615 90
Lincolnville	Nine hundred twenty-six dollars and seventy-two cents	926 72
Monroe	Eight hundred fifty-seven dollars and eighty cents	857 80
Montville	Nine hundred twenty dollars	920 00
Morrill	Three hundred sixty-nine dollars and ninety-one cents	369 91
Northport	Nine hundred ninety-five dollars and ninety-two cents	995 92
Palermo	Six hundred thirty-three dollars and six cents	633-06
Prospect	Five hundred twenty dollars and forty-eight cents	520 48
Searsport	Two thousand ninety-two dollars and fifty-three cents	2 ,092 53

WALDO COUNTY.

.

Searsmont	Nine hundred ninety dollars and eighty-seven cents	990 87
Stockton Springs	One thousand four hundred thirty-four dollars and sev- enty-one cents	1,434 71
Swanville	Four hundred fifty-seven dollars and two cents	457 02
Thorndike	Six hundred forty-three dollars and forty-two cents	643 42
Troy	Eight hundred fifteen dollars and thirty-three cents	815 33
Unity	One thousand nine dollars and seventy-six cents	1,009 76
Waldo	Four hundred thirty-four dollars and fifty cents	434 50
Winterport	One thousand six hundred ninety-six dollars and ninety- nine cents	1,6 96 99
Total	Thirty thousand seven hundred forty-seven dollars and nine cents	\$30,747 09

,

Towns. Tax. Addison Five hundred eighty-one dollars and thirteen cents_____ \$581 13 177 57 Alexander One hundred seventy-seven dollars and fifty-seven cents... Seven hundred one dollars and twenty-four cents_____ Baileyville _____ 701 24 Baring 315 39 Three hundred fifteen dollars and thirty-nine cents-----Beddington Ninety-three dollars and fourteen cents_____ 93 14 Brookton 192 - 53 One hundred ninety-two dollars and thirty-three cents. Seven thousand nine hundred eight dollars and forty-nine Calais 7.908 49 cents . One hundred sixty dollars and eighty cents_____ 160 80 Centerville Two hundred forty-two dollars and ninety-nine cents---242 99 Charlotte One thousand three hundred eighty-six dollars and thirty Cherryfield nine cents 1.386 39 Three hundred nineteen dollars and twenty-four cents 319 24 Columbia Four hundred fifteen dollars and five cents-----415 05 Columbia Falls 162 05 Cooper One hundred sixty-two dollars and five cents Crawford One hundred two dollars and thirty-two cents_____ 102 32 Cutler Two hundred sixty-six dollars and thirty cents..... 266 30 Danforth Seven hundred twenty-five dollars and sixty-one cents ... 725 61 65 39 Deblois Sixty-five dollars and thirty-nine cents..... · Dennysville Four hundred forty-nine dollars and forty-six cents 449 46

WASHINGTON COUNTY.

67

õ

East Machias	One thousand two hundred forty-nine dollars and one cent	1,249 01	
Eastport	Four thousand nine hundred eighty-seven dollars and		
Edmunds	seven cents Two hundred eighty dollars and thirty-one cents	$\begin{array}{c} 4,987 & 07 \\ 280 & 31 \end{array}$	
Forest City	Thirty-seven dollars and twenty cents	37 20	
Harrington	Seven hundred five dollars and fifteen cents	$705 \ 15$	
Jonesborough	Three hundred twenty-three dollars and twenty-one cents	32 3 2 1	
Jonesport	One thousand four hundred seventy-one dollars and nine		
Lubec	cents Two thousand six hundred seventy-six dollars and eighty-	1,471 09	Η
Machias	three cents Two thousand five hundred forty-eight dollars and twen-	2,676 83	Ō
Machiasport	ty-nine cents Five hundred fifty-one dollars and thirty-five cents	2,548 29	G
-		$551 \ 35$	SE
Marion	One hundred eleven dollars and six cents	111 06	
Marshfield	One hundred eighty-four dollars and forty-nine cents	$184 \ 49$	ż
Meddybemps	Eighty-nine dollars and sixty-eight cents	89 68	ō.
Milbridge	One thousand three hundred twenty-seven dollars and		67
Northfield	eighty-eight cents One hundred twenty-nine dollars and fifty-four cents	1,327 88 129 54	Ģ.
Pembroke	One thousand twenty-five dollars and fifty-eight cents	1,025 58	
Perry	Five hundred forty-nine dollars and ninety cents	549 90	
Princeton	Seven hundred seventy-seven dollars and fifty-three cents	777 53	
Robbinston	Four hundred forty-seven dollars and ninety-one cents	447 91	
Roque Bluffs	Ninety-three dollars and twenty cents	93 20	
Steuben	Five hundred forty-two dollars and forty-four cents	542 44	
Talmadge	One hundred seventy-seven dollars and forty-one cents	177 41	283

.

Towns.	Tax.	
Topsfield	Two hundred eighty-eight dollars and thirty cents	288 30
Trescott	One hundred seventy-nine dollars and thirty-one cents	1 7 9-31
Vanceboro	Four hundred eighty-four dollars and sixty-five cents	484 65
Waite	Seventy-four dollars and sixty-two cents	74 62
Wesley	One hundred thirty-nine dollars and forty-six cents	139 46
Whiting	Three hundred three dollars and forty-six cents-	3 0 3 46
Whitneyville	One hundred sixty-six dollars and four cents	166 04
Total	Thirty-six thousand one hundred eighty-six dollars and eighty-six cents	\$ 36, 186 8 6

WASHINGTON COUNTY-Concluded.

WASHINGTON COUNTY WILD LANDS.

Townships.	Tax.		
T. NO. 18, EAST DIVISION, part of, being the entire township with the exception of lots 120 and 122, according to a survey and plan of said township made by James Peters, in 1799, and recorded in the Washington County Registry of Deeds. Said township, with the exceptions noted, is reputed to be owned by J. T. Giles and contains, exclusive of Public Lot, twenty- one thousand seven hundred sixty acres, more or less	One hundred fourteen dollars and twenty-four cents	\$114 21	HOUSE
T. NO. 18, EAST DIVISION, part of, being lot 120, according to a survey and plan of said township made by H. R. Taylor, Said lot is reputed to be owned by the Fred Ellsmore estate and contains one hundred sixty acres, more or less	Eighty-four cents		Ê−−No.
T. NO. 18, EAST DIVISION, part of, being lot 122, according to a survey and plan of said township made by H. H. Taylor. Said lot is reputed to be owned by F. O. Ellsmore and contains one hundred sixty acres, more or less	Eighty-four cents	84	676.
F. NO. 19. EAST DIVISION, in common and undivided, according to a survey and plan of said township made and returned to the Land Office of the Commonwealth of Massachusetts by Rufus Putnam, in 1786. Said township is reputed to be owned by George F. Burrall, et als, and contains, exclusive of Public Lot, twenty-two thousand eighty acres, more or less	One bundred forty-nine dollars and four cents	149-01	
T. NO. 26, EAST DIVISION, in common and undivided, according to a survey and plan of said township made by H. R. Taylor. Said township is reputed to be owned by E. J. Murch, et als, and contains, exclusive of Public Lot, twenty-one thousand seven hundred sixty acres, more or less	One hundred ninety-five dollars and eighty-four cents	195 81	28

വ്

WASHINGTON COUNTY WILD LANDS-Continued.

.

.

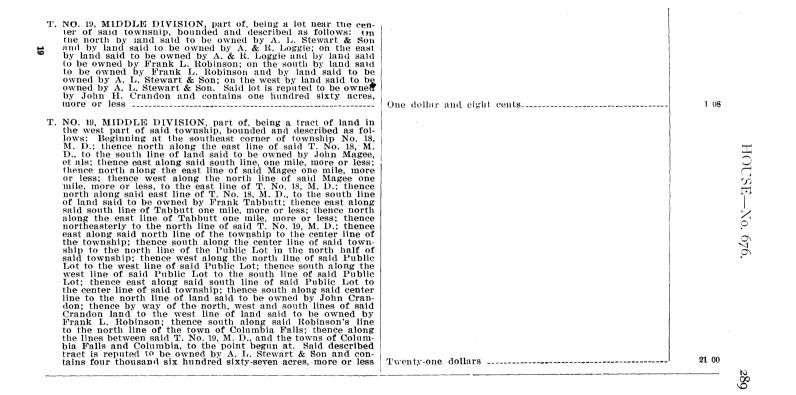
Townships.	Tax.		
T. NO. 27. EAST DIVISION, part of, in common and undivided, being lots 1, 2, 3, 4, 5, 6, 7, 8, 9, 10, 11, 12, 13, 14, 15, 16, 17, 18, 19, 20, 21, 22, 23, 24, 25, 26, 27, 28, 29, 30, 31, 32, 33, 34, 35, 36, 42, 43, 44 and 45, in the south part of said township, according to a sur- vey and plan of said township made by John Gardner and Addison Dodge, in 1835. Said lots are reputed to be owned by Mrs. E. B. Talbot, et al, and contain six thousand four hun- dred acres, more or less.	Sixty-seven dollars and twenty cents	67 20	
T. NO. 27, EAST DIVISION, part of, being lots 37, 38, 39, 40, 41, 46, 47, 48, 49, 50, 51, 52, 53, 54, 55, 56, 57, 58, 61, 62, 63, 64, 65, 66, 67, 68, 69, 70, 71, 72, 73, 74, 75, 76, 77, 78, 79, 80, 81, 82, 83, 88, 89, 90, and all the land lying between the north line of lots 89 and 90 and the shore of Big Lake; also lot 1 in the tier of lots lying west of Big Lake; and plan of said township made by John Gardner and Addison Dodge, in 1835. Said lots are reputed to be owned by H. F. Eaton & Sons and contain eight thousand four hundred forty acres, more or less.	Eighty-eight dollars and sixty-two cents	** 83 62	сэ <u>н</u> -мо. о/о.
T. NO. 27, EAST DIVISION, part of, being lots 2, 3, 4, 5 and 6, in the north part of said township and lying west of Big Lake, according to a survey and plan of said township made by John Gardner and Addison Dodge, in 1835. Said lots are reputed to be owned by Edward L. Pickard and contain three thousand eight hundred acres, more or less.	Thirty-nine dollars and ninety cents	3 9 90	
T. NO. 18, MIDDLE DIVISION, according to a survey and plan of said township made and returned to the Land Office of the Commonwealth of Massachusetts by Rufus Putnam, in 1786, Said township is reputed to be owned by Joseph A. Coffin and contains, exclusive of Public Lot, twenty-two thousand eighty acres, more or less	Ninety-nine dollars and thirty-six cents	99-36	

286

.

T. NO. 19, MIDDLE DIVISION, part of, being a strip of land in the southeast quarter of said township, bounded and described as follows: On the east by the west line of the town of Center- ville; on the north, west and south by land said to be owned by E. P. Grimes. Said strip is reputed to be owned by W. P. Magee and contains two hundred thirty-three acres, more or less	-	1 5 7	
T. NO. 19, MIDDLE DIVISION, part of, being a tract of land in eth southeast quarter of said township, bounded and described as follows: On the north by land said to be owned by A. & R. Loggie; on the east by the west line of the towns of Northfield and Centerville and by land said to be owned by W. P. Magee; on the south by the north line of Columbia Falls; on the west by land said to be owned by E. W. Bailey; by land said to be owned by Frank L. Robinson; and by kand said to be owned by Bailey & Curtis, Said tract is reputed to be owned by E. P. Grines and contains nine hundred twenty-seven acres, more or less		6 26	HOU
T. NO. 19, MIDDLE DIVISION, part of, being a tract of land in the southeast quarter of said township, bounded and described as follows: On the north, east and south by land said to be owned by E. P. Grimes; on the west by land said to be owned by Frank L. Robinson. Said tract is reputed to be owned by Bailey & Curtis and contains one hundred ninety acres, more or less		1 28	SENo. 67

Townships.	Tax.		
T. NO. 19, MIDDLE DIVISION, part of, being a tract of land in the southeast part of said township, bounded and described as follows: Beginning on the north line of Columbia Falls on the east line of land said to be owned by A. L. Stewart & Son; thence north along said Stewart's line to the south line of land said to be owned by John H. Crandon; thence east along the south line of Crandon to the east line of said Crandon; thence north along said east line to the Commissioner's line, so called, said line being the south line of land said to be owned by A. & R. Loggie; thence east along said south line to the west line of hand said to be owned by E. P. Grimes; thence south along the west line of said E. P. Grimes, Bailey & Curlis and E. F. Grimes, thence west along the north line of said Bailey and along the north line of A. W. Tabbutt to the east line of the to whe of Columbia Falls; thence west along said north line of the opt hales; neace north along gaid and the to the point begun at. Said described tract is re- puted to be owned by Frank L. Robinson and contains. exclu- sive of Public Lot, two thousand seven hundred thirty-two acres, more or less	Sixteen dollars and seventy-six cents	16 76	HOUSE—No. 676.
T. NO. 19, MIDDLE DIVISION, part of, being a lot in the south. ⁵ east quarter of said township, bounded and described as fol- lows: On the north by land said to be owned by Frank L. Robinson; on the east by land said to be owned by E. P. Grimes; on the south by the north line of the town of Colum- bia Falls; on the west by land said to be owned by A. W. Tab- butt. Said land is reputed to be owned by E. W. Bailey and contains one hundred sixty acres, more or less	One dollar and eight cents	1 08	



•

Townships.	Tax.		
r. NO. 19, MIDDLE DIVISION, part of, being a section of land about one mile square in the southwest quarter of said town ship, bounded and described as follows: On the north, east and south by land said to be owned by A. L. Stewart & Son; or the west by the east line of T. No. 18, Middle Division. Said described land is reputed to be owned by John Magee and con tains six hundred forty acres, more or less	Two dollars and eighty-eight cents	2 88	Ţ
T. NO. 19, MIDDLE DIVISION, part of, being a tract of land in the northwest quarter of said township, bounded and described as follows: On the north by the south line of T. No. 25, Middle Division; on the east and south by land said to be owned by A. L. Stewart & Son; on the west by the east line of T. No. 18 Middle Division. Said land is reputed to be owned by Frank P. Tabbutt and contains sixteen hundred acres, more or less.	Seven dollars and twenty cents	7 20	100SE-1
T. NO. 19, MIDDLE DIVISION, part of, being a tract of land in the northeast part of said township, bounded and described as follows: Beginning at the southeast corner of T. No. 25, M. D.: thence south along the west line of the town of Northfield to the north line of land said to be owned by E. P. Grimes; thence west along the north line of land said to be owned by said Grimes, and along the north line of land said to be owned by Frank L. Robinson to the east line of land said to be owned by John H. Crandon; thence north along the east line of said Crandon to the north line of said Crandon; thence west along the north line of said Crandon to the center line of said town- ship; thence north along the center line of said town- ship; thence north along the center line of said township to the south line of the Public Lot that lies in the north half of said township; thence by way of the south, east and north line of the Public Lot to the center line of said township; thence north along the center line of said south line of T. No. 25, M. D.: thence east along said south line to the point begun at. Said described land is reputed to be owned by A. & R. Loggie and contains six thousand seven hundred sixty acres, more or less	Thirty dollars and forty-two cents	30 42	No. 676.

T. NO. 24, MIDDLE DIVISION, with the exception of the northwest quarters of sections 23 and 29 and t and southwest quarters of section 9, according to a plan of said township made by H. R. Taylor. Sa with the exceptions noted, is reputed to be owned Loggie and contains, exclusive of Public Lot, twen eight hundred acres, more or less.	he northeast 1 survey and 1d township, by A. & R. ty thousand
T. NO. 24, MIDDLE DIVISION, part of, being section township, the northwest quarters of sections 23 an northeast quarter of section 9 in said township, ac survey and plan of said township made by H. R. J described lots are reputed to be owned by E. I contain one thousand one hundred twenty acres,	d 29 and the cording to a Faylor. Said . White and
T. NO. 24, MIDDLE DIVISION, part of, being the sou ter of section 9 in said township, according to a plan of said township made by H. R. Taylor. Sa puted to be owned by the W. F. Jackson estate a one hundred sixty acres, more or less	survey and tid lot is re- und contains
T. NO. 25, MIDDLE DIVISION, in common and undiv ing to a survey and plan of said township made by lor. Said township is reputed to be owned by Cha et als, and contains, exclusive of Public Lot, twen eight hundred acres, more or less.	ided, accord- y H. R. Tay- arles E. Oak, ity thousand
T. NO. 29. MIDDLE DIVISION, (Devereaux), in comm divided, according to a survey and plan of said toy and returned to the Land Office of the Commonwe sachusetts by Rufus Putnam, in 1786, Said townshi to be owned by G. R. Campbell & Co., et als, a exclusive of Public Lot, twenty-two thousand e more or less	mon and un- vnship made alth of Mas- ip is reputed nd contains, ighty acres.
T. NO. 30, MIDDLE DIVISION, part of, being section 8, 9, 10, 11, 12, 13, 14, south half of 15, south half of 21, north half of 22, 23, 24, 27, 28, 29, 30, 33, 34, 35 an ing to a survey and plan of said township made by lor. Said sections are reputed to be owned by Lumber Co., and contain seventeen thousand six hu more or less	16, 17, 18, 20, d 36, accord- y H. R. Tay- the Machias indred acres.

Townships.	Tax.		
T. NO. 30, MIDDLE DIVISION, part of, being sections 5 and 6 in said township, according to a survey and plan of said town- ship made by H. R. Taylor. Said sections are reputed to be owned by W. C. Holway and contain one thousand two hun- dred eighty acres, more or less.		8 64	
T. NO. 30, MIDDLE DIVISION, part of, in common and undivided, being sections 19 and 26, in said township, according to a sur- vey and plan of said township made by H. R. Taylor. Said sections are reputed to be owned by S. M. Holway, et al, and contain one thousand two hundred eighty acres, more or less	Ten dollars and fifty-six cents	10 56	TICCS
T. NO. 30, MIDDLE DIVISION, part of, being sections 25, 31 and 32, according to a survey and plan of said township made by H. R. Taylor. Said sections are reputed to be owned by the lgnatius Sargent heirs and contain one thousand nine hundred twenty acres, more or less	Fifteen dollars and eighty-four cents	15 84	L-10.
T. NO. 31, MIDDLE DIVISION, part of, being the west half and the northeast quarter of said township, with the exception of the Day Block, so called, and the Bacon Block, so called, accord- ing to a survey and plan of said township made by H. R. Tay- lor. Said described land is reputed to be owned by the Machias Lumber Co., and contains, exclusive of Public Lot, sixteen thousand one hundred seventy-five acres, more or less	One hundred sixty-nine dollars and eighty-four cents	1 6 9 84	0/0.
T. NO. 31, MIDDLE DIVISION, part of, being the Day Block, so called, the same being a ticket lot in the Slocum Block, so called, bounded and described as follows: On the north, east and west sides by land said to be owned by the Machias Lum- ber Co.; on the south by the north line of the Read Block, so called, according to a survey and plan of said township made by H. R. Taylor. Said lot is reputed to be owned by Mrs.		1.40	
and west sides by land said to be owned by the Machias Lum- ber Co.; on the south by the north line of the Read Block, so called, according to a survey and plan of said township made	One dollar and sixty-eight cents	1	6 8

F. NO. 31, MIDDLE DIVISION, part of, being the Bacon lot, so called, lying on both sides of Block's road, in the southwest quarter of said township, and bounded and described as fol- lows: On the north, east and south by land said to be owned by the Machias Lumber CO.; on the west by the east line of T. No. 30, Middle Division, according to a survey and plan of said township made by H. R. Taylor. Said lot is reputed to be owned by W. C. Holway, et als, and contains three hundred five acres, more or less.	Three dollars and twenty cents	3 20	
P. NO. 31, MIDDLE DIVISION, part of, being the southeast quar- ter of said township, with the exception of the Lyman Block, so called, according to a survey and plan of said township made by H. R. Taylor. Said described land is reputed to be owned, in common and undivided, by E. B. & D. A. Curtis and contains five thousand one hundred twenty acres, more or less	Thirty-eight dollars and forty cents	38 40	H
F. NO. 31, MIDDLE DIVISION, part of, being the Lyman Block, so called, according to a survey and plan of said township made by H. R. Taylor. Said described block is reputed to be owned by Bailey & Curtis, in common and undivided, and contains three hundred twenty acres, more or less	Two dollars and forty cents	2 40	OUSE-
C. NO. 36, MIDDLE DIVISION, in common and undivided, accord- ing to a survey and plan of said township made and returned to the Land Office of the Commonwealth of Massachusetts by Rufus Putnam, in 1786. Said township is reputed to be owned by the Machias Lumber Co., et al, and contains, exclusive of Public Lot, twenty-two thousand eighty acres, more or less	Two hundred ninety-eight dollars and eight cents	298 08	-No. 676.
T. NO. 37, MIDDLE DIVISION, in common and undivided, according to a survey and plan of said township made and returned to the Land Office of the Commonwealth of Massachusetts in 1786. Said township is reputed to be owned by the Machias Lumber Co., and contains, exclusive of Public Lot, twenty-two thousand eighty acres, more or less.	Two hundred thirty-one dollars and eighty-four cents	235 08 231 84	

Townships.	Tax		
T. NO. 42, MIDDLE DIVISION, according to a survey and plan of said township made and returned to the Land Office of the Commonwealth of Massachusetts, in 1786. Said township is reputed to be owned by Cornelius Sullivan, et als, and con- tains, exclusive of Public Lot, twenty-two thousand eighty acres, more or less	Three hundred thirty-one dollars and twenty cents	331 20	TT
T. NO. 43, MIDDLE DIVISION, part of, being the east half of said township, according to a survey and plan of said township made by H. R. Taylor. Said east half is reputed to be owned by H. F. Eaton & Sons and contains, exclusive of Public Lot, ten thousand eight hundred eighty acres, more or less	One hundred thirty dollars and fifty-six cents	130 56	
T. NO. 43, MIDDLE DIVISION, part of, being the west half of said township, according to a survey and plan of said township made by H. R. Taylor. Said west half is reputed to be owned by the Machias Lumber Co., and contains, exclusive of Public Lot, eleven thousand two hundred acres, more or less	One hundred seventeen dollars and sixty cents	117 60	140. 070.
T. NO. 5, NORTH DIVISION, part of, being sections 13, 14, 15, 16, 17, 18, 19, 20, 21, 22, 23, 24, 25, 26, south half of 27, south half of 28, 29 and 30 in the north half of said township, according to a survey and plan of said township made by H. R. Taylor, Said sections are reputed to be owned by H. F. Eaton & Sons and contain seven thousand acres, more or less	Sixty-eight dollars and twenty-five cents	68 25	•
T. NO. 5, NORTH DIVISION, part of, being sections 1, 2, 3, north half of section 4, 5, 6, 7, 8, 9, 10, 11, 12, 13, 14, 15, 16, 17 and 18, in the south half of said township, according to a survey and plan of said township made by H. R. Taylor. Said sections are reputed to be owned by the St. Croix Paper Co., and contain eleven thousand twenty acres, more or less	One hundred seven dollars and forty-five cents	107 45	

•

T. NO. 6. NORTH DIVISION, part of, being the entire township with the exception of lots 43, 44, 47, 57, 58, 59, 60, 64, 65, 66, 67 and 68, according to a survey and plan of said township made by H. R. Taylor. Said township, with the exceptions noted, is reputed to be owned by H. F. Eaton & Sons and contains, ex- clusive of Public Lot, sixteen thousand four hundred twenty- nine acres, more or less	One hundred seventy-two dollars and fifty-one cents	172 51	
T. NO. 6, NORTH DIVISION, part of, being lots 43, 44, 47, 57, 58, 59, 60, 64, 65, 66, 67 and 68, according to a survey and plan of said township made by H. R. Taylor. Said lots are reputed to be owned by James Murchie Sons Co., and contain three thousand eight hundred forty acres, more or less	Forty dollars and thirty-two cents	40 32	
STRIP NORTH OF T. NO. 6, NORTH DIVISION, part of, in common and undivided, being that part of said strip lying northerly and easterly of Grand Lake, according to a survey and plan of said strip made by H. R. Taylor. Said described land is reputed to be owned by J. P. & Charles P. Webber and contains two thousand five hundred forty acres, more or less	Twenty-six dollars and sixty-seven cents	26 67	HOUSE
STRIP NORTH OF T. NO. 6, NORTH DIVISION, part of, being that part of said strip lying west of Grand Lake, according to a survey and plan of said township made by H. R. Taylor. Said described land is reputed to be owned by James Murchie Sons Co., and contains two thousand five hundred acres, more or less	Twenty-six dollars and twenty-five cents	26 25	E-No. 67
STR1P NORTH OF T. NO. 5, NORTH DIVISION, part of, being sections 5, 6, 11, 12 and the east half of sections 4 and 10 in said strip, according to a survey and plan of said strip made by H. R. Taylor. Said sections are reputed to be owned by James Murchie & Sons Co., and contain one thousand eight hundred			76.
	Seventeen dollars and sixty-four cents	17 64	

•

Townships.	Тах.		
STRIP NORTH OF T. NO. 5, NORTH DIVISION, part of, being sections 1, 2, 3, 7, 8, 9, and the west half of sections 4 and 10, according to a survey and plan of said township made by H. R. Taylor. Said sections are reputed to be owned by H. F. Eaton & Sons and contain two thousand six hundred twenty-six acres, more or less	Twenty-five dollars and sixty-one cents	25 61	
T. NO. 1, R. 1, TITCOMB'S SURVEY. (Fowler), part of, being sec- tions 2, 3, 4, 5, 6, 7, and that part of section 1 not included in the Public Lot, in the seventh range of lots in said township; sections 2, 3, 5, 6 and 7 in the sixth range of lots in said town- ship; also section 4 in said sixth range of lots in said town- ship, excepting therefrom 178 acres in the southwest part of said section, said to be owned by Benj. Young estate and W. H. McAllister; sections 1, 2, 5 and 6 in the fifth range of lots in said township; sections 1, 2, 3 and 4 in the third range of lots in said township, according to a survey and plan of said township made by R. V. Hayden, in 1835, and recorded in the Washington County Registry of Deeds. Said lots are reputed to be owned by the St. Croix Paper Co., and contain thirteen thousand eight hundred twenty-six acres, more or less	Eighty-two dollars and ninety-six cents	82 96	HOUSE—No. 676.
T. NO. 1, R. 1, TITCOMB'S SURVEY, (Fowler), part of, in common and undivided, being sections 1 and 2 in the first range of lots in said township; lots 1, 2 and 3 in the second range of lots in said township; section 3 in the fifth range of lots in said township; section 3 in the fifth range of lots in said township; part of section 4 in the sixth range of lots in said township, being 178 acres in the southwest part of said section, according to a survey and plan of said township made by R. V. Hayden, in 1835, and recorded in the Washington County Registry of Deeds. Said lots are reputed to be owned by the Benjamin Young estate, et al, and contain two thousand three hundred six acres, more or less	Thirteen dollars and eighty-four cents	13 84	

t 1 1	NO. 1, R. 1, TITCOMB'S SURVEY, (Fowler), part of, being sec- tion 4 in the fifth range of lots in said township, according to a survey and plan of said township made by R. V. Hayden, n 1835, and recorded in the Washington County Registry of Deeds. Said section contains six hundred forty acres, more or less	Three dollars and eighty-four cents	3 84	
	AND LAKE STREAM PLANTATION, (formerly T. No. 3, R. 1, Fitcomb's Survey). Said plantation contains twenty-nine thou- sand seven hundred seventy acres, more or less	Three hundred twelve dollars and fifty-nine cents	312 59	
	NO. 1, R. 2, TITCOMB'S SURVEY, (Dyer), in common and un- tivided, according to a survey and plan of said township made oy R. V. Hayden and recorded in the Washington County degistry of Deeds. Said township is reputed to be owned by he James Murchie Sons' Co., et als, and contains, exclusive of 'ublic Lot, twenty-two thousand forty acres, more or less	One hundred thirty-two dollars and twenty-four cents	132 24	НС
(MBERT LAKE PLANTATION, (formerly T. No. 1, R. 3, Tit- comb's Survey). Said plantation contains twenty-three thou- sand two hundred twenty-two acres, more or less	Two hundred forty-three dollars and eighty-three cents	243 83	JCSE
י ו נ	NO. 6, R. 1, N. B. P. P., according to a survey and plan of said cownship made by R. V. Hayden in 1830 and recorded in the Washington County Registry of Deeds. Said township is re- puted to be owned by H. F. Eaton & Sons and contains, ex- clusive of Public Lot, twenty-two thousand sixty acres, more or less	Two hundred sixty-four dollars and seventy-two cents	264 72	—No. 676
	NO. 7, R. 2, N. B. P. P., (Kossuth), according to a survey and plan of said township made and returned to the Land Office of the State of Maine by Hiram Rockwood, in 1830. Said town- ship contains, exclusive of Public Lot, twenty-eight thousand seven hundred sixty acres, more or less	Two hundred fifty-eight dollars and eighty-four cents	258 84	Ċ.
	NO. 8, R. 3, N. B. P. P., in common and undivided, according o a survey and plan of said township made by Silas Holman, et al, in 1822. Said township is reputed to be owned by the Thomas W. Baldwin estate, et als, and contains, exclusive of Public Lot, twenty-one thousand four hundred four acres, more or less	Two hundred forty dollars and eighty cents	240 80	

•

Υ.

Townships.	lax.		
T. NO. 10, R. 3, N. B. P. P., (Forest), part of, being a tract of land lying in the southerly and easterly part of said township, bounded and described as follows: Beginning at a point on the north line of T. No. 9, R. 2, N. B. P. P., about 175 rods east of the northwest corner of said T. No. 9, R. 2; thence running northerly 320 rods, more or less; thence easterly 1,265 rods, more or less; thence northwesterly 644 rods; thence northwesterly 644 rods; thence northerly 364 rods to the south line of the towns of Danforth; thence easterly along the south line of the towns of Danforth and Forest City to the west line of T. No. 11, R. 3, N. B. P. P.; thence by the west line of T. No. 11, R. 3, N. B. P. P.; thence of T. No. 9, R. 2, N. B. P. P.; thence along the northeast corner of T. No. 9, R. 2, N. B. P. P.; thence along the north line of the towns of beginning. Said described tract is reputed to be owned by H. F. Baton & Sons and contains, exclusive of Public Lots, eleven thousand six hundred nine acres, more or less.	Seventy-eight dollars and thirty-six cents	75 36	HOUSE-No. 676.
T. NO. 10, R. 3, N. B. P. P., part of, being a tract of land lying northeasterly of the Maine Central Railroad, bounded and de- scribed as follows: Beginning at the northeast corner of the town of Brookton; thence south along the east line of Brook- ton to the Maine Central Railroad; thence southeasterly along the line of the said railroad about six miles to the west line of land sai dto be owned by H. F. Eaton & Sons, near Tomah Station, on said railroad; thence north 30 rods, more or less; thence northwesterly 644 rods; thence north 364 rods to the south line of the town of Danforth; thence west along the south line of said down of Danforth; thence north 364 rods to the south line of said town of Danforth; thence north accepting from said description the E. S. Henderson Farm, so called, on the Forest City road. Said described land is reputed to be owned by C. H. Eaton and contains, exclusive of the Public Lots, six thousand seven hundred forty acres, more or less	Forty-five dollars and fifty cents	45 50	<u>,</u>

.

T. NO. 10, R. 3, N. B. P. P., part of, being a tract of land lying		
southwesterly of the Maine Central railroad, bounded and de scribed as follows: Beginning at the northwest corner of T No. 9, R. 2, N. B. P. P., thence east along the north line of said town 175 rods, more or less; thence north 320 rods; thence easterly 1,265 rods, more or less; thence north 10 rods; more or less, to the line of the Maine Central railroad; thence north westerly along the line of said railroad about six miles to the east line of the town of Brookton; thence south along the east line of said Brookton, to the point begun at. Said described land is reputed to be owned by L. O. Dudley and contains, exclusive of the Public Lot, six thousand five hundred thirty- seven acres, more or less	44 11	
T. NO. 10, R. S. N. B. P. P., part of, being a farm lying on the southeasterly side of the Forest City road, in said township and southwest of and near the east branch of Tomah stream. Said farm is reputed to be owned by E. S. Henderson and con- tains fifty acres, more or less	34	HOUSE
T. NO. 11, R. 3, N. B. P. P., part of, bounded and described as follows: Beginning at the northwest corner of T. No. 1, R. 3, T. S.; thence north along the east line of T. No. 10, R. 3, N. B. P. P., to the boundary line between the State of Maine and the Province of New Brunswick; thence southeasterly along the said boundary line to the northwest line of the town of Vanceboro; thence southwesterly along the northwest line of said Vanceboro to the north line of T. No. 1, R. 3, T. S.; thence westerly along said north line of T. No. 1, R. 3, T. S.; then point begun at, excepting four lots of land in the southeast part of said township said to be owned by the St. Croix Paper Co., (two tracts); Andrew Grass and Charles F. Keefe. Said contains, exclusive of Public Lot, seven thousand four hundred fifty acres, more or less	50 23	Ē—No. 676.
T. NO. 11, R. 3, N. B. P. P., part of, being a lot of land in the south part of said township, bounded and described as follows: On the south by the north line of T. No. 1, R. 3, T. S.; on the west and north by land of Irving R. Todd; on the east by Lambert Lake. Said lot is reputed to be owned by the St. Croix Paper Co., and contains two hundred acres, more or less	1 35	N
		295

Š

Townships.	Tax.		
T. NO. 11, R. 3, N. B. P. P., part of, being a lot of land in the southeast part of said township, bounded and described as fol- lows: On the north, east and south by land said to be owned by Irving R. Todd; on the west by the shore of Lambert Lake. Said lot is reputed to be owned by Andrew Grass and contains one hundred acres, more or less	Sixty-eight cents	68	HOUSE
T. NO. 11, R. 3, N. B. P. P., part of, being a lot of land in the southeast part of said township, lying northeast and adjacent to a lot said to be owned by Andrew Grass, bounded and de- scribed as follows: On the north, east, south and west by land said to be owned by Irving R. Todd. Said lot is reputed to be owned by the St. Croix Paper Co., and contains one hundred acres, more or less	Sixty-eight cents	68	ENo. 676.
T. NO. 11, R. 3, N. B. P. P., part of, being a lot of land in the southeast part of said township, lying east of a lot of land said to be owned by Andrew Grass and bounded and described as follows: On the north, east, south and west by land said to be owned by Irving R. Todd. Said lot is reputed to be owned by Charles F. Keefe and contains one hundred fifty acres, more or less	One dollar	1 00	
T. NO. 8, R. 4, N. B. P. P., in common and undivided, according to a survey and plan of said township made and returned to the Land Office of the State of Maine by Silas Holman, et al, in 1822. Said township is reputed to be owned by the estate of George and heirs of I. Stetson, et als, and contains, exclusive of Public Lot, fourteen thousand six hundred sixty-seven acres, more or less	One hundred ten dollars	110 00	

INDIAN TOWNSHIP, part of, being a strip of land in the east part of said township one mile in width, bounded and described as follows: On the north by the south line of the town of Waite; on the east by the west line of T. No. 1, R. 1, Titcomb's Survey; on the south by the St. Croix river; on the west by the east line of sections 30, 23, 13, 11 and 5, in said township, according to a survey and plan of said township made by John Gardner, in 1854, and recorded in the Washington County Registry of Deeds. Said described land is reputed to be owned by H. F. Eaton & Sons and contains three thousand two hun- dred acres, more or less	Thirty-three dollars and sixty cents	33 60	
INDIAN TOWNSHIP, part of, being lot 1 of the settlers' lots, said township, according to a survey and plan of said lots made and returned to the Land Office of the State of Maine by W. D. Dana, in 1836. Said lot contains one hundred eighteen acres, more or less	One dollar and twenty-four cents	1 24	НО
INDIAN TOWNSHIP, part of, being lot 2 of the settlers' lots in said township, according to a survey and plan of said lots made and returned to the Land Office of the State of Maine by W. D. Dana, in 1836. Said lot contains one hundred sixty acres, more or less	One dollar and sixty-eight cents	1 68	HOUSE-N
1NDIAN TOWNSHIP, part of, being lot 9 of the settlers' lots in said township, according to a survey and plan of said lots made and returned to the Land Office of the State of Maine by W. D. Dana, in 1836. Said lot contains one hundred thirty- nine acres, more or less-	One dollar and forty-six cents	1 46	Vo. 676.
INDIAN TOWNSHIP, part of, being lot 15 of the settlers' lots in said township, according to a survey and plan of said lots made and returned to the Land Office of the State of Maine by W. D. Dana, in 1836. Said lot contains one hundred eighty- six acres, more or less	One dollar and ninety-five cents	1 9 5	
INDIAN TOWNSHIP, part of, being lot 21 of the settlers' lots in said township, according to a survey and plan of said lots made and returned to the Land Office of the State of Maine by W. D. Dana, in 1836. Said lot contains one hundred forty- one acres, more or less	One dollar and forty-eight cents	1 48	
) 		643

.

•

Townships.	Tax.		
INDIAN TOWNSHIP, part of, being lot 30 of the settlers' lots in said township, according to a survey and plan of said lots made and returned to the Land Office of the State of Maine by W. D. Dana, in 1836. Said lot contains one hundred forty- two acres, more or less	One dollar and forty-eight cents	. 1 48	
INDIAN TOWNSHIP, part of, being lot 32 of the settlers' lots in said township, according to a survey and plan of said lots made and returned to the Land Office of the State of Maine by W. D. Dana, in 1836, Said lot contains one hundred thirty- nine acres, more or less	One dollar and forty-six cents	1 46	HOUS
INDIAN TOWNSHIP, part of, being lot 34 of the settlers' lots in said township, according to a survey and plan of said lots made and returned to the Land Office of the State of Maine by W. D. Dana, in 1536. Said lot contains one hundred thirty- one acres, more or less.	One dollar and thirty-eight cents	1 38	SE-No.
INDIAN TOWNSHIP, part of, being lot 36 of the settlers' lots in said township, according to a survey and plan of said lots made and returned to the Land Office of the State of Maine by W. D. Dana, in 1836. Said lot contains one hundred thirty- five acres, more or less.	One dollar and forty-two cents	1 42	676.
INDIAN TOWNSHIP, part of, being lot 39 of the settlers' lots in said township, according to a survey and plan of said lots made and returned to the Land Office of the State of Maine by W. D. Dana, in 1836. Said lot contains one hundred eighty- five acres, more or less.	One dollar and ninety-four cents	1 94	
INDIAN TOWNSHIP, part of, being lot 41 of the settlers' lots in said township, according to a survey and plan of said lots made and returned to the Land Office of the State of Maine by W. D. Dana, in 1386. Said lot contains one hundred ninety- four acres, more or less-	Two dollars and four cents	2 04	

One dollar and sixty-eight cents	1 68
Two hundred eleven dollars and sixty-five cents	211 65
One hundred sixty-five dollars and sixty cents	165 6 0
One hundred sixty-five dollars and sixty cents	165 60
Five thousand seven hundred seventy-one dollars and eighty-two cents	\$5 ,7 71 8 2
	Two hundred eleven dollars and sixty-five cents One hundred sixty-five dollars and sixty cents One hundred sixty-five dollars and sixty cents Five thousand seven hundred seventy-one dollars and

.

WASHINGTON COUNTY PUBLIC LANDS.

Townships.	Tax.	
No. 19, East Division	Five dollars and four cents	\$5 0
No. 26, East Division	Seven dollars and twenty cents	
No. 5, North Division	Seven dollars and ninety-two cents	
No. 18, Middle Division	Two dollars and eighty-eight cents	
No. 19, Middle Division	Four dollars and thirty-two cents	4 3
No. 24, Middle Division	Four dollars and thirty-two cents	4 3
No. 25, Middle Division	Five dollars and four cents	5 0
No. 29, Middle Division	Six dollars and forty-eight cents	
No. 30, Middle Division	Six dollars and forty-eight cents	6 4
No. 31, Middle Division	Seven dollars and ninety-two cents	79
No. 1, R. 1, Titcomb Survey	Four dollars and thirty-two cents	4 3
No. 1, R. 2, Titcomb Survey	Four dollars and fifty cents	4 5
No. 6, R. 1, N. B. P. P.	Ten dollars and twenty-nine cents	10 2
No. 8, R. 3, N. B. P. P.	Nine dollars and thirty-six cents	
No. 8, R. 4, N. B. P. P	Five dollars and seventy-six cents	5 7
No. 10, R. 3, N. B. P. P.	Five dollars and four cents	5 0
No. 11, R. 3, N. B. P. P.	One dollar and sixty-nine cents	1 6
No. 18, East Division	Two dollars and fifty-five cents	

304

HOUSE-No. 676

No.	36,	Middle	Division	Eleven dollars and fifty-two cents	11 52
8 No.	37,	Middle	Division	Eight dollars and sixty-four cents	8 64
Nø.	42,	Middle	Division	Twelve dollars and ninety-six cents	12 死
No.	43,	Middle	Division	Nine dollars and thirty-six cents	9-36
	Tota	al		One hundred forty-three dollars and fifty-nine cents	\$14 3 59

.

. •

YORK COUNTY.

Towns.	Tax.	
Acton	Eight hundred eight dollars and forty cents	\$808 4 0
Alfred	Nine hundred ninety-nine dollars and seventy cents	999-70
Berwick	I woo browshift mile number sevency mye donars and for-	
Biddeford	ty-four contr	2,975 44
Buxton	and twonty three conta	24,14 7 23
Cornish	ninety-nine cents	2,328 99
Davton	One thousand one nundred seven dollars and seven cents	1,107 07
•	Six number anty-four dollars and seventy-three cents	654 73
Ellot	cants	1.667 05
Iollis	three cents	1,286 53
Cittery	Two thousand five hundred eighty-nine dollars and eighty cents	,
lennebunk	Six thousand eight hundred twenty-six dollars and fifty-	2,589 80
Kennebunkport	Four thousand four hundred eighty-six dollars and thir-	6,826 52
ebanon	ty-eight cents	4,486 38
.imington	two cents	1,192 42
imerick	Alle hundred fillety-live donars and seventy-live cents	$995 \ 75$
yman	cents	1,363 40
-	one chousand mity donars and sevency cents	1,050 70
Newfield	Six hundred seventy dollars and sixty-six cents	670 66

North Berwick	Two thousand two hundred thirty-nine dollars and fif- teen cents	2,239 15
Old Orehard	Three thousand two hundred fifty-seven dollars and sev- enty-five cents	3.257 75
Parsonsfield	One thousand three hundred fifty-two dollars and twenty cents	1,352 20
Saco	Twelve thousand one hundred eighteen dollars and sev- enty-three cents	12.118 73
Sanford	Ten thousand one hundred seventy-three dollars and fifty-eight cents	10,173 58
Shapleigh	Seven hundred twenty-nine dollars and sixty-nine cents	729 69
South Berwick	Three thousand seven hundred seventy-six dollars and thirty-six cents	3,776 36
Waterboro	One thousand ninety-eight dollars and seventy-six cents	1,098 76
Wells	Two thousand eight hundred fifty-six dollars and forty- five cents	2,856 45
York	Seven thousand four hundred ninety-nine dollars and twenty-one cents	7,499 21
Total	One hundred thousand two hundred fifty-two dollars and sixty-five cents	

, - ----

Counties.	Tax.	,
ndroscoggin		800.00
roostook	seventeen cents Eighty-five thousand one hundred fifty-four dollars and ninety-four cents	\$92,30 85,15
imberland		250,48
ranklin		34,55
incock	Fifty-nine thousand three hundred twenty-five dollars and sixty cents	59,32
nnebec	Ninety-seven thousand four hundred twenty-one dollars and thirty-one cents	97.4
0X	Forty-five thousand two hundred eleven dollars and six- ty-one cents	45.2
ieoln	Twenty-three thousand seven dollars and forty-nine cents	23,00
ford	Fifty-three thousand one hundred forty-six dollars and	53,14
nobseot	and ninety-three cents	123,0
cataquis	ninety-two cents	46,89
radahoe	seventy cents	35,1
nerset Ido	thirty-three cents	67,4
shington	nine cents	30,74
·k	ty-seven cents	42,1
	sixty-five cents	100,2
Total	One million one hundred eighty-six thousand one hun- dred eighty-one dollar sand three cents	¢1 198 1(

SUMMARY.

308

HOUSE-No. 676.

Sect. 2. The treasurer of this state shall, in the month of April, in the year of our Lord one thousand nine hundred and eight, send his warrant with a copy of this tax act, directed to the mayor and aldermen, selectmen or assessors of each city, town or plantation, taxed as aforesaid, requiring them respectively to assess, in dollars and cents, the sum so charged, according to the provisions of the law for the assessment of taxes and to add the amount of such tax to the amount of county and town taxes, to be by them assessed in each city, town and plantation or other place, respectively.

Sect. 3. The treasurer of state in his said warrant, shall require the said mayor and aldermen, selectmen or assessors, respectively, to pay or to issue their several warrant or warrants requiring the collectors of their several cities, towns and plantations, to collect and pay in to the treasurer of their respective cities, towns and plantations, the sum against said cities, towns and plantations, respectively, in this act contained, which said respective treasurer shall pay to the state treasurer on or before the first day of January, one thousand nine hundred and nine, and said mayor, selectmen and assessors, respectively, shall return a certificate of the names of such collectors, with the sums which each collector may be required to collect, to said state treasurer, sometime before the first day of December. in the year of our Lord one thousand nine hundred and eight.

Sect. 4. When the time for the payment of a state tax to the treasurer of state has expired, and it is unpaid, the treasurer of state shall give notice thereof to the municipal officers of any delinquent town, and unless such tax shall be paid within sixty days, the treasurer of state may issue his warrant to the sheriff of the county, requiring him to levy, by distress and sale, upon the real and personal property of any of the inhabitants of the town; and the sheriff or his deputy shall execute such warrants, observing the regulations provided for satisfying warrants against deficient collectors, as prescribed by chapter ten of the revised statutes.

Sect. 5. When any state tax assessed upon any city or town remains unpaid, such city or town is precluded from drawing from the state treasurer the school funds set apart for such city or town, so long as such tax remains unpaid.

Sect. 6. This act shall take effect when approved.