MAINE STATE LEGISLATURE

The following document is provided by the

LAW AND LEGISLATIVE DIGITAL LIBRARY

at the Maine State Law and Legislative Reference Library

http://legislature.maine.gov/lawlib



Reproduced from scanned originals with text recognition applied (searchable text may contain some errors and/or omissions)

ONE HUNDRED AND SEVENTH LEGISLATURE

Legislative Document

No. 2246

H. P. 2066 House of Representatives, February 23, 1976
Approved for Introduction by a Majority of the Committee on Reference
of Bills pursuant to Joint Order S. P. 635, as amended. Referred to Committee on Natural Resources. Sent up for concurrence and ordered printed.
EDWIN H. PERT, Clerk

Presented by Mr. Martin of Eagle Lake. Cosponsor: Mr. Palmer of Nobleboro.

STATE OF MAINE

IN THE YEAR OF OUR LORD NINETEEN HUNDRED SEVENTY-SIX

RESOLVE, Authorizing the Exchange of Certain Public Reserved Lands.

Director of Bureau of Public Lands; authorized to consummate exchange of public reserved lands. Resolved: That the Director of the Bureau of Public Lands is authorized to consummate exchange of the following public reserved lands:

Whereas J. M. Huber Corporation and the Director of the Bureau of Public Lands have entered into certain letter agreements dated February 12, 1976, hereinafter set forth as a part of this resolve which contemplate an exchange of public reserved lands; therefore

The Director of the Bureau of Public Lands is authorized to consummate the letter agreements hereinafter set forth as a part of this resolve, and any lands received by the State pursuant to said agreements shall be, for all purposes, public reserved lands of the State of Maine and shall be held by the State subject to the same terms and conditions as apply to other public reserved lands.

February 12, 1976

Lee M. Schepps, Director Bureau of Public Lands State of Maine Department of Conservation State Office Building Augusta, Maine 04330

Dear Lee:

Please accept this letter as an indication of intent on the part of J. M. Huber Corporation to consummate the gift to the State of Maine as detailed below.

Gift: The J. M. Huber Corporation will make a charitable donation to the State of Maine of the following:

1. Huber ownership of Bigelow Mountain in Wyman Township, approximately as depicted on plan atached hereto.

5,261 acres

2. Huber ownership (undivided) in Township 10, Range 4, approximately as depicted on plan attached hereto.

1,184 acres

3. A portion of Huber ownership (undivided) in Township 11, Range 4, approximately as depicted on plan attached hereto.

6,361 acres

4. Huber interest in Public Lot in Township 10, Range

44 acres

5. Huber interest in Public Lot in Township 11, Range 4.

500 acres

This gift is to be conveyed after legislative passage and signing of a Resolve by the Governor authorizing this agreement, but prior to March 15, 1976.

We will proceed at once with the preparation of the necessary documents.

Very truly yours,

J. M. HUBER CORPORATION

/s/ David C. Semonite

David C. Semonite Vice President

DCS:rg

Seen and Agreed to by STATE OF MAINE By /s/ Lee M. Schepps

> Lee M. Schepps Bureau of Public Lands

> > February 12, 1976

Lee M. Schepps, Director Bureau of Public Lands State of Maine Department of Conservation State Office Building Augusta, Maine 04330

Dear Lee:

Please accept this letter as an indication of intent on the part of J. M. Huber Corporation to consummate the trade with the State of Maine as detailed below.

Trade: J. M. Huber Corporation to the State of Maine:

1. Huber ownership (undivided) in Township 11 Range 4, approximately as depicted on plan attached hereto.

1,215 acres

State of Maine to J. M. Huber Corporation:

 State ownership in Public Lots in the Township listed on attachment.

12,152 acres

The State of Maine shall covenant not to sue or collect damages from J. M. Huber Corporation for an accounting for rents and profits based upon any claim the State may now have or ever had against Huber arising from their respective interests in the public reserved lands in the unorganized townships of the State, the State expressly reserving from its covenant the right to pursue any claim it may have against persons or entities other than Huber.

This trade transaction to be accomplished as soon as formal State authorization is finalized and effective.

Presuming that this agrees with your understanding and is acceptable, I would appreciate your signing and returning the enclosed duplicate.

We will proceed at once with the preparation of the necessary documents.

I believe the above arrangement is one that is very much in the interests of the State of Maine and of J. M. Huber Corporation. We do appreciate the interest and competence shown by you and the Bureau of Public Lands in bringing this to a successful conclusion.

Very truly yours,

J. M. HUBER CORPORATION

/s/ David C. Semonite

David C. Semonite Vice President

DCS: rg

Seen and Agreed to by

STATE OF MAINE

By: /s/ Lee M. Schepps

Lee M. Schepps Bureau of Public Lands

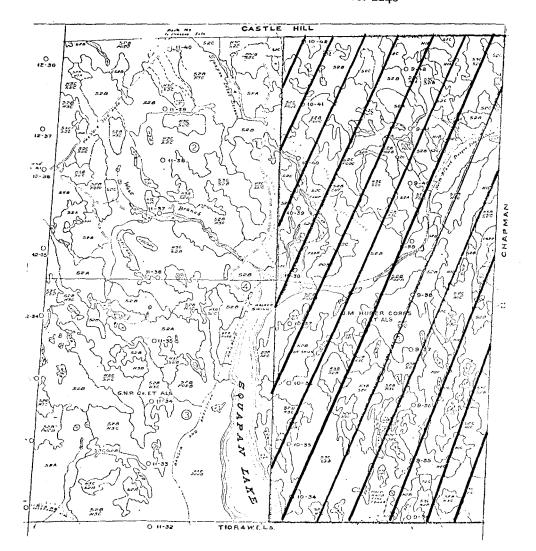
LIST OF PUBLIC LOTS TO BE CONVEYED TO THE J. M. HUBER CORPORATION

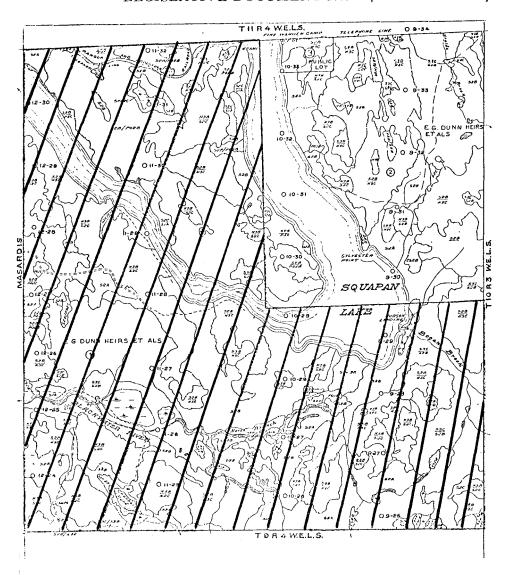
Township						
T4	R3,	BKPWKR (Wyman), Franklin County	463			
Т6	R6,	WELS, Penobscot County	240			
Т5	R7,	WELS, " "	240			
T6	R7,	WELS, " "	1,000			
T8	R7,	WELS, ""	1,090			
T 6	R8,	WELS, ""	500			
T7	R9,	WELS, Piscataquis County	1,000			
T7	R10,	WELS, " "	1,000			
T2	R5,	BKPEKR (Squaretown), Somerset County	480			
$T_{\rm I}$	R6,	BKPEKR (Indian Stream), " "	375			
T2	R7,	WELS (Soldiertown), Penobscot County	960			
T 7	R8,	WELS, Penobscot County	500*			
T9	R17,	WELS, Somerset County	1,000			
T9 .	R3,	WELS, Aroostook County	208*			
T12	R7,	WELS, ""	167			
T11	R8,	WELS " "	9			
T12	R9,	WELS " "	16			
T13	R10,	WELS " "	28			
T18	R10,	WELS " "	3			
T18	R11,	WELS " "	3			
T17	R12,	WELS " "	64			
T18	R12,	WELS " "	20			
T20	RII	& 12, WELS " "	37			
T14	R13,	WELS, Aroostook County	50			
T15	R13.	WELS " "	20			
T16	R13	WELS " "	64			
T17	R13	WELS ""	64			
T18	R13	, WELS " "	20			

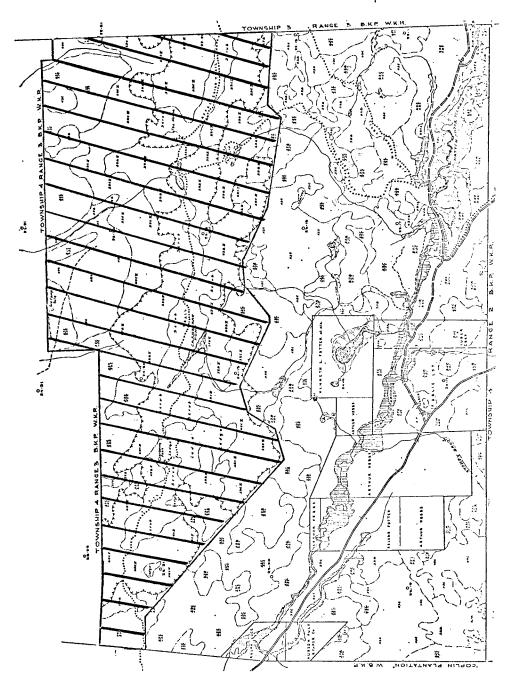
property

Township	Acreage		
T13 R14, WELS	,,	"	50
T14 R14, WELS	,,	,,	50
T15 R14, WELS	,,	,,	202
T17 R14, WELS	,,	"	110
T13 R15, WELS	,,	"	307
T14 R15, WELS	"	22	28
T15 R15, WELS	,,	"	112
T12 R16, WELS	"	"	311
T14 R16, WELS	,,	27	98
T6 R8, WELS, I	Penobs	cot County	18
Tio Ris, WELS, I	28		
T13 R16, WELS, A	70		
Kingman, Penobsco	267		
T6 R9, Piscataqu	is Cou	nty	640
T ₇ R ₇ , Penobscot	Count	y	240
TOTAL	12,162		
			Acres of tax acquired

^{*} Said acreage above asterisked to be conveyed is to be unlocated but to lie within that part of the Township owned by J. M. Huber Corporation, and the State of Maine shall not locate any additional public reserved acreage in said part of the Township presently owned by Huber, except to the extent necessary to locate an area that does not exceed a fair proportionate share of the public reserved acreage.







STATEMENT OF FACT

This resolve would authorize an exchange of public reserved lands with J. M. Huber Corporation which would result in the full ownership by the State of Maine of approximately 14,000 acres of land in 3 parcels, in exchange for approximately 12,100 acres of land in numerous parcels. There would result from the exchange the full recovery of timber and grass on the lands to be acquired by the State. Included in the lands which would be received by the State is the western half of Bigelow Mountain and substantial interests in the land around Squapan Lake near Presque Isle. The lands offer to the State outstanding opportunities for multiple use management.