MAINE STATE LEGISLATURE

The following document is provided by the

LAW AND LEGISLATIVE DIGITAL LIBRARY

at the Maine State Law and Legislative Reference Library

http://legislature.maine.gov/lawlib



Reproduced from scanned originals with text recognition applied (searchable text may contain some errors and/or omissions)

DOCUMENTS

PRINTED BY ORDER OF

THE LEGISLATURE

OF THE

STATE OF MAINE,

DURING ITS SESSION

A. D. 1844.

AUGUSTA:


WM. R. SMITH & Co., PRINTERS.

1844.

RULES AND ORDERS

OF THE

SENATE OF MAINE,



RULES AND ORDERS.

- 1. The president shall take the chair at the time to which the senate stands adjourned; but in case the president shall be absent, the secretary shall preside until a president pro tem. be chosen.
- 2. When the senate are called together in the morning, on the appearance of a quorum, the journal of the preceding day shall be read.
- 3. The president shall have the right to name a senator to perform the duties of the chair during his absence; but such substitution shall not extend beyond an adjournment.
- 4. The president may read sitting, but he shall rise to put a question. He shall declare all votes; but if

any senator doubt the vote, all those voting in the affirmative, when called upon by the president, shall rise and stand until they are counted, and also all those in the negative in like manner, to make the vote certain.

- 5. The president shall consider a motion to adjourn as always first in order, and it shall be decided without debate.
- 6. A motion when seconded, and not before, shall be received and considered. It shall be reduced to writing and laid on the table, if desired by the president, or any senator, and shall then be deemed to be in possession of the senate, to be disposed of by the senate; but the mover may withdraw it, at any time before a decision or an amendment be made to it.
- 7. When the president speaks, he shall address the board. When a senator speaks, he shall stand in his place and address the president, and when done speaking shall sit down.
 - 8. The president, when he speaks to any member

of the board, and the members when referring to each other in debate, shall use in their address the title of senator, and by way of distinction name the county in which he resides.

- 9. The president shall name the person to speak, when more than one rise for that purpose at the same time; but in all cases, the senator who shall rise first and address the chair, shall speak first.
- 10. No member shall speak more than once to the same question, to the prevention of any other who desires to speak and has not spoken, nor more than twice without first obtaining leave of the board, if any senator objects.
- 11. No senator shall interrupt another while speaking, except to call to order, or to correct a mistake in point of fact.
- 12. No new motion or proposition shall be received under color of amendment, as a substitute for the motion, or question under debate.

- 13. When a question is under debate, no motion shall be received, but to adjourn, to lie on the table, to commit, to amend, to postpone to a day certain, or to postpone indefinitely; which several motions shall have precedence in the order they stand arranged.
- 14. An amendment proposed may be amended before it is adopted, but not afterwards, except the vote adopting it be first reconsidered.
- 15. When a motion has been made and carried, it shall be in order for any member of the majority to move for a reconsideration thereof, on the same or succeeding day.
- 16. Questions of order may be debated, like other questions, and shall be decided by the president, subject to an appeal to the board on motion thereof regularly made and seconded.
- 17. A question containing two or more propositions capable of division, shall be divided whenever desired by any member.

- 18. In filling up blanks, the largest sum and longest time shall be put first.
- 19. When the reading of a paper is first called for, and the same is objected to by any senator, it shall be determined by a vote of the senate.
- 20. Every paper shall be once read at the table, before any senator shall be obliged to vote on it, but when the reading of a paper is called for, that has been before read to the senate, if any senator object, the question shall be determined by the senate.
- 21. All bills and resolves in the second reading shall be committed to the committee on bills in the second reading, to be by them examined, corrected, and so reported to the senate.
- 22. Upon the second reading of a bill or resolve, after the same shall be read through, and before the question is put upon its passage, it shall be read and considered by paragraphs, at the request of any member of the board; and no bill or resolve shall have a

second reading, unless a time, not less than one hour, be assigned therefor.

- 23. No bill or resolve shall be passed to be engrossed, without being twice read; and all bills and resolves, immediately after the same shall have been passed to be engrossed, shall be committed to the committee on engrossed bills, whose duty shall be to examine the same, and to see that the same have been truly engrossed; and before any bill shall pass to be enacted, it shall be reported by the committee for the examination of engrossed bills, to be truly and correctly engrossed, and the title thereof read by the president.
- 24. No resolve of any kind, or order making any grant of money, lands or other public property, shall be finally passed without being twice read; nor shall such resolve or order have a second reading, unless a time, not less than one hour, be assigned therefor; and before any such resolve or order shall finally pass, it shall be reported by the committee for the examination of engrossed bills, to be truly copied from the original, and the title thereof read by the president.

- 25. Eleven o'clock on each day, Mondays and Saturdays excepted, shall be assigned for the consideration of public acts, and business of a general character, which shall have precedence of all business of a private or special nature.
- 26. When the yeas and nays are taken, the names of the senators shall be called alphabetically.
- 27. After a question is put to vote, no senator shall speak on it, but every senator who may be at the senate board, shall vote, unless excused by the board, or excluded by interest.
- 28. The unfinished business, in which the senate was engaged at the time of the last adjournment, shall have preference in the orders of the day.
- 29. No engrossed bill or resolve shall be sent to the house, without notice thereof being given to the senate by the president.
- 30. Every member who shall present a petition, shall place his name thereon, and briefly state its subject.

- 31. All confidential communications made by the governor to the senate, shall be by the members thereof kept inviolably secret until the senate shall by their resolution take off the injunction of secrecy.
- 32. No rule shall be dispensed with, except by the consent of two thirds of the members present.
- 33. Any member of the senate may exchange seats on consulting the president and obtaining his permission.
- 34. No member shall absent himself from the senate, without leave, unless there be a quorum left present at the board.
- 35. All committees shall be nominated by the president, (except when it may be determined that the election shall be by ballot,) and appointed by the board.
- 36. The following standing committees shall be appointed at the commencement of the session, viz:—

STANDING COMMITTEES OF THE SENATE.

On bills in the second reading, On engrossed bills,

To consist of twelve members each, any two of whom shall constitute a quorum.

JOINT STANDING COMMITTEES.

On the judiciary, On education, On banks and banking, On incorporation of towns, On division of towns, On division of counties, On state lands, On state roads, On the state prison, On roads and bridges, On rail roads and canals, On interior waters. On the militia, On agriculture, On manufactures, On accounts,

On parishes,
On claims,
On public buildings,
On fisheries,
On military pensions,
On Indian affairs,
On hospital for the insane,
On the library.

- 37. No member of the senate shall act as counsel for any party, before any committee of the legislature.
- 38. All messages from the senate to the house and to the governor, or governor and council, shall be carried by the secretary, and all papers shall be transmitted to the governor and council, and to the house by the secretary or his assistant.


JOINT RULES.

1. All indorsements on papers on their passage between the two houses (excepting bills and resolves on their final passage) shall be under the signature of the secretary of the senate, or clerk of the house, respectively.

- 2. Whenever a select committee shall be appointed by either house, and be joined by the other, it shall be the duty of the secretary of the senate, or clerk of the house, respectively, as the case may be, to transmit, one to the other, the names of the members so joined, in order that they may be entered upon the journals of both houses.
- 3. The enacting clause of every bill shall follow its title in these words, namely:

"Be it enacted by the Senate and House of Representatives in Legislature assembled, as follows:—"

And if any bill shall contain more than one section, the words "section 1," shall be inserted immediately after the enacting clause, and before the first part of the bill, and to each subsequent section shall be prefixed the words "section 2," or otherwise, as the case may be, in conformity with the style of the Revised Statutes. And if any bill shall be found not to conform to the requisitions of this rule, it shall be the duty of the committee on bills in the second reading, or of the secretary of the senate, or of the committee on bills in the third reading, or of the clerk of the house, to correct the same, without a proposition to either branch to amend.



MEMORANDA.

- 1. Orders, motions in writing, and reports of committees, should never be presented on less than a half sheet of paper.
- 2. When a report of a committee is made to the senate, it should be accompanied by the order, appointing said committee.
- 3. Petitions, memorials and remonstrances from towns, in their corporate capacity, should be endorsed thus, "Petition of the town of ——," [stating concisely the subject matter thereof.]
- 4. Petitions, memorials and remonstrances from individuals, should be indorsed thus, "Petition of —, and others of the town of —," [stating concisely the subject matter thereof.]
- 5. Petitions, memorials and remonstrances, from corporations, should be indersed thus, "Petition of _____," [naming the corporation and stating concisely the subject matter thereof.]
- 6. The name of the member presenting petitions, memorials and remonstrances, should be indorsed on the back thereof, near the bottom.
- 7. The member presenting an *order* should put his name thereto, on the inside, at the bottom of the page, on the left.
- 8. Petitions, memorials and remonstrances on which leave to withdraw was ordered by a former legislature, cannot be recalled from the files with a view of being again referred. The original, however, may be taken from the files, and the subject presented de novo.

9. Bills and resolves refused a passage, rejected or postponed indefinitely by a former legislature, cannot be called from the files with a view of being considered by the present legislature.

10. All bills, resolves, petitions, memorials and remonstrances before a preceding legislature, not acted upon definitely, are, at the commencement of each session, as a matter of course, brought forward and referred to appropriate committees.

11. The heading or caption of BILLS, should be as follows:

STATE OF MAINE.

In the year of our Lord one thousand eight hundred and forty four.

An act ---

Be it enacted by the senate and house of representatives in legislature assembled, as follows:—

12. The caption of RESOLVES, as follows:

STATE OF MAINE.

[omitting the year required in bills.]

Resolve -

CIVIL GOVERNMENT

OF THE

STATE OF MAINER

FOR THE POLITICAL YEAR

1844.

03200

HUGH J. ANDERSON, Belfast,

GOVERNOR.

013333

COUNCIL,

BARNABAS PALMER, of Kennebunk, THEODORE INGALLS, of Bridgeon, JAMES C. WHITMORE, of Phipsburg, CLEOPAS BOYD, of Harmony, SAMUEL PALMER, of Dover, JOSEPH A. LINSCOTT, of Phillips, GEORGE W. TOWLE, of Presque Isle.

022220

PHILIP C. JOHNSON, of Augusta, Secretary of State.

JAMES WHITE, of Belfast, Treasurer of State.

ALFRED REDINGTON, of Augusta, Adju't General.

LEVI BRADLEY, of Charleston, Land Agent.

SENATE.

JOHN W. DANA, of Fryeburg, PRESIDENT.

| | | | BOARDING-PLACES. |
|---------|--------|------------------------------------------|------------------|
| 1st Ser | ı. Dis | t. HARRISON LOWELL, of Biddeford, | N. Hutchins. |
| | | SOLOMON BROOKS, of York, | Gideon Powers. |
| | | ISAAC DEERING, of Waterborough, | N. Hutchins. |
| 2d " | " | CHARLES HUNT, of Gorham, | Augusta House. |
| | | CHARLES MILLETT, of Minot, | do. |
| | | JOSEPH BROWN, of Pownal, | J. H. Arnold. |
| | | MOODY F. WALKER, of Portland, | Augusta House. |
| 3d " | " | JOHN ANDERSON, of Wiscasset, | do. |
| | | HENRY TALLMAN, of Bath, | do. |
| | | EZRA B. FRENCH, of Nobleborough, | Charles Keene. |
| | | EBENEZER OTIS, of St. George, | Kennebec Hotel. |
| 4th " | " | EDWARD SWAN, of Gardiner, | Augusta House. |
| | | ASA SMILEY, of Vassalborough, | Eleazer Smith. |
| | | EZEKIEL HOLMES, of Winthrop, | Russell Eaton. |
| 5th " | 66 | HENRY W. CUNNINGHAM, of Swanville | , Augusta House. |
| | | GEORGE KNOWLTON, of Northport, | do. |
| | | CORYDON CHADWICK, of China, | Mansion House. |
| 6th " | 66 | RICHARD WARREN, of Deer Isle, | Cushnoc House. |
| 7th " | " | GEORGE PARCHER, of Ellsworth, | Mansion House. |
| 8th " | " | SULLIVAN S. RAWSON, of Eastport, | do. |
| 9th " | " | MANLY B. TOWNSEND, of Alexander, | Cushnoc House. |
| 10th " | 44 | ARCHELAUS D. ATWOOD, of Orrington, | N. Hutchins. |
| | | WILLIAM R. MILLER, of Howland, | Mansion House. |
| | | HIRAM ROSE, of Newport, | Kennebec Hotel. |
| 11th " | " | MORDECAI MITCHELL, of Dover, | Cushnoc House. |
| 12th | 46 | CULLEN SAWTELLE, of Norridgewock, | Mansion House. |
| | | HARRIS GARCELON, of St. Albans, | Cushnoc House. |
| 13th " | 66 | VARNUM CRAM, of New Sharon, | Franklin House. |
| 14th 66 | " | JOHN W. DANA, PRESIDENT, | Mansion House. |
| | | LEE STRICKLAND, of Livermore, | do. |
| | | WILLIAM FRYE, of Bethel, | Augusta House. |
| JERE H | ASKE | LL, of Portland, SECRETARY, | do. |
| | | FOSTER, of Lewiston, Assist't Secretary, | John Means. |
| | | . INGRAHAM, of Augusta, Chaplain, | His house. |
| | | . PATTEN, of Hermon, Messenger, | Franklin House. |
| | ~ | - 1111 1111, 0, | Assessed House |

CARVER P. NESMITH, of Brooks, Assistant Messenger, Augusta House.

Benate.

0333033300

ARRANGEMENT

OF THE MEMBERS AT THE SENATE BOARD.

03333350

JOHN W. DANA, Esq., PRESIDENT.

03233350

No. of Seat.

1. Edward Swan.

3. George Parcher.
5. Manly B. Townsend.
7. Varhum Cram.

9. Lee Strickland.

11. Charles Hunt. 13. Harris Garcelon.

15. Corydon Chadwick. 17. Sullivan S. Rawson.

19. Mordecai Mitchell. 21. Cullen Sawtelle.

Richard Warren.
 William R. Miller.

27. Asa Smiley.29. Henry Tallman.

Left. | No. of Seat.

2. Ezra B. French.

4. John Anderson.

6. Hiram Rose.

8. Ebenezer Otis. 10. Charles Millett.

12. William Frye.
14. Moody F. Walker.
16. Henry W. Cunningham.
18. Solomon Brooks.

Right.

20. George Knowlton. 22. Ezekiel Holmes.

24. Archelaus D. Atwood.

26. Isaac Deering.

28. Harrison Lowell. 30. Joseph Brown.

STANDING COMMITTEES OF THE SENATE.

03233360

On Bills in the Second Reading.

Messrs. Smiley,
Townsend,
Anderson,
Sawtelle,
Rawson,
Frye,
Parcher,
Tallman,

French,
Atwood,
Holmes,
Millett.

03233335500

On Engrossed Bills.

Messrs. Hunt,

Otis, Cunningham, Miller,

Walker,
Warren,
Knowlton,
Garcelon,
Rose,

Brown, Cram,

Mitchell.

HOUSE OF REPRESENTATIVES.

DAVID DUNN, Esq., Speaker.

COUNTY OF YORK.

| Towns. | Boarding-places. |
|----------------|--------------------------------------------------------------------------------------------------------------------------------------|
| Alfred, | Augusta House. |
| Acton, | Gilman Turner. |
| Kennebunkport, | Nathaniel Hutchins. |
| York, | Franklin House. |
| Sanford, | Russell Eaton. |
| Lyman, | John Reed. |
| Berwick, | Franklin House. |
| Biddeford, | Jacob H. Arnold. |
| Elliot, | John Reed. |
| Wells, | Franklin House. |
| Parsonsfield, | Joseph Page. |
| Cornish, | do. |
| Kittery, | Franklin House. |
| Hollis, | Cushnoc House. |
| Saco, | Hallowell House. |
| Buxton, | Jacob H. Arnold. |
| | Alfred, Acton, Kennebunkport, York, Sanford, Lyman, Berwick, Biddeford, Elliot, Wells, Parsonsfield, Cornish, Kittery, Hollis, Saco, |

COUNTY OF CUMBERLAND.

| 98 | Edward Anderson, | Windham, | Mansion House. |
|----|-------------------------|-----------------|------------------|
| | Phinehas Barnes, | Portland, | Augusta House. |
| | Jeremiah Beedle, | Westbrook, | Jacob H. Arnold. |
| | John Blake, | Harpswell, | do. |
| | William Buxton, | North Yarmouth, | Mansion House. |
| | Thomas Chadwick, | Portland, | Hallowell House. |
| 74 | David Dunn, (Speaker,) | Poland, | Mansion House. |
| | | Gorham, | Augusta House. |
| | Daniel C. Emery, | Harrison, | Jacob H. Arnold. |
| | Hosea H. Huntress, | Danville, | Cushnoc House. |
| 44 | Nathaniel L. Ingersoll, | Danvino | • |

| SEAT. | NAMES. | Towns | BOARDING-PLACES. |
|----------|----------------|-----------------|------------------|
| 128 Jam | es M. Leach, | Raymond, | Gilman Turner. |
| 27 Josia | th S. Little, | Portland, | Hallowell House. |
| 59 Benj | amin H. Meder, | Brunswick, | Mansion House. |
| 89 Dan | iel Merrill, | Falmouth, | Gilman Turner. |
| 32 Ricl | ard Merrill, | Freeport, | Jacob H. Arnold. |
| 110 Dav | id Potter, | Sebago, | Cushnoc House. |
| 75 Ran | dall Skillin, | Cape Elizabeth, | Jacob H. Arnold. |
| 109 Jabe | z C. Woodman, | Minot, | do. |

COUNTY OF LINCOLN.

| 103 Isaac Ames, | Thomaston, | Cushnos House. |
|--------------------------|---------------|-------------------|
| 63 Joseph Berry, | Thomaston, | Mansion House. |
| 62 Arnold Blaney, | Bristol, | Augusta House. |
| 135 John Carr, | Bowdoin, | J. H. Arnold. |
| 8 Jonathan S. Donnell, | Bath, | Gideon Powers. |
| 23 John Genthner, jr., | Bremen, | Gilman Turner. |
| 24 Thomas Gore, | Cushing, | do. |
| 13 William Jameson, jr., | Friendship, | do. |
| 127 William McDowell, | Washington, | Eben. Jones. |
| 19 John F. Mereen, | Phipsburg, | Augusta House. |
| 147 Charles Miller, | Waldoborough, | Gilman Turner. |
| 85 Abiel Palmer, | Whitefield, | Kennebec Hotel. |
| 136 John Patten, | Bowdoinham, | U. L. Pettengill. |
| 107 Paul Pearson, | Alna, | Carleton Dole. |
| 20 John Perkins, | Woolwich, | Jacob H. Arnold. |
| 17 Robert Perkins, | Dresden, | do. |
| 80 Charles Reed, | Boothbay, | Eben. Jones. |
| 65 Rosewell Wilson. | Edgecomb. | Jacob H. Arnold. |

COUNTY OF HANCOCK.

| COUNTY OF MAINCOCKS | | | |
|-----------------------|------------|----------------|--|
| 101 Rufus Buck, | Bucksport, | J. H. Arnold. | |
| 42 Avery Fifield, | Deer Isle, | Cushnoc House. | |
| 73 Frederic Frye, | Dedham, | John Reed. | |
| 72 Charles Hutchings, | Penobscot, | do. | |
| 53 Charles Jarvis, | Surry, | Mansion House. | |

| SEAT. | NAMES. | Towns. | BOARDING-PLACES. |
|----------|----------------|--------------|------------------|
| 99 John | King, | Trenton, | Jacob H. Arnold. |
| 50 Benj | amin Rea, | Brooksville, | John Reed. |
| 142 Sami | uel Scammons, | Franklin, | Jacob H. Arnold. |
| 39 Leon | ard J. Thomas, | Eden, | Augusta House. |

COUNTY OF WASHINGTON.

| 76 Samuel Bucknam, | Eastport, | Jacob H. Arnold. |
|-------------------------|--------------|------------------|
| 140 Ambrose Huff, | Cooper, | Eleazer Smith. |
| 97 Benjamin Kilby, | Dennysville, | Mansion House. |
| 124 Henry D. Leighton, | Steuben, | E. Sawyer. |
| 18 John McGlauflin, | Charlotte, | J. K. Killsa. |
| 26 George W. Ruggles, | Columbia, | Kennebec Hotel. |
| 120 Robert C. Stickney, | Calais, | Mansion House. |
| 35 Solomon Thayer, | Lubec, | Hallowell House. |
| • • | | |

COUNTY OF KENNEBEC.

| 77 Henry K. Baker, | Hallowell, | His house. |
|------------------------|----------------|----------------------|
| 122 Orrin Brown, | Sebasticook, | Franklin House. |
| 48 Scotland Chalmers, | Albion, | J. K. Killsa. |
| 7 Mason Damon, | Gardiner, | His house. |
| 138 William Getchel, | Winslow, | Franklin House. |
| 91 William O. Grant, | Litchfield, | Ubert L. Pettengill. |
| 104 Dudley Hains, | Readfield, | J. H. Arnold. |
| 126 William Lewis, | Wayne, | Eleazer Smith. |
| 16 Joseph Loomis, | Monmouth, | do. |
| 30 John Mower, | Vassalborough, | Franklin House. |
| 95 Richard F. Perkins, | Augusta, | George W. Perkins. |
| 94 Charles A. Russ, | China, | Mansion House. |
| 69 Daniel Thing, | Mt. Vernon, | U. L. Pettengill. |
| 90 Eben Tracy, | Rome, | Joseph Piper. |
| 133 William Troop, | Pittston, | Japhet Beale. |

COUNTY OF OXFORD.

| 47 Hiram Hubbard, | Paris, | Mansion House. |
|--------------------|----------|----------------|
| 84 David Knapp, | Rumford, | Gideon Powers. |
| 29 Orville Knight. | Peru, | Mansion House. |

| SE | AT. NAMES. | Towns. | Boarding-places. | |
|-------------|----------------------|-------------|----------------------|--|
| 49 | Josiah Monroe, | Waterford, | Jabez Sawin. | |
| 57 | Samuel B. Morison, | Livermore, | Mansion House. | |
| 87 | William Noyes, | Greenwood, | do. | |
| 83 | Alexander Ryerson, | Sumner, | do. | |
| 45 | Jonathan Swift, | Norway, | do. | |
| 58 | Elias Taylor, | Hebron, | Chandler Hutcherson. | |
| 51 | Ichabod Warren, | Brownfield, | Jacob H. Arnold. | |
| | COUNTY | OF SOMERSE | T. | |
| 33 | George W. Clark, | Lexington, | Franklin House. | |
| 119 | Abner Coburn, | Bloomfield, | Augusta House. | |
| 79 | Elisha Cooledge, | Solon, | Mansion House. | |
| 150 | Robert Hunter, | Pittsfield, | Joseph Piper. | |
| 67 | John Jones, | Brighton, | do. | |
| 141 | Joseph Lord, | Detroit, | Franklin House. | |
| 9 | Anson P. Morrill, | Madison, | Cushnoc House. | |
| 96 | Morrill Prescott, | Ripley, | do. | |
| 125 | Columbus Steward, | Anson, | Augusta House. | |
| | COUNTY | OF PENOESCO | T. | |
| 88 | Spencer Arnold, | Bradford, | Mansion House. | |
| 102 | Isaac Bicknell, | Stetson, | Cushnoc House. | |
| 93 | Horace Blackman, | Bradley, | Augusta House. | |
| 115 | Samuel B. Brown, | Hermon, | Franklin House. | |
| 1 13 | Henry Campbell, | Greenbush, | Augusta House. | |
| 116 | Reuben E. Carpenter, | Lincoln, | J. Varney. | |
| 118 | Benjamin Farrington, | Brewer, | Gilman Turner. | |
| 46 | George W. Holden, | Bangor, | Hallowell House. | |
| 40 | Bartholomew Jenkins, | Dexter, | Jacob H. Arnold. | |
| | Elkanah Knowles, | Hampden, | Gilman Turner. | |
| | Joshua Loud, | Plymouth, | Cushnoc House. | |
| 3 | William Paine, | Bangor, | Hallowell House. | |
| | COUNTY OF WALDO. | | | |
| 134 | Joseph Bean, 2d, | Belfast, | Augusta House. | |
| 66 | Josiah Chandler, | Knox, | J. K. Killsa. | |
| | | | | |

| SEAT. | Names. | Towns. | BOARDING-PLACES. |
|---------|------------------|---------------|----------------------|
| 70 Abr | ner Dunton, jr., | Hope, | Kennebec Hotel. |
| 54 Syl | vanus Eaton, | Brooks, | J. K. Killsa. |
| • | omas Elliot, | Frankfort, | Cushnoc House. |
| 105 Her | ary Hichborn, | Prospect, | do. |
| | n F. Holbrook, | Northport, | Ubert L. Pettengill. |
| 22 Eb | enezer Knowlton, | Montville, | do. |
| 14 Joh | n C. Knowlton, | Liberty, | Mansion House |
| 139 Em | ery Nickerson, | Swanville, | Cushnoc House. |
| | eph Stetson, | Camden, | do. |
| 148 Ma | rk S. Stiles, | Jackson, | J. K. Killsa. |
| 68 Wi | lliam Thomas, | Vinalhaven, | Joseph Page. |
| | cot | NTY OF FRANKI | LIN. |

| 82 Orrin Daggett, | New Vineyard, | Franklin House. |
|--------------------|---------------|-------------------|
| 6 Newton Linscott, | Jay, | $Gideon\ Powers.$ |
| 56 Marshall Niles, | Freeman, | Franklin House. |
| 108 Cyrus Pierce, | Chesterville, | Gideon Powers. |
| 55 James Thompson, | Avon, | J. H. Arnold. |

COUNTY OF PISCATAQUIS.

| 132 Daniel C. Cilley, | Atkinson, | Cushnoc House. |
|-----------------------|-------------|-----------------|
| 71 Charles W. Gower, | Greenville, | do. |
| 21 Ward C. Weeks, | Wellington, | Joseph Piper. |
| 117 Caleb C. Wingate, | Sebec, | Franklin House. |

COUNTY OF AROOSTOOK.

Moluncus, J. Varney.

| 100 John Rollins, | Moluncus, | $J.\ Varney.$ | |
|---------------------------------------------------------------------------------------------------------------------------------------------------------------------------------------------------------------------------------------------------------------------------------------------------------------------------------|-------------|-----------------|--|
| 61 Moses Rose, | Letter F, | Franklin House. | |
| 130 Joel Wellington, | Monticello, | Cushnoc House. | |
| WILLIAM T. JOHNSON, of Augusta, CLERK, JAMES C. MADIGAN, of Thomaston, Assistant Clerk, Augusta House. PHILIP PHILLIPS, of Turner, Messenger, John Varney. JOSHUA PICKARD, of Hampden, 1st Assistant Messenger, do. SMITH LIBBY, of Exeter, 2d do. do. Mansion House. DANIEL C. BAILEY, of Augusta, Page, Daniel Bailey. | | | |

The Clergymen of Augusta and Hallowell officiate as Chaplains in rotation.

MONITORS.

1st Division, Mr. TUCKER, of Saco.

2d " " STETSON, of Camden.

3d " GOWER, of Greenville.

4th " PRESCOTT, of Ripley.

5th " ROLLINS, of Moluncus.

6th " ELLIOT, of Frankfort.

Standing Committees of the House.

On Elections.

Messrs. Allen of Alfred,
Paine of Bangor,
Bradbury of Kennebunkport,
Merrill of Falmouth,
Rollins of Moluncus,
Tucker of Saco,
Grant of Litchfield.

On Engrossed Bills.

Messrs. Hubbard of Paris,
Wingate of Sebec,
Noyes of Greenwood,
Thing of Mt. Vernon,
Beedle of Westbrook,
Mereen of Phipsburg,
Loud of Plymouth.

On Finance.

Messrs. Chadwick of Portland,
Mildram of Wells,
Blaney of Bristol,
Watts of Buxton,
Ingersoll of Danville,
Knowles of Hampden,
Hutchings of Penobscot.

On County Estimates.

Messrs. Skillin of Cape Elizabeth,
Stuart of Hollis,
Genthner of Bremen,
King of Trenton,
Farrington of Brewer,
Stiles of Jackson,
Lord of Hartland.

On Bills in the Third Reading.

Messrs. Knowlton of Liberty,
Baker of Hallowell,
Thomas of Eden,
Barnes of Portland,
Emery of Gorham,
Kilby of Dennysville,
Watts of Buxton.

On Leave of Absence.

Messrs. Leach of Raymond,
Noyes of Greenwood,
Rose of Letter F,
Remick of Cornish,
Tracey of Rome,
Fifield of Deer Isle,
Coburn of Bloomfield.

On Pay Roll.

Messrs. Brown of Hermon,
Blackman of Bradley,
Buck of Bucksport,
Campbell of Greenbush,
Mower of Vassalborough,
Bodwell of Acton,
Merrill of Freeport.

On Change of Names.

Messrs. Goodwin of Elliot, Jameson of Friendship, Wilson of Edgecomb.

JOINT STANDING COMMITTEES.

```
On the Judiciary.
Messrs. Sawtelle,
                   Of the Senate.
       Tallman,
       Townsend,
Messrs. Little of Portland,
       Bradbury of Kennebunkport,
       Jarvis of Surry,
       Baker of Hallowell,
       Hutchings of Penobscot,
       Woodman of Minot,
       Morrill of Madison,
                 On Education.
Messrs. Frye,
                Of the Senate.
       Millett,
       Parcher,
Messrs. Bradbury of Kennebunkport,
       Barnes of Portland,
       Grant of Litchfield,
        Wilson of Edgecomb,
       Thayer of Lubec,
       Chalmers of Albion,
       Allen of Alfred,
             On Banks and Banking.
Messrs. Rawson, Swan, Of the Senate.
       Deering, J
Messrs. Mildram of Wells,
       Chadwick of Portland.
       Coburn of Bloomfield,
                                      Of the House.
       Swift of Norway,
        Reed of Boothbay,
        Bicknell of Stetson,
        Fifield of Deer Isle,
```

On Incorporation of Towns.

Messrs. Chadwick, Warren, Atwood,

Messrs. Watts of Buxton,
Fox of Berwick,
Patten of Sebago,
Getchel of Winslow,
Rea of Brooksville,
McGlauflin of Charlotte,
Lord of Detroit,

Of the House.

On Division of Towns.

Messrs. Garcelon, Chadwick, Lowell,

Messrs. Wellington of Monticello,
Patten of Bowdoinham,
Mereen of Phipsburg,
Knight of Peru,
Damon of Gardiner,
Huff of Cooper,
Rollins of Moluncus,

Of the House.

On State Lands.

Messrs. Cunningham, Walker, Miller, Of the Senate.

Messrs. Jarvis of Surry,
Buxton of North Yarmouth,
Campbell of Greenbush,
Coburn of Bloomfield,
Damon of Gardiner,
Blaney of Bristol,
Ames of Thomaston,

8*

Of the House.

On State Roads.

 $\left. \begin{array}{c} \text{Messrs. Miller,} \\ \text{Townsend,} \\ \text{Cram,} \end{array} \right\} \textit{Of the Senate.}$

Messrs. Stickney of Calais,
Rollins of Moluncus,
Goldthwait of Biddeford,
Troop of Pittston,
Berry of 'Thomaston,
Carpenter of Lincoln,
Scammons of Franklin,

angle $m{O}f$ the $m{H}$ ouse.

On State Prison.

Messrs. Atwood, Cunningham, Strickland,

Messrs. Jarvis of Surry,
Meder of Brunswick,
Frye of Dedham,
Chandler of Knox,
Donnell of Bath,
Mercen of Phipsburg,
Mudget of Parsonsfield,

Of the House.

On Rail Roads and Canals.

Messrs. Tallman, Frye, Warren,

Messrs. Stickney of Calais,
Damon of Gardiner,
Holden of Bangor,
Dunton of Hope,
Blake of Harpswell,
Hains of Readfield,
Ames of Thomaston,

Of the House,

On Roads and Bridges.

Messrs. Walker, Brooks, Smiley, Of the Senate.

Messrs. Merrill of Falmouth,
Pearson of Alna,
Brown of Clinton,
Leighton of Cherryfield,
Nickerson of Swanville,
Bucknam of Eastport,
Bodwell of Acton,

Of the House.

On Interior Waters.

Messrs. Strickland, Chadwick, Lowell,

Messrs. Perkins of Augusta,
Russ of China,
Tucker of Saco,
Mudget of Parsonsfield,
Damon of Gardiner,
Perkins of Dresden,
Ruggles of Columbia,

Of the House.

On the Militia.

Messrs. French, Strickland, Rose,

Messrs. Knight of Peru,
Steward of Anson,
Arnold of Belgrade,
Clark of Lexington,
Blackman of Bradley,
Ryerson of Sumner,
Mower of Vassalborough,

Of the House.

On Agriculture.

Messrs. Holmes, Brown, Of the Senate.

Messrs. Knapp of Rumford, Cooledge of Athens, Hunter of Pittsfield, Linscott of Jay, Weeks of Wellington. Rose of Letter F, Pearson of Alna,

On Manufactures.

Messrs. Swan, Hunt, Brooks,

Messrs. Emery of Gorham, Perkins of Woolwich. Huntress of Harrison, Jameson of Friendship, Niles of Freeman, Emmons of Lyman, Pierce of Chesterville,

On Accounts.

Messrs. Anderson, Garcelon, Of the Senate.

Messrs. Emery of Gorham, Loomis of Monmouth, Lewis of Wayne, Ingersoll of Danville, Chase of York, Warren of Brownfield, Buck of Buksport,

On Parishes.

Messrs. Hunt, Of the Senate. Anderson, Knowlton,

Messrs. King of Trenton, Swift of Norway, Barnes of Portland, Carr of Bowdoin. Palmer of Whitefield, Taylor of Hebron, Lewis of Wayne,

Of the House.

On Claims.

Messrs. Otis. Of the Senate. Rawson, Cram.

Messrs. Thomas of Eden, Miller of Waldoboro', Remick of Cornish, Woodman of Minot, Elliot of Frankfort, Taylor of Hebron, Thompson of Avon,

Of the House.

On Public Buildings.

Messrs. Millett, Of the Senate. Cram, Otis.

Messrs. Dunton of Hope, Barnes of Portland, Cilley of Atkinson, Anderson of Windham, Of the House. Remick of Kittery, McDowell of Union, Stuart of Hollis,

On Fisheries.

Messrs. Mitchell, Warren, Atwood, Of the Senate.

Messrs. Thayer of Lubec,
Buxton of North Yarmouth,
Watts of Buxton,
Skillin of Cape Elizabeth,
Loomis of Monmouth,
Knowles of Hampden,
Jenkins of Dexter.

Of the House.

On Military Pensions.

Messrs. Knowlton, Sawtelle, French,

Messrs. Gore of Cushing,
Morison of Livermore,
Beedle of Westbrook,
Scammons of Franklin,
Holbrook of Northport,
Eaton of Brooks,
Gower of Greenville,

Of the House.

On Division and Alteration of Counties.

 $\left. \begin{array}{c} \text{Messrs. Brooks,} \\ \text{Garcelon,} \\ \text{Mitchell,} \end{array} \right\} Of \ \textit{the Senate.}$

Messrs. Knowlton of Montville,
Morrill of Madison,
Mudget of Parsonsfield,
Meder of Brunswick,
Hichborn of Prospect,
Ingersoll of Danville,
Ryerson of Sumner,

On Indian Affairs.

Messrs. Rose, Of the Senate. Rawson, Brown,

Messrs. Kilby of Dennysville, Paine of Bangor, Potter of Sebago, Noves of Greenwood, Stiles of Jackson, Jones of Brighton, Prescott of Ripley,

Of the House.

On the Library.


Messrs. Townsend, Of the Senate.

Messrs. Paine, Hichborn, Of the House. Noves,

On Hospital for the Insane.

Messrs. Parcher, Millett, Of the Senate.

Messrs. Bean of Belfast, Daggett of New Vineyard, Buxton of North Yarmouth, Wellington of Monticello, Monroe of Waterford, Hubbard of Paris, Buck of Bucksport,



JOINT SELECT COMMITTEES.

On Summer Sessions.

Of the Senate. Messrs. Brooks, Swan, Rose, Parcher, Knowlton,

Messrs. Woodman of Minot, Knowlton of Montville, Gore of Cushing, Buck of Bucksport, Holden of Bangor, Genthner of Bremen, Stuart of Hollis, Barnes of Portland, Bucknam of Eastport, Arnold of Bradford,

On Treasurer's Report.

Messrs. Otis, Atwood, Miller, Of the Senate. Swan, Garcelon,

Messrs. Cadwick of Portland, Mildram of Wells,
Hutchings of Penobscot,
Holden of Bangor,
Skillen of Cape Elizabeth,

of Hermon,

Of the House. Brown of Hermon, Barnes of Portland, 9

On Retrenchment.

Messrs. Cram,
Townsend,
Strickland,

Messrs. Knowlton of Montville,
Morrill of Madison,
Perkins of Augusta,
Bradbury of Kennebunkport,
Paine of Bangor,
Fox of Berwick,
Hubbard of Paris,

Of the House.

On Memorial of Reuel Williams, Nicholas Emery, and Wm. P. Preble.

 $\left. \begin{array}{c} \textbf{Messrs. Swan,} \\ \textbf{Frye,} \\ \textbf{Rawson,} \end{array} \right\} \textit{Of the Senate.}$

Messrs. Little of Portland,
Emmons of Lyman,
Ingersoll of Danville,
Carpenter of Lincoln,
Thomas of Vinalhaven,
Loomis of Monmouth,
Chandler of Knox,

Of the House.

On Costs in Criminal Prosecutions.

Messrs. Atwood, Chadwick, Deering,

Messrs. Morrill of Madison,
Rea of Brooksville,
Little of Portland,
Allen of Alfred,
Jarvis of Surry,
Morison of Livermore,
Jameson of Friendship.

Committee to consider the best mode of raising a Valuation Committee, &c.

Messrs. Millett,
Lowell,
Miller,
Strickland,
Sawtelle,
Otis,

Millett,
Of the Senate.

Messrs. Buxton of North Yarmouth, Huntress of Harrison. Ingersoll of Danville, Allen of Alfred, Remick of Cornish, Hubbard of Paris, Genthner of Bremen, Palmer of Whitefield, Carr of Bowdoin, Loomis of Monmouth, Troop of Pittston, Haines of Readfield, Cooledge of Athens, Niles of Freeman, Holbrook of Northport, Stetson of Camden, Gower of Greenville, Carpenter of Lincoln, Holden of Bangor, Jarvis of Surry, Buck of Bucksport, Ruggles of Columbia, Thayer of Lubec,

On Plurality system of Voting.

Messrs. Brooks,
Anderson,
Mitchell,
Brown,
French,
Holmes,
Townsend,

Messrs. Brooks,
Anderson,
Of the Senate.

Messrs. Allen of Alfred,
Frye of Dedham,
Paine of Bangor,
Noyes of Greenwood,
Leach of Raymond,
Pearson of Alna,
King of Trenton,

FOURTH APPORTIONMEN

Resolve for apportioning one hundred and fifty one representatives among the several counties, cities, towns, plantations and classes in the State of Maine at the fourth apportionment.

Resolved, That the county of York shall choose sixteen representatives, to be apportioned as follows: Saco, one; York, one; Wells, one; Kennebunkport, one; Biddeford, one; Buxton, one; Kittery, one; Parsonsfield, one: South Berwick and Elliot, one: Sanford and Lebanon, one; Waterborough and Lyman, one; Alfred and Kennebunk, one; Limington and Hollis, one; Berwick and North Berwick, one; Shapleigh and Acton, one; Cornish, Limerick and Newfield, one.

That the county of Cumberland shall choose twenty representatives, to be apportioned as follows; City of Portland, three; Westbrook, one; Brunswick, one; Gorham, one; North Yarmouth, one; Freeport, one; Poland, one; Standish, one; Windham, one; Baldwin, Sebago and Naples, one: Casco, Raymond and Otisfield, one; Durham and Pownal, one; Gray and Harpswell, one; Scarborough one for the years eighteen hundred and forty three, eighteen hundred and forty five. eighteen hundred and forty seven, eighteen hundred and forty nine and eighteen hundred and fifty one; Cape Elizabeth, one for the years eighteen hundred and forty four, eighteen hundred and forty six, eighteen hun-

dred and forty eight, and eighteen hundred and fifty ; Auburn one for the years eighteen hundred and forty three, eighteen hundred and forty five, eighteen hundred and forty six, eighteen hundred and forty nine and eighteen hundred and fifty one; Minot, one for the years eighteen hundred and forty four, eighteen hundred and forty seven, eighteen hundred and forty eight, and eighteen hundred and fifty; Bridgton and Harrison, one; New Gloucester and Danville, one; Falmouth, one for the years eighteen hundred and forty three, eighteen hundred and forty four, eighteen hundred and forty seven, eighteen hundred and forty nine, and eighteen hundred and fifty one; Cumberland, one for the years eighteen hundred and forty five, eighteen hundred and forty six, eighteen hundred and forty

eight and eighteen hundred and fifty.

That the county of Lincoln shall choose nineteen representatives, to be apportioned as follows: Thomaston, two; Bath, one; Waldoborough, one; Warren and Friendship, one; St. George, Cushing and Muscle Ridge plantation, one; Union and Washington, one; Whitefield and Patricktown Plantation, one; Jefferson and Alna, one; Wiscasset and Woolwich, one; Newcastle and Edgecomb, one; Noblehorough and Bremen, one; Boothbay, Townsend and Westport, one; Phipsburg, Georgetown and Arrowsic, one; Bristol, Monhegan, Muscongus and Harbor Islands, one; Lewiston and Lisbon, one; Bowdoin and Topsham, one; Richmond, one for the years eighteen hundred and forty three, eighteen hundred and forty five, eighteen hundred and forty seven, eighteen hundred and forty nine, and eighteen hundred and fifty one; Dresden, one for the years eighteen

hundred and forty four, eighteen hundred and forty six, eighteen hundred and forty eight, and eighteen hundred and fifty; Webster, one for the years eighteen hundred and forty three, eighteen hundred and forty six, and eighteen hundred and forty nine; Bowdoinham, one for the years eighteen hundred and forty four, eighteen hundred and forty five, eighteen hundred and forty seven, eighteen hundred and forty eight, eighteen hundred and fifty, and eighteen hundred and

fifty one.

That the county of Hancock shall choose nine representatives, to be apportioned as follows: Bucksport and Wetmore Isle, one; Penobscot, Castine, Holbrook Island and Matinicus plantation, one; Brooksville, Sedgwick, Swan's Island plantation, Hog Island plantation and Long Island plantation, one; Deer Isle, Bear Island, Beach Island, Pickering's Island, Great Sprucehead Island, Little Sprucehead Island, Butter Island, Eagle Island and Hacketash Island, one; Bluehill and Surry, one; Mount Desert, Eden, Cranberry Isles, Mount Desert Rock, and Seaville, one; Orland, Dedham, Otis, Mariaville, Aurora, Amherst, Greenfield, townships numbered one, two, three, four, sixteen, twenty one, twenty two, twenty eight, thirty two, thirty three, thirty four, thirty five, thirty nine, forty and forty one, one; Ellsworth, Trenton and Waltham, one; Gouldsborough, Sullivan, Franklin, Eastbrook, Hancock, townships numbered seven, eight, nine and ten, one.

That the county of Washington shall choose nine representatives, to be apportioned as follows: Calais, one; Eastport, one; Steuben, Cherryfield, Annsburg, Beddington, Devereaux, townships numbered

eighteen, twenty four, twenty five, thirty, thirty one, thirty six, thirty seven and east half of thirty five, one; East Machias, Machias Port, Whiting, Marion, Edmunds, Dennysville and township numbered fourteen, one; Columbia, Harrington and Addison, one; Jonesport, Jonesborough, Machias, townships numbered twenty three, eighteen, nineteen, twenty six, Northfield, Wesley and Crawford, one; Lubec, Trescott and Cutler, one; Pembroke, Perry, Robbinston, Charlotte and Medybemps, one; Baring, Baileyville, Alexander, Princeton, Topsfield and Cooper, together with all the townships and plantations in the county of Washington, not included in any other district, one.

That the county of Kennebec shall choose sixteen representatives, to be apportioned as follows: Augusta, one; Hallowell, one; Gardiner, one; Vassalborough, one; Waterville and Dearborn, one; Winthrop and Mount Vernon, one; Monmouth and Greene, one; Leeds and Wayne, one; Readfield and Fayette, one; Clinton and Clinton Gore, one; China and Albion Gore, one; Sidney and Rome, one; Pittston, one for the years eighteen hundred and forty three, eighteen hundred and forty four, eighteen hundred and forty five, eighteen hundred and forty seven, eighteen hundred and forty eight, eighteen hundred and forty nine, and eighteen hundred and fifty; Vienna, one, for the years eighteen hundred forty six, and eighteen hundred and fifty one; Albion, one for the years eighteen hundred and forty four, eighteen hundred and forty six, eighteen hundred and forty eight, and eighteen hundred and fifty; Windsor, one for the years eighteen hundred and forty three, eighteen hundred and forty five, eighteen hundred and forty seven, eighteen

hundred and forty nine, and eighteen hundred and fifty one; Litchfield, one, for the years eighteen hundred and forty three, eighteen hundred and forty four, eighteen hundred and forty six, eighteen hundred and forty seven, eighteen hundred and forty nine, and eighteen hundred and fifty; Wales, one for the years eighteen hundred and forty five, eighteen hundred and forty eight, and eighteen hundred and fifty one; Belgrade, one for the years eighteen hundred and forty three, eighteen hundred and forty five, eighteen hundred and forty seven, eighteen hundred and forty nine, eighteen hundred and fifty one; Winslow, one for the years eighteen hundred and forty four, eighteen hundred and forty six, eighteen hundred forty eight,

eighteen hundred and fifty.

That the county of Oxford shall choose twelve representatives, to be apportioned as follows: Livermore, one; Turner and Hebron, one; Oxford and Hartford, Canton and Peru, one: Norway, one: Buckfield, Sumner, and township numbered two, one; Paris and Woodstock, one; Dixfield, Mexico and Rumford, one; Bethel, Greenwood and Albany, one; Porter, Hiram and Brownfield, one; Fryeburg, Lovell, Stow and Stoneham, one; Waterford, Sweden and Denmark, one; Andover, Newry, Gilead, Roxbury, Byron, Fryeburg Academy grant, Batchelder's grant, Riley, Howard's gore, Hamlen's grant, township A, number two, township B, township C, Andover north Surplus, townships number five, second range, number five, first range, and number four first range, together with all the remaining territory in Oxford county not included in any other district, one.

That the county of Somerset shall choose ten representatives, to be apportioned as follows: Hartland,

Palmyra and Detroit, one; Pittsfield, Canaan and Skowhegan, one; St. Albans, Harmony, Cambridge and Ripley, one; Norridgewock and Madison, one; Athens, Cornville and Solon, one: Fairfield and Bloomfield, one; Starks, Mercer and Smithfield, one; Bingham, Brighton, Moscow, Mayfield, townships number one, third range, number one, fourth range and number one, fifth range, east of Kennebec river, Holden plantation, township number five, third range, Canada line, Jackman's township, Parlin pond plantation, Long pond plantation, and township number five, second range, Canada road, together with all the territory in Somerset county not included in any other district, one; Concord, Embden, Lexington, township number one, second range, west of Kennebec river, number one, second range, Pleasant ridge, number one, third range, west of Kennebec river, number one, fourth range, Enchanted stream township, Spencer stream township, number two, second range, number four, fourth range or flagstaff, number three, third range and Canada road, one; Anson one, for the years eighteen hundred and forty three, eighteen hundred and forty four, eighteen hundred and forty six, eighteen hundred and forty eight, and eighteen hundred and fifty; New Portland, one, for the years eighteen hundred and forty five, eighteen hundred and forty seven, eighteen hundred and forty nine, and eighteen hundred and fifty one.

That the county of Penobscot shall choose fourteen representatives, to be apportioned as follows: Bangor, two; Hampden and Carmel, one; Newburg, Dixmont and Plymouth, one; Corinna and Dexter, one; Etna, Newport and Stetson, one; Corinth,

Charleston and Bradford, one; Exeter and Garland, one; Oldtown, Argyle, Argyle plantation and Lagrange, one; Hermon, Levant, Kirkland and Glenburn, one; Orrington and Brewer, one; Orono, Bradley, Eddington and Jarvis gore, one; Burlington, Lowell, Enfield, Passadumkeag, Edinburg, Howland, Matamiscontis, Chester, Maxfield, number three, number four, Greenbush and Milford, one; Lincoln, Lee, Springfield, west half number six, range second, west half number seven, range third, unincorporated places north of Lincoln, number two Indian purchase, number one Indian purchase, Hopkins' academy grant, Letter A. and Patten, together with all the remaining territory in the county of Penobscot not included in any other district, one.

That the county of Waldo shall choose thirteen representatives to be apportioned as follows: Belfast, one; Camden, one; Frankfort, one; Prospect, one; Appleton, Liberty and Palermo, one; Hope and Searsmont, one; Montville and Freedom, one; Unity, Burnham and Knox, one; Troy, Thorndike and Jackson, one; Belmont, Waldo plantation and Brooks, one; Lincolnville and Northport, one; Monroe and Swanville, one; Islesborough and Vinalhaven, one.

That the county of Piscataquis shall choose four representatives, to be apportioned as follows; Sangerville, Parkman, Wellington and Kingsbery, one; Guilford, Abbot, Greenville, Monson, Blanchard, Elliotsville, Shirley, Wilson, plantation number eight, and township number three, range three, together with the townships north of Greenville and Elliotsville, one; Dover, Foxcroft, Atkinson and Bowerbank, together with the range of townships north of Bowerbank, one; Kilmarnock, Brownville, Barnard, Williamsburg,

Milo, Sebec, Milton, township B., in the tenth range, together with all the unsettled townships north of

Brownville, Barnard and Kilmarnock, one.

That the county of Franklin shall choose six representatives, to be apportioned as follows: New Sharon, Industry and New Vineyard, one; Farmington and Temple, one; Wilton and Chesterville, one; Jay, Carthage and Weld, one; Avon, Phillips, Berlin, Madrid, townships number three, second range, number two, second range and Letter E., one; Strong, Freeman, Salem, Kingfield, townships numbered three and four, second range, number four, first range, Bigelow township, number one, fourth range, number one, third range, number three, first range, number two, first range, together with all the territory in Franklin county, not included in any other district, one.

That the county of Aroostook shall choose three

representatives to be apportioned as follows: Hodgdon, New Limerick, number five, range three, number five, range four, number five, range five, and all towns, plantations and townships, south of the before mentioned towns and townships in the county, one; Houlton, Belfast Academy grant, Smyrna, number six, range four, number six, range five and all towns,

plantations and townships north to the south line of the following town, and townships, to wit: Masardis, number ten, range four, number ten, range three, Westfield Academy grant, Deerfield academy grant, and Marshill township, one; all towns, plantations, townships and territory, north of the south line of Masardis, number ten, range four, number ten, range three, Westfield academy grant, Deerfield academy grant, and

Marshill township, to the north line of the county, one. [Approved March 17, 1842.]

CENSUS OF 1830.

| COUNTY | OF. | YORK. |
|------------|------|-------|
| | | |
| Population | 1700 | 142 0 |

| Towns. | Population. | l Towns. | Population. |
|-----------------|-------------|----------------------|-------------|
| Alfred, | | Saco. | 3,219 |
| Berwick, | | Sanford, | 2,327 |
| Biddeford, | | South Berwick, | 1,577 |
| Cornish, | 1.235 | Wells, | 2,978 |
| Eliot, | | York, | 3,485 |
| Hollis, | | Waterborough, | 1,814 |
| Kittery, | 2,202 | Buxton, | 2,855 |
| Kennebunk, | | Territory in dispute | - he- |
| Kennebunk-port, | 2,763 | tween Hollis and | Wa- |
| Lebanon, | 2,391 | terborough, | 16 |
| Limerick, | 1.419 | Shapleigh, | 1,479 |
| Limington, | | Acton, | 1,308 |
| Lyman, | 1,503 | 1101011, | 1,000 |
| Newfield, | 1,286 | | 51,722 |
| Parsonsfield, | 2,492 | | 31,722 |

COUNTY OF CUMBERLAND.

| 000111 | LOLI | JOHIDHICHAIND. | |
|-----------------|-------|--------------------------|-------|
| Baldwin, | 947 | Raymond, | 1,756 |
| Brunswick, | 3,547 | Scarborough, | 2,106 |
| Bridgton, | 1,541 | Standish, | 2,023 |
| Cape Elizabeth, | 1,696 | Westbrook, | 3,238 |
| Cumberland, | | Windham, | 2,182 |
| Danville, | 1,128 | Sebago, | 586 |
| Durham, | 1,731 | Pownal, | 1,308 |
| Falmouth, | 1,966 | Harrison, | 1,068 |
| Freeport, | 2,623 | Gore between Raymond | -, |
| Gorham, | 2,938 | and Gray, | 25 |
| Gray, | 1,575 | Territory in dispute be- | |
| Harpswell, | | tween Raymond and | |
| Minot, | 2,904 | | 64 |
| 10 | • | • | |

COUNTY OF CUMBERLAND, (CONTINUED.)

| Towns. North Yarmouth, | Population. 2,666 | Towns. Cape between Ray | |
|---------------------------|-------------------|----------------------------|--------|
| New Gloucester, | 1,682 | and Standish, | 54 |
| Otisfield, | 1,274 | | |
| Poland, | 1,916 | | 60,102 |
| Portland, city, | 12,598 | | |

COUNTY OF LINCOLN.

| Bath, | 3,773 Alna, | 1,175 |
|---------------|------------------------|----------------|
| Jefferson, | 2,074 Nobleborough, | 1,876 |
| Wiscasset. | 2,255 Bremen, | 770 |
| Woolwich, | 1,495 Litchfield, | 2,308 |
| Warren, | 2,030 Richmond, | 1,308 |
| Thomaston, | 4,214 Boothbay, | 2,286 |
| Waldoborough, | 3,113 Bowdoinham, | 2,061 |
| Topsham, | 1,567 Bowdoin, | 2,094 |
| Friendship, | 634 Washington, | 1,135 |
| Cushing, | 681 Plantation of Patr | icktown, 384 |
| Wales, | 612 Bristol, | 2,450 |
| Lisbon, | 2,423 Island of Monhey | gan, 67 |
| Lewiston, | 1,549 Georgetown, | 1,258 |
| Dresden, | 1,559 Phipsburg, | 1,311 |
| Union, | 1,612 Muscle Ridge Isl | and, 58 |
| St. George, | 1,643 Matinic Island, | 13 |
| Whitefield, | 2,020 Ragged Island, | 14 |
| Edgecomb, | 1,258 Matinicus Rock, | 5 |
| Westport, | 554 | |
| Newcastle, | 1,544 | 57,18 3 |

COUNTY OF HANCOCK.

| Ellsworth, | 1,385 Township No. 7, | 54 |
|--------------------|-----------------------|-------|
| Surry, | 561 Township No. 10, | 10 |
| Trenton, | 794 Gouldsborough, | 880 |
| Plantation No. 14, | 162 Penobscot, | 1,271 |
| Plantation No. 20, | 217 Orland, | 975 |
| Plantation No. 27, | 127 Bucksport, | 2,237 |

COUNTY OF HANCOCK, (CONTINUED.)

| Towns. Popu | | Towns. Po | pulation. |
|---------------------|-----|------------------------|-----------|
| Plantation No. 26, | | Plantation No. 8, or O | tis, 350 |
| Plantation No. 33, | | Orphan Island, | 52 |
| Plantation No. 21, | | Marshall Island, | 15 |
| Eden, | | Round Island, | 11 |
| Mount Desert, | | Burntcoat Island, | 254 |
| Cranberry Isles, | | Long Island, | 42 |
| Vinalhaven, | | Pond Islands, | 14 |
| Isle au Haut, | | Calf Island, | 13 |
| Brooksville, | | John Island, | 6 |
| Bluehill, | | Placentia Island, | 39 |
| Castine, | | Black's Island, | 30 |
| Deer Isle, | | Conrey's Island, | 9 |
| Sedgwick, | | Pickering Island, | 10 |
| Hancock, | | Butter Island, | 11 |
| Sullivan, | | Eagle Island, | 10 |
| Franklin, | | Sprucehead Island, | 13 |
| Township No. 15, or | | Bear Island, | 7 |
| Eastbrook, | 81 | Spoon Island, | 6 |
| Beach Island, | | Page's Mills Settleme | nt. 87 |
| Mark Island, | | Matinicus Island, | 145 |
| Lasdell Island, | 10 | | |
| Olamon Plantation, | 222 | | 24,336 |

COUNTY OF WASHINGTON.

| Steuben, | 695 | Alexander, | 336 |
|--------------------------|-------|------------------|-------|
| Harrington, | 1,118 | Crawford, | 182 |
| Cherryfield, | 583 | Township No. 13, | 121 |
| Addison, | 741 | Township No. 14, | 110 |
| Columbia, | | Township No. 17, | 67 |
| Plantation No. 23, | 75 | Township No. 18, | 41 |
| Plantation No. 29, | 28 | Township No. 19, | 29 |
| Plantation No. 19, | 30 | Township No. 23, | 85 |
| Plantation No. 17, | 15 | Township No. 24, | 28 |
| Aroostook, | 261 | Township No. 25, | 106 |
| Bridgewater Acad. Grant, | | Township No. 26, | 8 |
| Doll's Township, | | Baileyville, | 189 |
| Foxcroft, | | Baring, | 159 |
| Hampden Acad, Grant | 69 | Calais. | 1.686 |

COUNTY OF WASHINGTON, (CONTINUED.)

| Towns. Popu | ulation. | Towns. | Population. |
|-------------------------|----------|---------------------|-------------|
| Houlton Plantation, | | Charlotte, | 557 |
| Hodgdon Plantation, | 273 | Dennysville, | 856 |
| Linneus, (settlement) | 48 | Perry, | 7 35 |
| Mattawamkeag, | 7 | Robbinston, | 616 |
| Mattawamkeag Forks, | | Eastport, | 2,450 |
| New Limerick Plantation | n, 186 | Lubec, | 1,535 |
| No. 10, | | Trescott, | 480 |
| No. 11, | 59 | Edmunds, | 267 |
| Schoodic Lakes, | 22 | Petit Menan Island, | 11 |
| Vanceborough, | 17 | Bowbear Island, | 13 |
| Westford Acad. Grant, | 52 | Sheep Island, | 7 |
| Wellington's Grant, | 15 | Beall's Island, | 55 |
| Machias, | 1,021 | Head Harbor Island | |
| East Machias, | 1,065 | Roke's Island, | 37 |
| Machias Port, | 688 | Libbey's Island, | 1 9 |
| Jonesborough, | 810 | Indian River, | 2 9 |
| Cutler, | 454 | | |
| Whiting, | 309 | | 21,294 |
| Cooper, | 396 | | |

COUNTY OF KENNEBEC.

| TTT . 111 | 777 |
|----------------------------|----------------------|
| Waterville, 2,216 | Wayne, 1,153 |
| Sidney, 2,191 | Fayette, 1,049 |
| Clinton, 2,124 | Vienna, 732 |
| | New Sharon, 1,599 |
| Gore between Clinton | Mount Vernon, 1,439 |
| and Pittsfield, 99 | Augusta, 3,980 |
| | Vassalborough, 2,761 |
| | Belgrade, 1,375 |
| Winthrop, 1,888 | Rome, 883 |
| | Dearborn, 616 |
| Monmouth, 1,879 | Hallowell, 3,961 |
| Windsor, 1,435 | Pittston, 1,799 |
| Gardiner, 3,709 | Farmington, 2,341 |
| China, 2,233 | Temple, 795 |
| | Wilton, 1,640 |
| Territory N. of Albion, 75 | |
| Chesterville, 923 | 52,484 |

COUNTY OF OXFORD.

| Towns. Population. Towns. Population. Fryeburg, 1,352 Sweden, 487 Fryeburg Acad. Grant, 74 Lovell, 697 Eastman & Bradley's Gt. 44 Waterford, 1,123 Fryeburg Addition, 165 Paris, 2,306 Buckfield, 1,514 Turner, 2,220 Livermore, 2,453 Hiram, 1,026 Bethel, 1,620 Brownfield, 936 Dixfield, 889 Porter, 841 Holmes, 71 Rumford, 1,126 Andover West Surplus, 119 Newry, 345 Weld, 765 Gilead, 377 Berlin, 478 Riley, 57 No. 1, 1st Range, 223 Howard's Gore Planta. 127 Township Letter E, 49 Denmark, 954 Andover, 399 Woodstock, 573 No. 5, 2d Range, 10 Peru, 666 | 212-22-24 P. 1902 | ulation | | opulation. |
|--------------------------------------------------------------------------------------------------------------------------------------------------------------------------------------------------------------------------------------------------------------------------------------------------------------------------------------------------------------------------------------------------------------------------------------------------------------------------------------------------------------------------------------------------------------------------------------------------------------------------------------------------------------------------------------------------------------------------------------------------------------------------------------------------------------------------------------------------------------------------------------------------------------------------------------------------------------------------------------------------------------------------------------------------------------------------------------------------------------------------------------------------------------------------------------------------------------------------------------------------------------------------------------------------------------------------------------------------------------------------------------------------------------------------------------------------------------------------------------------------------------------------------------------------------------------------------------------------------------------------------------------------------------------------------------------------------------------------------------------------------------------------------------------------------------------------------------------------------------------------------------------------------------------------------------------------------------------------------------------------------------------------------------------------------------------------------------------------------------------------------|------------------------|-------------|----------------------|------------|
| Fryeburg Acad. Grant, Eastman & Bradley's Gt. 44 Waterford, 1,123 Fryeburg Addition, 165 Paris, 2,306 Buckfield, 1,514 Turner, 2,220 Livermore, 2,453 Hiram, 1,026 Bethel, 1,620 Brownfield, 936 Dixfield, 889 Porter, 841 Holmes, 71 Rumchord, 1,126 Meld, 765 Gilead, 377 Berlin, 478 Riley, 57 No. 1, 1st Range, No. 3, 2d Range, 114 Hamlin's Gore Planta. 127 No. 3, 2d Range, 114 Hamlin's Gore Planta. 77 Township Letter E, Andover, 399 Sumner, 1,098 Andover North Surplus, No. 5, 2d Range, 130 Chandler's Gore, 60 No. 1, 3d Range, 125 Hartford, 1,294 No. 7, 122 Hebron, 915 No. 8, 200 Norway, 1,713 Carthage, 333 Oxford, 1,116 Mexico, 144 Batchelder's Grant, 124 Canton, 746 | | | | |
| Eastman & Bradley's Gt. 44 Waterford, 1,123 Fryeburg Addition, 165 Paris, 2,306 Buckfield, 1,514 Turner, 2,220 Livermore, 2,453 Hiram, 1,026 Bethel, 1,620 Brownfield, 936 Dixfield, 889 Holmes, 71 Rumford, 1,126 Andover West Surplus, Weld, 765 Gilead, 377 No. 1, 1st Range, No. 3, 2d Range, 114 Hamlin's Gore Planta. 127 No. 3, 2d Range, 114 Hamlin's Gore Planta. 77 Township Letter E, Andover, North Surplus, No. 5, 2d Range, 13 Chandler's Gore, 60 No. 5, 1st Range, No. 5, 1st Range, 13 Chandler's Gore, 60 No. 1, 3d Range, 125 Hartford, 1,294 No. 7, 122 Hebron, 915 No. 8, 200 Norway, 1,713 Carthage, 333 Oxford, 1,116 Mexico, 344 Greenwood, 124 Canton, 746 | Fryeburg Acad. Grant. | | | |
| Fryeburg Addition, Buckfield, Buckfield, Livermore, Bethel, Dixfield, Holmes, Andover West Surplus, Weld, Berlin, No. 1, 1st Range, No. 3, 2d Range, Township Letter E, Andover North Surplus, No. 5, 2d Range, Township Letter E, Andover North Surplus, No. 5, 1st Range, No. 5, 1st Range, No. 5, 1st Range, No. 1, 3d Range, Township Letter B, No. 1, 3d Range, Township Letter B, No. 1, 3d Range, Township Letter B, No. 1, 3d Range, No. 5, 1st Range, No. 5, 1st Range, Township Letter B, No. 1, 3d Range, No. 1, 3d Range, No. 2d Range, No. 1, 3d Range, No. 1, 3d Range, No. 1, 3d Range, No. 1, 3d Range, No. 2d Range, No. 3d Range, No. 3d Range, No. 1, 3d Range, No. 1, 3d Range, No. 1, 3d Range, No. 2d Range, No. 3d Range, No. 3d Range, No. 4d Hebron, No. 8d Sord, Norway, Nor | Eastman & Bradley's Gt | 44 | | |
| Buckfield, 1,514 Turner, 2,220 Livermore, 2,453 Hiram, 1,026 Bethel, 1,620 Brownfield, 936 Dixfield, 889 Porter, 841 Holmes, 71 Rumford, 1,126 Andover West Surplus, 119 Newry, 345 Weld, 478 Riley, 57 No. 1, 1st Range, 223 Howard's Gore Planta. 127 Township Letter E, 49 Denmark, 954 Andover, 399 Sumner, 1,098 Andover North Surplus, 26 Woodstock, 573 No. 5, 2d Range, 13 Chandler's Gore, 60 No. 5, 1st Range, 38 Plantation No. 2, 211 Township Letter B, 109 Peru, 666 No. 1, 3d Range, 125 Hartford, 1,294 No. 8, 200 Norway, 1,713 Carthage, 343 Greenwood, 695 <tr< td=""><td>Fryeburg Addition.</td><td></td><td></td><td>2,306</td></tr<> | Fryeburg Addition. | | | 2,306 |
| Livermore, 2,453 Hiram, 1,026 Bethel, 1,620 Brownfield, 936 Dixfield, 889 Porter, 841 Holmes, 71 Rumford, 1,126 Andover West Surplus, Weld, 765 Berlin, 478 Riley, 57 No. 1, 1st Range, 114 Hamlin's Gore Planta. 127 Township Letter E, Andover, 399 Andover North Surplus, No. 5, 2d Range, 114 Hamlin's Gore Planta. 77 Township Letter E, 399 Andover North Surplus, No. 5, 1st Range, 13 Chandler's Gore, 60 No. 5, 1st Range, 13 Chandler's Gore, 60 No. 1, 3d Range, 125 No. 1, 3d Range, 125 No. 7, 122 Hebron, 915 No. 8, 200 Norway, 1,713 Carthage, 333 Carthage, 343 Greenwood, 695 Jay, 1,276 Batchelder's Grant, 124 Canton, 746 | Buckfield. | | | 2.220 |
| Bethel, 1,620 Brownfield, 936 Dixfield, 889 Porter, 841 Holmes, 71 Rumford, 1,126 Andover West Surplus, 119 Newry, 345 Weld, 765 Gilead, 377 Berlin, 478 Riley, 57 No. 1, 1st Range, 223 Howard's Gore Planta. 127 Township Letter E, 49 Denmark, 954 Andover, 399 Sumner, 1,098 Andover North Surplus, 26 Woodstock, 573 No. 5, 2d Range, 13 Chandler's Gore, 60 No. 5, 2d Range, 38 Plantation No. 2, 211 Township Letter B, 109 Peru, 666 No. 1, 3d Range, 125 Hartford, 1,294 No. 7, 122 Hebron, 915 No. 8, 200 Norway, 1,713 Carthage, 333 Oxford, 1,116 Me | | | | |
| Dixfield, | | | | 936 |
| Holmes, Andover West Surplus, Weld, 765 Gilead, 377 Berlin, 478 Riley, 57 No. 1, 1st Range, 223 Howard's Gore Planta. 127 No. 3, 2d Range, 114 Hamlin's Gore Planta. 77 Township Letter E, 49 Denmark, 954 Andover, 399 Sumner, 1,098 Andover North Surplus, No. 5, 2d Range, 13 Chandler's Gore, 60 No. 5, 1st Range, 13 Chandler's Gore, 60 No. 1, 3d Range, 125 Hartford, 1,294 No. 7, 122 Hebron, 915 No. 8, 200 Norway, 1,713 Carthage, 333 Oxford, 1,116 Mexico, 343 Greenwood, 695 Jay, 1,276 Batchelder's Grant, 124 Canton, 746 | | 889 | Porter. | |
| Andover West Surplus, Weld, 765 Gilead, 377 Berlin, 478 Riley, 57 No. 1, 1st Range, 223 Howard's Gore Planta. 127 No. 3, 2d Range, 114 Hamlin's Gore Planta. 77 Township Letter E, 49 Denmark, 954 Andover, North Surplus, No. 5, 2d Range, 13 Chandler's Gore, 60 No. 5, 1st Range, 38 Plantation No. 2, 211 Township Letter B, 109 Peru, 666 No. 1, 3d Range, 125 Hartford, 1,294 No. 7, 122 Hebron, 915 No. 8, 200 Norway, 1,713 Carthage, 333 Oxford, 1,116 Mexico, 343 Greenwood, 695 Jay, 1,276 Batchelder's Grant, 746 | | 71 | Rumford. | |
| Weld, Berlin, Berlin, Berlin, Berlin, Berlin, Mo. 1, 1st Range, No. 1, 1st Range, No. 3, 2d Range, Township Letter E, Andover, Andover, Andover, Surplus, No. 5, 2d Range, No. 5, 1st Range, No. 5, 1st Range, No. 5, 1st Range, No. 1, 3d Range, No. 1, 3d Range, No. 1, 3d Range, No. 1, 3d Range, No. 7, No. 8, 200 Norway, No. 8, 200 Norway, 1,713 Carthage, Mexico, Jay, 1,276 Rales Mexico, No. 1,24 Rales Mexico, No. 1,24 Rales Mexico, No. 1,26 Rales Mexico, No. 1,276 Rales Mexico, No. 2, 211 | | 119 | | |
| Berlin, 478 Riley, 57 No. 1, 1st Range, 223 Howard's Gore Planta. 127 No. 3, 2d Range, 114 Hamlin's Gore Planta. 77 Township Letter E, 49 Denmark, 954 Andover, 399 Sumer, 1,098 No. 5, 2d Range, 13 Chandler's Gore, 60 No. 5, 1st Range, 38 Plantation No. 2, 211 Township Letter B, 109 Peru, 666 No. 1, 3d Range, 125 Hartford, 1,294 No. 8, 200 Norway, 1,713 Carthage, 333 Oxford, 1,116 Mexico, 343 Greenwood, 695 Jay, 1,276 Batchelder's Grant, 124 | Weld. | | | |
| No. 1, 1st Range, 223 Howard's Gore Planta. 127 No. 3, 2d Range, 114 Hamlin's Gore Planta. 77 Township Letter E, 49 Denmark, 954 Andover, 399 Sumner, 1,098 No. 5, 2d Range, 13 Chandler's Gore, 60 No. 5, 1st Range, 38 Plantation No. 2, 211 Township Letter B, 109 Peru, 666 No. 1, 3d Range, 125 Hartford, 1,294 No. 8, 200 Norway, 1,713 Carthage, 333 Oxford, 1,116 Mexico, 343 Greenwood, 695 Jay, 1,276 Batchelder's Grant, 124 | | | | |
| No. 3, 2d Range, Township Letter E, Andover, Andover, Solution Surplus, No. 5, 2d Range, No. 5, 2d Range, No. 5, 1st Range, Township Letter B, No. 1, 3d Range, No. 1, 3d Range, No. 7, No. 8, Carthage, Mexico, Jay, Canton, 114 Hamlin's Gore Planta. 77 49 Denmark, Sumner, 1,098 Woodstock, Chandler's Gore, 60 Plantation No. 2, 211 Peru, 666 No. 1, 2d Range, 125 Hartford, 1,294 Hebron, 915 No. 8, 200 Norway, 1,713 Greenwood, 343 Greenwood, Batchelder's Grant, 124 Canton, 746 | | 223 | Howard's Gore Planta | |
| Township Letter E, 49 Denmark, 954 Andover, 399 Sumner, 1,098 Andover North Surplus, 26 Woodstock, 573 No. 5, 2d Range, 13 Chandler's Gore, 60 No. 5, 1st Range, 38 Plantation No. 2, 211 Township Letter B, 109 Peru, 666 No. 1, 3d Range, 125 Hartford, 1,294 No. 8, 200 Norway, 1,713 Carthage, 333 Oxford, 1,116 Mexico, 343 Greenwood, 695 Jay, 1,276 Batchelder's Grant, 124 Canton, 746 | | | | |
| Andover, 399 Sumner, 1,098 Andover North Surplus, No. 5, 2d Range, 13 Chandler's Gore, 60 No. 5, 1st Range, 38 Plantation No. 2, 211 Township Letter B, 109 Peru, 666 No. 1, 3d Range, 125 Hartford, 1,294 No. 7, 122 Hebron, 915 No. 8, 200 Norway, 1,713 Carthage, 333 Oxford, 1,116 Mexico, 343 Greenwood, 695 Jay, 1,276 Batchelder's Grant, 746 Canton, 746 | | | | |
| Andover North Surplus, No. 5, 2d Range, 13 Chandler's Gore, 60 No. 5, 1st Range, 38 Plantation No. 2, 211 Township Letter B, 109 Peru, 666 No. 1, 3d Range, 125 Hartford, 1,294 No. 7, 122 Hebron, 915 No. 8, 200 Norway, 1,713 Carthage, 333 Oxford, 1,116 Mexico, 343 Greenwood, 695 Jay, 1,276 Batchelder's Grant, Canton, 746 | Andover, | | | 1.098 |
| No. 5, 2d Range, 13 Chandler's Gore, 60 No. 5, 1st Range, 38 Plantation No. 2, 211 Township Letter B, 109 Peru, 666 No. 1, 3d Range, 125 Hartford, 1,294 No. 7, 122 Hebron, 915 No. 8, 200 Norway, 1,713 Carthage, 333 Oxford, 1,116 Mexico, 343 Greenwood, 695 Jay, 1,276 Batchelder's Grant, 124 Canton, 746 | Andover North Surplus, | | | 573 |
| No. 5, 1st Range, 38 Plantation No. 2, 211 Township Letter B, 109 Peru, 666 No. 1, 3d Range, 125 Hartford, 1,294 No. 7, 122 Hebron, 915 No. 8, 200 Norway, 1,713 Carthage, 333 Oxford, 1,116 Mexico, 343 Greenwood, 695 Jay, 1,276 Batchelder's Grant, 124 Canton, 746 | No. 5, 2d Range, | 13 | Chandler's Gore, | 60 |
| Township Letter B, 109 Peru, 666 No. 1, 3d Range, 125 Hartford, 1,294 No. 7, 122 Hebron, 915 No. 8, 200 Norway, 1,713 Carthage, 333 Oxford, 1,116 Mexico, 343 Greenwood, 695 Jay, 1,276 Batchelder's Grant, 124 Canton, 746 — | No. 5, 1st Range, | 38 | Plantation No. 2, | 211 |
| No. 1, 3d Range, 125 Hartford, 1,294 No. 7, 122 Hebron, 915 No. 8, 200 Norway, 1,713 Carthage, 333 Oxford, 1,116 Mexico, 343 Greenwood, 695 Jay, 1,276 Batchelder's Grant, 124 Canton, 746 | Township Letter B, | 109 | Peru, | |
| No. 7, 122 Hebron, 915 No. 8, 200 Norway, 1,713 Carthage, 333 Oxford, 1,116 Mexico, 343 Greenwood, 695 Jay, 1,276 Batchelder's Grant, 124 Canton, 746 — | No. 1, 3d Range, | | | 1,294 |
| Carthage, 333 Oxford, 1,116 Mexico, 343 Greenwood, 695 Jay, 1,276 Batchelder's Grant, 124 Canton, 746 — | | 122 | Hebron, | |
| Carthage, 333 Oxford, 1,116 Mexico, 343 Greenwood, 695 Jay, 1,276 Batchelder's Grant, 124 Canton, 746 — | No. 8, | 200 | Norway, | 1,713 |
| Mexico, 343 Greenwood, 695 Jay, 1,276 Batchelder's Grant, 124 Canton, 746 — | Carthage, | 333 | Oxford, | |
| Jay, 1,276 Batchelder's Grant, 124 Canton, 746 | Mexico, | | | |
| Canton, 746 —— | Jay, | | | 124 |
| | Canton, | 74 6 | | |
| | Albany, | 387 | | 35,211 |

COUNTY OF SOMERSET.

| Fairfield, | 2,002 | Boies' Stand, | 2 |
|----------------|-------|-------------------------|-------|
| Milburn, | 1,006 | Holden's Plantation, | 14 |
| Madison, | 1,272 | Gilman Pond Plantation, | 335 |
| Canaan, | 1,076 | East Pond Plantation, | 290 |
| Chandlerville, | 172 | North Salem, | 389 |
| Cornville, | 1,104 | Embden, | 894 |
| Pittsfield, | 610 | New Portland, | 1,214 |

10*

COUNTY OF SOMERSET, (CONTINUED.)

| Towns. | Population. | Towns. | Population. |
|----------------------|-----------------|-------------------|-------------|
| Hartland, | | Kingfield, | 554 |
| Palmyra, | | Freeman, | 724 |
| Corinna, | 1,079 | Avon, | 745 |
| St. Albans, | 920 | New Vineyard, | 869 |
| Ripley, | 644 | Industry, | 902 |
| Parkman, | 802 | Strong, | 985 |
| Abbot, | | Phillips, | 954 |
| Monson, | 411 | Concord, | 391 |
| Township No. 8,8tl | Range, 21 | Mercer, | 1,210 |
| Vaughan's No. 8, 9 | th " 30 | Anson, | 1,532 |
| Township No. 9, 9t | h " 10 9 | Athens, | 1,200 |
| Haskell's Plantation | o, 47 | Harmony, | 925 |
| Norridgewock, | 1,710 | | 768 |
| Starks, | 1,471 | Brighton, | 722 |
| Bloomfield, | 1,072 | Bingham, | 537 |
| No. 3, 3d Range, | 56 | Wellington, | 639 |
| No. 4, 4th Range, | 32 | Moscow, | 405 |
| Jerusalem Plantatio | on, 63 | No. 3, 3d Range, | 195 |
| Keen's Plantation, | 17 | No. 3, 2d Range, | 66 |
| Township No. 1, 2d | IR., 193 | No. 3, 4th Range, | 25 |
| Township No. 1, 3 | d R., 62 | No. 2, 2d Range, | 60 |
| Smith's Plantation, | 41 | | 74 |
| Township No. 1, 4t | hR. | No. 1, 4th Range, | -41 |
| Bingham's Purch | | , , | |
| Dead River Settlen | | Lije | 35,787 |

COUNTY OF PENOBSCOT.

| Newport, | 897 | Corinth, 712 |
|-------------------------|------|--------------------------|
| Dixmont, | 945 | Charleston, 859 |
| Etna, | -362 | Dexter, 885 |
| Stetson, | 114 | Exeter, 1,439 |
| Hermon, | 535 | Selec, 906 |
| Carmel, | | Bowerbank Plantation, 49 |
| Plymouth, | 504 | Williamsburg, 227 |
| Orono, | | Mílo, 381 |
| Argyle, | 326 | Brownville, 402 |
| Plantation of Sunkhaze, | 250 | Maxfield, 186 |

COUNTY OF PENOBSCOT, (CONTINUED.)

| | | DOODI, (CONTINUED.) | |
|--------------------------------------------------------------------------------------------------------------------------------------------------------------------------------------------------------------------------------------------------------------------------------------------------------------------------------------------------------------------------------------------------------------------------------------------------------------------------------------------------------------------------------------------------------------------------------------------------------------------------------------------------------------------------------------------------------------------------------------------------------------------------------------------------------------------------------------------------------------------------------------------------------------------------------------------------------------------------------------------------------------------------------------------------------------------------------------------------------------------------------------------------------------------------------------------------------------------------------------------------------------------------------------------------------------------------------------------------------------------------------------------------------------------------------------------------------------------------------------------------------------------------------------------------------------------------------------------------------------------------------------------------------------------------------------------------------------------------------------------------------------------------------------------------------------------------------------------------------------------------------------------------------------------------------------------------------------------------------------------------------------------------------------------------------------------------------------------------------------------------------|-------------|-------------------------|-----------|
| Towns. Por | rulation. | Towns. Po | pulation. |
| Kirkland, | 249 | Towns'p No. 2, or Oxfo | rd. 101 |
| Garland, | 621 | Howland. | 329 |
| No. 1, old Indian Purch | ase, 80 | Township No. 1. 8th | 1 |
| Klimarnock, | 138 | Range, west of Pe- | |
| Hammond Track, | 81 | | 171 |
| Hampden, | 2,020 | Township No. 4, or In- | |
| Newburg, | 626 | gersoll's. | 197 |
| Brewer, | 1,078 | Drew's Township, Mat- | . 7 |
| Orrington, | 1,234 | tawamkeag, | 16 |
| Eddington, | | Wytopidlock, | 11 |
| No. 4, | 220 | Grand Falls, (west bran | ch.\ 10 |
| Jarvis's Gore, | 115 | East branch of Penob- | |
| Bangor, | 2,867 | scot river, | 4 |
| Grand Falls, | 10 | Madawaska | 2,487 |
| East of Cold Stream Por | nd, 87 | Foxcroft. | 677 |
| Cold Stream, | 275 | Guilford, | 655 |
| Indian Township, No. 1 | | Sangerville, | 776 |
| Herd's Ridge, | 91 | Dover, | 1,042 |
| Snowsville, | 43 | Atkinson, | 418 |
| Passadumkeag, | 2 69 | Boydstown, | 123 |
| Township No. 1, Old In- | | Blakesburg Plantation, | 403 |
| _ dian Pur., (Olamon,) | | Levant, | 747 |
| No. 2, Old Indian Pur., | | Dutton, | 443 |
| No. 5, (Mattakeunk,) | 52 | | 440 |
| Lincoln, | 404 | | 31,530 |
| The state of the s | | | 02,000 |

COUNTY OF WALDO.

| | O O D I I I C | T II HILDO | |
|------------|---------------|---------------|-------|
| Palermo, | 1,257 | Islesborough, | 674 |
| Freedom, | 867 | Camden, | 2,200 |
| Liberty, | 676 | Swanville, | 633 |
| Montville, | | Knox, | 666 |
| Belfast, | | Frankfort, | 2,487 |
| Belmont, | 1,042 | Prospect, | 2,383 |
| Waldo, | 534 | Lincolnville, | 1,702 |
| Unity, | | Northport, | 1,083 |
| Troy, | | Hope, | 1,541 |
| Burnham, | 409 | Appleton. | 735 |

COUNTY OF WALDO, (CONTINUED.)

| Towns. | Population. | Towns. | Population. |
|------------|-------------|---------------|-------------|
| Monroe, | 1,080 | Searsmont, | 1,151 |
| Jackson, | 493 | | <u> </u> |
| Thorndike, | 652 | Acceptance of | 29,788 |
| Brooks, | 601 | | |

RECAPITULATION.

| | 16.8 | | LLUMM. | TTOIL | | |
|-------------|------|------------|--------|-------|-----|-------------|
| Counties. | | | | | | Population. |
| York, | m | _ | - | - | | 51,792 |
| Cumberland. | • | | - | - | - , | 60,102 |
| Lincoln, | _ | | - | | _ | 57,183 |
| Hancock, | | - | | - | | 24,336 |
| Washington, | | - 100 ft 4 | • | _ | " | 21,294 |
| Kennebec, | _ | _ | • | - | _ | 52,484 |
| Oxford, | - | _ | _ | | | 35,211 |
| Somerset, | - | _ | | | - | 35,787 |
| Penobscot, | | - | - | | _ | 31,530 |
| Waldo, | - | - | - | - | - | 29,788 |
| Total. | | · . | . • | - | - | 399,437 |

CENSUS OF 1840.

COUNTY OF YORK.

| Towns. | Population. | Towns. | Population. |
|-----------------|-------------|----------------|---------------|
| Acton, | | Lyman, | 1,478 |
| Alfred, | | Newfield, | 1,354 |
| Berwick, | | North Berwick, | 1,447 |
| Biddeford, | | Parsonsfield, | 2,442 |
| Buxton, | 2,687 | Saco, | 4,408 |
| Cornish, | 1,263 | Shapleigh, | 1,510 |
| Eliot, | 1.889 | Sanford, | 2,233 |
| Hollis, | 2,363 | South Berwick, | 2,314 |
| Kennebunk, | 2,323 | Waterborough, | 1,944 |
| Kennebunk-port, | | Wells, | 2,978 |
| Kittery, | | York, | 3,111 |
| Lebanon, | 2,273 | | - |
| Limerick, | 1,509 | | 54,023 |
| Limington, | 2,211 | | |

COUNTY OF CUMBERLAND.

| Baldwin, | 1.134 | Otisfield, | 1,307 |
|-----------------|-------|-----------------|--------|
| Bridgton, | | Poland, | 2,360 |
| Brunswick, | | Portland, city, | 15,218 |
| Cumberland, | 1,616 | Pownal, | 1,210 |
| Danville, | | Raymond, | 2,032 |
| Durham, | | Scarborough, | 2,173 |
| Falmouth, | | Sebago, | 707 |
| Freeport, | | Standish, | 2,198 |
| Gorham, | | Westbrook, | 4,116 |
| Gray, | | Windham, | 2,303 |
| Harpswell, | | New Gloucester, | 1,946 |
| Harrison, | | Cape Elizabeth, | 1,666 |
| Minot, | 3,550 | | |
| Naples, | 758 | | 68,660 |
| North Yarmouth. | 2.824 | | |

COUNTY OF LINCOLN.

| Towns. | Population. | \uparrow Towns. P | opulation. |
|---------------|-------------|------------------------|------------|
| Alna, | 989 | Topsham, | 1,883 |
| Bath, | 5,143 | Union, | 1,784 |
| Boothbay, | 2,631 | Waldoborough, | 3,661 |
| Bowdoin, | 2,073 | Webster, | 1,133 |
| Bowdoinham, | 2,402 | Warren. | 2,228 |
| Bremen, | 837 | Washington, | 1,600 |
| Bristol, | 2,946 | Westport, | 655 |
| Cushing, | 791 | Whitefield, | 2,142 |
| Dresden, | | Wiscasset, | 2,314 |
| Edgecomb, | | Woolwich, | 1,416 |
| Friendship, | | Patricktown plantation | . 506 |
| Georgetown, | 1.357 | Matinicus Island, | 177 |
| Jefferson, | 2.214 | Monhegan Island, | 77 |
| Lewiston, | 1.801 | Matinicus Rock, | 10 |
| Lisbon, | 1.531 | Matinic Island, | 19 |
| Newcastle, | 1.713 | Muscle Ridge Island, | 51 |
| Nobleborough, | 2.210 | Ragged Island, | 17 |
| Phipsburg, | 1.657 | Wooden Ball Island, | 9 |
| Richmond, | 1,604 | , totali Ball Ibland, | |
| St. George, | 2,094 | | 63,512 |
| Thomaston, | 6,227 | | 00,018 |

COUNTY OF HANCOCK.

| Aurora, | 140 | G-11: | 200 |
|------------------|-------|--------------------|-------|
| | 149 | Sullivan, | 650 |
| Amherst, | 196 | Surry, | 857 |
| Bluehill, | 1,891 | Waltham, | 232 |
| Brooksville, | 1,246 | Swan Island, | 284 |
| Bucksport, | 3,015 | Township No. 33. | 34 |
| Castine, | 1,188 | Township No. 21, | 37 |
| Cranberry Isles, | 238 | Township No. 2, | 27 |
| Dedham, | 455 | Plantation No. 1, | 88 |
| Deer Isle, | 2,841 | Strip North No. 1, | 23 |
| Eastbrook, | | Wetmore Isle, | 139 |
| Eden, | | Seaville, | 129 |
| Ellsworth, | | Plantation No. 7, | 61 |
| Franklin, | 502 | Plantation No. 10, | 19 |
| Gouldsborough, | 1,196 | Trenton, | 1.061 |

COUNTY OF HANCOCK, (CONTINUED.)

| Towns. | Population. | Towns. | Population. |
|--------------------|-------------|-----------------------------------------------------|-------------|
| Greenfield, | 223 | Bear Island, | 11 |
| Hancock, | 7 60 | Beach Island, | 8 |
| Mariaville, | 275 | Pickering's Island, | 14 |
| Mount Desert, | | Sprucehead Island, | 12 |
| Orland, | 1,418 | Little Sprucehead Isl | |
| Otis, | 8 8 | Butter Island, | 6 |
| Penobscot, | | Eagle Island, | 18 |
| Sedgwick, | 1,922 | Harbor Island, | 4 |
| Marshall's Island, | | Hog Island, | 12 |
| Duck Island, | 6 | Conway's Island, | 10 |
| Long Island, | | Hacketash Island, | 18 |
| Black Island, | | Wooden Ball Island, | 7 |
| Placentia Island, | | Matinicus Rock, | 10 |
| Conway's Island, | | Matinicus Island, | 182 |
| Calf Island, | | Holbrook Island, | 3 |
| John's Island, | 4 | | |
| Pond Island, | 11 | St. College St. | 28,646 |
| Harbor Island, | 9 | | |

COUNTY OF WASHINGTON.

| Addison, | 1,052 | Prescott, | 793 |
|---------------|-------------------|-------------------------|-----|
| Alexander, | | Topsfield, | 188 |
| Beddington, | | Wesley, | 255 |
| Baileyville, | | Whiting, | 460 |
| Baring, | | Plantation No. 23, | 122 |
| Calais, | 2.934 | East half Township No. | |
| Columbia, | 843 | 6, 2d Range, | 73 |
| Cooper, | | Hill's Gore, 4th Range, | 30 |
| Cutler, | 657 | No. 9, 2d Range, | 12 |
| Charlotte, | 666 | Fowler and Ely, 1st R. | |
| Cherryfield, | 1.003 | Township No. 1, | 13 |
| Crawford, | 300 | Township No. 9, 4th R. | 49 |
| Dennysville, | 378 | Danforth half Towns'p, | |
| Eastport, | 2.876 | 4th Range, | 45 |
| Edmunds, | | Township No. 9, 3d R., | 48 |
| Harrington, | 1.525 | Township No. 2, 2d R., | 53 |
| Jonesborough, | ⁻⁷ 392 | No. 3, 2d Range, | 47 |

COUNTY OF WASHINGTON. (CONTINUED.)

| Towns. | Population. | Towns. P | opulation. |
|---------------|-------------|----------------------|------------|
| Jonesport, | 576 | Hinkley Township No | o |
| Lubec. | 2,307 | 3, 1st Range, | 9 |
| Machias, | | Township No. 1, 2d R | , 12 |
| Machias Port, | 834 | Township No. 21, Eas | t- |
| Marion, | | ern Division, | 26 |
| East Machias, | 1,395 | Annsburg, | 23 |
| Northfield, | | Devereaux, | 30 |
| Pembroke, | 1,050 | Township No. 14, | 153 |
| Perry, | 1,008 | Township No. 18, | 35 |
| Princeton, | | Township No. 19, | 62 |
| Robbinston, | 822 | | |
| Steuben, | 884 | | 28,309 |

COUNTY OF KENNEBEC.

| Albion, | 1,624 | Readfield, | 2,037 |
|---------------|-------|-------------------------|--------|
| Augusta, | 5,314 | Rome, | 987 |
| Belgrade, | 1,748 | Sidney, | 2,190 |
| China, | 2,675 | Vassalborough, | 2,951 |
| Clinton, | 2,818 | Vienna, | 891 |
| Dearborn, | | Waterville, | 2,939 |
| Fayette, | 1.016 | Wayne, | 1,201 |
| Greene. | | Windsor, | 1,789 |
| Gardiner, | | Winthrop, | 1.915 |
| Hallowell, | 4,669 | Winslow, | 1,722 |
| Leeds. | | Clinton Gore, | 110 |
| Litchfield, | | Wales, | 656 |
| Monmouth, | | Territory N. of Albion, | 89 |
| Mount Vernon, | 1,475 | | |
| Pittston. | 2,460 | | 55,804 |
| | | | |

COUNTY OF OXFORD.

| Albany, | 691 | Peru, | 1,002 |
|-------------|-------|----------|-------|
| Andover, | 551 | Porter, | 1,133 |
| Bethel. | 1,994 | Roxbury, | 227 |
| Brownfield, | 1,360 | Rumford, | 1,444 |

| COUNTY | \mathbf{OF} | OXFORD, | (CONTINUED.) | |
|--------|---------------|---------|--------------|--|
|--------|---------------|---------|--------------|--|

| Towns. | D 1 12 | m (+ -1, -1, 0, 1, 0, 1, 1, 1, 1, 1, 1, 1, 1, 1, 1, 1, 1, 1, | _ |
|-----------------|------------------|--------------------------------------------------------------|--------------|
| | Population. | | Population. |
| Buckfield, | 1,629 | Stoneham, | 313 |
| Byron, | 219 | Stow, | 376 |
| Canton, | 919 | Sumner, | 1,269 |
| Denmark, | 1,143 | Sweden, | 670 |
| Dixfield, | 1,166 | Turner, | 2,479 |
| Fryeburg, | 1,536 | Waterford, | 1,381 |
| Greenwood, | ² 836 | Woodstock, | 819 |
| Gilead, | 313 | Township B, | 111 |
| Hartford, | 1,472 | No. 5, 1st Range, | 49 |
| Hebron, | 945 | No. 5, 2d Range, | 42 |
| Hiram, | 1.232 | Township C, | 29 |
| Howard's Gore, | 131 | Andover North Surpl | us, 45 |
| Hamlin's Grant, | 80 | Riley Township, | us, 45 51 |
| Lovel, | 941 | Letter A, No. 2, | |
| Livermore, | 0745 | N. 4 1. D | 54 |
| | 2,745 | No. 4, 1st Range, | 4 |
| Mexico, | 447 | Fryeburg Acad. Gran | it, 153 |
| Newry, | 463 | Number two, | 386 |
| Norway, | | Batchelder's Grant, | 3 |
| Oxford, | 1,246 | | |
| Paris, | 2,454 | | 38,389 |
| | , , | | 50,000 |

COUNTY OF SOMERSET.

| Anson, | 1.941 | No. 1, 2d Range, Pleas- | |
|----------------|--------------|--------------------------|----------------|
| Athens, | 1,427 | ant Ridge, | 167 |
| B.ngham, | 751 | No. 1, 3d Range West | 107 |
| Bloomfield, | 1.099 | Kennebec River, | 85 |
| Brighton, | 906 | NT 1 41 D | |
| | 503 | No. 1, 4th Range, | 10 |
| Canaan, | 1,379 | No. 1, 5th Range, Forks | |
| Cambridge, | 461 | Township, | 80 |
| Cencord, | 577 | Enchanted Stream, | 5 |
| Cornville, | 1,140 | Parlin Pond, | 9 |
| Chandlerville, | '37 2 | Jackman's Township, | 10 |
| Embden, | 993 | Holden Plantation, Moose | 10 |
| Fairfield, | 2.198 | River, | 65 |
| Hartland, | | (C 1, D 1 | 6 |
| Harmony, | 1.096 | Canada Line, No. 5, 3d | 1175. Q |
| Lexington, | 564 | Range, | 10 |
| 3 ·) | 1 7 | | 10 |
| | 11 | | |

| • • • • • • | | · · · · · · · · · · · · · · · · · · · | , |
|-------------------|-------------|---------------------------------------|-------------|
| Towns. | Population. | Towns. | Population. |
| Madison, | 1,701 | No. 2, 2d Range, | 139 |
| Maxfield, | 148 | No. 3, 3d Range, | 106 |
| Mercer, | 1,432 | Flag Staff Townshi | р, |
| Moscow, | 562 | No. 4, 4th Range, | 64 |
| New Portland, | | Spencer Stream, | 6 |
| Norridgewock, | 1,865 | Long Pond, | 1 |
| Palmyra, | 1,500 | No. 5, 2d Range, C | an- |
| Pittsfield, | 951 | ada Road, | 1 |
| Ripley, | 591 | No. 1,3d Range, E | ast |
| Solon, | 1,139 | Kennebec River, | 164 |
| St. Albans, | 1,564 | No. 1, 4th Range, E | ast |
| Starks, | 1,559 | Kennebec River, | 103 |
| Skowhegan, | 1,584 | , | |
| Smithfield, | 789 | | 33,912 |
| No. 1, 2d Range W | est | | • |
| Kennebec River, | 63 | | |
| * | | | |

COUNTY OF PENOBSCOT.

| Argyle, | 527 | Etna, | 745 |
|-----------------|-------|-------------------------|-------------|
| Bangor, city, | 8,634 | Eddington, | 595 |
| Bradford, | 1,001 | Edinburg, | 52 |
| Bradley, | 395 | Enfield, | 346 |
| Brewer, | 1,736 | Exeter, | 2,052 |
| Burlington, | 350 | Garland, | 1,065 |
| Carmel, | 521 | Glenburn, | 664 |
| Corinna, | 1,702 | Greenbush, | 260 |
| Corinth, | 1,318 | Hampden, | 2,663 |
| Charleston, | | Hermon, | 1,045 |
| Chester, | | Howland, | 312 |
| Dexter, | 1,464 | Kirkland, | 351 |
| Dixmont, | | Lagrange, | 3 36 |
| Lee, | 724 | Jarvis' Gore, | 185 |
| Levant, | | Township No. 3, | 22 |
| Lincoln, | 1,121 | Township No. 4, | 41 |
| Lowell, | | Township No. 3, R. 8th, | 29 |
| Maxfield, | | Lower Indian Township, | |
| Mattamiscontis, | 97 | W. Penobscot River, | 37 |

COUNTY OF PENOBSCOT, (CONTINUED.)

| | | Dood Ly (Colination Di) | |
|---------------|-------------|-------------------------|-----------|
| Towns. | Population. | Towns. Por | oulation. |
| Milford, | 474 | Indian Township No. 2 | . 6 |
| Newburg, | 963 | Hopkins' Acad. Grant, | ' š |
| Newport, | 1,138 | Letter A. | 29 |
| Orono, | 1,520 | Unincorporated Town- | |
| Orrington, | | ship N. of Lincoln, | 147 |
| Oldtown, | | West half of Township | |
| Passadumkeag, | 394 | | 187 |
| Plymouth, | 843 | Township No. 7, | 30 |
| Springfield, | 54 6 | | |
| Stetson, | 616 | | 45,705 |
| | | | |

COUNTY OF WALDO.

| Appleton, | 891 | Monroe, | 1,602 |
|---------------|-------|-------------------|--------|
| Belfast, | | Montville, | 2,153 |
| Belmont, | 1,378 | Northport, | 1,207 |
| Brooks, | 910 | Palermo, | 1,594 |
| Burnham, | 609 | Prospect, | 3,492 |
| Camden, | | Searsmont, | 1,374 |
| Frankfort, | | Swanville, | 919 |
| Freedom, | 1,153 | Thorndike, | 897 |
| Hope, | | Troy, | 1,376 |
| Islesborough, | | Unity, | 1,467 |
| Jackson, | | Vinalhaven, | 1,950 |
| Knox, | 897 | Waldo Plantation, | 721 |
| Liberty, | 895 | , and a remove, | |
| Lincolnville, | 2,048 | | 41,535 |
| • | • | | ,000 |

COUNTY OF PISCATAQUIS.

| Abbot, | 661 | Guilford, | 892 |
|-------------|-------|-------------|-----|
| Atkinson, | 704 | Greenville, | 128 |
| Barnard, | 153 | Kilmarnock, | 319 |
| Bowerbank, | 165 | Kingsbery, | 227 |
| Blanchard, | 270 | Monson, | 548 |
| Brownville, | 568 | Milton, | 469 |
| Dover, | 1,597 | Milo, | 756 |

COUNTY OF PISCATAQUIS, (CONTINUED.)

| COUNTI | OI IIDOM. | 111 Q 0 12, (001 | 122.0221) |
|---------------|-------------|-------------------------|--------------|
| Towns. | Population. | Towns. | Population. |
| Elliotsville, | 60 | Parkman, | 1,205 |
| Foxcroft, | 926 | Sangerville, | 1,197 |
| Sebec, | 1,116 | Township No. | 3, 3d R., 28 |
| Shirley, | 190 | Plantation No. | 8, 31 |
| Wellington, | 722 | Letter B. 10th | Range, 5 |
| Wilson, | 70 | | |
| Williamsburg, | 131 | | 13,138 |

COUNTY OF FRANKLIN.

| Avon, | 827 | Weld, | 1,045 |
|---------------|-------------|-------------------------|--------|
| Berlin. | 442 | Wilton, | 2,198 |
| Carthage, | 522 | No. 3, 2d Range, | 47 |
| | 1,098 | No. 4, 2d Range, | 6 |
| | 2,613 | No. 4, 1st Range, | 4 |
| Freeman, | 838 | Bigelow Township, | 37 |
| Industry, | 1,035 | Township Letter E, | 77 |
| Jay, | 1,750 | Township No. 2, 2d R., | 82 |
| Kingfield, | 671 | Township No. 1, 4th R., | 163 |
| Madrid. | 368 | Township No. 1, 3d R., | 52 |
| New Sharon, | 1,829 | Township No. 3, 1st R., | 7 |
| New Vineyard, | 927 | Township No. 2, 1st R., | 9 |
| | 1,312 | Township No. 2, 3d R., | 216 |
| Salem, | 5 61 | _ | |
| Strong, | 1,109 | 5 | 20,800 |
| Temple, | 955 | | |

COUNTY OF AROOSTOOK.

| Amity, | 169 | New Limerick, | 123 |
|------------------------|-------|--------------------------|-----|
| Belfast Acad. Grant, | 141 | Letter A, 1st Range, | 177 |
| Hodgdon, | 665 | Williams College Grant, | 85 |
| Houlton, | 1,597 | Bridgewater Acad. Grant, | 51 |
| Township No. 5, 3d R., | | Framingham Acad. Grant, | 16 |
| Township A, 2d Range, | | Westfield Acad. Grant, | 3 |
| Weston, | 249 | Letter A, 5th Range, | 15 |
| Township No. 2, 2d R., | 43 | No. 1, 5th Range, | 22 |

| COUNTY OF A | ROO | STOOK, (CONTINUED.) | |
|------------------------------|-------|-------------------------------|------|
| Towns. Popula | tion. | Towns, Populati | ion. |
| Linneus, | 311 | Benedicta. or No, 2, 5th R. 2 | 222 |
| Township No. 11, 1st R., | 66 | | 00 |
| Township No. 1, 4th R., | 69 | No. 4, 5th R., | 94 |
| Township No. 2, 3d R., | 14 | No. 6, 5th Range, | 43 |
| Township No. 1, 2d R., | 104 | | 48 |
| Township No. 1, 3d R., | 24 | No. 10, 5th Range, or | |
| Orient Gore, | 68 | | 40 |
| Township No. 9, | 50 | No. 11, 5th Range, | 45 |
| Township No. 3, 2d R., | | | 66 |
| Smyrna, | 184 | | 58 |
| Letter K, 2d Range, | 96 | | 50 |
| Plymouth and Eaton Gran | t, 63 | Madawaska south of the | |
| Letters H and J, 1st and | | St. John river, 1,5 | 84 |
| 2d Ranges, | | Madawaska north of the | |
| Plymouth Grant, | 200 | St. John river, 1,8 | 76 |
| Letter G, | 27 | | |
| Fort Fairfield, or letter D, | 26 | 9,4 | 13 |

| RECAPITULATION. | | | | | | |
|-----------------|-----|---|---|---|---|-------------|
| Counties. | | | | | | Population. |
| York, | - | - | - | - | _ | 54,023 |
| Cumberland, | - | - | - | - | - | 68,660 |
| Lincoln, | - | - | - | - | - | 63,512 |
| Hancock, | - | ~ | - | - | - | 28,646 |
| Washington, | - | - | • | - | - | 28,309 |
| Kennebec, | - | - | - | - | - | 55,804 |
| Oxford, | - | - | - | - | - | 38,339 |
| Somerset, | - | - | - | - | - | 33,912 |
| Penobscot, | - | - | - | - | | 45,705 |
| Waldo, | - | - | • | - | • | 41,535 |
| Piscataquis, | - | - | - | - | - | 13,138 |
| Franklin, | - | - | - | - | - | 20,800 |
| Aroostook, | - , | - | • | - | - | 9,413 |
| Total, | | | - | | | 501.796 |

VALUATION OF 1841.

COUNTY OF YORK.

| Towns. | Polls. | Estate. |
|-----------------|--------|-------------|
| Acton, | 271 | 198,762 |
| Alfred, | 240 | 208,855 |
| Berwick, | 237 | 198,702 |
| Biddeford, | 479 | 323,798 |
| Buxton, | 451 | 364,317 |
| Cornish, | 226 | 160,554 |
| Eliot, | 325 | 297,438 |
| Hollis, | 504 | 289,087 |
| Kennebunk, | 359 | 442,901 |
| Kennebunk Port, | 515 | 449,901 |
| Kittery, | 375 | 215,787 |
| Lebanon, | 366 | 288,337 |
| Limerick, | 245 | 229,339 |
| Limington, | 386 | 322,344 |
| Lyman, | 246 | 194,313 |
| Newfield, | 230 | 172,206 |
| North Berwick, | 245 | 281,976 |
| Parsonsfield, | 430 | 369,712 |
| Saco, | 645 | 911,849 |
| Shapleigh, | 264 | 185,046 |
| Sanford, | 336 | 320,613 |
| South Berwick, | 364 | 366,063 |
| Waterborough | 335 | 209,159 |
| Wells, | 475 | 370,552 |
| York, | 565 | 417,029 |
| | 9,114 | \$7,728,640 |

VALUATION.

COUNTY OF CUMBERLAND.

| Towns. | Polis. | Estate. |
|-----------------|--------|--------------|
| Baldwin, | 197 | 172,097 |
| Bridgton, | 357 | 355,574 |
| Brunswick, | 730 | 815,178 |
| Cape Elizabeth, | 274 | 146,127 |
| Casco, | 167 | 135,694 |
| Cumberland, | 238 | 256,667 |
| Danville, | 210 | 187,239 |
| Durham, | 337 | 289,614 |
| Falmouth, | 332 | 269,765 |
| Freeport, | 523 | 426,103 |
| Gorham, | 532 | 571,945 |
| Gray, | 293 | 281,304 |
| Harpswell, | 284 | 220,113 |
| Harrison, | 232 | 171,178 |
| Minot, | 640 | 563,501 |
| Naples, | 168 | 111,900 |
| North Yarmouth, | 503 | 520,726 |
| New Gloucester, | 425 | 331,674 |
| Otisfield, | 227 | 214,941 |
| Poland, | 338 | 308,763 |
| Portland, city, | 2,511 | 3,106,514 |
| Pownal, | 220 | 197,765 |
| Raymond, | 159 | 141,803 |
| Scarborough, | 380 | 324,713 |
| Sebago, | 145 | 74,080 |
| Standish, | 365 | 326,299 |
| Westbrook, | 712 | 656,403 |
| Windham, | 367 | 324,360 |
| | 11,866 | \$11,502,040 |

COUNTY OF LINCOLN.

| Alna, | 212 | 206,998 |
|-----------|--------|-----------|
| Arrowsic, | 78 | 49,072 |
| Bath, | 797 | 1,189,797 |
| • | 1 .001 | 100,100 |

COUNTY OF LINCOLN, (CONTINUED.)

| Towns. | Polls. | Estate. |
|-------------------------|--------|-----------------|
| Boothbay, | 470 | 202,568 |
| Bowdoin. | 292 | $238,\!885$ |
| Bowdoinham, | 350 | 307,529 |
| Bremen, | 135 | $103,\!568$ |
| Bristol. | 533 | 334,03 7 |
| Cushing, | 160 | 95,080 |
| Dresden, | 313 | 284,604 |
| Edgecomb, | 241 | 140,857 |
| Friendship, | 148 | $68,\!505$ |
| Georgetown, | 151 | 98,146 |
| Jefferson, | 378 | 255,418 |
| Lewiston, | 295 | 286,939 |
| Lisbon, | 258 | 183,434 |
| Newcastle, | 294 | 331,957 |
| Nobleborough, | 372 | 395,028 |
| Phipsburg, | 315 | 192,990 |
| Richmond, | 275 | 229,027 |
| St. George, | 350 | 162,516 |
| Thomaston, | 1,137 | 1,085,823 |
| | 384 | 428,931 |
| Topsham, | 356 | 324,415 |
| Union, Waldoborough, | 708 | 708,794 |
| Webster, | 183 | 173,663 |
| • • | 425 | 449,972 |
| Warren, | 267 | 175,780 |
| Washington, | 96 | 75,460 |
| Westport, | 364 | 302,186 |
| Whitefield, | 441 | 411,831 |
| Wiscasset, | 276 | 249,413 |
| Woolwich, | 89 | 48,461 |
| Patricktown, | 14 | 10,095 |
| Monhegan Isle, | | |
| | 11,155 | \$9,801,779 |

COUNTY OF HANCOCK.

| Aurora, | | 1 | 25 | 19,349 |
|----------|--|---|-----|--------|
| Amherst. | | 4 | 391 | 21,191 |

COUNTY OF HANCOCK, (CONTINUED.)

| Towns. | Polls. | Estate. |
|-------------------------------|--------|-------------|
| Bluehill, | 362 | 288,171 |
| Brooksville, | 214 | 75,490 |
| Bucksport, | 618 | 408,362 |
| Castine, | 227 | 322,848 |
| Cranberry Isles, | 51 | 42,483 |
| Dedham, | 78 | 40,631 |
| Deer Isle, | 498 | 208,155 |
| Eastbrook, | 28 | 14,525 |
| Eden, | 198 | 90,328 |
| Ellsworth, | 455 | 322,943 |
| Franklin, | 96 | 60,235 |
| Gouldsborough, | 231 | 86,738 |
| Greenfield, | 42 | 14,805 |
| Hancock, | 149 | 76,443 |
| Mariaville, | 53 | 25,660 |
| Mount Desert, | 332 | 192,716 |
| Orland, | 273 | 216,972 |
| Otis, | 22 | 14,952 |
| Penobscot, | 273 | 146,696 |
| Seaville, | 27 | 28,884 |
| Sedgwick, | 371 | 211,858 |
| Sullivan, | 146 | 100,701 |
| Surry, | 164 | 110,486 |
| Trenton, | 183 | 117,547 |
| Waltham, | 47 | 24,644 |
| Swan Island, Wetmore Isle, | 47 | 20,279 |
| | 35 | 26,487 |
| No. 1, North Division, | 22 | 8,795 |
| | 5,306 | \$3,339,374 |
| Wild Land, | / | 89,568 |
| | | \$3,428,942 |

Wild Land in the County of Hancock.

| No. and Range. | Description. | Acres. | Value. | | | |
|------------------|-----------------|----------------|--------------|--|--|--|
| No. 7, No. 8, | South Division, | 20,475 $9,600$ | 1,919 896 | | | |

Wild Land in the County of Hancock, (Continued.)

| No. and Range. | Description. | Acres. | Value. |
|----------------|-----------------------------|--------|------------|
| No. 10, | Adjoining Steuben, | 23,936 | 2,265 |
| No. 16, | Middle Division, | 23,040 | 5,004 |
| No. 21, | " " | 23,040 | 5,004 |
| No. 22, | " " | 23,040 | 5,004 |
| No. 28, | " " | 23,040 | 5,004 |
| No. 32, | " " | 23,040 | 5,004 |
| No. 33, | 46 46 | 23,040 | 5,004 |
| No. 34, | " | 23,040 | 5,004 |
| No. 35, | | 23,040 | 5,004 |
| No. 39, | " " | 23,040 | 5,004 |
| No. 40, | 66 66 | 23,040 | 5,004 |
| No. 41, | " " | 23,040 | 8,000 |
| No. 2, | North Division, | 23,040 | 5,004 |
| , | Strip North of No. 3, | 7,884 | 1,813 |
| | Strip North of No. 4, | 7,884 | 1,813 |
| | Butter Island. | 240 | 960 |
| | Eagle Island, | 240 | 720 |
| * | Sprucehead and Bear Island, | 172 | 516 |
| | Beech Island. | 96 | 288 |
| | Hog Island, | 75 | 450 |
| | Bradbury Island, | 140 | 420 |
| | Pond and Western Islands, | 65 | 130 |
| | Little Sprucehead Island, | 60 | 130 120 |
| | Pond Island, | | 414 |
| | Calf Island, | 207 | |
| | West Black Island, | 256 | 256 |
| | | 150 | 7 5 |
| | East Black Island, | 300 | 75 |
| | Placentia Island, | 500 | 125 |
| | Long Island, | 500 | 250 |
| | Old Harbor Island, | 150 | 75 |
| | Marshal's Island, | 375 | 375 |
| | Great Duck Island, | 100 | 25 |
| | Matinicus Island, | 744 | 744 |
| T 6 | Pickering's Island, | 150 | 300 |
| No. 3, | North Division, | 23,040 | 5,750 |
| No. 4, | North Division, | 23,040 | 5,750 |
| | | | \$89,568 |

COUNTY OF WASHINGTON.

| 210 106 31 66 66 544 175 110 140 127 190 46 67 285 476 52 | 48,464 20,141 24,364 42,504 323,490 116,291 38,955 65,987 47,559 131,416 24,676 53,168 199,549 333,286 51,021 |
|--------------------------------------------------------------------------------------------------------|---------------------------------------------------------------------------------------------------------------------------------------------------------|
| 31 66 66 544 175 110 140 127 190 46 667 285 476 | 48,464 20,141 24,364 42,564 42,364 416,291 38,955 65,987 47,559 131,416 24,676 53,166 199,549 333,286 51,021 |
| 666 666 544 175 110 140 127 190 46 67 285 476 | 20,141 24,364 42,504 323,490 116,291 38,955 65,987 47,559 131,416 24,676 53,168 199,549 333,286 51,021 |
| 666 544 175 110 140 127 190 46 67 285 476 52 | 24,364 42,504 323,490 116,291 38,955 65,987 47,559 131,416 24,676 53,168 199,549 333,286 51,021 |
| 544 175 110 140 127 190 46 67 285 476 52 | 42,504 323,490 116,291 38,955 65,987 47,559 131,416 24,676 53,168 199,549 333,286 51,021 |
| 175 110 140 127 190 46 67 285 476 | 116,291 38,955 65,987 47,559 131,416 24,676 53,168 199,549 333,286 51,021 |
| 110 140 127 190 46 67 285 476 52 | 116,291 38,955 65,987 47,559 131,416 24,676 53,168 199,549 333,286 51,021 |
| 140 127 190 46 67 285 476 52 | 65,987 47,559 131,416 24,676 53,168 199,549 333,286 51,021 |
| 127 190 46 67 285 476 52 | 47,559 131,416 24,676 53,168 199,549 333,286 51,021 |
| 190 46 67 285 476 52 | 47,559 131,416 24,676 53,168 199,549 333,286 51,021 |
| 46 67 285 476 52 | 131,416 24,676 53,168 199,549 333,286 51,021 |
| 67 285 476 52 | 24,676 53,168 199,549 333,286 51,021 |
| 285 476 52 | 53,168 199,549 333,286 51,021 |
| 476 52 | 199,549 333,286 51,021 |
| 52 | 51,021 |
| | 51,021 |
| 296 | |
| | 121,750 |
| 78 | |
| 115 | |
| 483 | |
| 279 | 249,078 |
| 183 | 71,025 |
| 43 | 29,025 |
| 57 | 22,000 |
| 55 | 15,000 |
| 160 | 92,172 |
| 205 | 96,050 |
| 36 | 24,365 |
| 176 | 108,498 |
| 162 | 69,961 |
| 118 | 49.353 |
| 56 | 23,018 |
| 61 | 26,195 |
| 77 | 73,476 |
| 5,331 | \$2,978,983 |
| | 201,500 |
| | 115 483 279 183 43 57 55 160 205 36 176 162 118 56 61 |

Wild Land in the County of Washington.

| No. and Range. | Description. | Acres. | Value. |
|---------------------------|--------------------------------|--------|-------------|
| No. 14, | East Division, | 26,240 | 8,250 |
| No. 18, | " " | 23,040 | 5,000 |
| No. 19, | " " | 23,040 | 5,000 |
| No. 21, | " | 23,040 | 4,000 |
| No. 26, | " " | 19,000 | 5,000 |
| No. 27, | " " | 17,328 | 4,000 |
| No. 23, | " " west part, | 12,230 | 3,000 |
| No. 23, | " east part; | 14,580 | 1,750 |
| No. 17, | Middle Division, | 23,040 | 2,500 |
| No. 18, | " | 23,040 | 3,000 |
| No. 19, | " | 23,040 | 4,250 |
| No. 24, | 66 66 | 23,040 | 6,000 |
| No. 25, | 66 66 | 20,500 | 6,000 |
| No. 29, | 66 66 | 23,040 | 5,500 |
| No. 30, | " | 23,040 | 5,500 |
| No. 31, | 66 66 | 23,040 | 6,500 |
| No. 36, | 66 66 | 23,040 | 8,500 |
| No. 37, | 66 | 23,040 | 5,500 |
| No. 42, | 66 66 | 23,040 | 8,250 |
| No. 43, | 66 66 | 23,040 | 8,500 |
| No. 5, | North Division, | 30,720 | 3,000 |
| No. 6, | 66 66 | 30,720 | 4,000 |
| | Two mile strip north of No. 5, | ' | 750 |
| | " " " No. 6 | , | 7 50 |
| No. 1, R. 1, | North of Bing. Pur. | 24,050 | 5,000 |
| No. 3, R. 1, | " " Hinkley's, | 30,770 | $6,\!500$ |
| No. 1, R. 2, | " Uyer's, | 22,990 | 7,000 |
| No. 2, R. 2, | " Wait's, | 23,040 | 6,000 |
| No. 3, R. 2, | " " Tallmadge, | 23,040 | 5,500 |
| N. $\frac{1}{2}$ 1, R. 3, | " " | 11,850 | 2,500 |
| S. $\frac{1}{2}$ 1, R. 3, | " | 11,850 | 2,500 |
| No. 1, R. 4, | Vanceborough, | 24,000 | 5,000 |
| ½ No. 5, R. 1, | | 11,520 | 3,000 |
| W. ½ 6, R. 1, | Amherst, | 11,520 | 2,500 |
| E. ½ 6, R. 1, | | 11,520 | 2,500 |
| E. ½ 6, R. 2, | | 15,360 | 3,000 |
| N. E. 47, R. 2, | North of Bing. Pur. | 7,190 | 1,250 |
| ¾ No. 7, R. 2, | 66 66 | 22,500 | 3,500 |
| | | | |

Wild Land in the County of Washington, (Continued.)

| No. and Range. | | Descript | ion. | Acres. | Value. |
|-----------------|------------|----------|-----------|--------|-----------|
| S. ½ 9, R. 2, | North of 1 | Bing. P | ur. | 15,440 | 3,000 |
| N. ½ 9, R. 2, | " | " | | 15,440 | 3,000 |
| No. 8, R. 3, | " | . " | | 23,040 | 6,000 |
| No. 9, R. 3, | " | " | | 23,040 | 4,000 |
| No. 10, R. 3, | " | " | | 25,811 | 5,500 |
| No. 11, R. 3, | " | " | | 8,374 | 1,750 |
| W. pt. 9, R. 4, | " | " | Danforth, | 11,520 | 3,000 |
| E. pt. 9, R. 4, | | " | | 23,583 | 5,000 |
| April and | | | | | \$201,500 |

COUNTY OF KENNEBEC.

| | Towns. | Polls. | Estate. |
|----------------|--------|-------------|---------|
| Albion, | | 276 | 251,871 |
| Augusta, | | 939 | |
| Belgrade, | | 283 | 217,887 |
| China, | | 462 | |
| Clinton, | | 270 | 162,183 |
| Dearborn, | | 25 | 5,000 |
| Fayette, | | 174 | 161,380 |
| Greene, | | 219 | 193,750 |
| Gardiner, | | 724 | 705,079 |
| Hallowell, | | 756 | 903,715 |
| Leeds, | | 262 | 243,496 |
| Litchfield, | | 37 8 | 268,564 |
| Monmouth, | | 349 | 295,664 |
| Mount Vernon, | | 261 | 192,351 |
| Pittston, | | 420 | 381,143 |
| Readfield, | | 363 | 353,284 |
| Rome, | | 150 | 65,925 |
| Sidney, | | 370 | 351,181 |
| Sebasticook, | | 188 | 113,641 |
| Vassalborough, | | 508 | 520,066 |
| Vienna, | | 161 | 99,160 |
| | .2 | | V STATE |

COUNTY OF KENNEBEC, (CONTINUED)

| Towns. | di S | | Polls. | Estate. |
|-------------------------|------------|----|--------|--------------|
| Waterville, | auto docii | | 527 | 539,948 |
| Wayne, | 14 | | 199 | 154,476 |
| Windsor. | | | 252 | 190,835 |
| Winthrop, | | | 347 | 351.744 |
| Winslow, | | 1. | 294 | 227,872 |
| Wales, | | | 115 | 104,200 |
| Clinton Gore, | | | | 4,000 |
| Territory N. of Albion, | | | | 3,500 |
| 4 Gr. 1 | | | 9,272 | \$ 8,631,760 |

COUNTY OF OXFORD.

| COUNTY OF CHE CA | | |
|------------------|-----|----------------|
| Albany, | 139 | 91,649 |
| Andover, | 116 | 74,249 |
| Bethel, | 349 | 236,529 |
| Brownfield, | 234 | 141,633 |
| Buckfield, | 308 | 204,755 |
| Byron, | 41 | 18,951 |
| | 173 | 113,936 |
| Canton, | 203 | 132,440 |
| Denmark, | 192 | 134,078 |
| Dixfield, | 304 | 257,135 |
| Fryeburg, | 156 | 53,778 |
| Greenwood, | 63 | 31.871 |
| Gilead, | 266 | 180,457 |
| Hartford, | 153 | 96,245 |
| Hebron, | 184 | 125,908 |
| Hiram, | 189 | 129,257 |
| Lovell, | 376 | 372,181 |
| Livermore, | 80 | 34,105 |
| Mexico, | | |
| Newry, | 81 | 31,116 |
| Norway, | 323 | 247,477 |
| Oxford, | 199 | 187,413 |
| Paris, | 413 | 358,151 |
| Peru, | 184 | 82,10 7 |
| Porter, | 221 | 113,984 |
| Roxbury, | 44 | 16,844 |
| u/ | A | |

COUNTY OF OXFORD, (CONTINUED.)

| | Towns. | Polls. | Estate. |
|-------------|--------------------------------------------------------------------------------------------------------------------------------------------------------------------------------------------------------------------------------------------------------------------------------------------------------------------------------------------------------------------------------------------------------------------------------------------------------------------------------------------------------------------------------------------------------------------------------------------------------------------------------------------------------------------------------------------------------------------------------------------------------------------------------------------------------------------------------------------------------------------------------------------------------------------------------------------------------------------------------------------------------------------------------------------------------------------------------------------------------------------------------------------------------------------------------------------------------------------------------------------------------------------------------------------------------------------------------------------------------------------------------------------------------------------------------------------------------------------------------------------------------------------------------------------------------------------------------------------------------------------------------------------------------------------------------------------------------------------------------------------------------------------------------------------------------------------------------------------------------------------------------------------------------------------------------------------------------------------------------------------------------------------------------------------------------------------------------------------------------------------------------|--------|---------------|
| Rumford, | The second secon | 250 | 210,718 |
| Stow, | | 78 | 32,061 |
| Sumner, | | 257 | 177,172 |
| Sweden. | | 130 | 97,965 |
| Turner, | | 458 | 351,102 |
| Usher, | | 61 | 14,024 |
| Waterford, | | 282 | 232 448 |
| Woodstock. | | 133 | 61,205 |
| Howard's G | ore, | 30 | 10,487 |
| Hamlin's Gr | ant, | 9 | 2,630 |
| | | 6,679 | 4,656,061 |
| Wild land, | 1964 1964 | 0,070 | 64,500 |
| | | l | \$4,720,561 |
| | | | . Az'ı <0'i01 |

Wild Land in the County of Oxford.

| No. and Range. Description. | | Acres. | Value, | | | |
|-----------------------------|-------|------------------------|---------|-------------|--------|----------|
| | | Andover North Surplus, | | | 15,960 | 4,000 |
| | . 114 | Andover | West Su | rplus, | 11,696 | 3,000 |
| A, No. 1, | 4.3 | South of | Rumford | l, * | 26.880 | 6,000 |
| No. 2, | | | • | • | 26,165 | 4,000 |
| В, | | | | | 25,600 | 6.000 |
| A, No. 2, | - 14 | | | | 28,507 | 4,500 |
| C, | -07 | | | | 21,074 | 4.000 |
| C, | 9-5 | Surplus, | | | 12,206 | 2,000 |
| No. 4, R. 1, | 124 | | | Purchase, | 24,448 | 5,000 |
| No. 5, R. 1, | | 66 | | " | 31,780 | 5,000 |
| No. 4, R. 2, | | - 44 | " | 46 | 23,040 | 3,500 |
| No. 5, R. 2, | | " | 66 | " | 20,904 | 3,500 |
| No. 4, R 3, | | " | " | 66 | 21,000 | 3,000 |
| No. 5, R. 3, | | 66 | 66 | " | 22,717 | 3,500 |
| No. 4, R. 4, | | 66 | 66 | 46 | 23,040 | 3,000 |
| No. 5, R. 4, | | 66 | 66 | 66 | 23,436 | 3,000 |
| E. 2 No. 5, R. | . 5, | " | " | " | 11,500 | 1,500 |
| | | | | | { | \$64,500 |

COUNTY OF SOMERSET.

| | Town | ıs. | | | Polls. | Estate. |
|-------------|------------|------|-------------|----------|-------------|-------------------------------------|
| | | | | | 341 | |
| Anson, | | | | | 2 36 | 223,983 |
| Athens, | | | | 1 | 123 | 64,323 |
| Bingham, | | | | 1 | 182 | 206,233 |
| Bloomfield, | A Section | | | | 124 | |
| Brighton, | 1 | | | | 217 | |
| Canaan, | | | | | 81 | 29,255 |
| Cambridge, | \$ - 1 | | | 1 | 98 | 35,111 |
| Concord, | | | | | 172 | 178,738 |
| Cornville, | | | | | 71 | 30,312 |
| Detroit, | | | | | 143 | |
| Embden, | 1 | | | | 356 | |
| Fairfield, | | | | | 188 | |
| Hartland, | | | | | 190 | |
| Harmony, | | | | | 96 | |
| Lexington, | | | | | 312 | |
| Madison, | | | | S - 11-4 | 28 | |
| Mayfield, | | | | | 190 | |
| Mercer, | | | | | 114 | 1 |
| Moscow, | | | | 1 | 24 | |
| New Portla | nď, | A.17 | | | 333 | |
| Norridgewo | ck, | | | 4.5 | 288 | |
| Palmyra, | | | internation | - 4 | 167 | |
| Pittsfield, | . M. 18 | | | | 10: | |
| Ripley, | | | | | 224 | |
| Solon, | | | | | 308 | |
| St. Albans, | | | | | | |
| Starks, | ii) t | | | | 289 | |
| Skowhegan | Hill or | | | | 28 | - 1 - 1 - 1 - 1 - 1 - 1 - 1 - 1 - 1 |
| Smithfield, | As C. U.S. | | | | 1 31 | 1 39,034 |
| Millimora | NAC NAC | 1. | | | - 000 | 4 001 020 |
| | AHA) | No. | | | 5,629 | 4,021,232 |
| Wild land, | | | | | - | 214,600 |
| vy mu minus | 113.2 | | | | | #4.007.000 |
| 4940 | Madati - | | | | 1 . | \$4,235,832 |
| 440 | | | + 4 | | | |
| | - A 1 1 1 | | ** | | | 18 / July 1 3 |

Wild Land in the County of Somerset.

| No. and Range. | Des | cription. | Acres. | Value. |
|---------------------|---------------|------------------------------------------|------------------|--------|
| No. 1, R. 2, | Bing. Pur. W | of K. R | iver, 13,110 | 1,000 |
| No. 2, R. 2, | | " | 23,040 | 4,500 |
| No. 1, R. 3, | " | " | 8,883 | 1,500 |
| No. 2, R. 3, | " " | ٠ | 24,16 | 5,600 |
| No. 3, R. 3, | " " | ٤ | 24,792 | 6,000 |
| N. ½ No. 4, R. 3, | " | ٠ | ane 11,144 | |
| No. 1, R. 4, | " | " | 17,800 | 3,500 |
| No. 2, R. 4, | " | | 25,200 | 4,500 |
| No. 3, R. 4, | " | 66 | 23,040 | |
| No. 4, R. 4, | " | ٠, ، ، ، ، ، ، ، ، ، ، ، ، ، ، ، ، ، ، ، | 23,040 | |
| No. 1, R. 5, | . " | ,46 | 29,950 | |
| No. 2, R. 5, | " | 6 66 | 22,320 | 5,000 |
| No. 3, R. 5, | " | 6 66 ; | 23,980 | 5,000 |
| No. 4, R. 5, | " | 66 | 23,915 | 5,000 |
| No. 1, R. 6, | 66 6 | " " | 24,175 | 7,500 |
| E. pt. No. 2, R.6, | | Crock | er's pt. 13,040 | 2,500 |
| W.pt. No.2, R.6, | " " | | 10,000 | 500 |
| No. 3, R. 6, | " | " | 23,040 | 3,000 |
| No. 4, R. 6, | 66 | 6 66 | 23,040 | 6,000 |
| No. 5, R. 6, | " | 6 66 | 23,040 | 4,500 |
| No. 1, R. 7, | " | 6 66 | 17,600 | 3,500 |
| No. 2, R. 7, | " | 6 66 | 22,985 | 4,500 |
| No. 3, R. 7, | " | • • | 14,604 | 2,000 |
| No. 4, R. 7, | . " | ٤ (6 | 15,144 | 1,500 |
| No. 5, R. 7, | | t | 15,744 | 3,500 |
| No. 6, R. 7, | " | 4 44 | 16,350 | 2,000 |
| No. 1, R. 3, | "] | E. " | 29,541 | 4,000 |
| No. 2, R. 3, | " | 6 66 | 23,040 | |
| No. 1, R. 4, | - " | " | 23,040 | |
| No. 2, R. 4, | " | " | 24,250 | |
| No. 1, R. 5, | | " | 12,240 | 3,500 |
| No. 2, R. 5, | " " | " | 23,040 | |
| No 1 R 6. | | " | 10,750 | |
| S. pt. No. 1, R.1, | North of Bin | gham pur | | |
| N.pt. No. 1, R.1, | " | strip | north, 4,800 | |
| S. pt. No. 2, R. 1, | Sandwich A | | 11,520 | |
| N.pt. No. 2, R. 1, | Strin north o | f about | 4,800 | |

Wild Land in the County of Somerset, (Continued.)

| No. and Range. | Description. | Acres. | Value, |
|----------------------------------------------|-----------------------|----------------------------|-------------------------|
| No. 3, R. 1, | Long Pond, | 23,040 | 3,000 |
| No. 4, R. 1, | Moose River, | 23,040 | |
| No. 5, R. 1, No. 1, R. 2, No. 2, R. 2, | Tomhegan, Brassua. | 23,040 18,224 21,960 | 3,000 5,000 8,000 |
| No. 3, R. 2, | Thorndike, | 23,040 | 6,000 |
| Pt. No. 4, R. 2, | Granted soldiers, | 17,000 | 4,000 |
| No. 5, R. 2, | Dennis, | 23,040 | 5,500 |
| No. 1, R. 3, | West Middlesex, | 23,040 | |
| Pt. No. 2, R. 5, | Granted soldiers. | 17,000 | |
| No. 5, R. 3, | Sandy Bay, | 23,040 | |
| No. 1, R. 4, | Plymouth, | 23,040 | |
| 1-3 No. 2, R. 4, | | 7,680 | 2,000 |
| 2-3 No. 2, R. 4, | | 15,360 | 3,000 |
| W. § R. 4, | | 11,520 | 2,000 |
| * -, - 11 - 11 - 12 - 14 | | | \$214,600 |

COUNTY OF PENOBSCOT.

| Santa . Destas | Towns. | Polis. | Estate. |
|-------------------|------------|--------|-----------|
| Argyle pla | ntation. | 43 | 15,930 |
| Argyle, | • | 72 | 24,754 |
| Bangor, | | 1,487 | 1,919,413 |
| Bradford, | | 192 | 74,285 |
| Bradley, | | 109 | 63,065 |
| Brewer, | | 364 | 332,499 |
| Burlington | 3 . | 68 | 17,574 |
| Carmel. | | i 111 | 82,950 |
| Corinna, | | 227 | 126,479 |
| Corinth, | | 238 | 159,106 |
| Charleston | | 248 | 129,308 |
| Chester, | • | 76 | 14,000 |
| Dexter, | | 266 | 192,400 |

COUNTY OF PENOBSCOT, (CONTINUED.)

| + 1 × 1 | Tov | vns. | | Polls. | Estate. |
|--------------|-------|-------|-------|--------|-------------|
| Dixmont, | No Fo | 1,518 | | 250 | 172,386 |
| Etna, | | | | 89 | 40,203 |
| Eddington, | A47] | | | 108 | 94,143 |
| Edinburg, | | | | 9 | 16,600 |
| Enfield, | | | | 61 | 21,283 |
| Exeter, | | | | 337 | 203,581 |
| Garland, | | | | 208 | 120,722 |
| Glenburn, | | ×). | | 124 | 75.086 |
| Greenbush, | | | | 78 | 11,100 |
| Hampden, | | | 11 11 | 433 | 322,134 |
| Hermon, | | | | 178 | 95,791 |
| Howland, | | | | 57 | 34,124 |
| Kirkland, | | | | 60 | 33,641 |
| Lagrange, | | | | 66 | 46,833 |
| Lee, | | | | 149 | 44,779 |
| Levant, | | | | 196 | 123,577 |
| Lincoln, | | | | 198 | 97,371 |
| Lowell, | | | | 66 | 21,302 |
| Maxfield, | | | | 33 | 14,902 |
| Mattamisco | ntis, | | | 20 | 6,103 |
| Milford, | | | | 111 | 88,228 |
| Newburg, | | | | 166 | 109,180 |
| Newport, | | | | 246 | 187,474 |
| Orono, | | | | 339 | 189,175 |
| Orrington, | | | i i | 307 | 212,438 |
| Oldtown, | | | . | 375 | 196,325 |
| Passadumke | ag, | | 1 | 61 | 21,654 |
| Patten, | | | 1 | 50 | 17,714 |
| Plymouth, | | | | 152 | 65,378 |
| Stetson, | | | | 136 | 73,406 |
| Springfield, | | | | 113 | 30,654 |
| 44 | 41. | | | 8,277 | \$5,934,068 |
| Wild Lan | d, | | | , | 175,500 |
| | | | | | \$6,109,568 |

Wild Land in the County of Penobscot.

| No. and Range. | De | scription | on. | Acres. | Value. |
|---------------------------------------------|----------|-----------|-----------|--------|--------|
| No. 3, R. 1, | North of | Bing | . Pur. | 23,040 | 5,000 |
| No. 4, R. 1, | 66 | s | " | 23,040 | 4,000 |
| W. ½ No. 6, R. 2, | 66 | | " | 11,520 | 2,500 |
| No. 6, R. 3, | " | | 66 | 23,040 | 6,000 |
| ¾ No. 7, R. 3, | 66 | | " | 17,280 | |
| S. W. & No. 6, R. 4, | 66 | | 66 | 5,760 | 2,500 |
| 3 No. 6, R. 4, | " | | 66 | 17,280 | 4,000 |
| No. 7, R. 4, | " | | " | 23,040 | 5,500 |
| No. 4, River, | Township | 0. | 66 | 23,040 | |
| No. 2, R. 8, | North of | Wald | o Patent | 23,040 | 4,000 |
| E. ½ No. 3, R. 8, | 66 | | " | 11,520 | 1,000 |
| No. 2, R. 9, | " | | " | 23,040 | 5,000 |
| No. 3, R. 9, | 66 | | 66 | 23,040 | 4,000 |
| S. ½ A, R. 6, | W. of th | e Ea | st line o | f | |
| D. 9 11, 10. 0, | State, | | | 12,000 | 3,500 |
| $N. \frac{1}{2} A, R. 6,$ | " | 46 | 66 | 12,000 | 3,000 |
| S. 1 No. 1, R. 6, | " | 66 | 66 | 11,520 | 3,000 |
| N. 2 No. 1, R. 6, | 66 | 66 | " | 11,520 | 3,000 |
| No. 2. R. 6, | 66 | " | " | 23,040 | 4,000 |
| S. ½ No. 3, R. 6, | 66 | 66 | 66 | 11,520 | 2,500 |
| N. ½ No. 3, R. 6, | 66 | 46 | 65 | 9,520 | 2,500 |
| A, R. 7, | 66 | " | 66 | 24,000 | 5,500 |
| No. 1, R. 7, | 66 | " | 66 | 23,040 | 7,500 |
| No. 2, R. 7, | " | 66 | 66 | 23,040 | |
| No. 3, R. 7, | 66 | 66 | 46 | 23,040 | 6,000 |
| No. 6, R. 7, | 66 | 66 | " | 23,040 | 5,000 |
| No. 7, R. 7, | 66 | 66 | 66 | 23,040 | |
| A, R. 8, | " | 66 | " | 11,520 | 4,000 |
| No. 1, R. 8, | 66 | " | " | 11,520 | |
| S. ½ No. 2, R. 8, | 66 | 66 | 66 | 11,520 | 2,500 |
| N. ½ No. 2, R. 8, | 66 | " | " | 11,520 | 2,500 |
| E. ¹ / ₃ No. 3, R. 8, | 66 | " | 66 | 11,520 | |
| No. 4, R. 8, | 66 | 66 | " | 23,040 | |
| No. 5, R. 8, | " | " | " | 23,040 | |
| E. 1 No. 6, R. 8, | " | " | 66 | } | 10,000 |
| Part No. 2, | Indian P | urcha | se, | 17,040 | |
| Part No. 3, | 66 | 66 | • | 23,040 | |
| A 44.0 x 10.0 0 | North of | India | ın Pur. | 2,100 | 1,000 |

Wild Land in the County of Penobscot, (Continued.)

| No. and Range. | | Description. | Acres. | Value. |
|----------------|-----|-----------------------------------------------------------|----------------------------|--------|
| No. 4. 988 | 3.3 | Hopkins Acad. Grant, Jarvis' Gore, Indian Purchase, | 11,520 15,050 15,040 | 4,000 |

COUNTY OF WALDO.

| 생각 (명) - 1 년 18 - 18일 - 193 | Towns. | Polis. | Estate. |
|--------------------------------|-----------------------------------|--------|-------------|
| Appleton, | | 138 | 92,257 |
| Belfast, | | 802 | 658,523 |
| Belmont, | | 218 | 137,365 |
| Brooks, | | 188 | 122,253 |
| Burnham, | 表 化多氯 | 109 | 65,922 |
| Camden, | | 532 | 349,297 |
| Frankfort, | | 638 | 498,159 |
| Freedom, | | 198 | 153,666 |
| Hope, | | 329 | 229,816 |
| Islesborough, | | 157 | 79,804 |
| Jackson, | | 140 | 137,176 |
| Knox, | | 171 | 131,049 |
| Liberty, | | 135 | 82,181 |
| Lincolnville, | | 333 | 240,488 |
| Monroe, | | 303 | 170,103 |
| Montville, | | 294 | 292,165 |
| Northport, | 14 | 211 | 111,642 |
| Palermo, | | 241 | 161,797 |
| Prospect, | of the analysis to the | 658 | 490,150 |
| Searsmont, | | 273 | 174,484 |
| Swanville, | | 166 | 100,778 |
| ${f T}$ horndike, | amilladores ex | 163 | 158,955 |
| Troy, | de dell'ebbs // le di | 246 | 163,155 |
| Unity, | gen sam a company and the company | 237 | 215,840 |
| Vinalhaven, | | 355 | 143,530 |
| Waldo Plantation, | 4 | 136 | 89,425 |
| | | 7,371 | \$5,249,980 |

COUNTY OF PISCATAQUIS.

| | Towns. | Polls. | Estate. |
|---------------|--------------------------------------------------------------------------------------------------------------------------------------------------------------------------------------------------------------------------------------------------------------------------------------------------------------------------------------------------------------------------------------------------------------------------------------------------------------------------------------------------------------------------------------------------------------------------------------------------------------------------------------------------------------------------------------------------------------------------------------------------------------------------------------------------------------------------------------------------------------------------------------------------------------------------------------------------------------------------------------------------------------------------------------------------------------------------------------------------------------------------------------------------------------------------------------------------------------------------------------------------------------------------------------------------------------------------------------------------------------------------------------------------------------------------------------------------------------------------------------------------------------------------------------------------------------------------------------------------------------------------------------------------------------------------------------------------------------------------------------------------------------------------------------------------------------------------------------------------------------------------------------------------------------------------------------------------------------------------------------------------------------------------------------------------------------------------------------------------------------------------------|---------|-------------|
| Abbot, | or phase backer | dga 111 | 52,768 |
| Almond, | restail to | 80 | 25,965 |
| Atkinson, | ari gasabadi. | 137 | 93,585 |
| Barnard, | | 24 | 13,171 |
| Bowerbank, | 1 | 21 | 16,461 |
| Blanchard, | | 50 | 20,345 |
| Brownville, | The American Control of | 111 | 56,438 |
| Dover, | | 256 | 152,849 |
| Elliotsville, | | 19 | 9,932 |
| Foxcroft, | | 162 | 99.508 |
| Guilford, | | 164 | 90,768 |
| Greenville, | HC1: | 26 | 18,996 |
| Kilmarnock, | | 63 | 30,569 |
| Kingsbery, | | 46 | 18,238 |
| Monson, | | 114 | 73,987 |
| Milo, | | 136 | 50,649 |
| Parkman, | | 240 | 116,250 78 |
| Sangerville, | | 210 | 153,361 |
| Sebec, | | 198 | 117,746 |
| Shirley, | | 36 | 16,874 |
| Wellington, | | 89 | 38,819 22 |
| Wilson, | ** | 14 | 9,413 |
| Williamsbur | 3, | 23 | 11,987 |
| | | 2,330 | 1,288,680 |
| Wild land, | | ' | 176,350 |
| | entropy of the second s | | \$1,465,030 |

Wild Land in the County of Piscataquis.

| No. & Range. | | Description. | | Value. |
|------------------|----------|---------------|---------------------------------------|--------|
| No. 4, R. 8, | North of | Waldo Patent, | | 2,000 |
| No. 8, R. 8, | " | " | 1. | 6,000 |
| No. 5, R. 9, | " | " | 1 | 4,000 |
| N. 1 No. 6, R. 9 | , " | 66 | · · · · · · · · · · · · · · · · · · · | 2,000 |

VALUATION.

Wild Land in the County of Piscataquis, (Continued.)

| No. & Range. | Description. | Value. |
|-------------------|----------------------------------|-----------|
| S. ½ No. 6, R. 9, | North of Waldo Patent, | 2,000 |
| No. 3, R. 5, | Bingham Purchase, | 6,000 |
| No. 2, R. 6, | cc cc | 2,500 |
| A, R. 9, | West from east line of the State | e, 4,000 |
| No. 1, R. 9, | " | 5,000 |
| No. 2, R. 9, | 66 66 | 1,000 |
| No. 6, R. 9, | " | 20,000 |
| No. 4, R. 9, | " | 5,000 |
| A, R. 10, | " east | |
| A, R. 10, | " west | |
| No. 1, R. 10, | " " | 5,000 |
| No. 2, R. 10, | | 4,000 |
| No. 3, R. 10, | 66 66 | 3,000 |
| A, R. 11, | " | 7,000 |
| B, R. 11, | " | 4,000 |
| No. 1, R. 11, | " | 7,000 |
| A, R. 12, | " south | |
| A, R. 12, | " north | |
| No. 1, R. 12, | " south | |
| No. 1, R. 12, | " north | |
| No. 2, R. 12, | . " | 7,000 |
| No. 3, R. 12, | " east | |
| No. 3, R. 12, | " west | |
| No. 3, R. 13, | ₹3 | 20,000 |
| A, No. 2, 13&14, | "Gore tra | ct, 2,000 |
| A, R. 14, | " " | 5,000 |
| A, R. 13, | cc | 4.000 |
| No. 1, R. 14, | " | 4,000 |
| | Middlesex Canal, | 4,500 |
| No. 3, 14 & 15, | | 7,500 |
| East ½, | Seboomook, | 3.000 |
| | Day's Academy Grant, E. of Lak | ke, 1,500 |
| MGC 0100 | Sugar Island, | 1,000 |
| 0.03 | Farm Island, | 250 |
| MUJA I HA | East part of Deer Island, | 100 |
| 00,7 | | 11 |
| l 7,50t | 1. 1. | \$176,350 |

COUNTY OF FRANKLIN.

| | Towns | · 15, 1, 45, 1 | Polls. | Estate. |
|---------------|-------|-------------------|-------------|-------------|
| Avon, | | est of a Williams | 141 | 79,730 |
| Berlin, | | | 78 | 28,220 |
| Carthage, | | * | 91 | 41,235 |
| Chesterville, | | | 197 | 142,359 |
| Farmington, | | | 459 | 503,424 |
| Freeman, | | | 142 | 83,902 |
| Industry, | | | 181 | 139,067 |
| Jay, | | | 290 | 239.077 |
| Kingfield, | | | 112 | 64,171 |
| Madrid, | | 4.0 | 64 | 21,181 |
| New Sharon, | | 1 | 319 | 286,890 |
| New Vineyard, | | | 16 6 | 90,408 |
| Phillips, | | ., | 226 | 166,770 |
| Salem, | | | 82 | 39,381 |
| Strong, | | | 155 | 158,989 |
| Temple, | | | 149 | 90,594 |
| Weld. | | | 200 | 105,128 |
| Wilton, | | -1 | 401 | 295,163 |
| | | | 3,453 | \$2,575,689 |
| Wild land, | | | 5,100 | 80,000 |
| | | | 4 | \$2,655,689 |

Wild Land in the County of Franklin.

| No. and Range. | Descripti | on. | Acres. | Value. |
|---------------------|---------------|-------------|--------|--------|
| No. 6, | Near Berlin, | | 14,000 | 1,500 |
| N. pt. No. 4, R. 1, | Bingham Purch | ase, | 18,300 | 2,000 |
| No. 3, R. 2, | " | • | 26,792 | 2,500 |
| No. 4, R. 2, | " | | 21,288 | 2,500 |
| S. 1 No. 4, R. 3, | " | | 10,644 | 1,500 |
| D, " | | | 20,500 | 3,000 |
| ·E, | | 250 BB (17) | 20,600 | 3,000 |
| No. 2, R. 1, | West of Bingh | am Pur. | 22,086 | 4,000 |
| No. 3, R. 1, | " | " | 29,440 | 5,000 |
| No. 2, R. 2, | 66 | " | 23,040 | 7,500 |

Wild Land in the County of Franklin, (Continued.)

| No. and Range. | Acres. | Value. | |
|-------------------|----------------------|--------|----------|
| No. 3, R. 2, | West of Bingham Pur. | 30,720 | 8,000 |
| N. & No. 1, R. 3, | | 11,524 | 3,000 |
| S. 4 No. 1, R. 3, | " | 11,524 | 1,500 |
| No. 2, R. 3, | " | 21,000 | 4,000 |
| No. 3, R. 3, | " | 21,000 | 4,000 |
| N. 1 No. 1, R. 4, | 4 | 11,520 | |
| S. 3 No. 1, R. 4, | " | 11,520 | 2,000 |
| No. 1, R. 5, | " | | 5,000 |
| No. 2, R. 5. | " | i | 5,000 |
| S. ? No. 1, R. 6, | | 14,694 | 3,500 |
| W. 1 No. 2, R. 7, | " | | 4,000 |
| N. ½ No. 2, R. 4, | | | 3,500 |
| | | | \$80,000 |

COUNTY OF AROOSTOOK.

| Towns. | Polls. | Estate. |
|-----------------------------------------------------------------|------------------------------------------|---------------------------------------------------------------------|
| Amity, Hodgdon, Houlton, Linneus, Smyrna, Weston, New Limerick, | 31 116 250 72 41 40 22 | 25,453 63,410 139,043 37,536 29,146 22,521 17,234 |
| Wild land, | 572 | 334,343 167,500 |
| | | \$501,843 |

Wild Land in the County of Aroostook.

| No. and Range. | Description. | Acres. | Value. | |
|---------------------------------------|---------------------------|---------|----------------|--|
| No. 1, R. 1, | Gore east of Weston, | 6,132 | 1,500 | |
| | Danforth tract, | 10,058 | 2,000 | |
| No. 9, | Greenwood's Survey, | 23,040 | 5,000 | |
| No. 1, R. 2, | Fowler and others, | 27,576 | 8,000 | |
| No. 2, R. 2, | Pickering, | 10,785 | 2,500 | |
| No. 3, R. 2, | Morrill and Pickering, | 22,000 | 4,500 | |
| A. R. 2, | | 15,360 | 3,000 | |
| | Williams College, | 11,520 | 2,500 | |
| | Belfast Academy, | 11,520 | 4,000 | |
| | Framingham Academy, | 11,520 | 3,500 | |
| | Portland Academy, | 11,520 | 3,50 | |
| | Deerfield and Westfield | 11,0~0 | 0,00 | |
| | Academy, | 23,040 | 4,50 | |
| | Town of Plymouth, | 23,040 | 6,00 | |
| | Gen. Eaton's, | 10,000 | 2,00 | |
| | Mars Hill township, | 23.040 | $\tilde{3,50}$ | |
| D, R. 2, | W. from E. line of State, | | 5,00 | |
| Half E, R. 2, | W. Holl E. line of State, | 12,622 | 2,50 | |
| B, R. 2, | " | | 6,00 | |
| | " | 23,040 | | |
| No. 1, R. 3, | | 23,040 | 4,00 | |
| Pt. No. 1, R. 3, | Nichols Academy, | 7,680 | 1,50 | |
| No. 8, R. 3, | W. from E. line of State, | | 4,00 | |
| S. ½ No. 2, R. 3, | " " | 11,520 | 3,00 | |
| N. ½ No. 2, R. 3, | .6 66 | 11,520 | 3,00 | |
| No. 3, R. 3, | 66 46 | 23,040 | 5,00 | |
| S. pt. No. 4, R. 3, | 66 16 | 12,480 | 3,00 | |
| N. pt. No. 4, R. 3, | 66 66 | 9,600 | 2,00 | |
| No. 7, R. 3, | l . | 23,040 | 5,00 | |
| A, R. 4, | 66 66 4.7 | 23,040 | 8,00 | |
| S. 1 No. 1, R. 4, | " " | 11,520 | 3,50 | |
| $N. \frac{1}{2} \text{ No. 1, R. 4,}$ | " | 11,520 | 4,00 | |
| No. 2, R. 4, | " | 23,040 | 8,00 | |
| No. 5, R. 4, | " " | 23,040 | 5,50 | |
| S. part A, R. 5, | " " Chamberlain's, | 7,680 | 2,00 | |
| N. part A. R. 5, | " "Fiske & Bridge | 11,520 | 5,00 | |
| N. part No. 1, R. 5 | | 11,520 | 3,50 | |
| S. part No. 1, R. 5 | | 111 590 | 5,00 | |

Wild Land in the County of Aroostook, (Continued.)

| No. and Range. | Description. | Acres. | Value. |
|-------------------------------------------------------|-------------------------------|------------------|--------------------------|
| W. ½ No. 2, R. 5, No. 7, R. 5, Pt. No. 1, R. 4, | North Yarmouth Academy Grant, | 11,520 23,040 | 8,000 5,000 10,000 |
| | | | \$ 167,500 |

AGGREGATE.

| | Countie | es. | | | Polls. | Estate. |
|--------------|-----------|-----|------------------|---|--------|--------------|
| York. | _ | | | | 9,114 | 7,728,640 |
| Cumberland, | | _ | | | 11,866 | 11,502,040 |
| Lincoln, | | - | - | | 11,155 | 9,801,779 |
| Hancock, | - | - | 7- | | 5,306 | 3,428,942 |
| Washington, | - | | , <u>-</u> | | 5,331 | 3,180,483 |
| Kennebec, | - ' | - | - | | 9,272 | |
| Oxford, | - | - | - | | 6,679 | |
| Somerset, | - | · - | - | | 5,629 | 4,235,832 |
| Penobscot, | - | | - ' ' | | 8,277 | 6,118,315 |
| Waldo, | - | - | · - | | 7,371 | 5,249,980 |
| Piscataquis, | Section 2 | - | - | 1 | 2,330 | 1,465,030 |
| Franklin, | • • | - | - | | 3,453 | 2,655,689 |
| Aroostook, | · . • . , | ' | - | | 572 | 501,843 |
| | | | divining in | | | |
| | | | | | 86,355 | \$69,220,894 |

JOINT SELECT COMMITTEES.

On the subject of the Town Court Bill.

 $\left. \begin{array}{c} \textbf{Messrs. Tallman,} \\ \textbf{Sawtelle,} \\ \textbf{Parcher,} \end{array} \right\} Of \ the \ Senate.$

Messrs. Knowlton of Liberty,
Arnold of Bradford,
King of 'Trenton,
Stickney of Calais,
Cilley of Atkinson,
Morrill of Madison,
Russ of China,
Daggett of New Vineyard,
Berry of Thomaston,
Potter of Sebago,
Swift of Norway,
Bodwell of Acton,

Of the House.

On Land Distribution Fund.

 $\left. \begin{array}{c} \text{Messrs. Parcher,} \\ \text{Swan,} \\ \text{Tallman,} \end{array} \right\} Of \ the \ Senate.$

Messrs. Jarvis of Surry,
Chadwick of Portland,
Noyes of Greenwood,
Clark of Lexington,
Russ of China,
Frye of Dedham,
Hubbard of Paris,

Of the House.

On State Valuation.

Messrs. Frye,
Tallman,
Miller,
Millett,
Garcelon,
Mitchell,
Holmes,
Otis,

Deering, Knowlton, Messrs. Jarvis of Surry,

Of the Senate.

Buck of Bucksport,
Mildram of Wells,
Mudget of Parsonsfield,
Chadwick of Portland,
Skillen of Cape Elizabeth,
Potter of Sebago,
Ames of Thomaston,
Pearson of Alna,
Thayer of Lubec,
Stickney of Calais,
Mower of Vassalborough,
Baker of Hallowell,
Swift of Norway,
Knapp of Rumford,
Coburn of Bloomfield,

Paine of Bangor, Bicknell of Stetson, Knowlton of Liberty, Elliot of Frankfort, Daggett of New Vineyard,

Linscott of Jay,

Wellington of Monticello,

Of the House.